WC-0001-C-2021 March 15, 2022

Todd Kim
Assistant Attorney General
David W. Harder
Senior Attorney for Legal Issues
Indian Resources Section
Environment & Natural Resources Div.
United States Department of Justice
999 18th Street, South Terrace, Suite 370
Denver, Colorado 80202
(303) 844-1372
david.harder@usdoj.gov

Daniel J. Decker Managing Attorney Melissa Schlichting Staff Attorney Christina M. Courville

Montana Water Court

Christina M. Courville Staff Attorney

Confederated Salish and Kootenai Tribes Tribal Legal Department

PO Box 278 Pablo, MT 59855 406-675-2700

<u>Daniel.decker@cskt.org</u> <u>Melissa.schlichting@cskt.org</u> <u>Christina.Courville@cskt.org</u>

Molly Kelly
Joslyn Hunt
Legal Counsel
State of Montana
Department of Natural Resources and Conservation
1539 Eleventh Avenue
P.O. Box 201601
Helena, Montana 59601
406-444-5785
molly.kelly2@mt.gov
Joslyn.hunt@mt.gov

IN THE WATER COURT OF THE STATE OF MONTANA FLATHEAD TRIBE-STATE OF MONTANA-UNITED STATES COMPACT

IN THE MATTER OF THE ADJUDICATION OF THE EXISTING AND RESERVED RIGHTS TO THE USE OF WATER, BOTH SURFACE AND UNDERGROUND, OF THE CONFEDERATED SALISH AND KOOTENAI TRIBES OF THE FLATHEAD RESERVATION WITHIN THE STATE OF MONTANA) CASE NO. WC-0001-C-2021)	
	•	

JOINT MOTION FOR INCORPORATION OF THE CONFEDERATED SALISH AND KOOTENAI TRIBES OF THE FLATHEAD RESERVATION-STATE OF MONTANA-UNITED STATES COMPACT INTO PRELIMINARY AND FINAL DECREES, FOR COMMENCEMENT OF A SPECIAL PROCEEDING ON SUCH DECREES, AND FOR A HEARING ON ANY OBJECTIONS TO THE PRELIMINARY DECREE

The Confederated Salish and Kootenai Tribes of the Flathead Reservation ("Tribes"), the State of Montana, and the United States of America (collectively the "Compacting Parties") respectfully notify the Water Court that the Compacting Parties have entered into a Compact settling the water rights of the Tribes ("Flathead Compact"). The Flathead Compact settles the water rights of the Tribes, its members, and allottees, and the United States on behalf of the Tribes, its members, and allottees, in accordance with § 85-2-702, MCA. The Flathead Compact, codified at § 85-20-1901, MCA, was ratified by the Montana Legislature on April 24, 2015, by the United States Congress on December 27, 2020, in the Consolidated Appropriations Act of 2021, Division DD, Pub. L. No. 116-260, 134 Stat. 1182, 3008 - 3038 (the "Settlement Act"), by the council of the Tribes by Resolution 21-023 on December 29, 2020, and approved on September 17, 2021, by the Secretary of the Interior for the United States after the statutorily required review under section 4 of the Settlement Act. The Compacting Parties submit herewith an Order for the Commencement of Special Proceedings (Exhibit 1) and a proposed Preliminary Decree as corrected (Exhibits 2-6).

In light of the foregoing, the Compacting Parties respectfully move the Water Court to take the following actions:

- 1. Incorporate the water rights of the Tribes, its members, and allottees, and the United States on behalf of the Tribes, its members, and allottees, as set out in the Flathead Compact, as modified by §§ 6(a)-(b) & 10(a)(4) of the Settlement Act, 134 Stat. 3014-15, 3026, into the Preliminary and Final Decrees in Montana's general stream adjudication in the following basins:
 - a. Basin 76D, Kootenai River;
 - b. Basin 76E, Rock Creek;
 - c. Basin 76F, Blackfoot River;

- d. Basin 76J, Flathead River (South Fork);
- e. Basin 76K, Swan River;
- f. Basin 76L, Flathead River (below Flathead Lake);
- g. Basin 76LJ, Flathead River (Flathead Lake and above);
- h. Basin 76M, Clark Fork River (between Blackfoot and Flathead Rivers); and
- i. Basin 76N, lower Clark Fork River (below Flathead River).
- 2. In the above-identified basins, and in two other basins where the Tribal water rights can impact water users upstream, Basin 76G, Clark Fork River (above Blackfoot River) and Basin 76GJ, Flint Creek, consolidate the review of the Preliminary Decree emanating from the Flathead Compact into a special proceeding pursuant to § 85-2-215, MCA.
- 3. Timely enter the proposed Order for the Commencement of Special Proceedings (**Exhibit 1**) and to issue the Preliminary Decree as corrected (**Exhibits 2-6**) in the consolidated basins under § 85-2-231(2), MCA, provide notice thereof under § 85-2-232, MCA, and hold timely hearings under § 85-2-233(1)(a), MCA, regarding any objections filed to the Preliminary Decree.
- 4. Hold any hearings as may be necessary to determine whether the Flathead Compact should be approved in accordance with applicable law.
- 5. Following any hearings, or in the absence of a need for any, approve the Flathead Compact and enter, pursuant to, Mont. R. Civ. P. 54(b), a final decree establishing the elements of the water rights of the Tribes, its members, and allottees, and the United States on behalf of the Tribes, its members, and allottees.

As grounds in support of the actions requested, the Compacting Parties state:

- A. The Compacting Parties have submitted a proposed Order for the Commencement of Special Proceedings (<u>Exhibit 1</u>) and request that the Court issue a Preliminary Decree of the Tribes' water rights under the Flathead Compact (<u>Exhibit 2</u>), including technical corrections to the abstracts of water rights (described in <u>Exhibit 3</u>), two changes to the Preliminary Decree and three abstracts created by the Settlement Act (<u>Exhibit 4</u>), and conformance of certain provisions of the Preliminary Decree to the relevant provisions of the Compact (<u>Exhibits 5</u> and <u>6</u>).
- B. Entry of the Preliminary Decree is appropriate because it is fair, adequate, reasonable, and conforms to applicable law.
- C. The Compacting Parties contemporaneously herewith submit their Joint Motion for Approval of Process to Provide Notice of Special Proceedings for Consideration of the Flathead Compact, in which they address the scope of the notice to be given to the Preliminary Decree and that it will be served by regular mail and by publication in newspapers of general circulation in and for the basins where reserved water rights under the Flathead Compact are located or where other rights could be affected by those reserved rights under the Compact.
- D. Entry of the decree as a final judgment shall be appropriate when any objections filed in response to the entry of the Preliminary Decree have been resolved.
- E. The Compacting Parties herewith submit a Joint Memorandum in Support of this Joint Motion in accordance with Rule 2(b), Mont. Unif. Dist. Ct. R.

WHEREFORE, for the reasons stated in this Motion, the accompanying Memorandum, and the proposed Order of Commencement and in the proposed Preliminary Decree, and for any other reason that may appear to the Court, the Compacting Parties respectfully request that this Motion be granted, the Proposed Order to create a special proceeding be entered accordingly,

and that the corrected Preliminary Decree and abstracts be approved as the subject of review of the special proceeding.

Dated: March 14, 2022

Respectfully submitted,

/s/ David W. Harder

David W. Harder Attorney for the United States

/s/ Daniel Decker

Daniel Decker Melissa Schlichting Christina M. Courville Attorneys for the Confederated Salish and Kootenai Tribes of the Flathead Reservation

/s/ Molly Kelly

Molly Kelly Joslyn Hunt Attorneys for the State of Montana

LIST OF EXHIBITS

Exhibit No.	<u>Title</u>
1	Order of Commencement
2	Preliminary Decree, App. 38 to Compact
Appendix 1 to Ex. 2	Compact, § 85-20-1901, MCA
Appendix 2 to Ex. 2	Compact Appendices that are abstracts of the Tribal water rights based on federal law
Appendix 3 to Ex. 2	Compact Appendices related to the Tribal water rights arising under state law
3	Table summarizing technical corrections of the Tribal water rights abstracts
4	Revised abstracts of certain Tribal water rights found in Appendices 9, 28, and 29, to conform to the Settlement Act
5	Corrected Preliminary Decree
6	Table summarizing corrections of the Preliminary Decree, App. 38 to the Compact

CERTIFICATE OF SERVICE

I hereby certify that on March 14, 2022, I served a true and correct copy of the foregoing *Joint Motion for Incorporation of the Confederated Salish and Kootenai Tribes of the Flathead Reservation-State of Montana-United States Compact Into Preliminary and Final Decrees, for Commencement of a Special Proceeding on such Decrees, and for a Hearing on Any Objections to the Preliminary Decree* by first-class mail, postage prepaid, upon the following persons:

Duane Mecham
Department of Interior
Office of Regional Solicitor
601 SW 2ND AVE., STE 1950
Portland, OR 97204
Duane.mecham@so.doi.gov
503-231-6299

Daniel J. Decker
Melissa Schlichting
Christina M. Courville
Confederated Salish and Kootenai Tribes
Tribal Legal Department
PO Box 278
Pablo, MT 59855
406-675-2700
Daniel.decker@cskt.org
Melissa.Schlichting@cskt.org
Christina.Courville@cskt.org

Molly Kelly
Joslyn Hunt
Legal Counsel
State of Montana
Department of Natural Resources and Conservation
1539 Eleventh Avenue
P.O. Box 201601
Helena, Montana 59601
406-444-5785
molly.kelly2@mt.gov
Joslyn.hunt@mt.gov

Emily Jones Special Assistant Attorney General Jones Law Firm 115 N. Broadway, Suite 410 Billings, MT 59101 emily@joneslawmt.com

Walter E. Congdon Lake County Commission Civil Attorney 106 4th Ave. East Polson, MT 59860

<u>/s/ Amber Engelkes</u>
Amber Engelkes, Paralegal Specialist

Todd Kim
Assistant Attorney General
David W. Harder
Senior Attorney for Legal Issues
Indian Resources Section
Environment & Natural Resources Div.
United States Department of Justice
999 18th Street, South Terrace, Suite 370
Denver, Colorado 80202
(303) 844-1372
david.harder@usdoj.gov

Molly Kelly
Joslyn Hunt
Legal Counsel
State of Montana
Department of Natural Resources and Conservation
1539 Eleventh Avenue, P.O. Box 201601
Helena, Montana 59601
(406) 444-5785
molly.kelly2@mt.gov
Joslyn.Hunt@mt.gov

Daniel J. Decker
Managing Attorney
Melissa Schlichting
Staff Attorney
Christina M. Courville
Staff Attorney
Confederated Salish and Kootenai Tribes
Tribal Legal Department
PO Box 278
Pablo, MT 59855
406-675-2700
Daniel.decker@cskt.org
Melissa.schlichting@cskt.org
Christina.Courville@cskt.org

IN THE WATER COURT OF THE STATE OF MONTANA CONFEDERATED SALISH AND KOOTENAI TRIBES OF THE FLATHEAD RESERVATION–STATE OF MONTANA-UNITED STATES COMPACT

WITHIN THE STATE OF MONTANA)	IN THE MATTER OF THE ADJUDICATION OF THE EXISTING AND RESERVED RIGHTS TO THE USE OF WATER, BOTH SURFACE AND UNDERGROUND, OF THE CONFEDERATED SALISH AND KOOTENAI TRIBES OF THE FLATHEAD RESERVATION WITHIN THE STATE OF MONTANA)))))	CASE NO. WC-0001-C-2021	
-------------------------------	---------------------------------------------------------------------------------------------------------------------------------------------------------------------------------------------------------------------------------	-----------	-------------------------	--

JOINT MEMORANDUM IN SUPPORT OF JOINT MOTION FOR INCORPORATION OF THE CONFEDERATED SALISH AND KOOTENAI TRIBES OF THE FLATHEAD RESERVATION-STATE OF MONTANA-UNITED STATES COMPACT INTO PRELIMINARY AND FINAL DECREES, FOR COMMENCEMENT OF A SPECIAL PROCEEDING ON SUCH DECREES, AND FOR A HEARING ON ANY OBJECTIONS TO THE PRELIMINARY DECREE

INTRODUCTION

In accordance with the provisions of §§ 85-2-701 through 85-2-705, MCA, the Montana Reserved Water Rights Compact Commission successfully negotiated a water rights compact with the Confederated Salish and Kootenai Tribes of the Flathead Reservation ("Tribes") and the United States ("Flathead Compact"). The Flathead Compact has received all necessary approvals: it was ratified by the Montana Legislature (§ 85-20-1901, MCA), approved by the United States Congress (Division DD of the Consolidated Appropriations Act, 2021, Pub. L. No. 116-260, 134 Stat. 1182, 3008-38) ("Settlement Act"), agreed to by the council of the Tribes through Resolution 21-023 on December 29, 2020, and approved on September 17, 2021, by the Secretary of the Interior for the United States after the statutorily required review under section 4 of the Settlement Act. The Flathead Compact quantifies the reserved water rights of the Tribes, its members and allottees, and the United States in its capacity as trustee for the Tribes, its members and allottees (collectively referred to as the ("Tribal water rights"). These rights are located within nine basins - Basin 76D, Kootenai River; Basin 76E, Rock Creek; Basin 76F, Blackfoot River; Basin 76J, Flathead River (South Fork); 76K, Swan River; Basin 76L, Flathead River (below Flathead Lake); Basin 76LJ, Flathead River (to and including Flathead Lake); Basin 76M, Clark Fork River (between Blackfoot and Flathead Rivers); and Basin 76N, lower Clark Fork River (below Flathead River). The Tribal water rights also can impact water rights in two other basins, Basin 76G, Clark Fork River (above Blackfoot River); and Basin 76GJ, Flint Creek.

The Joint Motion for Incorporation of the Confederated Salish and Kootenai Tribes of the Flathead Reservation's Compact into Preliminary and Final Decrees, for Commencement of a Special Proceeding on such Decrees, and for a Hearing on Any Objections to the Preliminary

Decree (Joint Motion), filed by the Tribes, the State of Montana, and the United States (collectively the "Compacting Parties"), is submitted pursuant to § 85-2-702(3), MCA and Article VII.B.1 of the Flathead Compact to initiate the review of the Tribal water rights. This memorandum explains the two requests of the Joint Motion: first, the basis for the creation of a special proceeding to review the Tribal water rights; and second, the request for the issuance of the Preliminary Decree that is the subject of the special proceedings, after making necessary revisions to the Preliminary Decree and certain abstracts of water rights attached to the Preliminary Decree.

I. The Court Should Create A Special Proceeding To Review The Tribal Water Rights Recognized in the Flathead Compact.

The Compacting Parties request that the Water Court initiate a separate case outside the individual basin preliminary decree process to hear any objections to the Preliminary Decree for the Tribal water rights of the Flathead Compact. *See* Joint Motion at ¶¶ 1-3. Article III of the Flathead Compact quantifies the Tribal water rights. This includes water rights on the Tribes' Reservation in Basins 76L and 76LJ, and in off-reservation sources located outside of the Tribes' Reservation in Basin 76D, Kootenai River; Basin 76E, Rock Creek; Basin 76F, Blackfoot River; Basin 76J, Flathead River (South Fork); Basin 76K, Swan River; Basin 76LJ, Flathead River (to and including Flathead Lake); Basin 76M, Clark Fork River (between Blackfoot and Flathead Rivers); and Basin 76N, lower Clark Fork River (below Flathead River); as well, the Tribal water right in Basin 76M can affect private water rights upstream in Basins 76G and 76GJ. *See* Abstracts for water rights 76M-94404-01 and 76M-94404-02, found at http://dnrc.mt.gov/divisions/water/water-compact-implementation-program/confederated-salish-and-kootenai-tribes-compact (Appendix 30). Given the location and composition of the Tribes'

rights as determined in Article III of the Flathead Compact, the separate proceeding should include the eleven above-identified basins. Those eleven basins are depicted in the Atlas of Water Resources of Montana prepared by the Montana Water Resources Board. *See* Rule 2(a)(8), W.R.C.E.R.; Basin Location and Adjudication Status map, http://dnrc.mt.gov/divisions/water/adjudication (last visited March 08, 2022). This request to establish a separate proceeding to review the Tribal water rights is well supported.

First, the procedural approach contemplated by the Compacting Parties for the review and approval of the water rights recognized in the Flathead Compact is the same one utilized in reviewing other water rights settled through compacts, such as Northern Cheyenne (No. WC-93-1); Fort Peck (No. WC-92-1); National Park Service (No. WC-94-1); Chippewa Cree (No. WC-2000-01); Red Rock Lakes (No. WC-2002-02); Benton Lakes/Black Coulee (No. WC-2002-04); Forest Service (No. WC-2007-03); Bureau of Land Management (No. WC-2008-10); National Bison Range (No. WC-2011-01); Crow (No. WC-2012-06); Bowdoin (No. WC 2013-04); Charles M. Russell (No. WC 2015-05); Upper Missouri Breaks (No. WC 2015-06); and Blackfeet (No. WC 2018-06). Instead of restating the arguments in favor of those procedures here, the Compacting Parties incorporate herein by reference the submissions of the parties in those actions.

Second, commencing a separate proceeding is consistent with the unique types of rights and the special process to negotiate these rights. The Flathead Compact is the product of negotiations among three sovereigns. Montana's participation through the Reserved Water Rights Compact Commission is authorized under §§ 85-2-701 to 705, MCA. The Commission has distinctive powers to negotiate with Indian Tribes and to apportion waters between the State and the reserved rights of the various Indian Tribes situated in Montana. §§ 85-2-701(2) -702,

MCA. Under federal law, the Tribes have water rights both on their Reservation in Basins 76L and 76LJ and to support off-reservation treaty-recognized natural resource use sites in western Montana. Thus, the Flathead Compact recognized the Tribal water rights in nine basins across western Montana. The Tribal water rights do not fit neatly into the basin specific approach that the Water Court typically uses. Such types of rights and a multi-basin geographic scope are beyond the typical state law water right claimant. Therefore, opening a special case to address this unique situation is entirely appropriate. And the Water Court is explicitly empowered to create such a case under § 85-2-215, MCA (granting the Court discretion to "make such consolidations as are necessary to administer the requirements of . . . part 7 in adjudicating claims of existing water rights," [part 7 concerns "water rights within Indian reservations"]); § 85-2-218(1)(b), MCA (allowing the Water Court to prioritize "Indian reserved rights" that have been completed by compact in determining what preliminary decrees to issue).

Third, providing a single proceeding to address the rights of the Tribes under the Flathead Compact is much more efficient than requiring the Compacting Parties to present their case in every basin where the Tribal water rights are recognized under the Compact. The eleven basins in which the Tribes' rights are recognized under the Flathead Compact or in which those rights could affect private rights are in many different stages of adjudication of the pre-1973 state law water rights. Two of the basins have no decree whatsoever (Basins 76L and 76LJ); four have temporary preliminary decrees issued in 1984 and 1985 (Basins 76G, 76K, 76M, and 76N); and five have preliminary decrees or re-examination preliminary decrees issued over the last ten

_

¹ Joint Bd. of Control v. U.S., 832 F.2d 1127, 1129 (9th Cir. 1987); U.S. v. Adair, 723 F.2d 1394 (9th Cir. 1983); see U.S. v. Washington, 853 F.3d 946 (9th Cir. 2017), aff'd by an equally divided court, 138 S. Ct. 1832 (2018).

Joint Mem. in Supp. of Joint Mot. for Incorporation of the Flathead Compact into Prelim. and Final Decrees, Create Special Proceeding for the Flathead Compact, and Hold a Hearing on any Objections to the Prelim. Decree Page 5

years (Basins 76D, 76E, 76F, 76GJ, and 76J). Including the Tribal water rights separately in each of the basins would be burdensome and unworkable for the Compacting Parties. If the Court were to initiate a distinct process for each basin, the Compacting Parties would face an unnecessary multiplication of effort, as they would be required to explain and defend the Flathead Compact in eleven independent basin proceedings. It is also possible that the eleven proceedings could generate inconsistent rulings regarding the Tribal water rights. Therefore, the commencement of a single comprehensive case to review the Flathead Compact water rights is imperative to save the Court and the Compacting Parties' time and resources.

Fourth, a multiplicity of proceedings would also increase the prospect that the decree process for the Tribal water rights would not occur in a timely manner, with potentially severe consequences for the Flathead Compact. If the Compacting Parties had to navigate a gauntlet of separate proceedings in eleven different basins, large, unknown amounts of delay in reviewing the Tribal water rights are quite possible. Significant delay implicates several potential chances to end the Flathead Compact. Without the Water Court's approval of the Flathead Compact within three years of filing the Joint Motion, the Compact becomes voidable amongst the parties. See Article VII.B.1. And the Settlement Act gives the Compacting Parties until January 21, 2032, to complete a series of tasks, of which the Water Court process is a critical one, or the Act becomes potentially voidable. The Act provides as a condition of enforceability that the Secretary of the Interior must publish "a statement of findings" that includes, among other things, the requirement that "the Montana Water Court has approved the Compact in a manner from which no further appeal may be taken." P. L. 116-260, § 10(b)(1)(A), at 3026. If the findings are not published by then, and absent agreement by the Tribes and the United States, the waivers and releases of water rights executed by the Tribes and the United States are void and

Joint Mem. in Supp. of Joint Mot. for Incorporation of the Flathead Compact into Prelim. and Final Decrees, Create Special Proceeding for the Flathead Compact, and Hold a Hearing on any Objections to the Prelim. Decree

the federal approval of the Flathead Compact provided by the Act is eliminated. *Id.* § 10(f)(1), (2), at 3028. Thus, whether under the Flathead Compact or the Settlement Act, it is crucial that the notice, objection, and review process for the Tribal water rights start immediately and be completed as expeditiously as possible. Establishing a single proceeding to review the Flathead Compact water rights to accomplish this is essential.

Fifth, an important financial component of the Flathead settlement also hinges on the Water Court's review of the Preliminary Decree of the Flathead Compact water rights. The Settlement Act provides that a significant portion of the Federal funds are not available to use for a large number of purposes until after the enforceability date, which as explained above includes that the Water Court has approved the Preliminary Decree. P. L. 116-260, § 10(b)(1), at 3026. The money appropriated under the Act cannot be used for eleven of the thirteen authorized purposes designated for the funds until after the enforceability date. *Id.* §§ 8(b), (e), (h)(3) – (13), at 3020, 3021-3022. This includes critical money to improve agricultural land; improve onfarm irrigation systems; improve fish passage facilities; plan, build and maintain community water systems and wastewater systems; and repair or replace culverts and bridges on roads that intersect with portions of the federal irrigation project. *Id.* § 8(h)(3) – (13), at 3022. Thus, a broad array of settlement benefits are not available until after the enforceability date, which requires a final water rights decision by this Court.

In sum, this Court has a long practice of establishing special proceedings to review federal reserved water rights recognized in compacts. There are ample reasons to continue that approach for the review of the water rights recognized in the Flathead Compact.

///

///

II. The Court Should Issue A Preliminary Decree Of The Tribal Water Rights.

The sole purpose of the requested special proceeding is for the Water Court to incorporate the Tribal water rights from the Flathead Compact into a Preliminary Decree that potentially affected parties may object to and for the Water Court to review those objections. As mandated by Article VII.B.1 of the Flathead Compact and § 85-2-702(3), MCA, the Compacting Parties commence that process by filing the instant Motion to enter the proposed Preliminary Decree that was attached to the Flathead Compact as Appendix 38. Pursuant to the structure and text of Appendix 38, three important appendices are included as separate parts of Exhibit 2. Appendix 1 to the Preliminary Decree is the entire Flathead Compact that must be filed and included with the submission of the Preliminary Decree to the Water Court. Flathead Compact, Art. VII.B.2. Appendices 2 and 3 to the Preliminary Decree are abstracts of the various federal reserved and state law water rights that further describe the attributes of the Tribal water rights recognized generally in the text of the Flathead Compact. **Exhibit 2** to the Joint Motion at 2 nn.1-2. In the ensuing paragraphs, the Compacting Parties describe several types of changes to the Preliminary Decree or the abstracts in order to make those documents more consistent with the Flathead Compact or to comport with congressional action.

The Flathead Compact authorizes the Compacting Parties to make "technical corrections" to the abstracts of water rights before filing the Preliminary Decree with the Water Court.

Flathead Compact, Art. III.B. The Compacting Parties reviewed the lengthy abstracts and identified several necessary technical corrections. These include changes to correct a basin number or a legal description, and to ensure that a standard issue remark – such as that the water right is within the Flathead Reservation – is included in all abstracts. A table summarizing the technical changes to certain abstracts is attached hereto as **Exhibit 3** and is provided for general

edification of the Court and potential objectors. The table designates by Compact appendix whether any of the abstracts within that appendix have been revised, and if so, which abstracts have been revised, and what was corrected. The corrected abstracts are included within *Appendices 2 and 3* to **Exhibit 2**.

Next, the Compacting Parties also request that the Preliminary Decree and abstracts include several specific changes to make them consistent with the Settlement Act. The federal legislation changed the Tribal water rights in two respects. First, the Act clarified the priority date and ownership of the Tribes' allocation of water from Hungry Horse Reservoir. P. L. 116-260, § 6(a), (b), at 3014. The drafters of the Flathead Compact anticipated that the United States Congress would take action in this area and it did so. Flathead Compact, Art. III.C.1.c.vii (90,000 acre-feet allocation from Hungry Horse by the Bureau of Reclamation to the Tribes is "subject to the approval of, and any terms and conditions specified by, Congress"). The second change is because Congress required the Tribes to relinquish the off-Reservation water rights located within the Flathead River basin found in Appendices 28 and 29 to the Flathead Compact and described in Article III.D.4 of the Compact. P. L. 116-260, § 10(a)(4), at 3026. Congress has broad powers over Indian affairs and could limit rights recognized in the Flathead Compact through the Settlement Act. *United States v. Lara*, 541 U.S. 193, 200 (2004).

Thus, pursuant to the Settlement Act, the Preliminary Decree abstracts should differ from those attached to the Flathead Compact in 2015 in two respects. As for the Tribes' Hungry Horse Reservoir allocation being based on the United States Bureau of Reclamation's water rights for Hungry Horse Reservoir, this clarification of Article III.C.1.c of the Flathead Compact is reflected by an additional remark on the Flathead System Compact Water Right abstract that is Appendix 9 to the Compact. That new remark is in the margin² and a revised abstract with that additional remark at the end of Appendix 9 is included in **Exhibit 4** to the Joint Motion. And for the relinquishment of instream flow water rights within the Flathead River basin, this change is reflected in Appendices 28 and 29 to the Flathead Compact by the use of the strikethrough designation of all the Flathead River basin rights on those two Appendices, indicating their elimination as Tribal water rights. *See* **Exhibit 4**.³ The Compacting Parties request that the abstracts included with the Preliminary Decree of the Tribal water rights – the subject of the proposed special proceeding – include these revised versions of Appendices 9 and 28 to the Compact in *Appendix 2* to the Preliminary Decree when it is issued by the Court.⁴

Finally, the Compacting Parties request two types of alterations in the proposed

Preliminary Decree that is **Exhibit 2** to the Joint Motion and Appendix 38 to the Flathead

Compact. One change has largely been explained above – that the Flathead Compact recognized

For completeness, the Compacting Parties specify that Appendix 29 is <u>not</u> included in the exchange of Appendices described here because the rights reflected therein were not intended to be part of the Tribal water rights decreed by this Court. Flathead Compact, Appendix 29 at 1 (top).

² A new last sentence would be added to the abstract that is Appendix 9: "THE OWNERSHIP AND PRIORITY DATE OF THE WATER RIGHT FOR THE 90,000 ACRE-FEET PER YEAR ALLOCATION OF STORAGE WATER IN HUNGRY HORSE RESERVOIR IS HELD BY THE UNITED STATES BUREAU OF RECLAMATION. SEE DIVISION DD OF THE CONSOLIDATED APPROPRIATIONS ACT, 2021, PUB. L. NO. 116-260, 134 STAT. 1182, 3008-38 (MONTANA WATER RIGHTS PROTECTION ACT) AT SECTION 6."

³ The terms of the abstracts of water rights control over any inconsistent provision in the Compact. Flathead Compact, Art. III.B.

⁴ Thus upon approval, the versions of Appendices 9 and 28 in **Exhibit 4** should be exchanged for the same documents in *Appendix 2* to the proposed Preliminary Decree that is **Exhibit 2** to the Joint Motion.

the United States Congress could impose terms and conditions on the Hungry Horse Reservoir allocation that is a component of the Tribes' Flathead System Compact Water right. Flathead Compact, Art. III.C.1.c.i, vii. Thus, consistent with the Settlement Act, the Compacting Parties request that the conditions imposed by Congress on the Tribes' allocation be stated in the Preliminary Decree. A new sentence describing such conditions is in the margin⁵; it is functionally identical to the issue remark added to Appendix 9; and it is included in the revised text of the proposed Corrected Preliminary Decree that is attached as **Exhibit 5** to the Joint Motion.

The second type of change the Compacting Parties request is to make corrections to the Preliminary Decree attached to the Flathead Compact as Appendix 38, because various provisions had errors when closely compared to the relevant article of the Compact. The Preliminary Decree is based on the Flathead Compact, Article VII.B, and the Decree should therefore track the Compact. The Preliminary Decree recognizes that any difference between the Decree and the Compact is controlled by the Compact language. **Exhibit 2** to the Joint Motion, Preliminary Decree, at 40 (section V). The Compacting Parties therefore seek to have the Court issue a Preliminary Decree that more accurately states the pertinent provisions of the Flathead Compact. In **Exhibit 6**, the Compacting Parties have summarized the typos, formatting convention errors, inadvertent omissions, and paraphrases in the Preliminary Decree that we desire to correct. The Compacting Parties have made these rectifications in the Corrected

⁻

⁵ A new sentence would be added to the Preliminary Decree at Part III.C.1.c.vii: "Congress specified that the ownership and priority date of the Water Right for the 90,000 acre-feet per year allocation is held by the United States Bureau of Reclamation. See Division DD of the Consolidated Appropriations Act, 2021, Pub. L. No. 116-260, 134 Stat. 1182, 3008-38 (Montana Water Rights Protection Act) at section 6."

Preliminary Decree that is attached to the Joint Motion as **Exhibit 5**. The intended result is to provide the Court and the potentially affected water users with a Corrected Preliminary Decree that is a slightly more precise recitation of the relevant Flathead Compact text and to have that used in the special proceeding.⁶ Thus, the Compacting Parties request that the Court issue a Preliminary Decree in the consolidated basins under § 85-2-231(2), MCA, as found in **Exhibit 2** and as corrected with **Exhibits 4 & 5**.

Consistent with § 85-2-232, MCA, the Compacting Parties have provided in another motion filed contemporaneously herewith the scope and timing of the requisite notice of the Preliminary Decree of the Tribal water rights. See Joint Motion for Approval of Process to Provide Notice of Special Proceedings for Consideration of the Confederated Salish and Kootenai Tribes of the Flathead Reservation-State of Montana-United States Compact. After the expiration of the notice period for the Preliminary Decree, the Compacting Parties request that the Court hold timely hearings under § 85-2-233(1)(a), MCA, regarding any objections filed to the Preliminary Decree. Approval of the Tribal water rights is appropriate because they are fair, adequate, reasonable, and conform to applicable law. Entry of the proposed decree as a final judgment is appropriate when the Court has resolved all of the objections that may be filed in response to the Notice of Entry of the Preliminary Decree. Then the Court should issue a final judgment under Rule 54(b), Mont. R. Civ. P., accepting the Tribal water rights recognized in the Flathead Compact.

⁶ To implement the Compacting Parties' request, **Exhibit 5**, the Corrected Preliminary Decree, would replace **Exhibit 2**, the Preliminary Decree that accompanied the Flathead Compact, as the Preliminary Decree that is to be issued by the Water Court and subject to review.

Joint Mem. in Supp. of Joint Mot. for Incorporation of the Flathead Compact into Prelim. and Final Decrees, Create Special Proceeding for the Flathead Compact, and Hold a Hearing on any Objections to the Prelim. Decree Page 12

CONCLUSION

For the reasons stated in the Joint Motion and this Memorandum, and for any other reason appearing to the Court, the Compacting Parties respectfully request that the Water Court issue an order granting the Joint Motion and entering the proposed Order for the Commencement of Special Proceedings and adopting the proposed Corrected Preliminary Decree and related abstracts that are submitted herewith.

Dated: March 14, 2022

Respectfully submitted,

/s/ David W. Harder

David W. Harder
Senior Attorney for Legal Issues
U.S. Department of Justice
Indian Resources Section
Environment & Natural Resources Division
999 18th St.
South Terrace, Suite 370
Denver, Colorado 80202
(303) 844-1372
david.harder@usdoj.gov
Attorney for United States of America

/s/ Daniel Decker

Daniel Decker Melissa Schlichting Christina M. Courville Attorney for the Confederated Salish and Kootenai Tribes of the Flathead Reservation

/s/ Molly M. Kelly

Molly M. Kelly Joslyn Hunt Attorneys for the State of Montana

CERTIFICATE OF SERVICE

I hereby certify that on March 14, 2022, I served a true and correct copy of the foregoing *Joint* Memorandum in Support of Joint Motion for Incorporation of the Confederated Salish and Kootenai Tribes of the Flathead Reservation-State of Montana-United States Compact Into Preliminary and Final Decrees, for Commencement of a Special Proceeding on such Decrees, and for a Hearing on Any Objections to the Preliminary Decree by first-class mail, postage prepaid, upon the following persons:

Duane Mecham Department of Interior Office of Regional Solicitor 601 SW 2ND AVE., STE 1950 Portland, OR 97204 503-231-6299

Duane.mecham@sol.doi.gov


Daniel J. Decker Melissa Schlichting Christina M. Courville Confederated Salish and Kootenai Tribes Tribal Legal Department **PO Box 278** Pablo, MT 59855 406-675-2700 Daniel.decker@cskt.org Melissa.Schlichting@cskt.org Christina.Courville@cskt.org

Molly Kelly Joslyn Hunt Legal Counsel State of Montana Department of Natural Resources and Conservation 1539 Eleventh Avenue, P.O. Box 201601 Helena, Montana 59601 (406) 444-5785 molly.kelly2@mt.gov Joslyn.Hunt@mt.gov

Emily Jones Special Assistant Attorney General Jones Law Firm 115 N. Broadway, Suite 410 Billings, MT 59101 emily@joneslawmt.com

Walter E. Congdon Lake County Commission Civil Attorney 106 4th Ave. East Polson, MT 59860

/s/ Amber Engelkes Amber Engelkes, Paralegal Specialist



Montana Water Court PO Box 1389 Bozeman, MT 59771-1389 1-800-624-3270 (In-state only) (406) 586-4364 FAX: (406) 522-4131

IN THE WATER COURT OF THE STATE OF MONTANA CONFDERATED SALISH AND KOOTENAI TRIBES—STATE OF MONTANA-UNITED STATES COMPACT

IN THE MATTER OF THE ADJUDICATION OF THE EXISTING AND RESERVED RIGHTS TO THE USE OF WATER, BOTH SURFACE AND UNDERGROUND, OF THE CONFDERATED) SALISH AND KOOTENAI TRIBES OF THE FLATHEAD INDIAN RESERVATION WITHIN THE STATE OF MONTANA)	E NO. WC-2021-01
-------------------------------------------------------------------------------------------------------------------------------------------------------------------------------------------------------------------------------------------------	------------------

PRELIMINARY DECREE AND ORDER FOR THE COMMENCEMENT OF SPECIAL PROCEEDINGS FOR CONSIDERATION OF THE CONFDERATED SALISH AND KOOTENAI TRIBES-STATE OF MONTANA-UNITED STATES COMPACT

THIS MATTER came before the Court on the motion of the Confederated Salish and Kootenai Tribes of the Flathead Reservation ("Tribes"), the State of Montana, and the United States of America to commence the proceedings required under applicable law to review and approve the water rights of the Tribes, quantified in the Compact among the Tribes, State, and United States found at § 85-20-1901, MCA ("Flathead Compact"). The Court, based on the submissions of the Tribes, the State, and the United States, and being otherwise advised in these matters, FINDS, CONCLUDES, and ORDERS as follows:

FINDINGS OF FACT AND CONCLUSIONS OF LAW

1. The Tribes, the State, and the United States (the "Compacting Parties") have concluded a Compact settling the water right claims of the Tribes, its members, and allottees, and

of the United States on behalf of the Tribes, its members, and allottees, in accordance with § 85-2-702, MCA. The Flathead Compact was ratified by the Montana Legislature in 2015 (codified at § 85-20-1901, MCA), by the Congress of the United States on December 27, 2020 (P.L. 116-260, Title V, Division DD) ("Montana Water Rights Protection Act"), and by the Tribe by Resolution 21-023 of its Council on December 29, 2020. The Secretary of the United States Department of the Interior approved the Flathead Compact on September 17, 2021, after completing the review process required by section 4 of the Montana Water Rights Protection Act.

2. On March 15, 2022, the Compacting Parties initiated the Water Court process required under the Montana Water Rights Protection Act and Montana law to settle the water rights of the Tribes by filing in the Water Court a Joint Motion for Incorporation of the Confederated Salish and Kootenai Tribes' Compact into Preliminary and Final Decrees, for Commencement of a Special Proceeding on such Decrees, and for a Hearing on any Objections to the Preliminary Decree. The Compacting Parties asked the Water Court to adopt a procedure allowing consolidation of the nine basins encompassed by the Compact water rights and two additional basins that can be impacted by the Tribal water rights into a single judicial unit, in accordance with § 85-2-215, MCA, and the issuance of a Preliminary Decree within this judicial unit for the water rights defined in the Flathead Compact. This procedure is consistent with the requirements of Article VII.B of the Flathead Compact and has been utilized in the review of other water rights settled through compacts entered into between the State and the United States regarding federal agencies' rights, and between several Montana Tribes, the State and the United States regarding various tribal rights. See, e.g., Northern Cheyenne (No. WC-93-1); Fort Peck (No. WC-92-1); National Park Service (No. WC-94-1); Chippewa Cree (No. WC-2000-01); Red

Rock Lakes (No. WC-2002-02); Benton Lakes/Black Coulee (No. WC-2002-04); Forest Service (No. WC-2007-3); Bureau of Land Management (No. WC-2008-10); National Bison Range (No. WC-2011-01); Crow (No. WC-2012-06); Bowdoin (No. WC 2013-04); Charles M. Russell (No. WC 2015-05); Upper Missouri Breaks (No. WC 2015-06); and Blackfeet (No. WC 2018-06).

- 3. The Compacting Parties asked in their Joint Motion that the Court include the water rights quantified in the Flathead Compact in the final decrees for the following nine basins:
 - a. Basin 76D, Kootenai River;
 - b. Basin 76E, Rock Creek;
 - c. Basin 76F, Blackfoot River;
 - d. Basin 76J, South Fork, Flathead River;
 - e. Basin 76K, Swan River;
 - f. Basin 76L, Flathead River, below Flathead Lake
 - g. Basin 76LJ, Flathead River, Flathead Lake and above;
 - h. Basin 76M, Clark Fork River, between Blackfoot and Flathead Rivers; and
 - i. Basin 76N, lower Clark Fork River, below Flathead River.
- 4. The Compacting Parties also demonstrated that in two other basins the Tribal water rights can impact water users upstream. These basins are Basin 76G, Clark Fork River, above Blackfoot River, and Basin 76GJ, Flint Creek. Thus, the Court should consolidate the review relating to the Preliminary Decree emanating from the Flathead Compact into a special proceeding pursuant to § 85-2-215, MCA, that encompasses all eleven of the basins where the Tribal water rights are and where impacts could be felt.
- 5. The Court finds that the Compacting Parties have established special circumstances as to why the Court should adopt procedures for consideration of the Flathead

Compact as a single preliminary decree, rather than piecemeal in eleven separate preliminary decrees in the normal adjudication of the basins affected. While the Court is unable to accord priority status to all claims in the adjudication, significant reasons exist to prioritize the water rights quantified in the Flathead Compact in a separate proceeding.

First, the requested procedure is consistent with the procedures adopted for reviewing the water rights quantified in other compacts, such as Northern Cheyenne (No. WC-93-1); Fort Peck (No. WC-92-1); National Park Service (No. WC-94-1); Chippewa Cree (No. WC-2000-01); Red Rock Lakes (No. WC-2002-02); Benton Lakes/Black Coulee (No. WC-2002-04); Forest Service (No. WC-2007-3); Bureau of Land Management (No. WC-2008-10); National Bison Range (No. WC-2011-01); Crow (No. WC-2012-06); Bowdoin (No. WC 2013-04); Charles M. Russell (No. WC 2015-05); Upper Missouri Breaks (No. WC 2015-06); and Blackfeet (No. WC 2018-06).

Second, differences between the geographic and hydrologic divisions associated with the adjudication and the settlement process authorized by the Montana Legislature warrant special proceedings to allow integration of settlements into decrees. Section 85-2-702, MCA authorizes the Reserved Water Rights Compact Commission to enter into negotiations with Indian Tribes claiming reserved water rights in Montana on a government-to-government basis. This approach can lead to agreements that track political boundaries or are consistent with key legal documents rather than only the basin boundaries utilized in the adjudication. The Flathead Compact includes water rights in nine Water Court basins and those rights can affect water uses in two other basins. The Compact also includes general provisions that apply to water rights in each basin. Eleven separate considerations of the same provisions could lead to conflicting interpretations and to duplication of effort.

Third, the eleven basins affected by the Flathead Compact are in various stages of the adjudication process. Two of the eleven basins have not been decreed (Basins 76L and 76LJ), while in the other nine basins, the Water Court has issued various types of decrees over a long period of time and that are in various stages of having objections to claims resolved.

Consideration of the Flathead Compact on a basin-by-basin approach would occur over an extended period of time. Background information necessary to evaluate the water rights settled in the Flathead Compact could become stale.

Fourth, time is of the essence in this matter. Under the Flathead Compact, Art. VII.B.1, the proposed decree must be approved by the Water Court within three years of submission or it becomes voidable. And under the Montana Water Rights Protection Act, §§ 10(b)(1)(A) and 10(f), if the Water Court has not "approved the Compact in a manner from which no further appeal may be taken" by January 2032, the federal and tribal waivers of claims are void and the federal approval of the settlement is no longer effective, absent further agreement among the Parties. It is not clear whether the eleven basins will have final decrees issued within these two time frames. If the Court were to stay the proceeding on the Flathead Compact until all the decrees in the eleven basins were issued in the normal course of the adjudication process, the approval, ratification, and confirmation of the entire Flathead Compact could expire before the water rights quantified in the Compact could even be considered by the Water Court in all respects.

Fifth, expenditure of a large amount of the funds made available under the federal legislation for a significant number of important projects are not allowed until the Preliminary Decree has become final in the Water Court. Montana Water Rights Protection Act, §§ 8(b)(2),

8(e), 8(h)(3) – (13), and 9(a). A special proceeding on the Flathead Compact will allow for direct consideration of the Tribes' water rights.

Sixth, the United States, through the Department of Justice, is willing to pay the costs of mailing personal notice to the water rights holders in the eleven Basins, and for the publication of notice for a period of no less than once each week for three consecutive weeks in twenty-one newspapers to have these water rights confirmed on a timely basis.

- 6. Issuance of a preliminary decree containing the Flathead Compact as authorized by § 85-2-231, MCA is a reasonable and appropriate measure to commence a process that will lead to the approval and incorporation of the Flathead Compact into Montana's general water right adjudication effort or to the Compact's disapproval.
- 7. The Compacting Parties have demonstrated good cause for entry of an order of commencement and a Preliminary Decree in this matter pursuant to § 85-2-218(1)(b), MCA.
- 8. Commencement of this proceeding is consistent with prior Water Court practice in approving and incorporating reserved water rights quantified in compacts into the Montana Adjudication.
- 9. Prioritization of this decree for issuance furthers the intent of the 2015 Montana Legislature in approving the Flathead Compact and incorporating it into the Montana Code. It is fitting and timely to issue the Preliminary Decree now to incorporate the relevant provisions of the Compact into the Water Court Adjudication.
- 10. This Court has the authority to order the commencement of Special Proceedings under §§ 3-7-224(2) and 85-2-231, MCA.
- 11. The Compacting Parties have demonstrated good cause to make corrections to the Preliminary Decree attached to the Flathead Compact as Appendix 38 and several of the

Appendices to the Compact. First, the Montana Water Rights Protection Act directed several changes to the Flathead Compact that must be reflected in the Preliminary Decree that is the subject of the special proceedings created herein. The Flathead Compact specifically authorized such changes by Congress for the component of the Tribal water rights that is an allocation of water from the Bureau of Reclamation's Hungry Horse project. Article III.C.1.c.vii. As to the changes to Appendices 28 and 29, to reduce the Tribal water rights, those are authorized by Congress' power under federal law. Regarding the requested corrections to the Preliminary Decree attached to the Flathead Compact as Appendix 38, these are warranted to have the Preliminary Decree more precisely track the Compact. This is consistent with Article VII.B of the Flathead Compact that directs that the Preliminary Decree include Article III of the Compact and any other portions of the Compact that control administration of the Tribal water rights. A more accurate recitation of the Tribal water rights and limitations on those rights from the Flathead Compact in the Preliminary Decree furthers the intent of the Compact.

WHEREFORE, for good cause shown, the Court hereby enters the following:

<u>ORDER</u>

- 12. The Court grants the Compacting Parties' motion to commence these proceedings to consider the Flathead Compact. The Court sets forth in this Order the initial set of procedures necessary to commence the proceedings and to provide notice of the Flathead Compact in accordance with § 85-2-232, MCA.
- 13. The water rights quantified in the Flathead Compact shall be incorporated into a Preliminary Decree in those basins in which a source for a water right set forth in the Compact is located or in which the Tribal water rights could affect water users. Those basins are: Basin 76D, Kootenai River; Basin 76E, Rock Creek; Basin 76F, Blackfoot River; Basin 76G, Clark

Fork River (above Blackfoot River); Basin 76GJ, Flint Creek; Basin 76J, Flathead River (South Fork); Basin 76K, Swan River; Basin 76L, Flathead River (below Flathead Lake); Basin 76LJ, Flathead River (to and including Flathead Lake); Basin 76M, Clark Fork River (between Blackfoot and Flathead Rivers); and Basin 76N, lower Clark Fork River (below Flathead River). These basins are hereinafter collectively referred to as the "CSKT Basins."

- 14. For the purposes of these proceedings, the Court consolidates the CSKT Basins into a single judicial unit in accordance with § 85-2-215, MCA. In accordance with § 85-2-218(1) and (3), MCA, the Court hereby designates the CSKT Basins as a priority basin for the purposes of these proceedings.
- 15. For the purposes of these proceedings and in accordance with § 85-2-231(3), MCA, the Court hereby designates all of the water rights quantified in the Flathead Compact as a single class of claims within the CSKT Basins.
- 16. The following provisions of the Montana Water Rights Protection Act impose conditions on and clarify several of the water rights recognized in the Flathead Compact:

SEC. 6. STORAGE ALLOCATION FROM HUNGRY HORSE RESERVOIR

(a) STORAGE ALLOCATION TO TRIBES.—

- (1) IN GENERAL.—Subject to paragraph (2), the Secretary shall allocate to the Tribes 90,000 acre-feet per year, as measured at the Hungry Horse Dam, of storage water in Hungry Horse Reservoir for use by the Tribes for any beneficial purpose on or off the Reservation under a water right held by the United States and managed by the Bureau of Reclamation.
 - (2) LIMITATIONS.—The allocation under paragraph (1) shall be subject to—
 - (A) Appendix 7 to the Compact, entitled "Flathead Basin Tribal Depletions Study", prepared by the Bureau of Reclamation, and dated September 2012; and
 - (B) Appendix 8 to the Compact, entitled "Hungry Horse Reservoir, Montana: Biological Impact Evaluation and Operational Constraints for a proposed 90,000-acrefoot withdrawal", prepared by the State, as revised on September 14, 2011.
- (b) TREATMENT.—
- (1) IN GENERAL.—The allocation under subsection (a) shall be considered to be part of the Tribal Water Right.
- (2) ADMINISTRATION.—The Tribes shall administer the water allocated under subsection (a) in accordance with, and subject to the limitations of, the Compact and this Act.

(c) ALLOCATION AGREEMENT.—

- (1) IN GENERAL.—As a condition of receiving the allocation under subsection (a), the Tribes shall enter into an agreement with the Secretary to establish the terms and conditions of the allocation, in accordance with the Compact and this Act.
- (2) INCLUSIONS.—The agreement under paragraph (1) shall include provisions establishing that—
 - (A) the agreement shall be without a limit as to a term;
 - (B) the Tribes, and not the United States, shall be entitled to all consideration due to the Tribes under any lease, contract, or agreement entered into by the Tribes pursuant to subsection (d);
 - (C) the United States shall have no obligation to monitor, administer, or account for—
 - (i) any funds received by the Tribes as consideration under any lease, contract, or agreement entered into by the Tribes pursuant to subsection (d); or
 - (ii) the expenditure of those funds;
 - (D) if the capacity or function of any facility of Hungry Horse Reservoir or Hungry Horse Dam is significantly reduced, or is anticipated to be significantly reduced, for an extended period of time, the Tribes shall have the same storage rights as other storage contractors with respect to the allocation under subsection (a);
 - (E) the costs associated with the construction and operation of the storage facilities at Hungry Horse Reservoir and Hungry Horse Dam allocable to the Tribes shall be nonreimbursable;
 - (F) no water service capital charge shall be due or payable for the agreement or any water allocated under subsection (a), regardless of whether that water is delivered for use by the Tribes or under a lease, contract, or by an agreement entered into by the Tribes pursuant to subsection (d);
 - (G) the Tribes shall not be required to make payments to the United States for the agreement or any water allocated under subsection (a), except for each acre-foot of stored water leased or transferred for industrial purposes;
 - (H) for each acre-foot of stored water leased by the Tribes for industrial purposes—
 - (i) the Tribes shall pay annually to the United States an amount sufficient to cover the proportionate share of the annual operation, maintenance, and replacement costs for the Hungry Horse Project allocable to that quantity of water; and
 - (ii) the annual payments of the Tribes shall be reviewed and adjusted, as appropriate, to reflect the actual operation, maintenance, and replacement costs for the Hungry Horse Project; and
 - (I) the costs described in subparagraphs (G) and (H) shall not apply to any lease or transfer for industrial purposes to—
 - (i) any entity of the Tribes; or
 - (ii) any entity wholly owned by the Tribes.

SEC. 10. WAIVERS AND RELEASES OF CLAIMS.

(a) WAIVERS AND RELEASES.—

(4) CERTAIN OFF-RESERVATION WATER RIGHTS.—

- (A) IN GENERAL.—Notwithstanding the confirmation of the water rights of the Tribes described in Appendices 28 and 29 to the Compact, as consideration for recognition of the Tribal Water Right and other benefits described in the Compact and this Act, the Tribes shall relinquish any right, title, or claim to the water rights located within the Flathead basin and described in those appendices.
- (B) REQUIREMENT.—The water rights described in subparagraph (A) shall be held solely by the State.
- 17. In order to present the appropriate Preliminary Decree and abstracts of the Tribal water rights, the Court directs that the Preliminary Decree that is the subject of the special proceedings authorized in this Order is the document attached to the Compacting Parties' Joint Motion as Exhibit 5. The appendices to the Preliminary Decree shall be the three appendices attached to the Compacting Parties' Joint Motion, Exhibit 2. The Court further orders that Appendices 9 and 28 that are attached to the Compacting Parties' Joint Motion as Exhibit 4 should be substituted for the same documents in Exhibit 2, Appendix 2.
- 18. The Court, in a forthcoming, separate order, shall outline the necessary process to provide notice to the potentially affected water users in the CSKT Basins.
- 19. All proceedings following the issuance of this Order shall be pursuant to the further order of the Court.
- 20. Nothing herein constitutes approval of the Flathead Compact, the Preliminary Decree of the Compact, or any objections thereto.

D	1 0	
DATED this	day of	, 2022

Stephen R. Brown Associate Water Judge

Exhibit 2, Appendix 1

85-20-1901. Water rights compact entered into by the Confederated Salish and Kootenai Tribes of the Flathead Reservation, Montana, the State of Montana, and the United States ratified.

This Compact is entered into by and among the Confederated Salish and Kootenai Tribes of the Flathead Reservation, Montana, the State of Montana, and the United State of America to settle all existing claims to water of or on behalf of the Confederated Salish and Kootenai Tribes within the State of Montana.

ARTICLE I – RECITALS

WHEREAS, pursuant to the Hellgate Treaty of 1855, 12 Stat. 975, the Confederated Salish and Kootenai Tribes reserved the Flathead Indian Reservation; and

WHEREAS, the Confederated Salish and Kootenai Tribes claim aboriginal water rights and, pursuant to said Treaty, reserved water rights to fulfill the purposes of the Treaty and the Reservation; and

WHEREAS, in 1979, the United States, on its own behalf and on behalf of the Confederated Salish and Kootenai Tribes, their members and Allottees brought suit in the United States District Court for the District of Montana to obtain a final determination of the Tribes' water rights claims, see United States v. Abell, No. CIV-79-33-M (filed April 5, 1979); and

WHEREAS, as a result of Congressional action and subsequent judicial interpretation, state courts have been found to possess, under certain circumstances, adjudicatory jurisdiction over federal reserved water rights held in trust by the United States for the benefit of Indians; see, McCarran Amendment 43 U.S.C. 666; Colorado River Conservation District v. United States, 424 U.S. 800 (1976); Arizona v. San Carlos Apache Tribe, 463 U.S. 545 (1983); and

WHEREAS, the State of Montana initiated a general stream adjudication pursuant to the provisions of Chapter 697, Laws of Montana 1979, which includes claims regarding the Confederated Salish and Kootenai Tribes' water rights; and

WHEREAS, the Montana Reserved Water Rights Compact Commission, under 85-2-702(1), MCA, is authorized to negotiate settlement of water rights claims filed by Indian tribes or filed on their behalf by the United States claiming reserved waters within the State of Montana; and

WHEREAS, the Federal district court litigation was stayed in 1983 pending the outcome of Montana State court water adjudication proceedings, see Northern Cheyenne v. Adsit, 721 F.2d 1187 (9th Cir.1983); and

WHEREAS, the adjudication of Confederated Salish and Kootenai Tribes' water rights in the State court proceeding has been stayed while negotiations are proceeding to conclude a compact resolving all water rights claims of the Confederated Salish and Kootenai Tribes; and

WHEREAS, the Confederated Salish and Kootenai Tribes, or their duly designated representatives, have authority to negotiate the Compact and the Tribal Council has the authority to execute this Compact pursuant to Article 6, Section 1, subsections (a), (c), and (u) of the Constitution and Bylaws of the Confederated Salish and Kootenai Tribes said Constitution adopted and approved under Section 16 of the Act of June 18, 1934 (48 Stat. 984), as amended; and

WHEREAS, the United States Attorney General, or a duly designated official of the United States Department of Justice, has authority to execute this Compact on behalf of the United States pursuant to the authority to settle litigation contained in 28 U.S.C. 516-17 and the Federal legislation ratifying this Compact identified in Article VIII.B; and

WHEREAS, the Secretary of the Interior, or a duly designated official of the United States Department of the Interior, has authority to execute this Compact on behalf of the United States Department of the Interior pursuant to 43 U.S.C. 1457, inter alia, and appropriate Federal legislation ratifying this Compact as identified in Article VIII.B; and

WHEREAS, the Confederated Salish and Kootenai Tribes, the State of Montana, and the United States agree that the Tribal Water Right and other water rights described in this Compact, subject to the provisions of the Act of Congress identified in Article VIII.B, is in satisfaction of the water rights claims of the Tribes, their members and Allottees, and of the United States on behalf of the Tribes and their members and Allottees; and

WHEREAS, the Parties agree that it is in the best interest of all Parties that the water rights claims of the Confederated Salish and Kootenai Tribes be settled through agreement between and among the Tribes, the State of Montana, and the United States; and

WHEREAS, the Parties agree that there is a clear hydrological interrelationship between the surface water and Groundwater of the Reservation, and each use of water on the Reservation may affect water use by all water users on the Reservation; and

WHEREAS, the Parties agree that prudent and knowledgeable conservation, management, and protection of the water resources of the Reservation are essential to the health and welfare of all residents of the Reservation; and

WHEREAS, the Parties seek to secure to all residents of the Reservation the quiet enjoyment of the use of waters of the Reservation for beneficial uses; and

WHEREAS, the Parties agree to protect Tribal Instream Flows, Existing Uses, and Historic Farm Deliveries to Flathead Indian Irrigation Project irrigators; and

WHEREAS, the Parties desire to create a unitary administration system that would provide a single system for the appropriation and administration of the waters of the Reservation and for the establishment and maintenance of a single system of centralized records for all water uses of the Reservation regardless of whether the use is based on State or Federal law.

NOW THEREFORE, the Parties agree to enter into the Compact for the purpose of settling the water rights claims of the Confederated Salish and Kootenai Tribes, their members, and Allottees of the Flathead Indian Reservation, and of the United States on behalf of the Tribes, their members and Allottees, and to provide the necessary foundation for the establishment of a board composed of Tribal and State appointed representatives to provide for the unified administration of all water resources on the Reservation.

ARTICLE II - DEFINITIONS

The following definitions shall apply for purposes of the Compact:

- 1. "Acre-foot" or "Acre-feet" means the amount of water necessary to cover one acre to a depth of one foot and is equivalent to 43,560 cubic feet of water.
- 2. "Adaptive Management" means an ongoing process of decision-making, based on water measurement and accounting designed to continuously manage and improve the allocation of water between Instream Flows, Minimum Reservoir Pool Elevations, and FIIP Water Use Rights pursuant to the Adaptive Management Appendix 3.5.
- 3. "Allottee" or "Allottees" means an owner of an interest in a tract of land held in trust by the United States which was allotted pursuant to the Act of April 23, 1904, 33 Stat. 302, as amended, or the Act of February 25, 1920, 41 Stat. 452, as amended.
- 4. "Alternate Value" means, as applied to the consensual agreements provided for by Article III.G.3, the quantity of water allowed under a claim decreed by the Montana Water Court or water right granted by the DNRC.
- 5. "Appropriation Right" means a right to appropriate water issued by the Water Management Board pursuant to the terms of this Compact and the Law of Administration.
- 6. "Arising Under State Law" means, as applied to a water right, a water right created under Montana law or a water right held by a nonmember of the Tribes on land not held in trust by the United States for the Tribes or a Tribal member and for which a claim was required to be filed in the Montana general stream adjudication.
- 7. "Basin 76D" means the hydrologic Basin 76D, including the Kootenai River and its tributaries, as shown in Appendix 1.
- 8. "Basin 76E" means the hydrologic Basin 76E, including Rock Creek and its tributaries, as shown in Appendix 1.
- 9. "Basin 76F" means the hydrologic Basin 76F, including the Blackfoot River and its tributaries, as shown in Appendix 1.
- 10. "Basin 76G" means the hydrologic Basin 76G, including the Clark Fork River above the Blackfoot River, and its tributaries, as shown in Appendix 1.

- 11. "Basin 76GJ" means the hydrologic Basin 76GJ, including Flint Creek and its tributaries, as shown in Appendix 1.
- 12. "Basin 76H" means the hydrologic Basin 76H, including the Bitterroot River and its tributaries, as shown in Appendix 1.
- 13. "Basin 76I" means the hydrologic Basin 76I, including the Middle Fork of the Flathead River and its tributaries, as shown in Appendix 1.
- 14. "Basin 76J" means the hydrologic Basin 76J, including the South Fork of the Flathead River and its tributaries, as shown in Appendix 1.
- 15. "Basin 76K" means the hydrologic Basin 76K, including the Swan River and its tributaries, as shown in Appendix 1.
- 16. "Basin 76L" means the hydrologic Basin 76L, including the Flathead River below Flathead Lake, and its tributaries, as shown in Appendix 1.
- 17. "Basin 76LJ" means the hydrologic Basin 76LJ, including the Flathead River to and including Flathead Lake, and its tributaries, as shown in Appendix 1.
- 18. "Basin 76M" means the hydrologic Basin 76M, including the Clark Fork River between the Blackfoot River and the Flathead River, and its tributaries, as shown in Appendix 1.
- 19. "Basin 76N" means the hydrologic Basin 76N, including the Clark Fork River below the Flathead River, and its tributaries, as shown in Appendix 1.
- 20. "Call" means the right of the holder of a water right with a senior priority date and an immediate need for a use of water to require a holder of a water right with a junior priority date to refrain from appropriating water otherwise physically available until the senior water right is satisfied.
- 21. "Cfs" means cubic feet per second.
- 22. "Change in Use" means an authorized change in the point of diversion, the place of use, the period of use, the purpose of use, or the place of storage of an Appropriation Right issued by the Water Management Board under this Compact and the Law of Administration, or of an Existing Use. A changed water right retains the original priority date of that right.
- 23. "Compact" means this water rights settlement entered into by the Confederated Salish and Kootenai Tribes, the State and the United States.
- 24. "Compact Implementation Technical Team" or "CITT" means the entity established by this Compact to plan and advise the Project Operator on the implementation of FIIP Operational Improvements, Rehabilitation and Betterment, and Adaptive Management. The CITT duties and responsibilities are defined in more detail in Appendix 3.5.

- 25. "Compact Management Committee" or "CMC" means the entity described in Article IV.G.5 formed to provide policy and administrative oversight of the CITT.
- 26. "Court of Competent Jurisdiction" means a State or Tribal court that otherwise has jurisdiction over the matter so long as the parties to the dispute to be submitted to that court consent to its exercise of jurisdiction, but if no such court exists, a Federal court.
- 27. "DNRC" means the Montana Department of Natural Resources and Conservation, or any successor agency.
- 28. "Effective Date" means the date on which the Compact is finally approved by the Tribes, by the State, and by the United States, and on which the Law of Administration has been enacted and taken effect as the law of the State and the Tribes, whichever date is latest.
- 29. "Existing Use" means a use of water under color of Tribal, State or Federal law in existence as of the Effective Date, including uses in existence on that date that are eligible for either of the registration processes set forth in the Law of Administration; provided that any portion of a Water Right Arising Under State Law within the Reservation that is, at any point after the date the ratification of the Compact by the Montana Legislature takes effect under State law, voluntarily relinquished or is legally determined to be abandoned, relinquished, or have otherwise ceased to exist, shall be stricken from the relevant basin decree as a Water Right Arising Under State Law and be entitled to no further protection as such a right or as an Existing Use.
- 30. "Flathead Indian Irrigation Project" or "FIIP" means the irrigation project developed by the United States to irrigate lands within the Reservation pursuant to the Act of April 23, 1904, Public Law 58-159, 33 Stat. 302 (1904), and the Act of May 29, 1908, Public Law 60-156, 35 Stat. 441 (1908), and includes, but is not limited to, all lands, reservoirs, easements, rights-of-way, canals, ditches, laterals, or any other FIIP facilities (whether situated on or off the Reservation), headgates, pipelines, pumps, buildings, heavy equipment, vehicles, supplies, records or copies of records and all other physical, tangible objects, whether of real or personal property, used in the management and operation of the FIIP.
- 31. "FIIP Influence Area" means the lands influenced by the operations of the FIIP as identified on the map attached hereto as Appendix 2.
- 32. "FIIP Water Use Right" means the water right set forth in Article III.C.1.a that is dedicated to use by the FIIP and FIIP irrigators and includes uses of water for irrigation and Incidental Purposes allowed by the FIIP through water service contracts. This water right is the source for the entitlement to delivery of available irrigation water for assessed parcels as provided by Article IV.D.2.
- 33. "Flathead Indian Reservation" or "Reservation" means all land within the exterior boundaries of the Indian Reservation established under the July 16, 1855 Treaty of Hellgate (12 Stat. 975), notwithstanding the issuance of any patent, and including rights-of-way running through the Reservation.

- 34. "Flathead Reservation Water Management Board," "Water Management Board," or "Board" means the entity established by this Compact and the Law of Administration to administer the use of all water rights on the Reservation upon the Effective Date.
- 35. "Flathead System Compact Water" means that portion of the Tribal Water Right consisting of 229,383 Acre-feet per year that the Tribes may withdraw from the Flathead River or Flathead Lake, which includes up to 90,000 Acre-feet per year stored in Hungry Horse Reservoir, with a maximum total volume consumed of 128,158 Acre-feet per year.
- 36. "Historic Farm Deliveries" means the aggregate annual volume of water for irrigation and Incidental Purposes on the FIIP that was delivered to all farm turnouts within an individual River Diversion Allowance Area prior to the date the ratification of the Compact by the Montana Legislature takes effect under State law. Historic Farm Deliveries include historic crop consumption and estimated standard rates of on-farm conveyance and irrigation application inefficiencies and are used to evaluate RDA values pursuant to Article IV.D.1.e. Historic Farm Delivery volumes are specified in Appendix 3.3.
- 37. "Groundwater" means any water that is beneath the surface of the earth.
- 38. "High Mountain Lakes" means those lakes shown in Appendix 17.
- 39. "Hungry Horse Dam" means the dam that is a part of the Hungry Horse Project.
- 40. "Hungry Horse Project" means that project authorized by the Act of June 5, 1944 (58 Stat. 270, Public Law 78-329) to be constructed and operated by the US Bureau of Reclamation. The Act of May 29, 1958 (Public Law 85-428) amended the authorizing act to make Hungry Horse a Reclamation project subject to Reclamation laws.
- 41. "Hungry Horse Reservoir" means the reservoir that is a part of the Hungry Horse Project.
- 42. "Incidental Purpose(s)" means water delivered through or diverted from FIIP facilities for purposes incidental to irrigation, including but not limited to Rehabilitation and Betterment, and lawn and garden purposes allowed by the FIIP through water service contracts.
- 43. "Individual Indian Owner" means a Tribal member and his or her heirs or an Allottee and his or her heirs who is an owner of an interest in trust or restricted lands and who has a documented use of the Tribal Water Right registered pursuant to the terms of this Compact and the Law of Administration.
- 44. "Instream Flow" means a stream flow retained in a watercourse to benefit the aquatic environment. Instream Flow may include Natural Flow or streamflow affected by regulation, diversion, or other modification. A water right for Instream Flow purposes is quantified for a stream reach and measured for enforcement purposes at a specified point.

- 45. "Law of Administration" or "Unitary Administration and Management Ordinance" means the body of laws enacted by both the State and the Tribes to provide for the administration of surface water and Groundwater within the Reservation, that are both materially consistent with the substantive provisions of Appendix 4.
- 46. "Lease" means, as applied to the Tribal Water Right, an authorization for a Person or Persons to use any part of the Tribal Water Right through a service contract, temporary assignment, or other similar agreement of limited duration.
- 47. "MFWP" means the Montana Department of Fish, Wildlife, and Parks, or any successor agency.
- 48. "Minimum Enforceable Instream Flows" or "MEFs" means the schedule of monthly minimum enforceable streamflow levels that are set forth in Appendix 3.1.
- 49. "Minimum Reservoir Pool Elevations" means the minimum pool water elevations for FIIP reservoirs specified in the table attached hereto as Appendix 3.1 and abstracts of water right attached hereto as Appendix 15.
- 50. "Natural Flow" means the rate and volume of water movement past a specified point on a natural stream, produced from a drainage area for which there have been no effects caused by diversion, storage, import, export, return flow, or changes in consumptive use.
- 51. "New Development" means the development of a use of the Tribal Water Right set forth in the Compact, from any source, commencing after the Effective Date, and encompasses all uses of the Tribal Water Right not included within the definition of Existing Use.
- 52. "Operational Improvements" means practices that improve the ability of the Project Operator to plan for and manage water storage and allocation between Instream Flows and FIIP Water Use Rights. Operational Improvements address water supply planning, reservoir management, Instream Flow management, water accounting and reporting, Stock Water delivery, irrigation wastewater, measurement at diversion works, water measurement at farm delivery locations, and water measurement at irrigation wasteways. Operational Improvements are set forth in the schedule attached hereto as Appendix 3.4.
- 53. "Parties" means the Tribes, the State, and the United States.
- 54. "Person" means an individual or any other entity, public or private, including the Tribes, the State, and the United States, and all officers, agents and departments of each sovereign.
- 55. "Project Operator" means the entity with the legal authority and responsibility to operate the Flathead Indian Irrigation Project.
- 56. "Reallocated Water" means the water from that portion of any given FIIP diversion or RDA that is made available through increased efficiency resulting from Rehabilitation and Betterment projects.

- 57. "Rehabilitation and Betterment" means both irrigation facility upgrades that improve water management and operational control at irrigation diversion works, and irrigation facility upgrades to reduce losses in conveyance of water from irrigation sources of supply to irrigation points of use. Rehabilitation and Betterment actions include, but are not limited to, reconstruction, replacement, and automation at irrigation diversion works; lining of open canals; and placement of open canals in pipe.
- 58. "River Diversion Allowance" or "RDA" means initially the volume of water identified in Appendix 3.2 and defined for wet, normal and dry Natural Flow years that is necessary to be diverted or pumped to supply the FIIP Water Use Right. As Reallocated Water is made available through Rehabilitation and Betterment, the RDA is the amount defined in Appendix 3.2, reduced by the volume of Reallocated Water made available by a particular Rehabilitation and Betterment project.
- 59. "River Diversion Allowance Area" or "RDA Area" means geographic divisions of the FIIP to which water is diverted. RDA Areas are depicted in Appendix 3.2.
- 60. "Secretary" means the Secretary of the United States Department of the Interior, or the Secretary's duly authorized representative.
- 61. "Shared Shortages" means a water management procedure to be applied when water supply is insufficient to satisfy both MEFs and RDAs simultaneously.
- 62. "State" means the State of Montana and all officers, agencies, departments and political subdivisions thereof.
- 63. "Stock Water" means water used for livestock.
- 64. "Target Instream Flows" or "TIFs" means the schedule of monthly Instream Flow levels, defined for normal and wet Natural Flow years that are identified in Appendix 3.1.
- 65. "Tribal Council" means the duly elected governing body of the Confederated Salish and Kootenai Tribes of the Flathead Reservation, Montana.
- 66. "Tribal Natural Resources Department" means the governmental subdivision of the Tribes authorized by Tribal Ordinance No. 78-B, as amended, or any successor agency.
- 67. "Tribal Water Right" means the water rights of the Confederated Salish and Kootenai Tribes, including any Tribal member or Allottee, the basis of which are federal law, as set forth in Article III.A, Article III.C.1.a through j, Article III.C.1.k.i, Article III.C.1.l.i, Article III.D.1 through 3 and Article III.D.7 and 8. The term "Tribal Water Right" also includes those rights identified in Article III.H that are appurtenant to lands taken into trust by the United States on behalf of the Tribes.
- 68. "Tribes" means the Confederated Salish and Kootenai Tribes of the Flathead Reservation, Montana, and all officers, agencies, and departments thereof.

- 69. "United States" means the Federal government and all officers, agencies and departments thereof.
- 70. "Water Rights Arising Under State Law" means those valid water rights Arising Under State Law existing as of the Effective Date and not subsequently relinquished or abandoned, as those rights are: decreed or to be decreed by the Montana Water Court pursuant to 85-2-234, MCA; permitted by the DNRC; exempted from filing in the Montana general stream adjudication pursuant to 85-2-222, MCA; or excepted from the permitting process pursuant to 85-2-306, MCA.
- 71. "Wetland" means an area that is inundated or saturated by surface water or Groundwater at a frequency and duration sufficient to support, and that under normal circumstances does support, a prevalence of vegetation typically adapted for life in saturated soil conditions. Wetlands generally include swamps, marshes, bogs and similar areas.

ARTICLE III - WATER RIGHTS OF THE TRIBES

The water rights of the Tribes quantified in Article III are composed of two parts: water rights whose basis is Federal law that are defined and referred to as the Tribal Water Right and those Water Rights Arising Under State Law identified in Article III.C.1.k.ii, III.C.1.l.ii, III.D.4, 5, and 6, and III.H.

- A. Religious or Cultural Uses. The Tribal Water Right described in this Article III includes all traditional, religious, or cultural uses of water by members of the Confederated Salish and Kootenai Tribes within Montana. Individual exercises of traditional, religious, or cultural uses are exempt from the Registration process contained in the Law of Administration.
- B. Abstracts of Water Right. Abstracts of water right appended to this Compact are a substantive element of this Compact. The language of the abstracts, including all informational remarks, shall control in the event of any inconsistency between the Compact and the abstracts of water right; provided however, that the Parties upon written mutual agreement may make technical corrections to the abstracts prior to the Parties submission to the Montana Water Court of the motion for entry of the Proposed Decree identified in Article VII.B. Such modifications are pursuant to, and shall not be deemed an amendment of, this Compact.
- C. Basins 76L and 76 LJ and Flathead Indian Irrigation Project Irrigation Water Diversions from Basins 76F and 76N.

1. Quantification.

a. Flathead Indian Irrigation Project. The Tribes have the right to water that is supplied to the Flathead Indian Irrigation Project to be used for such purposes in such volumes and flow rates and from such sources of supply as identified in the abstracts of water right attached hereto as Appendix 5. The FIIP will serve up to, but not more than 135,000 acres. The exercise of this portion of the Tribal Water Right shall be satisfied by meeting the RDA values for each RDA Area described in Appendix 3.2 as evaluated pursuant to Article IV.D.1.e, and is subject to Article IV.D through F.

The priority date for the portion of the Tribal Water Right used by the FIIP is July 16, 1855.

- b. Existing Uses by the Tribes, their Members and Allottees.
 - i. The Tribal Water Right includes all Existing Uses by the Tribes, their members and Allottees that are not Water Rights Arising Under State Law and are not otherwise specifically quantified in other sections of this Article III.
 - ii. Water Rights Arising Under State Law held by the Tribes, their members and Allottees will be satisfied pursuant to their own terms as finally decreed by the Montana Water Court or permitted by the DNRC.
 - iii. For each Existing Use identified in Article III.C.1.b.i to be valid and enforceable, the Tribes, or each Tribal member or Allottee claiming such an Existing Use, shall complete the process for the registration of uses of the Tribal Water Right set forth in the Law of Administration. Such uses include but are not limited to irrigation, Stock Water, domestic, commercial, municipal and industrial purposes, as well as those historically irrigated allotments that are held for individuals in trust by the United States that are not served by the FIIP and that are identified on the map and table attached hereto as Appendix 6.
 - iv. Uses of the Tribal Water Right for which abstracts are appended to this Compact, including uses on the FIIP, are exempt from the registration requirement set forth in Article III.C.1.b.iii.
 - v. The priority date for water uses registered pursuant to Article III.C.1.b.iii and the Law of Administration is July 16, 1855.
- c. Flathead System Compact Water. The Tribes have a direct flow water right from the Flathead River with the following elements:

Source of Water: Flathead River, Flathead Lake, and the South Fork of the Flathead River up to Hungry Horse Reservoir

Point of Diversion: From Flathead Lake or the Flathead River, either on or off of the Reservation

Purpose: Any beneficial use

Diversion Volume: 229,383 Acre-feet per year

Depletion Volume: 128,158 Acre-feet per year

Period of Diversion and Depletion: January 1 through December 31

- i. As part of the Tribal Water Right quantified in this Article III.C.1.c, the Tribes shall be entitled to an allocation of 90,000 Acre-feet per year, as measured at the Hungry Horse Dam, of storage water in Hungry Horse Reservoir.
- ii. This water right shall be used in a manner that ensures impacts associated with the exercise of this water right are no greater than those identified in model run: Natural Q + 90K of the United States Bureau of Reclamation's Final Flathead Basin Depletions Study (USBR, October 2012), attached hereto as Appendix 7. In the event that the impacts exceed those identified in model run: Natural Q + 90K of the United States Bureau of Reclamation's Final Flathead Basin Depletions Study, the use of the water right set forth in this Article III.C.1.c shall be reduced in such amounts as are necessary to immediately achieve impacts that are no greater than those identified in model run: Natural Q + 90K of the United States Bureau of Reclamation's Final Flathead Basin Depletions Study.
- iii. The releases of the stored water identified in Article III.C.1.c.i shall be limited in accordance with the "Biological Impact Evaluation and Operational Constraints for a proposed 90,000 Acre-foot withdrawal" (State of Montana, September 14, 2011) attached hereto as Appendix 8. The Parties upon mutual written agreement, and in conformance with other applicable provisions of law including but not limited to the Endangered Species Act of 1973, 16 U.S.C. 1531, et seq. (ESA), may amend the Biological Impact Evaluation Constraints identified in the September 14, 2011 report. Such modifications are pursuant to, and shall not be deemed an amendment of, this Compact.
- iv. The exercise of this water right shall conform with the minimum instream flow schedules, as measured at the USGS gaging station on the Flathead River at Columbia Falls (12363000) and the USGS gaging station on the Flathead River at Polson (12372000) as identified in Tables 3 through 6 of Appendix 7, as well as the minimum flow requirements set forth in Table 5 that must also be met downstream at the USGS gaging station on the Flathead River at Perma (123887000). The exercise of this water right shall also conform to the ramping rates, as measured below Kerr and Hungry Horse Dams, and identified in Tables 3 through 6 of Appendix 7. In the event that the minimum instream flow schedules or ramping rates are not met, the use of the water right set forth in this Article III.C.1.c shall be suspended until such time as those minimum instream flow schedules and ramping rates are achieved. The Parties upon mutual written agreement, and in conformance with applicable ESA and Federal Energy Regulatory Commission licensing requirements for the three previously identified sites, may amend the limitations for releases from Hungry Horse Reservoir that are required to conform with minimum instream flow and ramping rate schedules at these sites. Such modifications are pursuant to, and shall not be deemed an amendment of, this Compact.
- v. The exercise of this water right shall also conform with the Flathead Lake filling criteria identified on page 12 of Appendix 7.

- vi. The Tribes may use any amount of the stored water identified in Article III.C.1.c.i that is not necessary to be released each year pursuant to the provisions of Article III.C.1.c.ii through v, for any beneficial purpose, subject to the terms and conditions of this Compact.
- vii. Use of the 90,000 Acre-feet of water from Hungry Horse Reservoir is subject to the approval of, and any terms and conditions specified by, Congress.
- viii. The priority date for Flathead System Compact Water is July 16, 1855.
- ix. Any development by the Tribes of this Flathead System Compact Water Right outside the boundaries of the Reservation shall be pursuant to Article IV.B.5.c.
- x. The Parties agree that nothing in this Compact precludes the Tribes from leasing Flathead System Compact Water to FIIP irrigators.
- xi. The abstract of water right for this Flathead System Compact Water Right is attached hereto as Appendix 9.
- d. Instream Flow Rights on Reservation.
 - i. Natural Instream Flows. The Tribes have Instream Flow rights in the quantities and locations identified in the abstracts of water right attached hereto as Appendix 10.
 - ii. FIIP Instream Flows. The Tribes have Instream Flow rights in the quantities and locations identified in the abstracts of water right attached hereto as Appendix 11. The exercise of this portion of the Tribal Water Right is subject to Article IV.C through F.
 - iii. Other Instream Flows. The Tribes have Instream Flow rights in the quantities and locations identified in the abstracts of water right attached hereto as Appendix 12. The Parties agree that a right identified in Appendix 12 shall only become enforceable on the date that an enforceable flow schedule for that right has been established pursuant to the process set forth in the Law of Administration, Section 2-1-115 of this Ordinance, for the development of such enforceable schedules.
 - iv. Interim Instream Flows. Until such time as the Instream Flow water rights set forth in Article III.C.1.d.ii become enforceable pursuant to Article IV.C, the Tribes shall be entitled to enforce the interim Instream Flows contained in Appendix 13 consistent with the provisions in Article IV.C and IV.E. The Tribes and the United States shall enforce these interim Instream Flows pursuant to Appendix 13 or existing practice as of December 31, 2014, and as described in the protocols in Appendix 14.

- v. The priority date for the Instream Flow water rights set forth in this Article III.C.1.d is time immemorial.
- e. Minimum Reservoir Pool Elevations in Flathead Indian Irrigation Project Reservoirs.
 - i. The Tribes have the right to water necessary to maintain Minimum Reservoir Pool Elevations for FIIP reservoirs in the quantities and locations set forth in the table and abstracts of water right attached hereto as Appendix 15. The exercise of this portion of the Tribal Water Right is subject to Article IV.C and E and superseding Federal law allowing for regulation of reservoir elevations.
 - ii. The Minimum Reservoir Pool Elevations will become enforceable according to the schedule attached hereto as Appendix 3.4.
 - iii. The priority date for the water rights set forth in this Article III.C.1.e is July 16, 1855.
 - iv. Until such time as the Minimum Reservoir Pool Elevations set forth in Article III.C.1.e become enforceable pursuant to Article IV.C, the Tribes shall be entitled to enforce those interim reservoir pool elevations identified in Appendix 13. The Tribes and the United States shall enforce these interim reservoir pool elevations only pursuant to Appendix 13 or existing practice as of December 31, 2014, and subject to superseding Federal law allowing for regulation of reservoir elevations.
- f. Wetland Water Right. The Tribes have the right to all naturally occurring water necessary to maintain the Wetlands identified in the abstracts of water right attached hereto as Appendix 16. The priority date for the Wetland water rights set forth in this Article III.C.1.f is time immemorial.
- g. High Mountain Lakes Water Right. The Tribes have the right to all naturally occurring water necessary to maintain the High Mountain Lakes identified in the abstracts of water right attached hereto as Appendix 17. The priority date for the High Mountain Lakes water rights set forth in this Article III.C.1.g is time immemorial
- h. Flathead Lake. The Tribes have the right to all naturally occurring water necessary to maintain the level of the entirety of Flathead Lake at an elevation of 2,883 feet as described in the abstract of water right attached hereto as Appendix 18. The priority date for the Flathead Lake water right set forth in this Article III.C.1.h is time immemorial.
- i. Boulder Creek Hydroelectric Project. The Tribes have the right to water necessary to operate the Boulder Creek Hydroelectric Project as identified in the abstracts of water right attached hereto as Appendix 19. The priority date for the Boulder Creek Hydroelectric Project water right set forth in this Article III.C.1.i is July 16, 1855.

- j. Hellroaring Hydroelectric Project. The Tribes have the right to water necessary to operate the Hellroaring Hydroelectric Project as identified in the abstracts of water right attached hereto as Appendix 20. The priority date for the Hellroaring Hydroelectric Project water right set forth in this Article III.C.1.j is July 16, 1855.
- k. Wetlands Appurtenant to Lands Owned by Montana Fish Wildlife and Parks.
 - i. The Tribes and Montana Fish Wildlife and Parks (MFWP) have the right to all naturally occurring water necessary to maintain the Wetlands identified in the abstracts of water right attached hereto as Appendix 21. The priority date for Wetland water rights appurtenant to lands owned by MFWP is time immemorial.
 - ii. Upon the Effective Date, the Tribes shall be added as a co-owner with MFWP of water right number 76L 153988-00, the abstract of which is attached hereto as Appendix 22. MFWP shall make reasonable efforts to defend this right in the Montana general stream adjudication. The Tribes have the right but not the duty to participate in the defense of this right in the Montana general stream adjudication.
 - iii. The Tribes shall be added in an expeditious manner as a co-owner to any water right with a fish or fish and wildlife purpose that is appurtenant to land acquired by MFWP on the Reservation after the Effective Date.
 - iv. The Tribes shall be added in an expeditious manner as a co-owner to any Wetlands water right acquired by MFWP pursuant to the Law of Administration after the Effective Date.
 - v. MFWP shall be the sole entity entitled to manage the water rights identified in Article III.C.1.k. The recognition of these co-owned water rights does not confer on the Tribes any authority over the management of the MFWP-owned lands to which these water rights are appurtenant.
 - vi. MFWP shall meet and confer with the Tribes on a biennial basis, or on such other timeframe as the Tribes and MFWP may mutually agree, to discuss the exercise of these water rights. Such modifications to the meeting schedule are pursuant to, and shall not be deemed an amendment of, this Compact.
- 1. Wetlands Appurtenant to Lands Owned by Department of Interior Fish and Wildlife Service.
 - i. The Tribes and the Department of the Interior's Fish and Wildlife Service (FWS) have the right to all naturally occurring water necessary to maintain the Wetlands identified in the abstracts of water right attached hereto as Appendix 23. The priority date for Wetland water rights appurtenant to lands owned by FWS is time immemorial.

- ii. Upon the Effective Date, the Tribes shall be added as a co-owner with FWS of water right numbers 76L 99338 00, 76L 99339 00, and 76L 99340 00, the abstracts of which are attached hereto as Appendix 24. FWS shall make reasonable efforts to defend these rights in the Montana general stream adjudication. The Tribes have the right but not the duty to participate in the defense of these rights in the Montana general stream adjudication.
- iii. The Tribes shall be added in an expeditious manner as a co-owner to any water right with a fish or fish and wildlife purpose that is appurtenant to land acquired by FWS on the Reservation after the Effective Date.
- iv. The Tribes shall be added in an expeditious manner as a co-owner to any Wetlands water right acquired by FWS pursuant to the Law of Administration, after the Effective Date.
- v. FWS shall be the sole entity entitled to manage the water rights identified in this Article III.C.1.l. The recognition of these co-owned water rights does not confer on the Tribes any authority over the management of the FWS-owned lands to which these water rights are appurtenant.
- vi. FWS shall meet and confer with the Tribes on a biennial basis, or on such other timeframe as the Tribes and FWS may mutually agree, to discuss the exercise of these water rights. Such modifications to the meeting schedule are pursuant to, and shall not be deemed an amendment of, this Compact.
- D. Instream Flow Water Rights Off of the Reservation.
 - 1. Mainstem Instream Flow Right in the Kootenai River (Basin 76D). The Tribes have an Instream Flow water right for the mainstem of the Kootenai River for the reach and with the associated flow rates set forth in the abstract of water right attached hereto as Appendix 25. The measurement point for this water right is USGS streamflow gage #12305000 located at Leonia, Idaho.
 - a. The priority date for this water right is time immemorial.
 - b. The period of use of this water right is January 1 to December 31 of each year.
 - c. The purpose of this water right is for the maintenance and enhancement of fish habitat to benefit the instream fishery. This right shall not be changed to any other or additional purpose, changed to consumptive use, or transferred to different ownership.
 - d. The point of diversion and place of use for this water right is instream. This water right shall not be exercised in conjunction with any artificial diversion.
 - e. The ability to enforce this right shall be suspended so long as Libby Dam remains in existence and the Army Corps of Engineers' operations of that dam are conducted

consistently with the 2008 Federal Columbia River Power System Biological Opinion, the 2010 updated Biological Opinion, and the 2014 Supplemental Federal Columbia River Power System Biological Opinion, specifically as described in Reasonable and Prudent Alternative Action (RPA) No. 4 (Storage Project Operations), Table No. 1 (Libby Dam), including the Northwest Power and Conservation Council's 2003 mainstem amendments to the Columbia River Basin Fish and Wildlife Program, or any subsequent Biological Opinion(s) governing the same RPAs and Operations.

f. In the event of changes to the U.S. Army Corps of Engineers' (Corps) responsibilities under the ESA, such as the delisting of resident and anadromous fish species, that no longer require the Corps to operate Libby Dam pursuant to ESA section 7 biological opinions or other substantive ESA requirements, the United States, acting through the Corps, the Tribes, and the State shall establish written protocols and understandings on meeting and enforcing the Tribes' mainstem Instream Flow right in the Kootenai River while also ensuring that the Corps' operations of Libby Dam meet all Federal statutory and regulatory requirements and obligations. Provided however, that any such enforcement protocol shall not alter the limitations on Call set forth in Article III.D.1.g. The establishment of such protocols and understandings are pursuant to, and shall not be deemed an amendment of, this Compact.

- g. Should the suspension on enforcement set forth in Article III.D.1.e be lifted due to the removal of Libby Dam, this water right may be exercised to make a Call only against junior users whose point of diversion is from the mainstem of the Kootenai River and not its tributaries, the purpose of whose rights is irrigation and whose source of supply is surface water, or against junior users the purpose of whose rights is irrigation, whose source of supply is Groundwater that is connected to the mainstem of the Kootenai River, and whose flow rate is greater than 100 gallons per minute.
- h. Call may be made only when the average daily flow drops below the enforceable level for the previous 24-hour period.
- 2. Mainstem Instream Flow Right in the Swan River (Basin 76K). The Tribes have an Instream Flow water right for the reach of the mainstem of the Swan River with the associated flow rates set forth in the abstract of water right attached hereto as Appendix 26. The measurement point for this water right is USGS streamflow gage #12370000 located immediately below Swan Lake near Big Fork, Montana.
 - a. The priority date for this water right is time immemorial.
 - b. The period of use of this water right is January 1 to December 31 of each year.
 - c. The purpose of this water right is for the maintenance and enhancement of fish habitat to benefit the instream fishery. This right shall not be changed to any other or additional purpose, changed to consumptive use, or transferred to different ownership.

- d. The point of diversion and place of use for this water right is instream. This water right shall not be exercised in conjunction with any artificial diversion.
- e. The Tribes, and/or the United States on behalf of the Tribes, shall be entitled to make a Call to enforce this water right only against junior users the purpose of whose rights is irrigation and whose source of supply is surface water, or against junior users the purpose of whose rights is irrigation, whose source of supply is Groundwater connected to surface sources in Basin 76K and whose flow rate is greater than 100 gallons per minute.
- f. Call may be made only when the average daily flow drops below the enforceable level for the previous 24-hour period.
- 3. Mainstem Instream Flow Right in the Lower Clark Fork River (Basins 76M and 76N). The Tribes have a 5000 cfs Instream Flow water right for the reach of the mainstem of the Clark Fork River as set forth in the abstract of water right attached hereto as Appendix 27. The measurement point for this water right is USGS streamflow gage #12391950 located immediately below Cabinet Gorge Dam in Idaho.
 - a. The priority date for this water right is time immemorial.
 - b. The period of use of this water right is January 1 to December 31 of each year.
 - c. The purpose of this water right is for the maintenance and enhancement of fish habitat to benefit the instream fishery. This right shall not be changed to any other or additional purpose, changed to consumptive use, or transferred to different ownership.
 - d. The point of diversion and place of use for this water right is instream. This water right shall not be exercised in conjunction with any artificial diversion.
 - e. The Tribes, and/or the United States on behalf of the Tribes, shall be entitled to make a Call to enforce this water right only against junior users whose point of diversion is from the mainstem of the Clark Fork River and not its tributaries, the purpose of whose rights is irrigation and whose source of supply is surface water, or against junior users the purpose of whose rights is irrigation, whose source of supply is Groundwater connected to the mainstem of the Clark Fork River and whose flow rate is greater than 100 gallons per minute.
 - f. Call may be made only when the average daily flow drops below the enforceable level for the previous 24-hour period.
 - g. For so long as the Cabinet Gorge and Noxon Dams remain in existence, the enforceable level of this right is a flow rate equal to the lesser of 5000 cfs or the minimum flow level established by the FERC as a condition on the license for the Cabinet Gorge and Noxon Dams as that license condition may be modified over time.

- 4. Co-ownership of Instream and Public Recreation Water Rights Held by MFWP.
 - a. Upon the Effective Date, the Tribes shall be added as a co-owner with MFWP of the Water Rights Arising Under State Law held by MFWP for Instream Flow and recreation purposes that are identified on the tables attached hereto as Appendix 28 and Appendix 29. Nothing in this co-ownership changes any of the other elements of these Water Rights Arising Under State Law, including their priority dates or flow rates.
 - i. The Water Rights Arising Under State Law identified in Appendix 28 shall be included as part of the proposed decree to be filed with the Montana Water Court pursuant to Article VII.B.1.
 - ii. The Water Rights Arising Under State Law identified in Appendix 29 shall proceed through the Montana general stream adjudication as though they were not included in this Compact. MFWP shall make reasonable efforts to defend each of these rights identified in Appendix 29 in the Montana general stream adjudication. The Tribes have the right but not the duty to participate in the defense of these rights in the Montana general stream adjudication.
 - b. As co-owners, the Tribes and MFWP shall meet and confer on a biennial basis, or on such other timeframe as the Tribes and MFWP may mutually agree, to discuss the exercise of the rights identified in Article III.D.4.a, with a goal of establishing a joint plan for the exercise of these rights. Notwithstanding this planning process, the Tribes and MFWP each retain(s) the unilateral right to exercise each water right identified in Article III.D.4.a as each deem(s) appropriate, but neither the Tribes nor MFWP has any affirmative duty to take any particular action in regard to the exercise of any of these rights.
- 5. Co-ownership of Water Right Number 76M 94404-00 (Milltown Dam) in Basin 76G (Upper Clark Fork).
 - a. Upon the date the ratification of this Compact by the Montana Legislature becomes effective under State law, Water Right Arising Under State Law number 76M 94404-00 is changed as follows: the right is split into two separate active and enforceable Water Rights Arising Under State Law, 76M 94404-01 and 76M 94404-02, and the original water right elements are changed to support the maintenance and enhancement of fish habitat and take the form of two enforceable hydrographs. The elements of the changed and split water right are set forth in the two water rights abstracts attached hereto as Appendix 30. The measurement point for 76M 94404-01 is the USGS gage #12334550 at Turah, Montana, and the measurement point for 76M 94404-02 is the USGS gage #1234000 at Bonner, Montana.
 - i. The period of use of these water rights is January 1 to December 31 of each year.
 - ii. The point of diversion and place of use for these water rights is instream.

- iii. These water rights shall not be exercised in conjunction with any artificial diversion.
- iv. MFWP, and the Tribes after they become co-owners, and subject to the limitation on enforcement set forth in Article III.D.5.c, shall be entitled to make a Call to enforce these water rights only against junior users the purpose of whose rights is irrigation and whose source of supply is surface water, or against junior users the purpose of whose rights is irrigation, whose source of supply is Groundwater and whose flow rate is greater than 100 gallons per minute.
- v. The enforceable levels of these water rights are identified in the table attached hereto as Appendix 31. The minimum enforceable level of this right is 700 cfs at the location of USGS gage #1234000 at Bonner, and 500 cfs at the location of USGS gage #12334550 at Turah.
- vi. Call may be initiated on the day following a five-consecutive-day-period in which four out of five average daily river flows fall below their respective daily enforceable hydrograph values. Call may persist until such time as two average daily flows of the previous five-consecutive-day-period are in excess of their respective enforceable hydrograph values.
- b. Upon the Effective Date, the Tribes shall be a co-owner with MFWP of these water rights. As co-owners, the Tribes and MFWP shall meet and confer on a biennial basis, or on such other timeframe as the Tribes and MFWP may mutually agree to, regarding the exercise of these rights, with a goal of establishing a joint plan for the exercise of these rights. The establishment of such a plan is pursuant to, and shall not be deemed an amendment of, this Compact. Notwithstanding this planning process, the Tribes and MFWP each retains the unilateral right to exercise these water rights as each deems appropriate, but neither the Tribes nor MFWP has any affirmative duty to take any particular action in regard to the exercise of these rights.
- c. The ability to enforce these rights shall be suspended for a period of 10 years from the date the ratification of this Compact by the Montana Legislature becomes effective under State law. During and after this period, the Tribes and MFWP shall engage with other stakeholders in the Upper Clark Fork Basin on water management subjects including, but not limited to, drought planning and the exercise of these water rights in conjunction with the other water rights in the Upper Clark Fork Basin.
- d. For any analysis of the legal availability of water in the Upper Clark Fork Basin, these rights shall be considered to have a combined year-round flow rate of 2,000 cfs as measured at the location of USGS gauge #12340500 below the confluence of the Blackfoot and Clark Fork Rivers.
- e. No owner of these water rights, acting independently or jointly, shall be entitled to lease, sell or change the purpose of these water rights.

- f. The Water Rights Arising Under State Law identified in this Article III.D.5 shall be finally decreed as part of the decree of this Compact that will be proposed to the Montana Water Court pursuant to Article VII.B.1.
- 6. Contract Rights to Stored Water Held by MFWP in Basin 76H (Bitterroot).
 - a. MFWP is a party to two contracts for the delivery of stored water from Painted Rocks Reservoir: MFWP Water Purchase Contract Painted Rocks, between MFWP and DNRC, July 12, 2004 (attached hereto as Appendix 32); and Water Purchase Contract, March 5, 1958, as amended on March 5, 1958 (attached hereto as Appendix 33). In the event that MFWP obtains an ownership interest in any water rights pursuant to these contracts or obtains an ownership interest in any water rights pursuant to any future contract for the delivery of water from Painted Rocks Reservoir, MFWP shall expeditiously take all steps necessary to add the Tribes as a co-owner of said water rights.
 - b. MFWP is a party to a contract for the delivery of stored water from Lake Como: Agreement Between the Bitterroot Irrigation District and the United States Department of the Interior, Bureau of Reclamation for the Operation of the Enlarged Storage Pool at Lake Como, July, 1994 (attached hereto as Appendix 34). In the event that MFWP obtains an ownership interest in any water rights pursuant to this contract, or obtains an ownership interest in any water rights pursuant to any future contract for delivery of water from Lake Como, MFWP shall expeditiously take all steps necessary to add the Tribes as a co-owner of said water rights.
 - c. MFWP shall manage the Painted Rocks and Como contract rights, in a prudent, biologically based and environmentally sound manner, and within the terms and conditions of these contracts. MFWP will manage in the same manner any future contracts for the delivery of water from Painted Rocks or Lake Como to which MFWP becomes a party. The Tribes are an intended beneficiary of MFWP's management of these contracts, and have the right to challenge MFWP's management decisions in a Court of Competent Jurisdiction.
 - d. MFWP shall meet and confer with the Tribes on a biennial basis, or on such other timeframe as the Tribes and MFWP may mutually agree to, regarding the management of these contract rights. Such modifications to the meeting schedule are pursuant to, and shall not be deemed an amendment of, this Compact. If the Tribes become co-owners of any water right pursuant to this Article III.D.6 of the Compact, the Tribes and MFWP shall each retain the independent right to exercise each water right as each deems appropriate. Neither the Tribes nor MFWP has any affirmative duty to take any particular action in regard to the exercise of any of such rights. The Tribes do not assume any liability arising out of or resulting from any of the contracts identified in this Article III.D.6 pertaining to co-ownership of rights to stored water in Basin 76H.
- 7. Instream Flow Right on the North Fork of Placid Creek (Basin 76F). The Tribes have an Instream Flow water right for the upper reach of the North Fork of Placid Creek with the

associated flow rates set forth in the abstract of water right attached hereto as Appendix 35. The measurement point for this water right shall be within the main channel of the North Fork of Placid Creek, below the North Fork Placid Creek FIIP Diversion located within the SE 1/4 of the NW 1/4 of the SE 1/4 of Section 29 in Township 17 North Range 16 West.

- a. The priority date for this water right is time immemorial.
- b. The period of use of this water right is January 1 to December 31 of each year.
- c. The purpose of this water right is for the maintenance and enhancement of fish habitat to benefit the instream fishery. This right shall not be changed to any other or additional purpose, changed to consumptive use, or transferred to different ownership.
- d. The point of diversion and place of use for this water right is instream. This water right shall not be exercised in conjunction with any artificial diversion.
- e. The Tribes, and/or the United States on behalf of the Tribes, shall be entitled to make a Call to enforce this water right only against junior users the purpose of whose rights is irrigation and whose source of supply is surface water of Placid Creek, or against junior users the purpose of whose rights is irrigation, whose source of supply is Groundwater connected to Placid Creek and whose flow rate is greater than 100 gallons per minute.
- f. Call may be made only when the average daily flow drops below the enforceable level for the previous 24-hour period.
- 8. Instream Flow Rights on Kootenai River Tributaries (Basin 76D). The Tribes have Instream Flow water rights for the reaches of the Kootenai River tributaries Big Creek, Boulder Creek, Steep Creek and Sutton Creek, with the associated flow rates set forth in the abstracts of water right attached hereto as Appendix 36.
 - a. The priority date for this water right is time immemorial.
 - b. The period of use of this water right is January 1 to December 31 of each year.
 - c. The purpose of this water right is for the maintenance and enhancement of fish habitat to benefit the instream fishery. This right shall not be changed to any other or additional purpose, changed to consumptive use, or transferred to different ownership.
 - d. The point of diversion and place of use for this water right is instream. This water right shall not be exercised in conjunction with any artificial diversion.
 - e. Water rights held by the United States Forest Service pursuant to the United States Forest Service-Montana Water Rights Compact, 85-20-1401, MCA, shall not be subject to Call by the Tribes and/or the United States on behalf of the Tribes.

- f. The recognition of the Instream Flow water rights in this Article III.D.8 does not confer on the Tribes any authority over the management of National Forest System lands within Basin 76D, or any claim to ownership or other rights in that land. With the exception of future diversionary uses by the United States on National Forest System lands in excess of the Forest Service's reserved rights identified in Article III.D.8.e, the Tribes hold the United States harmless for delivery of water or maintenance of flows to meet this Instream Flow water right in Basin 76D.
- E. Period of Use. The period of use of the Tribal Water Right set forth in this Article III shall be January 1 to December 31 of each year, provided however, that any portion of that water right that is dedicated to seasonal use, including irrigation use, shall have a period of use as set forth in the abstracts attached hereto as Appendix 5 or as set forth in the registration of such right pursuant to the Law of Administration, as applicable.
- F. Points and Means of Diversion. The points and means of diversion for use of the Tribal Water Right set forth in this Article III are as set forth in the abstracts of water rights attached to this Compact or as may be provided for under the Law of Administration.

G. Call Protection.

- 1. Non-Irrigators. The Tribes, on behalf of themselves and the users of any portion of the Tribal Water Right set forth in this Compact, and the United States agree to relinquish their right to exercise the Tribal Water Right to make a Call against any Water Right Arising Under State Law whose purpose(s) do(es) not include irrigation.
- 2. Groundwater Irrigators with Flow Rates Less Than or Equal to 100 Gallons Per Minute. The Tribes, on behalf of themselves and the users of any portion of the Tribal Water Right set forth in this Compact and the United States agree to relinquish their right to exercise the Tribal Water Right to make a Call against any Water Right Arising Under State Law whose purpose is irrigation and whose source of supply is Groundwater and whose flow rate is less than or equal to 100 gallons per minute.
- 3. Irrigators Within the FIIP Influence Area.
 - a. The Tribes, the United States, and the Project Operator, agree to relinquish their right to exercise the Tribal Water Right to make a Call against that portion of any Water Right Arising Under State Law identified in Article III.G.3.b that is equal to the quantity of water established as the annual FIIP quota for the current irrigation season, or an equivalent farm delivery amount within the FIIP as implemented by the Project Operator within the applicable RDA Area, or the quantity allowed under a claim decreed by the Montana Water Court or water right granted by the DNRC (an Alternate Value), whichever is less, whose owner enters into a consensual agreement as described in this Article III.G.3.

- b. Water Rights Arising Under State Law whose owners are eligible to enter into consensual agreements as described in this Article III.G.3 are those rights:
 - i. whose purpose is irrigation;
 - ii. whose point(s) of diversion or place(s) of use are within the FIIP Influence Area; and
 - iii. whose source of supply is surface water; or
 - iv. whose source of supply is Groundwater and whose flow rate is greater than 100 gallons per minute.
- c. The Tribes, the United States, and the Project Operator, agree to enter into the consensual agreement described in this Article III.G.3 with every owner of a Water Right Arising Under State Law described in Article III.G.3.b who wishes to enter into such an agreement. The following conditions shall apply to any such consensual agreement:
 - i. the owner of a Water Right Arising Under State Law that meets the criteria described in Article III.G.3.b shall measure all diversions, report the measured amount of those diversions to the Project Operator, agree to divert no more water each year than the lesser of the quantity established as the annual FIIP quota or an Alternate Value, and shall not expand water use beyond the terms of the agreement;
 - ii. the owner of a Water Right Arising Under State Law does not acquire any entitlement to any delivery or diversion of water from the FIIP, whether the water is stored or run of the river, by entering into a consensual agreement as described in this Article III.G.3;
 - iii. irrigation use pursuant to any Water Right Arising Under State Law whose owner enters into a consensual agreement as set forth in this Article III.G.3 shall be limited to the irrigation season identified annually by the FIIP and to such period of use limitation as may apply to FIIP irrigators;
 - iv. the method and frequency of measurement of the diversion must be described and occur at a reasonable level of accuracy and frequency to demonstrate that the diversion does not exceed the lesser of the annual FIIP quota for a given irrigation season or an Alternate Value; and
 - v. the agreement is permanent and is binding on the heirs and assigns of the owner of each Water Right Arising Under State Law who enters into such agreement.
- d. The entering into a consensual agreement as set forth in this subsection (3) does not relieve the owner of any claim to a Water Right Arising Under State Law that is at issue

in the Montana general stream adjudication from the obligation of prosecuting that water right claim through the Montana general stream adjudication.

- e. If a consensual agreement is entered into among the Tribes, United States, the Project Operator and the owner of a Water Right Arising Under State Law described in Article III.G.3.b prior to the issuance of the final decree for Montana Water Court Basin 76L and 76 LJ, as applicable, that agreement shall terminate as a matter of law if the claimed Water Right is terminated as a result of proceedings conducted in the Montana general stream adjudication.
- f. If a consensual agreement is entered into among the Tribes, the United States, the Project Operator, and the owner of a Water Right Arising Under State Law described in Article III.G.3.b prior to the issuance of the final decree for Montana Water Court Basin 76L and 76 LJ, as applicable, and such owner has a claim in the Montana general stream adjudication that is ultimately decreed a quantity of water for that claim less than the quantity established in the agreement, the consensual agreement shall protect only the lesser amount of water.
- g. If the owner of a Water Right Arising Under State Law described in Article III.G.3.b ceases to use that portion of that water right in excess of the lesser of the annual FIIP quota for a given irrigation season, or an Alternate Value, pursuant to a consensual agreement as set forth in Article III.G.3:
 - i. that nonuse does not represent an intent by the owner of that water right to wholly or partially abandon that water right or to not comply with the terms and conditions of that right; and
 - ii. the period of nonuse may not create or may not be added to any previous period of nonuse to create a presumption of abandonment.
- h. Any use of a Water Right Arising Under State Law subject to a consensual agreement described in this Article III.G.3 exceeding the volume of water specified in the consensual agreement shall be subject to Call by the Tribes, the United States, or the Project Operator for that amount of water in excess of the terms of the consensual agreement.
- i. A Person who has both an entitlement to the delivery of water from the FIIP and a Water Right Arising Under State Law to serve the same acreage may only protect from Call, by entering into a consensual agreement pursuant to this Article III.G.3, a total quantity of water equal to the lesser of the annual FIIP quota for a given irrigation season, or an Alternate Value, for each acre served, irrespective of whether the water applied to each acre is pursuant to that Person's FIIP delivery right or that Person's Water Right Arising Under State Law.
- 4. Water Rights Upstream of the Reservation (Basins 76I, 76J, and 76LJ). The Tribes, on behalf of themselves and the users of any portion of the Tribal Water Right set forth in this

Compact, and the United States agree to relinquish their right to exercise the Tribal Water Right to make a Call against any water right located upstream of the Flathead Reservation in Basins 76I, 76J, and 76LJ, except for those Water Rights Arising Under State Law:

- a. Whose purpose is irrigation and whose source of supply is surface water, and whose point of diversion is:
 - i. the mainstem of the Flathead River, including Flathead Lake;
 - ii. the North Fork of the Flathead River;
 - iii. the Middle Fork of the Flathead River; or
 - iv. the South Fork of the Flathead River.
- b. Whose purpose is irrigation, whose source of supply is Groundwater connected to one of the sources identified in Article III.G.4.a, and whose flow rate is greater than 100 gallons per minute.
- c. The Tribes and the United States agree that the Tribal Water Right recognized in the Compact may not be exercised to make Call against any Water Right Arising Under State Law upstream of the Flathead Reservation and located on a tributary to the Flathead River not identified in Article III.G.4.a.
- 5. Water Rights on the Little Bitterroot River Outside the Reservation (Basin 76L). The Tribes, on behalf of themselves and the users of any portion of the Tribal Water Right set forth in this Compact, and the United States agree to relinquish their right to exercise the Tribal Water Right to make a Call against any Water Right Arising Under State Law whose point of diversion is outside the Flathead Reservation and whose source of supply is the Little Bitterroot River or its tributaries.
- 6. Any Water Right Arising Under State Law the purpose of which is irrigation and that is susceptible to Call by the Tribes pursuant to Article III.D.1.g, III.D.2.e, III.D.3.e, III.D.5.a.iv, III.D.7.e, III.G.4.a, or III.G.4.b whose purpose is changed after the Effective Date to something other than irrigation shall remain susceptible to Call pursuant to the terms and conditions of this Compact as though the purpose of the Water Right Arising Under State Law was still irrigation.
- H. Water Rights Arising Under State Law Appurtenant to Lands Acquired by the Tribes. For lands acquired by the Tribes within the Reservation, the Tribes have the right to any Water Right Arising Under State Law acquired as an appurtenance to the land. Starting upon the Effective Date of the Compact, the Tribes may file a Trust Transfer form with the Board for any lands acquired by the Tribes with appurtenant Water Rights Arising Under State Law that have been taken into trust by the United States on behalf of the Tribes, as provided in the Law of Administration and the water right appurtenant to the land shall be transferred to the Tribal Water Right quantified in this Compact with a priority date of July 16, 1855, provided that the

Tribes shall continue to use the acquired water right as it was historically used or may change the use of the acquired water right pursuant to the provisions for change of use set forth in Article IV.B.4 and the Law of Administration. Such transfer does not shield the underlying right from abandonment based on acts or omissions of the holder of that water right prior to its acquisition by the Tribes.

ARTICLE IV - IMPLEMENTATION OF COMPACT

A. Trust Status of Tribal Water Right. The Tribal Water Right shall be held in trust by the United States for the benefit of the Tribes, their members and Allottees.

B. Use of Tribal Water Right.

- 1. Persons Entitled to Use the Tribal Water Right. The Tribal Water Right may be used by the Tribes, their members, Allottees, or their lessees or assigns. FIIP customers who have assessed land within the FIIP who are in compliance with the applicable BIA rules and guidelines are entitled to have delivered an equitable share of the FIIP Water Use Right as provided by Article IV.D.2.
- 2. Effect of Non-Use of the Tribal Water Right. Non-use of all or any portion of the Tribal Water Right described in Article III shall not constitute a relinquishment, forfeiture, or abandonment of such right.
- 3. Review of Registration of Existing Uses of the Tribal Water Right.
 - a. Within five (5) years after the Effective Date, the Board shall provide the DNRC with a report, in a form materially consistent with that of abstracts of water rights decreed by the Montana Water Court, of the Tribal Water Right registered pursuant to the Law of Administration as being in existence as of the Effective Date.
 - b. Within six (6) months after receipt of the report, the DNRC must agree, agree in part, or disagree with the report. If the DNRC takes no action by the end of the six-month period after the report is received, the report shall be deemed accepted. If the DNRC agrees in part or disagrees with the report, the State, the Tribes, and the United States shall meet within ninety (90) days of issuance of the DNRC's notice of disagreement in an effort to resolve the issue(s) giving rise to the disagreement. If, after meeting and conferring, the State, the Tribes, and the United States are still unable to come to agreement on the list of Existing Uses, all disagreements over the contents of the list must be brought to the Water Management Board for resolution of the dispute under Article IV.I.4.c within 180 days of the issuance of the DNRC's notice of disagreement.
- 4. Changes in Use of the Tribal Water Right. Any user of a portion of the Tribal Water Right who proposes a change of such use must seek authorization to change the use of that portion of the right. Such applications for authorization to change a use shall be heard and decided by the Board pursuant to Article IV.I.4.b of the Compact and the Law of Administration, provided that the Board may not consider any change application of

Flathead System Compact Water unless the applicant has secured the written consent of the Tribal Council to apply for a Change in Use authorization.

- 5. New Development of the Tribal Water Right.
 - a. The Tribes, or any Person with authorization from the Tribes, may develop a new use of the Tribal Water Right on the Reservation after the Effective Date. Such development may only proceed upon the issuance of an Appropriation Right for the New Development by the Board pursuant to Article IV.I.4.a and the Law of Administration.
 - b. The Tribes, or any Person with authorization from the Tribes, may develop a new use of the Flathead System Compact Water Right set forth in Article III.C.1.c off the Reservation after the Effective Date, but only after complying with the provisions of Article IV.B.5.c.
 - c. Any New Development by the Tribes of a portion of the Tribes' Flathead System Compact Water Right off the Reservation shall be treated as a change in use. The DNRC shall process each change application pursuant to the provisions of 85-2-302, 85-2-307 through 85-2-310, and 85-2-314, MCA. Prior to developing Flathead System Compact Water for beneficial use off the Reservation, the Tribes must comply with the provisions of subsections (1) through (3) and (8) through (17) of 85-2-402, MCA, as those provisions read on December 31, 2014.
 - d. In the event that, after the date the ratification of the Compact by the Montana Legislature takes effect under State law, the Montana Legislature substantively amends or repeals any of the sections identified in Article IV.B.5.c, the Tribes and the DNRC shall meet no later than 60 days after the effective date of the State legislative action amending or repealing to determine if they can agree whether the provisions of State law set forth in Article IV.B.5.c or the new provisions of State law shall govern the process for off-Reservation development of new uses of the Flathead System Compact Water Right set forth in Article III.C.1.c. In the event that the Tribes and the DNRC are unable to agree, the provisions of State law identified in Article IV.B.5.c shall remain in effect. Such modifications are pursuant to, and shall not be deemed an amendment of, this Compact.
 - e. If the Tribes' use of Flathead System Compact Water off the Reservation involves diversion works or facilities for the transport of water located off the Reservation, the Tribes shall apply for and obtain all permits, certificates, variances and other authorizations required by State laws regulating, conditioning or permitting the siting, construction, operation, alteration or use of any equipment, device, facility or associated facility proposed to use or transport water, prior to exercising a use of the Flathead System Compact Water Right off the Reservation.
- 6. Lease of the Tribal Water Right.

- a. Lease of the Tribal Water Right generally.
 - i. Pursuant to the terms and conditions of this Compact, the Tribes may Lease, for use on or off the Reservation, any portion of the Tribal Water Right set forth in Article III.C.1.a, b, i, and j; provided, that either the Tribes or its assignee, on behalf of the Tribes, first comply with the procedures for changing the use of water rights set forth in subsections iii and iv of this Article IV.B.6.a, as applicable.
 - ii. The Tribes may make or authorize a Lease of the Tribal Water Right for use within or outside the Reservation; provided that, any Lease shall be for a term not to exceed 99 years, and may include provisions authorizing renewal for an additional term not to exceed 99 years. The off-Reservation use of any portion of the Tribal Water Right is limited to a place of use within the Flathead or Clark Fork River Basins in Montana.
 - iii. A Lease of the Tribal Water Right shall not adversely affect a Water Right Arising Under State Law with a priority date before the date of the Lease or an Appropriation Right issued pursuant to this Compact with a priority date before the date of the Lease. Uses of the Tribal Water Right being exercised prior to the date of the Lease shall not be adversely affected by a Lease of the Tribal Water Right, except that the Tribes may allow uses of the Tribal Water Right on Tribally owned land to be adversely affected by declining to object to the Change in Use application associated with the Lease.
 - 1. If the Lease is for use on the Reservation, the determination of adverse effect shall be made by the Water Management Board pursuant to the process set forth regarding applications for Change in Use authorizations under the Law of Administration.
 - 2. If the Lease is for use off the Reservation, the Lease shall be treated as a change in use. The DNRC shall process each change application pursuant to the provisions of 85-2-302, 85-2-307 through 85-2-310, and 85-2-314, MCA. Prior to the lessee putting leased water to beneficial use, the Tribes or their assignee, on behalf of the Tribes, must comply with the following provisions of State law as those provisions read on December 31, 2014:
 - a. Subsections (1) through (3) and (8) through (17) of 85-2-402, MCA;
 - b. Subsections (1) through (8) of 85-2-407, MCA, provided, that the term of any such Lease may be for up to 99 years, and the DNRC may approve the renewal of such a Lease for a period of up to 99 years; and
 - c. 85-2-408, MCA, as limited by the provisions of Article IV.B.6.a.iii.2.a.
 - iv. In the event that, after the date the ratification of the Compact by the Montana Legislature takes effect under State law, the Montana Legislature substantively

amends or repeals any of the sections identified in Article IV.B.6.a.iii.2, the Tribes and the DNRC shall meet, no later than 60 days after the effective date of the State legislative action amending or repealing, to determine if they can agree whether the provisions set forth in Article IV.B.6.a.iii.2 or the new provisions of State law shall govern the process for off-Reservation Leases under this Compact. In the event that the Tribes and the DNRC are unable to agree, the provisions of Article IV.B.6.a.iii.2 shall remain in effect. Such modifications are pursuant to, and shall not be deemed an amendment of, this Compact.

- v. The Tribes or any Person using diversion works or facilities for the transportation of water located off the Reservation in connection with a use of the Tribal Water Right shall apply for and obtain all permits, certificates, variances and other authorizations required by State laws regulating, conditioning or permitting the siting, construction, operation, alteration or use of any equipment, device, or facility proposed to use or transport water, prior to exercising a use of the Tribal Water Right off the Reservation.
- b. Lease of the Tribal Water Right by an Individual Indian Owner.
 - i. An Individual Indian Owner may enter into a Lease to authorize a Person or Persons to use the Individual Indian Owner's allocated portion of the Tribal Water Right on the Reservation.
 - ii. If the lessee intends to put the water to beneficial use in a manner different than how the Individual Indian Owner had been using the water prior to the date of the Lease, the Individual Indian Owner or the lessee must comply with the provisions of the Law of Administration pertaining to securing Change in Use authorizations from the Water Management Board before the use of water may be changed.
 - iii. Any Lease entered into pursuant to subsection b of this section may be for a term not to exceed 25 years, and may include provisions authorizing renewal for an additional term not to exceed 25 years.
 - iv. A Lease of the Tribal Water Right by an Individual Indian Owner shall not adversely affect a Water Right Arising Under State Law with a priority date before the date of the Lease or an Appropriation Right issued pursuant to this Compact with a priority date before the date of the Lease. Uses of the Tribal Water Right being exercised prior to the date of the Lease shall not be adversely affected by a Lease of the Tribal Water Right by an Individual Indian Owner, except that the Tribes may allow uses of the Tribal Water Right on Tribally owned land to be adversely affected by declining to object to the Change in Use application associated with the Lease.
- c. Lease of the Flathead System Compact Water Right.

i. Pursuant to the terms and conditions of this Compact, the Tribes may Lease Flathead System Compact Water for use on or off the Reservation, provided that either the Tribes or their lessee comply with the Law of Administration and the relevant provisions of this section, as applicable.

ii. The Tribes shall make available Flathead System Compact Water for short-term Lease within the FIIP or the FIIP Influence Area pursuant to the Shared Shortages provisions set forth at Article IV.E. The Lease term may not exceed the period during which Shared Shortage provisions are in effect. The baseline annual price for this water shall be \$8 per Acre-foot plus a \$25 administrative fee per Lease as of July 1, 2015. From that date, the baseline annual price and the administrative fee shall be indexed for inflation and consequently adjusted annually on July 1st of each successive year thereafter (the Adjustment Date) by the percentage change over the previous twelve months in the most recent monthly Consumer Price Index for All Urban Consumers (CPI-U) published by the United States Department of Labor, Bureau of Labor Statistics, or such other index as the Parties may agree to use. The initial price for each Lease of any portion of the Flathead System Compact Water entered into during that year pursuant to the Shared Shortage provisions contained in Article IV.E shall be the adjusted baseline price. During the term of any given Lease, the price per Acre-foot shall continue to adjust annually on the Adjustment Date by the percentage change in the CPI-U, or such other index as the Parties may agree to use, of the previous twelve-month period. The foregoing provisions regarding the adjusted baseline price and per-Lease administrative fee shall constitute the sole and exclusive price terms of each Lease entered under this Article IV.B.6.c.ii. Any modifications of the index are pursuant to, and shall not be deemed an amendment of, this Compact.

iii. The Tribes may make or authorize a Lease of the Tribal Water Right for use within or outside the Reservation; provided that, any Lease shall be for a term not to exceed 99 years, and may include provisions authorizing renewal for an additional term not to exceed 99 years. The off-Reservation use of any portion of the Tribal Water Right is limited to a place of use within the Flathead or Clark Fork River Basins in Montana.

iv. If the Lease is for a portion of the Tribes' Flathead System Compact Water right to be delivered wholly from water stored in Hungry Horse Reservoir, the Tribes shall provide notice to the DNRC and the Water Management Board, in advance of the effective date of the Lease, of the terms of the Lease and any modifications thereto or termination thereof. For Leases lasting one irrigation season or less, notice to the DNRC and the Water Management Board shall be provided as far in advance as practicable. For Leases lasting longer than one year, notice shall be provided to the DNRC and the Water Management Board by the later of 120 days prior to the date on which the Lease is to take effect or March 31 of the year in which the Lease is to take effect. The point of delivery for a Lease shall be the outlet works at the Hungry Horse Dam. If disputes arise between or among holders of Water Rights Arising Under State Law as to the reasonable transmission and

carriage losses from the point of delivery to the place of use of the Lease, the district court pursuant to its powers and duties under Title 85, Chapter 5, MCA, shall calculate such losses.

- v. Any Lease or portion of a Lease to be delivered from water stored in Hungry Horse Reservoir is subject to reduction due to conditions defined in Appendix 8 on a pro rata basis as set forth in Article III.C.1.c.iii.
- vi. If the Lease is for the off-Reservation use of a portion of the Tribes' Flathead System Compact Water right to be delivered from a combination of stored water and direct flow water from the Flathead River, or exclusively from direct flow water from the Flathead River, the Lease shall be treated as a change in use as it pertains to the use of the direct flow water. The DNRC shall process each change application pursuant to the provisions of 85-2-302, 85-2-307 through 85-2-310, and 85-2-314, MCA. Prior to the lessee putting leased water to beneficial use, the Tribes or the lessee must comply with the following provisions of State law as those provisions read on December 31, 2014:
 - 1. Subsections (1) through (3) and (8) through (17) of 85-2-402, MCA;
 - 2. Subsections (1) through (8) of 85-2-407, MCA, provided, however, that the term of any such Lease may be for up to 99 years, and the DNRC may approve the renewal of such a Lease for a period of up to 99 years; and
 - 3. 85-2-408, MCA, as limited by the provisions of Article IV.B.6.c.vi.1.

vii. In the event that, after the date the ratification of the Compact by the Montana Legislature takes effect under State law, the Montana Legislature substantively amends or repeals any of the sections identified in Article IV.B.6.c.vi.1 through 3, the Tribes and the DNRC shall meet no later than 60 days after the effective date of the State legislative action amending or repealing to determine if they can agree whether the provisions set forth in Article IV.B.6.c.vi.1 through 3 or the new provisions of State law shall govern the process for off-Reservation Leases under this Compact. In the event that the Tribes and the DNRC are unable to agree, the provisions of Article IV.B.6.c.vi.1 through 3 shall remain in effect. Any agreed upon modifications are pursuant to, and shall not be deemed an amendment of, this Compact.

viii. The Tribes or any Person using diversion works or facilities for the transportation of water located off the Reservation in connection with a use of the Flathead System Compact Water Right shall apply for and obtain all permits, certificates, variances and other authorizations required by State laws regulating, conditioning or permitting the siting, construction, operation, alteration or use of any equipment, device, or facility proposed to use or transport water, prior to exercising a use of the Flathead System Compact Water Right off the Reservation.

- 7. Lease of 11,000 Acre-Feet per Year of Water From Hungry Horse Reservoir for Off-Reservation Mitigation.
 - a. The Tribes shall make available for Lease off the Reservation 11,000 Acre-feet of the water identified in Article III.C.1.c.i stored in Hungry Horse Reservoir pursuant to the process, and subject to the terms and conditions, set forth in this Article IV.B.7.
 - b. The water identified in Article IV.B.7.a shall be available for the mitigation of net depletions arising from new or existing domestic, commercial, municipal and/or industrial uses of water at any point in the Flathead or Clark Fork Basins in Montana for which the 11,000 Acre-feet per year of water is capable of providing mitigation.
 - c. The DNRC, under Title 85, MCA, shall retain the responsibility for determining if, when, where, and how much mitigation water is needed for any proposed new development and if the water identified in Article IV.B.7.a meets the appropriate mitigation criteria for any proposed mitigation plan.
 - d. The water identified in Article IV.B.7.a is subject to reduction due to conditions defined in Appendix 8 on a pro rata basis as set forth in Article III.C.1.c.iii.
 - e. The mechanism for entering into a Lease for any portion of the water set forth in this Article IV.B.7.a shall be as follows:
 - i. Any interested Person may approach the Tribes, through the Tribal Lands Department or successor Tribal department, to negotiate a Lease of a portion of this water;
 - ii. The baseline annual per Acre-foot price for this water shall be set at \$40 as of July 1, 2015. From that date, the baseline price shall be indexed for inflation and consequently adjusted annually on July 1st of each year thereafter (the Adjustment Date) by the percentage change over the previous year in the most recent monthly Consumer Price Index for All Urban Consumers (CPI-U) published by the United States Department of Labor, Bureau of Labor Statistics, or such other index as the Parties may agree. The initial price for each Lease of any portion of the 11,000 Acre-feet identified in this Article IV.B.7 entered into during that year shall be the adjusted baseline price. During the term of any given Lease, the price per Acre-foot shall continue to adjust annually on the Adjustment Date by the percentage change in the CPI-U, or such other index as the Parties may agree to use, of the previous twelve-month period. The foregoing provisions regarding the adjusted baseline price shall constitute the sole and exclusive price term of each Lease;
 - iii. Each Lease between the Tribes and a lessee shall be for a term of 99 years, with the lessee holding an option to renew for an additional 99 years, unless the Tribes and the lessee affirmatively agree on an alternate duration not to exceed 99 years. Any Lease including a term of alternate duration may also include an option to renew for a term not to exceed 99 years; and

- iv. The Tribes and each prospective lessee shall negotiate any and all other non-price terms of the Lease arrangement.
- f. In the event of an impasse between the Tribes and a prospective lessee over any non-price term, the prospective lessee may file a notice of impasse with the Water Management Board, invoking the Board's authority to resolve any such impasse pursuant to the process set forth in Article IV.B.7.g.
- g. Process for resolving disputes over Lease terms.
 - i. Upon receipt of a notice of impasse, the Board shall date stamp it. Within three days of the filing of a notice of impasse, the Board shall provide notice of the filing to the Tribes, with a copy to the prospective lessee, identifying a date certain between 30 and 60 days from the date of receipt of the notice for the Tribes and the prospective lessee each to submit a last, best offer concerning all of the non-price terms.
 - ii. No later than the date set by the Board, the Tribes and the prospective lessee shall file a last, best offer with the Board in the form of a proposed Lease agreement and shall serve the same on each other. To be filed, the offer must be placed in the custody of the Board within the time fixed for filing. Filing may be accomplished by mail addressed to the Board, but filing shall not be timely unless the papers are actually received within the time fixed for filing. Immediately upon receipt by the Board, the offers shall be date stamped. If the Tribes fail to timely file an offer, the offer filed by the prospective lessee shall become the terms of the Lease. If the prospective lessee fails to timely file an offer, no Lease shall be concluded.
 - iii. The Board shall issue a decision selecting one side's offer or the other's between 15 and 45 days after the filing of the offer. At any time prior to the Board's decision, the prospective lessee may choose to withdraw the prospective lessee's offer and decline to enter into the Lease.
 - iv. The Board shall provide notice of its decision to both the Tribes and the prospective lessee. The Lease shall be concluded on the terms selected by the Board, but must include the price term identified in Article IV.B.7.e.ii of this Compact. The effective date of the Lease shall be ten days after the Board's issuance of its decision.
 - v. The Tribes or a prospective lessee dissatisfied with a decision of the Board made pursuant to this Article IV.B.7.g may appeal that decision by filing a petition for judicial review with a Court of Competent Jurisdiction within 30 days of the issuance of the Board's decision. The court shall review the Board's decision for abuse of discretion.
- C. Exercise of Certain Portions of the Tribal Water Right Related to the FIIP.

- 1. Priority for the Exercise of the FIIP Instream Flow and FIIP Water Use Rights. Once the water rights described in Article III.C become enforceable, the following relative priorities among those rights shall apply:
 - a. Minimum Enforceable Instream Flows.
 - b. Minimum Reservoir Pool Elevations.
 - c. River Diversion Allowances.
 - d. Target Instream Flows.
- 2. Reallocated Water in excess of Target Instream Flows will be split as equally as hydrologically practicable between the Instream Flow water rights set forth in Article III.C.1.d.ii and the FIIP Water Use Right set forth in Article III.C.1.a.
- 3. MEF and TIF implementation and schedule. Exercise of FIIP Instream Flow Rights set forth in Article III.C.1.d.ii shall be accomplished through the implementation and enforcement of MEFs and TIFs and is subject to the Shared Shortage and Adaptive Management provisions set forth in Article IV.E and F and Appendix 3.5.
 - a. MEFs and TIFs shall be enforceable at the values set forth in Appendix 3.1.
 - b. Implementation and enforceability of MEFs and TIFs.
 - i. Incremental implementation of Operational Improvements will result in additional FIIP Instream Flow.
 - ii. MEFs and TIFs shall be enforceable following the completion of Operational Improvements according to the schedule attached hereto as Appendix 3.4.
 - iii. Reallocated Water from Rehabilitation and Betterment Projects shall be used to incrementally achieve FIIP Instream Flows set forth in Article III.C.1.d.ii.
 - iv. If the schedule attached hereto as Appendix 3.4 cannot be met due to lack of available funding or other circumstances outside of the control of the Parties or Project Operator, the Parties may agree to adjust the schedule as necessary to allow for timely implementation of MEFs and TIFs. Such modifications are pursuant to, and shall not be deemed an amendment of, this Compact.
 - v. If the Project Operator fails to implement the schedule attached hereto as Appendix 3.4 due to acts, errors, or omissions of the Project Operator, MEFs and TIFs will be enforceable as though the schedule had been implemented.

- c. Until an MEF has become enforceable, the interim Instream Flow, where applicable, for that location shall be the enforceable Instream Flow. Where the Instream Flow has been incrementally increased above the interim Instream Flow level as a result of the partial completion of actions listed in the Implementation Schedule attached hereto as Appendix 3.4, the incrementally achieved level may be maintained until the MEF is achieved.
- d. Until a Minimum Reservoir Pool Elevation has become enforceable, the interim reservoir pool elevation, where applicable, for that location shall be enforced.
- e. TIFs shall be determined seasonally according to Appendix 3.5, and will vary between the wet and normal year levels attached hereto as Appendix 3.1.
- 4. Minimum Reservoir Pool Elevations. Minimum Reservoir Pool Elevations attached hereto as Appendix 3.1 shall be enforceable according to the schedule specified in Appendix 3.4. Enforceability of Minimum Reservoir Pool Elevations is subject to Article IV.E, Appendix 3.5, and superseding Federal law allowing for regulation of reservoir elevations.

D. Exercise of the FIIP Water Use Right.

1. FIIP Water Use Right.

- a. The FIIP Water Use Right shall be satisfied by meeting the RDA values for each RDA Area attached hereto as Appendix 3.2 and as evaluated pursuant to Article IV.D.1.e.
- b. RDAs shall be enforceable according to the schedule attached hereto as Appendix 3.4, subject to evaluation pursuant to Article IV.D.1.e.
- c. Headworks diversion amounts shall be progressively adjusted to achieve the RDAs as Operational Improvements are completed pursuant to Appendix 3.4.
- d. Once RDAs are achieved through completion of Operational Improvements, headworks diversion amounts shall be progressively adjusted as Rehabilitation and Betterment is completed pursuant to Appendix 3.6. The enforceable RDA for the location in which a particular Rehabilitation and Betterment project has been completed is the amount defined in Appendix 3.2, reduced by the volume of Reallocated Water made available by that Rehabilitation and Betterment project. The amount actually diverted may be adjusted pursuant to the evaluation process described in Article IV.D.1.e.
- e. RDA values shall be evaluated to ensure their adequacy to meet Historic Farm Deliveries. Initial evaluation of RDAs shall occur once the Parties and Project Operator have completed all Operational Improvements in a given RDA Area according to the

schedule attached hereto as Appendix 3.4. Evaluation of RDAs will continue as part of the responsibilities of the CITT described in Appendix 3.5 as follows:

- i. The Project Operator must measure and record farm turnout deliveries within a given RDA Area.
- ii. If the aggregate measured deliveries to farm turnouts do not meet Historic Farm Deliveries for a given RDA Area, actual diversions shall be adjusted to assure that Historic Farm Deliveries are met for wet, normal and dry water years. If water in excess of the RDA is needed to meet Historic Farm Deliveries, it will be provided through an increase of the Flathead River pumping plant diversion allowed by the Flathead Pumping Station RDA attached hereto as Appendix 3.2. If the aggregate measured deliveries to farm turnouts exceed Historic Farm Deliveries within an RDA Area, the actual diversions shall be reduced accordingly.
- iii. Any adjustment of actual diversions pursuant to this section shall not result in decrease of the MEFs, TIFs, or Minimum Reservoir Pool Elevations.
- f. RDAs are quantified for wet, normal, and dry Natural Flow years, attached hereto as Appendix 3.2, and shall be set each year according to the process specified in Appendix 3.5.
- 2. FIIP Delivery Entitlement Statement. Assessed land within the FIIP is entitled to have water delivered by the Project Operator if the FIIP customer is in compliance with the applicable BIA rules and guidelines for FIIP. Beginning on the Effective Date, an owner of assessed land within the FIIP may request of the Project Operator a delivery entitlement statement, which must be tendered within 90 days of the request or denied for cause. Beginning on the date one year after the Effective Date, the delivery entitlement statement must be tendered or denied within 30 days. The delivery entitlement runs with the land and is valid so long as the land remains assessed and the FIIP customer is in compliance with the applicable BIA rules and guidelines for FIIP.

E. Shared Shortages Provision.

- 1. In the event that water supplies are inadequate to simultaneously satisfy an enforceable Instream Flow water right and a corresponding RDA, the provisions of Article IV.E govern the exercise of the water rights set forth in Articles III.C.1.a and III.C.1.d.ii and iv at that location. The CITT shall determine when Shared Shortages conditions begin and end as specified in Appendix 3.5.
- 2. For purposes of Article IV.E, once MEFs and RDAs have become enforceable, they shall be maintained at the levels set forth in Appendices 3.1 and 3.2, as adjusted pursuant to Article IV.D.1.e. Prior to enforceability of the MEF and RDA levels attached hereto as Appendices 3.1 and 3.2, Instream Flows will be maintained as provided by Article IV.C.3.c and RDAs will be maintained as provided by Article IV.D.1.b and c.

- 3. Subject to the priority system set forth in Article IV.C.1, RDAs shall be maintained by implementing the following measures in the order of priority set forth below:
 - a. Available Natural Flow or regulated streamflow shall be diverted by the Project Operator to satisfy RDAs.
 - b. If the application of Article IV.E.3.a does not satisfy RDAs, Flathead River pumping plant diversions shall be increased as allowed by the Flathead Pumping Station RDA attached hereto as Appendix 3.2.
 - c. If the application of Article IV.E.3.a and b does not satisfy RDAs, FIIP reservoirs may be reduced below the Minimum Reservoir Pool Elevations specified in Appendix 3.1 to supply RDAs, subject to Article IV.E.5.
 - d. If the application of Article IV.E.3.a through c does not satisfy RDAs, the Tribes shall make available for short-term lease Flathead System Compact Water for use within the FIIP as provided by Article IV.B.6.c.ii.
- 4. Within the Basin 76LJ portion of the Little Bitterroot Valley, RDAs shall be maintained by sequentially applying the procedures in Article IV.E.3.a through c, where applicable.
- 5. As set forth in Article IV.E.3.c, FIIP reservoirs may be reduced below the Minimum Reservoir Pool Elevations set forth in Article III.C.1.e to support RDAs as follows:
 - a. FIIP reservoirs may be reduced pursuant to this section for no more than four consecutive years.
 - b. Article IV.E.3.c does not apply to Mission Reservoir.
 - c. FIIP reservoirs may not be reduced below the interim reservoir pool elevations set forth in Article III.C.1.e.iv and attached hereto as Appendix 13.
 - d. RDAs may be met from carryover reservoir storage, at the discretion of the Project Operator.
- F. Requirement to Implement Adaptive Management and Water Measurement.
 - 1. The Parties agree that Adaptive Management and a comprehensive water measurement program, as described in Appendix 3.5, are essential to the successful implementation of this Compact.
 - 2. The Parties, upon mutual written agreement, and in conformance with the Compact and other applicable provisions of law, may amend Appendix 3.5. Such modifications are pursuant to, and shall not be deemed an amendment of, this Compact.

- G. Compact Implementation Technical Team. Within six months of the date the ratification of the Compact by the Montana Legislature takes effect under State law, the Parties shall establish a Compact Implementation Technical Team (CITT) to allow planning for and implementation of Operational Improvements, Rehabilitation and Betterment, and Adaptive Management prior to and following the Effective Date.
 - 1. The CITT membership shall be as provided for in Appendix 3.5.
 - 2. The CITT shall carry out the duties specified by Appendix 3.5.
 - 3. The CITT shall develop criteria for prioritizing and selecting projects.
 - 4. Public Meetings and Records:
 - a. All regularly scheduled meetings of the CITT shall be open to the observation of the general public pursuant to State and Tribal open meeting laws. Where there is a conflict of laws, the law that provides for greater openness to the public applies.
 - b. CITT records are public records and shall be made available to the public for inspection under such reasonable terms and conditions as the CITT shall establish.
 - 5. Disputes Related to the Compact Implementation Technical Team. The Parties agree to perform each obligation set forth in this Compact in good faith and with diligence and loyalty to this agreement. The Parties shall form a Compact Management Committee (CMC) comprised of the Director of the Montana Department of Natural Resources, the Chairman of the Tribal Council, and the Regional Director of the Northwest Region of the Bureau of Indian Affairs or their designees. The CMC will provide policy and administrative oversight of the CITT.
 - a. The CITT shall attempt to reach consensus on all of its actions.
 - b. Where consensus is not achieved, the CITT will resolve disputed issues by majority vote.
 - c. If the CITT vote results in a tie, or is appealed, the disputed issue will be referred to the CMC. The CMC will review and attempt to reach consensus on the disputed issue and if consensus is not possible, will resolve the issue by majority vote.
 - d. A majority vote of the CMC may be appealed using the following procedures:
 - i. Disputes arising out of any act, failure to act, error or omission of the BIA or Project Operator involving Operational Improvements or Rehabilitation and Betterment or otherwise affecting real property owned by the United States may be appealed under Title 25, Part 2, Code of Federal Regulations.

ii. For disputes raising questions of Compact interpretation, the CMC shall immediately seek a determination of those questions from the Water Management Board, which determination will be provided in writing within 30 days.

iii. All other disputes may be appealed to a Court of Competent Jurisdiction. In considering a petition for relief, a Court of Competent Jurisdiction will review the CMC's legal conclusions for correctness and its factual findings for abuse of discretion.

H. Power Provisions

1. Low-Cost Block of Power

The Parties recognize that Article 40 of the Kerr Project License, as amended, jointly issued to the Montana Power Company and the Tribes for the Kerr Project, Project No. 5, requires Montana Power Company, through its successor-in-interest, NorthWestern Energy, to make available the capacity and energy up to 3.734 megawatts at up to 100 percent load factor during the months of April through October to the United States, for and on behalf of the FIIP, at the rates set forth in and adjusted in accordance with such Article.

The Parties agree that the Kerr Project License Article 40 Low Cost Block of Power is equivalent to the delivery of 19,178,000 kilowatt hours of electricity per year, and generally supplies electricity necessary to pump approximately 46,000 Acre-feet of water per year to the FIIP. If the operation and maintenance, and all other rights and responsibilities for the Kerr Project are assumed by the Tribes or their wholly-owned corporation, the Tribes agree, to the extent permitted under applicable license(s) and Federal law, to make the Low Cost Block of Power available in the same manner and at the same rates, as adjusted, as NorthWestern Energy. If the Tribes seek a new license for the Kerr Project, the Tribes or their wholly-owned corporation, agree that their license application will request authority from FERC to make the Low Cost Block of Power available in the same manner and at the same rates, as adjusted, as NorthWestern Energy.

2. Net Power in Excess of Low Cost Block

For purposes of Article IV.E, power required to run the Flathead Pumping Station in excess of the Low Cost Block of Power identified in Article IV.H.1 shall be purchased at the price at which Mission Valley Power sells power for irrigation purposes.

3. Net Power Revenues

The State and Tribes agree to seek provisions in the Federal legislation ratifying this Compact for Mission Valley Power to budget annually for an anticipated amount of \$200,000 of Net Power Revenues to be made available in the subsequent year to meet the needs of both the power system and the FIIP with an initial allocation of the Net Power Revenue that provides fifty percent to the Project Operator and fifty percent to the Tribes. These funds shall only be used for work on the FIIP that has significant fisheries, water

conservation, or water management benefits. If on an annual basis such work by the Project Operator or the Tribes does not require the full amount of such net revenues the remainder shall be set aside and accumulated for future expenditure for these purposes. This initial allocation may be changed by mutual agreement of the Parties within nine (9) years of the Effective Date, with any subsequent agreement to become effective on the tenth (10th) anniversary of the Effective Date. Any such modification is pursuant to, and shall not be deemed an amendment of, this Compact.

- I. Administration: Establishment of Flathead Reservation Water Management Board.
 - 1. Establishment of Board. There is hereby established the Flathead Reservation Water Management Board. Upon the Effective Date, the Board shall be the exclusive regulatory body on the Reservation for the issuance of Appropriation Rights and authorizations for Changes in Use of Appropriation Rights and Existing Uses, and for the administration and enforcement of all Appropriation Rights and Existing Uses. The Board shall also have exclusive jurisdiction to resolve any controversy over the meaning and interpretation of the Compact on the Reservation, and any controversy over the right to the use of water as between the Parties or between or among holders of Appropriation Rights and Existing Uses on the Reservation except as explicitly provided otherwise in Article IV.G.5. The jurisdiction of this Board does not extend to any water rights whose place of use is located outside the exterior boundaries of the Reservation.

2. Membership.

- a. Voting Members. The Board shall consist of five voting members: two members selected by the Governor of the State pursuant to Article IV.I.2.b, after consultation with holders of Water Rights Arising Under State Law located on the Reservation; two members appointed by the Tribal Council; and one member selected by the other four members. All members shall be appointed within six months of the Effective Date.
- b. Appointment by Governor. Within 90 days of the Effective Date, or 15 days of any vacancy in one or more of the Board positions selected by the Governor, the commissioners of each county whose boundaries include any portion of the Reservation shall nominate individuals for the Governor's consideration for appointment to the Board as follows:
 - i. The Commissioners of Lake County shall choose five (5) nominees;
 - ii. The Commissioners of Sanders County shall choose three (3) nominees;
 - iii. The Commissioners of Missoula County shall choose two (2) nominees;
 - iv. The Commissioners of Flathead County shall choose one (1) nominee; and
 - v. Each nominee must meet the eligibility requirements of Article IV.I.2.f.

The Governor shall choose two Board members from the group of nominees. If the county commissioners fail to nominate a minimum of seven (7) individuals for selection by the Governor within the time set forth in Article IV.I.2.b, the Governor may select any two individual(s) who meet the eligibility requirements set forth in Article IV.I.2.f after consultation with Holders of Water Rights Arising Under State Law located on the Reservation.

- c. Should the four appointed members fail to agree on the selection of a fifth voting member within sixty days of the date of appointment of the fourth member, or within thirty days after any vacancy in that fifth position occurs, the following procedure shall be utilized:
 - i. Within five days thereafter the two members appointed by the Tribal Council shall nominate three individuals to serve as a member of the Board and the two members appointed by the Governor shall nominate three individuals to serve as a member of the Board;
 - ii. Within fifteen days thereafter the two members appointed by the Tribal Council shall reject two of the individuals nominated by the two members appointed by the Governor, and the two members appointed by the Governor shall reject two of the individuals nominated by the two members appointed by the Tribal Council; and
 - iii. Within five days thereafter, the remaining two nominees shall be submitted to the Chief Judge of the United States District Court for the District of Montana for selection of the fifth member of the Board.
- d. Ex Officio Member. The Board shall also have a sixth, non-voting member appointed by the Secretary.
- e. Term. Initially, three voting members of the Board shall serve for four years, and two shall serve for two years. One member appointed by the Governor, one member appointed by the Tribal Council and the fifth voting member shall serve for four years. One member appointed by the Governor and one member appointed by the Tribal Council shall serve for two years. The member appointed by the Secretary shall be appointed for four years. At the expiration of the initial two-year appointments, all subsequently appointed Board members shall serve four year terms.
- f. Eligibility. To be eligible to serve on the Board, an individual must be over 18 years of age and be a Reservation resident. For the purposes of filling a position on the Water Management Board, a Reservation resident is an individual who:
 - i. does business within Flathead Indian Reservation boundaries;
 - ii. is domiciled within Flathead Indian Reservation boundaries; or

iii. owns and maintains a seasonal residence within Flathead Indian Reservation boundaries.

An eligible individual must also have education and experience in one or more of the following fields: natural resources management, public administration, agriculture, engineering, commerce or finance, hydrology, biological sciences, water law or water policy.

No elected official of the State of Montana, or any political subdivision thereof, or of the United States, or of the Tribes is eligible for nomination to the Board while holding such elective office. However, a nominee for Board membership shall not be disqualified by reason of the fact that he or she is an employee or contractor of the State of Montana or any political subdivision thereof, or of the Tribes, or of the United States.

No Board member may vote on any application or appeal that the member participated in personally and substantially in any non-Board capacity.

- g. Vacancies. Subject to the provisions of Article IV.I.2.a and c regarding the filling of a vacancy of the fifth member of the Board, upon the occurrence of any other vacancy in a Board position, the Tribal Council, if the vacancy is in a position appointed by the Tribal Council, or the Governor, if the vacancy is in a position appointed by the Governor, shall name a new Board member within 30 days of the occurrence of the vacancy. Should Board action be required during the period of any such vacancy, the Department Head of the Tribal Natural Resources Department, if the vacancy is in a position appointed by the Tribal Council, or the Director of the DNRC, if the vacancy is in a position appointed by the Governor, shall fill the vacant position on an acting basis until a new appointment is made.
- h. Compensation and Expenses of the Board. Each Board member shall receive such compensation for services and reimbursement for expenses for attendance at Board meetings as shall be fixed by the State and the Tribal Council for the Board members appointed by the same. The compensation for the fifth Board member shall be set jointly by the State and the Tribal Council. The expenses of the Federal ex officio member shall be covered by the United States.
- 3. Quorum and Vote Required. Four Board members appointed pursuant to Article IV.I.2.a shall constitute a quorum. No Board action may be voted upon in the absence of a quorum. All Board decisions shall be by affirmative vote of a majority of the Board, except as set forth in Article IV.I.5.d for the appointment of water commissioners. If a proposal put to a vote of a quorum of Board members ends in a tie vote, the proposal is deemed disapproved or denied.

4. Jurisdiction of the Board.

a. Issuance of Appropriation Rights. Upon the Effective Date, the Board shall have exclusive jurisdiction over the issuance of all new Appropriation Rights on the

Reservation. The process for the consideration, issuance or denial of all Appropriation Rights is set forth in the Law of Administration.

- b. Authorizations for Changes in Use. Upon the Effective Date, the Board shall have exclusive jurisdiction over the issuance of authorizations for Changes in Use of all water rights on the Reservation. The process for the consideration, issuance or denial of such Change in Use authorizations is set forth in the Law of Administration.
- c. Enforcement. Upon the Effective Date, the Board shall have the jurisdiction to enforce the terms of this Compact as provided by Article IV.I.1. All controversies cognizable under this subsection shall be heard and resolved pursuant to the Compact and the Law of Administration.
- d. Water Right Ownership Updates. The Board shall not have jurisdiction over water right ownership updates on water rights appurtenant to fee lands, which shall remain with the DNRC as set forth in 85-2-421 through 85-2-424, 85-2-426, and 85-2-431, MCA.

5. Powers and Duties.

- a. In General. The Board shall have the power to promulgate procedures, prescribe forms, develop additional materials and implement amendments thereto as may be necessary and proper to exercise its jurisdiction and carry out its assigned functions under this Compact and the Law of Administration. A set of forms for initial use by the Board in the implementation of the Law of Administration is attached hereto as Appendix 37. The Board may amend these forms at its discretion. Such modifications are pursuant to, and shall not be deemed an amendment of, this Compact.
- b. Hearings. Pursuant to the procedures set forth in the Law of Administration, the Board shall hold hearings upon notice in proceedings before it and shall have the power to administer oaths, take evidence and issue subpoenas to compel attendance of witnesses or production of documents or other evidence, and to appoint technical experts. The Tribes and the State shall enforce the Board's subpoenas in the same manner as prescribed by the laws of the Tribes and the State for enforcing a subpoena issued by the courts of each respective sovereign in a civil action. The Persons involved in the controversy may present evidence and cross-examine any witnesses. The Board shall cause all hearings to be recorded, and shall determine the controversy and grant any declaratory or injunctive relief allowed by the Law of Administration, including a temporary order. The Board shall not have power to award money damages, attorneys' fees or costs; however it shall have the power to impose fines pursuant to the terms of the Law of Administration and award any kind of equitable relief. All decisions of the Board shall be in writing, and, together with a written justification for the decision and any dissenting opinions, shall be served personally or by certified mail on all Persons involved in the proceeding before the Board. All records of the Board shall be open to public inspection.

c. Employment of Water Engineer. The Board shall have the authority to employ a Water Engineer to carry out such functions as assigned by the Board pursuant to the Law of Administration, including the supervision of any water commissioners appointed by the Board. As set forth in the Law of Administration, the Engineer shall hold hearings upon notice in proceedings before the Engineer and shall have the power to administer oaths, take evidence and issue subpoenas to compel attendance of witnesses or production of documents or other evidence, and to appoint technical experts. The Tribes and the State shall enforce the Engineer's subpoenas in the same manner as prescribed by the laws of the Tribes and the State for enforcing a subpoena issued by the courts of each respective sovereign in a civil action. The Persons involved in the controversy may present evidence and cross examine any witnesses. The Engineer shall cause all hearings to be recorded, and shall determine the controversy and grant any relief allowed by the Law of Administration, including a temporary order. All decisions of the Engineer shall be in writing, and, together with a written justification for the decision, shall be served personally or by certified mail on all Persons involved in the proceeding before the Engineer. All records of the Engineer shall be open to public inspection.

d. Appointment of Water Commissioner(s)

i. The Board shall have the authority, upon a unanimous vote of all five members of the Board, to appoint one or more commissioners to provide day-to-day administration of water on the Reservation. The compensation for any such commissioner and the identification of the Person(s) responsible for paying costs associated with the appointment of any such commissioner must also be established by a unanimous vote of all five members of the Board as part of the Board action appointing any such commissioner. Any commissioner appointed shall act under the supervision of the Water Engineer.

ii. Under the jurisdiction of the Board, and as set forth in the Law of Administration, the commissioner(s) shall have the authority to administer and distribute water only on the Reservation. The authority of any commissioner(s) appointed pursuant to this subsection, as it pertains to portions of the Tribal Water Right used within the FIIP, extends only to the delivery of water to FIIP diversion facilities and shall not extend to the administration of that water in FIIP facilities or on lands served by the FIIP, which shall remain subject to the authority of the Project Operator.

6. Review and Enforcement of Board Decisions.

a. Decisions by the Board shall be effective immediately, unless stayed by the Board. Persons involved in the proceedings before the Board may appeal any final decision by the Board to a Court of Competent Jurisdiction within thirty days of such decision. An appeal of a final decision of the Board shall be styled as a petition for judicial review of an agency decision pursuant to the rules of procedure of the court from which review is sought. The petition for judicial review shall be filed with the Board and the court and served upon all Persons involved in the proceeding before the Board, as well as the

Tribes, the State and the United States. Service shall be accomplished according to the requirements of the court's rules of procedure.

- b. Unless a petition is filed within thirty days of a final decision of the Board, as provided in Article IV.I.6.a, any decision of the Board shall be recognized and enforced by any court with personal and subject matter jurisdiction over the matter on petition by any Person, or a successor in interest, before the Board in the proceeding in which the decision was made.
- c. A Court of Competent Jurisdiction in which a timely petition is filed pursuant to Article IV.I.6.a, or any court with personal and subject matter jurisdiction over the matter in which a petition to confirm or enforce is filed pursuant to Article IV.I.6.b, may order such temporary or permanent relief as it considers just and proper subject to the limited waivers of immunity set forth in Article IV.I.8.
- d. An appeal may be taken from any decision of the court in which a timely appeal is filed pursuant to Article IV.I.6.a, or in which a petition to confirm or enforce is filed pursuant to Article IV.I.6.b, in the manner and to the same extent as from orders or judgments of the court in a civil action.
- e. In any petition to confirm or enforce the Board's decision, the Board shall file with the court to which appeal is taken the record of the proceedings before the Board within the time and in the manner provided by the court's rules of procedure.
- f. The appellate court shall conduct the review on the record made before the Board. In considering the petition, the Board's legal conclusions shall be reviewed for correctness and its factual findings for abuse of discretion.
- g. In the event that a court determines that it lacks subject matter or personal jurisdiction to rule on a petition for judicial review of a Board decision, the party filing the petition shall be entitled to petition for judicial review from any other Court of Competent Jurisdiction within thirty days from the date of a final court order finding a lack of jurisdiction.

7. Public Meetings and Records

- a. Notwithstanding any other provisions of law, the Board is a public agency for purposes of the applicability of State and Tribal right to know laws.
- b. All regular and special meetings of the Board, including all hearings conducted by the Office of the Engineer or the Board, shall be open to the observation of the general public pursuant to State and Tribal open meeting laws. Where there is a conflict of laws, the law that provides for greater openness to the public applies.
- c. Where no more specific notice provisions are set forth in the Law of Administration, notice of any meeting, including an agenda, shall be provided to the public in a manner

and timeframe consistent with the criteria set forth in State and Tribal law. Where there is a conflict of laws, the law that provides for earlier notice shall apply.

- d. The Board shall keep the following records:
 - i. minutes of all meetings;
 - ii. recordings of all hearings conducted by the Board or the Office of the Engineer;
 - iii. all documents filed with or generated by the Board or the Office of the Engineer;
 - iv. any other records required by applicable provisions of Federal, State or Tribal law, provided that if there is a conflict of laws, the law that provides for more expansive record retention shall apply.
- e. All Board records are public records and shall be made available to the public for inspection under such reasonable terms and conditions as the Board shall establish.
- 8. Waiver of Immunity. The Tribes and the State hereby waive their respective immunities from suit, including any defense the State shall have under the Eleventh Amendment of the Constitution of the United States, in order to permit the resolution of disputes under the Compact by the Board, and the appeal or judicial enforcement of Board decisions as provided herein, except that such waivers of sovereign immunity by the Tribes or the State shall not extend to any action for money damages, costs, or attorneys' fees. The Parties recognize that only Congress can waive the immunity of the United States and that the participation of the United States in the proceedings of the Board shall be governed by Federal law, including 43 U.S.C. 666.
- J. Amendments to the Law of Administration. The Board may not amend the Law of Administration. No amendment by the Tribes or the State of the Law of Administration shall be effective unless and until the other makes an analogous amendment. Such modifications are pursuant to, and shall not be deemed an amendment of, this Compact.
- K. Water Rights Database. The Board shall cause all Appropriation Rights and Changes in Use authorized by the Board and all uses of water registered pursuant to the Law of Administration to be entered into the DNRC water rights database in a format agreed to by the Board and the DNRC.

ARTICLE V - DISCLAIMERS AND RESERVATION OF RIGHTS

- A. No Effect on Water Rights of Other Tribes or on other Federal Reserved Water Rights.
 - 1. Except as otherwise provided herein, the relationship between the Tribal Water Right described herein and any water rights of any other Indian tribe or its members, or of any federally-derived water right of an individual outside the boundaries of the Flathead Indian

Reservation, or of the United States in its own right or on behalf of such other tribes or individuals, shall be determined by the rule of priority.

- 2. Nothing in this Compact shall be construed or interpreted as a precedent to establish the nature, extent, or manner of administration of the rights to water of any other Indian tribe, its members or Indian owners of trust land outside of the Flathead Indian Reservation.
- 3. Nothing in this Compact is intended, nor shall it be used, to affect or abrogate a right or claim of an Indian tribe other than the Confederated Salish and Kootenai Tribes.
- 4. Except as provided herein and authorized by Congress, nothing in this Compact shall be construed or interpreted to establish the nature, extent, or manner of administration of rights to water of the United States on Federal lands outside of the Flathead Indian Reservation.
- B. General Disclaimers. Nothing in this Compact shall be construed or interpreted:
 - 1. To preclude the Tribes, Tribal members, and Allottees, or the United States, from applying to the Water Management Board for an Appropriation Right under the Law of Administration on the same basis as any other Person;
 - 2. As a precedent for litigation of aboriginal or reserved water rights;
 - 3. As precedent for interpretation or administration of future compacts between the United States and the State, or between the United States and any other state, or between the State and any other state;
 - 4. As precedent for negotiation, interpretation or administration of any existing or future Compact, negotiated settlement, judicial settlement or other form of accommodation of water rights involving Indian tribes or individual Indians;
 - 5. To preclude the possession, acquisition or exercise of Water Rights Arising Under State Law by the Tribes or Allottees or members of the Tribes;
 - 6. To limit in any way the right of the Parties or any other Person to litigate any issue or question not resolved by this Compact;
 - 7. To authorize the taking of any water right that is vested under State, Tribal or Federal law;
 - 8. To affect the ability of tribes or qualified individuals under Title 25, Sections 151.4 and 151.8, Code of Federal Regulations, to purchase land from willing sellers or the Secretary's ability to convert fee land to trust land status;
 - 9. To create or deny substantive rights through headings or captions used in this Compact;

- 10. To address or prejudge how the Tribal Water Right may be treated or interpreted in any interstate or international water apportionment proceeding;
- 11. To constitute a waiver of sovereign immunity by the Tribes or the State except as expressly set forth in this Compact;
- 12. To constitute a waiver of sovereign immunity by the United States except as expressly set forth in 43 U.S.C. 666 or as otherwise provided by Congress;
- 13. Except as expressly provided herein and as may be required by Congress, to modify the obligations of any agency of the United States;
- 14. To limit or prohibit the Tribes, their members or Allottees, or to limit the United States in any capacity, from objecting in any general stream adjudication in the Montana Water Court to any claims to water rights on or off the Flathead Indian Reservation;
- 15. To prevent the Montana Water Court from adjudicating any properly filed claims or objections to the use of water within the Flathead Indian Reservation;
- 16. To limit or prohibit the Tribes, their members or Allottees, or the United States in any capacity, from filing any necessary action to prevent any Person or Party from interfering with the Tribal Water Right;
- 17. To affect or determine the applicability of any State, Tribal or Federal law not subject to this Compact, including, but not limited to environmental and public safety laws, on activities of the Tribes, their members or Allottees or the United States;
- 18. To prejudice or predetermine any right that Tribal members or Allottees have to obtain the use of a portion of the Tribal Water Right under the provisions of this Compact and the Law of Administration;
- 19. To affect the capacity of any Tribal member or Allottee to lease his or her land;
- 20. To empower the Water Management Board to assess a fee for the use of water;
- 21. To confer any jurisdiction on the Water Management Board over any water right whose place of use is located outside the exterior boundaries of the Reservation;
- 22. To limit, diminish, modify, or enlarge any Party's adjudicatory or legislative jurisdiction except as expressly provided herein;
- 23. To constitute a waiver of an individual's right to object to the Compact during the Water Court decree process; or
- 24. To transfer, convert, or otherwise change the ownership or trust/fee status of land on the Reservation. Specifically, nothing in this Compact changes fee owned land to trust land

or trust land to fee land, or in any way alters the ownership status of land within the exterior boundaries of the Flathead Indian Reservation.

C. Other Rights Reserved.

- 1. Nothing in this Compact is intended, nor shall be interpreted or applied, in any manner to alter, limit, or diminish the right of the Tribes to take all steps they deem necessary or prudent before any court or adjudicative forum, any legislature or legislative entity, or any State or Federal administrative agency, including but not limited to the Federal Energy Regulatory Commission, to protect any interests in Water Rights Arising Under State Law that the Tribes may acquire or seek to acquire and which are associated with the Federal Energy Regulatory Commission license for the Kerr Hydroelectric Project, FERC Project No. 5 (32 FERC # 61,070, July 17, 1985, as amended) or any other hydroelectric facility located on the Reservation subject to FERC jurisdiction.
- 2. The Parties expressly reserve all rights not granted, recognized or relinquished in this Compact, including but not limited to the right to the continued exercise by members of the Tribes of Tribal off-Reservation rights to hunt, fish, trap and gather food and other materials, as reserved in Article III of the Hellgate Treaty of July 16, 1855 (12 Stat. 975).

D. Obligations of the United States Contingent.

- 1. Notwithstanding any language contained herein and except as authorized under Federal law, the obligations of the United States under this Compact shall be contingent upon ratification and necessary authorization by Congress.
- 2. The expenditure or advance of any money or the performance of any work by the United States or the Tribes pursuant to this Compact which requires appropriation of money by Congress or by the Tribes is contingent on such appropriation being timely made.
- 3. The Tribes and the State recognize that this Compact has not been finally approved by the United States as of the date of execution by the Tribes or the State, and that ratification by the Tribes or by the State in no manner limits or restricts the discretion of the United States in the negotiation of all matters related to this Compact.
- E. Obligations of the State Contingent. The expenditure or advance of any money or the performance of any work by the State pursuant to this Compact that requires appropriation of money by the Montana Legislature or allotment of funds shall be contingent upon such appropriation or allotment.

ARTICLE VI - CONTRIBUTIONS TO SETTLEMENT

A. State Contribution to Settlement. The Parties agree that the State contribution to settlement shall be \$55 million. The agreement to, expenditure, or advance of any State contribution which may require authorization and appropriation of money by the Montana Legislature or allotment of funds is contingent on such appropriation or allotment being made pursuant to

Article V, Section 11(4) of the Montana Constitution. The Parties recognize that the amount and structure of the State funding is contingent on action of the Montana Legislature. If the Legislature appropriates funds in a manner inconsistent with the structure contemplated by the Parties in this section, the Parties agree to meet and confer to consider adjustments to the funding structure and priorities described in Articles IV.H.1.a and b above. Such modifications are pursuant to, and shall not be deemed an amendment of, this Compact.

- 1. The State Contribution to Settlement shall be allocated as follows:
 - a. \$4 million for water measurement activities;
 - b. \$4 million for improving on-farm efficiency;
 - c. \$4 million for mitigating the loss of Stock Water deliveries from the FIIP;
 - d. \$30 million to offset pumping costs associated with Compact implementation and related projects; and
 - e. \$13 million to provide for aquatic and terrestrial habitat enhancement.
- B. Federal Contribution to Settlement. The Parties agree that the Federal contribution to settlement shall be negotiated by the Tribes, the State, and the United States as part of the negotiations on the Federal legislation to ratify and effectuate the Compact.

ARTICLE VII - FINALITY

- A. Ratification and Effectiveness of Compact.
 - 1. The terms of the Compact may not be amended without the consent of all the Parties following the first ratification by any Party. After the Effective Date, no provision of the Compact shall be modified except as expressly provided in the Compact. Any amendment that is not expressly provided for in the Compact must be ratified in the same manner as the Compact; however, if the proposed amendment concerns non-monetary matters and does not affect the water rights of the Tribes determined in this Compact or other property held in trust by the United States on behalf of the Tribes or Indians, the Secretary may ratify such amendment on behalf of the United States, as determined by Congress. The State and the Tribes will support provisions in the Federal legislation ratifying the Compact that delegates to the Secretary the authority to ratify such future amendments on behalf of the United States.
 - 2. Notwithstanding any other provision in the Compact, the Tribes reserve the unilateral right to withdraw as a Party if:
 - a. Congress has not ratified this Compact and authorized appropriations for the Federal contribution to the settlement within four years from the date on which the ratification

- of the Compact by the Montana Legislature takes effect under State law. This is a continuing right until Congress ratifies the Compact;
- b. Appropriations are not made in the manner contemplated by the Federal legislation ratifying this Compact;
- c. The Parties do not reach agreement on the State contribution to settlement;
- d. The State has not authorized appropriations for the State contribution to settlement within five years from the date the Compact is ratified by the United States; or
- e. Appropriations are not made by the State in the manner contemplated by any agreement for contributions to settlement made pursuant to Article VI.A.
- 3. The Tribes may exercise their right to withdraw from the Compact under Article VII.A.2 by sending to the Governor of the State and to the Secretary by certified mail a resolution of the Tribal Council expressing the Tribes' intent to withdraw and specifying a reason for withdrawal and a withdrawal date not sooner than one hundred and twenty days from the date of the resolution. On the date designated in the resolution for Tribal withdrawal, the Compact shall become null and void without further action by any Party.
- 4. Notwithstanding any other provision in the Compact, the State reserves the unilateral right to withdraw as a Party to the Compact if:
 - a. Congress has not ratified this Compact within four years from the date on which the ratification of the Compact by the Montana Legislature takes effect under State law. This is a continuing right until Congress ratifies the Compact;
 - b. The Tribes have not ratified this Compact within five years from the date on which the ratification of the Compact by the Montana Legislature takes effect under State law;
 - c. Congress requires a State contribution to settlement that exceeds the contributions described in Article VI.A; or
 - d. Congress does not authorize and appropriate the Federal share of funding agreed to pursuant to Article VI.B.
- 5. The State may exercise its right to withdraw under Article VII.A.4 by sending to the Chair of the Tribal Council and to the Secretary a letter delivered by certified mail from the Governor of the State expressing the State's intent to withdraw and specifying a reason for withdrawal and a withdrawal date not sooner than one hundred and twenty days from the date of the letter. On the date designated in the letter for State withdrawal, the Compact shall become null and void without further action by any Party.
- B. Incorporation into Decrees.

- 1. Within one hundred eighty (180) days of the date this Compact is ratified by the Tribes, the State, and the United States, whichever is latest, the Tribes, the State, and/or the United States shall file, in the general stream adjudication initiated by the State, pursuant to the provisions of 85-2-702(3), MCA, a motion for entry of the proposed decree attached hereto as Appendix 38 as the decree of the water rights held by the United States in trust for the Tribes, Tribal members, and the Allottees of the Tribes as well as those Water Rights Arising Under State Law set forth in Article III.D.4.a.i and Article III.D.5, of which the Tribes become co-owners pursuant to this Compact, and such other provisions of the Compact as are related to the determination of these water rights and their administration. If the Montana Water Court does not approve the proposed decree submitted with the motion within three years following the filing of the motion, the Compact shall be voidable by written agreement of the State and the Tribes. If the Montana Water Court approves the proposed decree within three years, but the decree is subsequently set aside by the Montana Water Court or on appeal, the Compact shall be voidable by written agreement of the State and the Tribes. Any effect of the failure of approval or setting aside of the decree on the approval, ratification, and confirmation by the United States shall be as provided by Congress. The Parties understand and agree that the submission of the Compact to a State court or courts, as provided for in the Compact, is solely to comply with the provisions of 85-2-702(3), MCA, and does not expand the jurisdiction of the State court or expand in any manner the waiver of sovereign immunity of either the United States or the Tribes in the McCarran Amendment, 43 U.S.C. 666, or other provision of Federal law.
- 2. Consistent with 3-7-224, MCA, setting forth the jurisdiction of the chief water judge, for the purposes of 85-2-702(3), MCA, the review by the Montana Water Court shall be limited to the contents of Appendix 38, and may extend to other sections of the Compact only to the extent that they relate to the determination of water rights and their administration. The final decree shall consist of the contents of Appendix 38, and such other information as may be required by 85-2-234, MCA. Nevertheless, pursuant to 85-2-702(3), MCA, the terms of the entire Compact must be included in the preliminary decree without alteration for the purpose of notice.

C. Disposition of State and Federal Suits.

- 1. On issuance of a final decree by the Montana Water Court or its successor, and the completion of any direct appeals therefrom, or on expiration of the time for filing any such appeal:
 - a. the United States, the Tribes, and the State shall execute and file joint motions pursuant to Rule 41(a), Fed.R.Civ.P., to dismiss without prejudice any and all claims of the Tribes, Tribal members, and Allottees and any and all claims made by the United States for the benefit of the Tribes, Tribal members, and Allottees in United States v. Abell, No. CIV-79-33-M (filed April 5, 1979). The case may only be resumed if either the State or the Tribes exercise the rights each holds under Article VII.A;
 - b. the Tribes and the State shall execute and file joint motions to dismiss without prejudice the case entitled Confederated Salish and Kootenai Tribes v. Bud Clinch,

Director, Montana Department of Natural Resources and Conservation, and the Montana Department of Natural Resources and Conservation, Montana First Judicial Court, County of Lewis and Clark, Cause No. BDV-2001-253, Montana First Judicial District Court, Lewis and Clark County, Montana;

- c. The United States, the Tribes, and the State shall execute and file joint motions pursuant to Rule 41(a), Mont.R.Civ.P., to dismiss without prejudice any and all claims of the Tribes, Tribal members, and Allottees and any and all claims made by the United States for the benefit of the Tribes, Tribal members, and Allottees that have been filed in the Montana Water Court as contemplated by Article VII.D.2. The case adjudicating those claims may only be resumed if either the State or the Tribes exercise the rights each holds under Article VII.A.2 and 4; and
- d. The Decree shall be filed by the Parties as a consent decree in Abell, or in Federal court as a new proceeding after the dismissal of Abell conditional on agreement by the Parties to seek the necessary State, Tribal, and Federal ratification of the Compact, if it is finally determined in a judgment binding on the State that the State courts lack jurisdiction over, or that the State court proceedings are inadequate to adjudicate some or all of the water rights asserted in Abell.

D. Settlement of Water Rights Claims.

- 1. The water rights and other benefits confirmed to the Tribes in this Compact are in full and final satisfaction of and are intended to be in replacement of and substitution for all claims to water or to the use of water by the Tribes, Tribal members, and Allottees and the United States on behalf of the Tribes, Tribal members, and Allottees existing on the Effective Date, except for any Appropriation Rights or Water Rights Arising Under State Law held by the Tribes, their members, or Allottees as of the Effective Date or acquired thereafter, which shall be satisfied pursuant to their own terms.
- 2. The Tribes and United States will file all of their claims to water on and off of the Flathead Indian Reservation on or before July 1, 2015, pursuant to **85-2-702**(3), MCA. Upon filing, the Tribes and United States will request that the Montana Department of Natural Resources and Conservation stay any action on such claims pending the occurrence of the following events:
 - a. The passage of an Act of Congress ratifying the Compact and authorizing appropriations for monetary settlement to the Tribes;
 - b. Approval by the Tribes of the Compact and the Act described in Article VII.D.2.a.
 - c. Issuance by the Montana Water Court of a final water right decree or decrees incorporating the water rights quantified pursuant to this Compact; and
 - d. All portions of the final Water Court decree or decrees survive exhaustion of all avenues of appeal.

- 3. Upon occurrence of these events, the waiver and dismissal described in Article VII.C.1.c and VII.D.3 shall be accomplished.
- 4. In consideration of the water rights and other benefits confirmed to the Tribes, Tribal members, and Allottees in this Compact, and of performance by the State and the United States of all actions required by this Compact, and on entry of a final order issuing the decree of the Tribal Water Right held in trust by the United States as quantified in this Compact and displayed in Appendix 38 and occurrence of the events set forth in Article VII.D.2, the Tribes and the United States as trustee for the Tribes, Tribal members, and Allottees shall waive, release, and relinquish any and all claims to water rights or to the use of water, and shall dismiss any such claims filed pursuant to Article VII.D.2, existing on the Effective Date.
- E. Settlement of Tribal Claims Against the United States. Waiver of claims against the United States by the Tribes, their members and Allottees shall be as provided by Congress.
- F. Binding Effect. After the Effective Date and the entry of a final decree by the Montana Water Court of the water rights quantified by this Compact, or if necessary the Federal court in Abell, the Compact's terms shall be binding on:
 - 1. The State and any Person using, claiming or in any manner asserting any right under the authority of the State to the use of water in the State; provided that, the validity of consent, ratification, or authorization by the State is to be determined by State law;
 - 2. The Tribes and any Person using, claiming or in any manner asserting any right to the use of the Tribal Water Right, or any right arising under any doctrine of reserved or aboriginal water rights for the Tribes, Tribal members, and Allottees, or any rights arising under Tribal law; provided that, the validity of consent, ratification or authorization by the Tribes is to be determined by Tribal and, if applicable, Federal law; and
 - 3. The United States and any Person using, claiming or in any manner asserting any right under the authority of the United States to the use of water in the State; provided that, the validity of consent, ratification or authorization by the United States is to be determined by Federal law.

ARTICLE VIII - LEGISLATION/DEFENSE OF COMPACT

- A. State Legislation. The State and the Tribes agree to seek ratification of the Compact by the Montana Legislature and any additional State legislation necessary to effectuate the Compact.
- B. Federal Legislation. The State and the Tribes agree to seek ratification of the Compact by Congress and any additional Federal legislation necessary to effectuate the Compact.
 - 1. The State and the Tribes will support provisions in the Federal legislation ratifying this Compact that authorizes the United States District Court for the District of Montana in

Missoula to review decisions of the Board and the MFWP authorized in the Compact; provided that, the sovereign immunity of the United States is not waived by such provision of the legislation.

- 2. The State and Tribes will support provisions in the Federal legislation ratifying this Compact that authorizes the Net Power Revenues distributions described in Article IV.H.3.
- 3. The State and the Tribes will support provisions in the Federal legislation ratifying this Compact that delegates to the Secretary the authority to ratify future amendments on behalf of the United States pursuant to Article VII.A.1.
- C. Tribal Legislation. The State and the Tribes agree to seek ratification of the Compact by the Tribes and any Tribal legislation necessary to effectuate the Compact.
- D. Defense of the Compact. The Parties agree to defend the Compact after its Effective Date from all challenges and attacks and in all proceedings pursuant to Article VII.B and C.

IN WITNESS WHEREOF the representatives of the Confederated Salish and Kootenai Tribes, the State of Montana, and the United States have signed this Compact on the 17 day of 2021.

THE UNITED STATES OF AMERICA

Date: Sept 17, 2021

Secretary of the Interior

¹ The Secretary of the Interior is executing the Compact pursuant to Section 4(b) of the Montana Water Rights Protection Act, and her signature is conditioned upon the interpretations set forth in the attached Execution Statement.



THE SECRETARY OF THE INTERIOR WASHINGTON

EXECUTION STATEMENT FOR THE WATER RIGHTS COMPACT ENTERED INTO BY THE STATE OF MONTANA, THE CONFEDERATED SALISH AND KOOTENAI TRIBES OF THE FLATHEAD RESERVATION, AND THE UNITED STATES OF AMERICA

Today, I am honored to sign the Water Rights Compact entered into by the State of Montana, the Confederated Salish and Kootenai Tribes of the Flathead Indian Reservation (Tribes), and the United States of America (Compact). I am issuing this execution statement to clarify the authority under which I am signing the Compact.

The Montana Legislature passed the Compact on April 16, 2015, and the Governor of Montana signed the Compact legislation on April 24, 2015. The United States Congress passed the Montana Water Rights Protection Act (Settlement Act) on December 21, 2020, and the President of the United States signed the Settlement Act on December 27, 2020. The Tribes ratified both the Compact and the Settlement Act by resolution on December 29, 2020.

Section 4(a) of the Settlement Act provides that the Compact is authorized, ratified, and confirmed as "modified by this Act," and section 4(b) directs that, to the extent that the Compact does not conflict with the Settlement Act, the Secretary of the Interior (Secretary) is directed to execute the Compact, including all exhibits to, appendices to, and parts of the Compact requiring the signature of the Secretary (which includes only the waivers and releases provided in section 10(a) of the Settlement Act and executed with the Compact).

I have determined that the Compact does not conflict with the Settlement Act and that the Settlement Act governs as follows:

- 1. Section 6 of the Settlement Act clarifies that the ownership and priority date of the Tribes' Hungry Horse Reservoir allocation recognized in Article III.C.1.c of the Compact are based on the United States Bureau of Reclamation's water rights for Hungry Horse Reservoir; and
- 2. Section 10(a)(4) of the Settlement Act requires the Tribes to relinquish the water rights located within the Flathead basin and as described in Appendices 28 and 29 to the Compact.

I also note two typographical errors in the Compact: the reference in Article VI.A of the Compact to "Articles IV.H.1.a and b above" should refer to "Appendix 3.4," and the reference in Article VII.D.3 of the Compact to "VII.D.3" should refer to "VII.D.4."

Thus, pursuant to section 4(b) of the Settlement Act, I am proudly executing the Compact today.

Date: Sept. 17, 2021

Deb Haaland

Exhibit 2, Appendix 2

Abstracts of the Tribal Water Right

Compact Appendix 5: Flathead Indian Irrigation Project- Irrigation Water Diversions Abstracts

V1.2022_0309 APPENDIX 5

Page 1 of 9

STATE OF MONTANA DEPARTMENT OF NATURAL RESOURCES AND CONSERVATION

1424 9TH AVENUE P.O.BOX 201601 HELENA, MONTANA 59620-1601

GENERAL ABSTRACT

**** THIS IS AN INTERBASIN TRANSFER ****

THIS APPROPRIATION OF WATER TAKES WATER FROM THE FLATHEAD RIVER, BELOW FLATHEAD LAKE (BASIN 76L) AND TRIBUTARIES TO THE CLARK FORK RIVER BELOW THE FLATHEAD RIVER (BASIN 76N), AND USES THE WATER IN THE FLATHEAD RIVER DRAINAGE, BELOW FLATHEAD LAKE (BASIN 76L).

Water Right Number: 76L 30052930 COMPACT

Version: 1 -- ORIGINAL RIGHT

Version Status:

Owners: USA (DEPT OF INTERIOR BUREAU OF INDIAN AFF)

IN TRUST FOR CONFEDERATED SALISH & KOOTENAI

TRIBES

OF MONTANA

911 NE 11TH AVENUE PORTLAND, OR 97232-4169

ALL COMMUNICATION SHALL BE COPIED TO THE CSKT TRIBAL CHAIRMAN AS THE

BENEFICIAL OWNER AT PO BOX 278, PABLO, MT 59855-0278.

Priority Date: JULY 16, 1855 at 12:00 A.M.

Enforceable Priority Date: JULY 16, 1855 at 12:00 A.M.

Purpose (use): IRRIGATION

Irrigation Type: SPRINKLER/FLOOD

THIS WATER RIGHT IS INCIDENTALLY USED FOR STOCKWATER, WETLANDS,

AND LAWN AND GARDEN.

Maximum Flow Rate:

THE MAXIMUM FLOW RATE IS SUBJECT TO ARTICLE IV.C THROUGH F OF THE

COMPACT.

Maximum Volume:

THE MAXIMUM VOLUME (RIVER DIVERSION ALLOWANCE) IS SUBJECT TO

ARTICLE IV.C THROUGH F OF THE COMPACT AND APPENDIX 3.2.

Maximum Acres: 13,767.07

Source Name: FINLEY CREEK

Source Type: SURFACE WATER

Source Name: UNNAMED TRIBUTARY OF ALDER CREEK

Source Type: SURFACE WATER

Source Name: LITTLE CREEK

Source Type: SURFACE WATER

Source Name: BRIGGS CREEK

Source Type: SURFACE WATER

Source Name: UNNAMED TRIBUTARY OF MCGINNIS CREEK

Source Type: SURFACE WATER

Source Name: MCGINNIS CREEK

Source Type: SURFACE WATER

Source Name: LITTLE BITTERROOT RIVER
Source Type: SURFACE WATER

Source Name: MILL CREEK

Source Type: SURFACE WATER

Source Name: REDMOND CREEK

Source Type: SURFACE WATER

Source Name: HOT SPRINGS CREEK

Source Type: SURFACE WATER

Source Name: DRY FORK CREEK

Source Type: SURFACE WATER

Source Name: LETZEN GULCH

Source Type: SURFACE WATER

PROPOSED.V1.2015

Category: FIIP WATER USE - LITTLE BITTEROOT

V1.2022_0309 APPENDIX 5 Page 2 of 9

Source Name: GARDEN CREEK

Source Type: SURFACE WATER
Source Name: MILL POCKET CREEK
Source Type: SURFACE WATER

Source Name: MARKLE CREEK

Source Type: SURFACE WATER

Source Name: ALDER CREEK

Source Type: SURFACE WATER

 $\label{eq:mill} \mbox{MILL CREEK IS A TRIBUTARY OF LITTLE BITTERROOT RIVER}.$

FINLEY CREEK IS A TRIBUTARY OF DRY FORK CREEK.

Point of Diversion and Means of Diversion:

IDGovt LotQtr SecSecTwpRgeCounty1SENE121N24WSANDERS

Period of Diversion: APRIL 15 TO SEPTEMBER 15

Source Name:

Diversion Means: PUMP

Diversion Type: SECONDARY

NESE 2 21N 24W SANDERS

Period of Diversion: APRIL 15 TO SEPTEMBER 15

Source Name:

Diversion Means: PUMP

Diversion Type: SECONDARY

NESW 2 21N 24W SANDERS

Period of Diversion: APRIL 15 TO SEPTEMBER 15

Source Name:

Diversion Means: PUMP

Diversion Type: SECONDARY

4 SWNW 3 21N 24W SANDERS

Period of Diversion: APRIL 15 TO SEPTEMBER 15

Source Name: HOT SPRINGS CREEK

Diversion Means: HEADGATE **Diversion Type:** PRIMARY

Ditch Name: CAMAS C CANAL

5 NENW 13 21N 24W SANDERS

Period of Diversion: APRIL 15 TO SEPTEMBER 15

Source Name: MARKLE CREEK

Diversion Means: DITCH **Diversion Type:** PRIMARY

Ditch Name: CAMAS C CANAL

SENE 30 22N 23W SANDERS

Period of Diversion: APRIL 15 TO SEPTEMBER 15

Source Name:

Diversion Means: PUMP

Diversion Type: SECONDARY

7 SENE 30 22N 23W SANDERS

Period of Diversion: JANUARY 1 TO DECEMBER 31

Source Name:

Diversion Means: DAM

Diversion Type: SECONDARY

8 2 31 22N 23W SANDERS

Period of Diversion: JANUARY 1 TO DECEMBER 31

Source Name: DRY FORK CREEK

Diversion Means: DAM **Diversion Type:** PRIMARY

V1.2022_0309 Category: FIIP WATER USE - LITTLE BITTEROOT **APPENDIX 5**

Page 3 of 9

<u>ID</u> Govt Lot Qtr Sec <u>Sec</u> **Twp Rge County** 9 3 22N 24W SANDERS

Period of Diversion: JANUARY 1 TO DECEMBER 31 55.00 CFS Flow Rate:

Source Name: DRY FORK CREEK

Diversion Means: DAM **Diversion Type: PRIMARY**

CAMAS C CANAL Ditch Name:

10 22N 24W SANDERS

Period of Diversion: APRIL 15 TO SEPTEMBER 15

Source Name: LETZEN GULCH

Diversion Means: DITCH **Diversion Type: PRIMARY**

Ditch Name: CAMAS D CANAL

11 **NENE** 22N 24W SANDERS

Period of Diversion: APRIL 15 TO SEPTEMBER 15

Source Name: LITTLE CREEK

Diversion Means: DITCH **Diversion Type: PRIMARY**

Ditch Name: CAMAS D CANAL

22N 24W SANDERS 12 10 NESE

Period of Diversion: APRIL 15 TO SEPTEMBER 15

Source Name:

Diversion Means: PUMP

Diversion Type: SECONDARY

13 **SWNE** 11 22N 24W SANDERS

Period of Diversion: APRIL 15 TO SEPTEMBER 15

Source Name:

Diversion Means: PUMP

Diversion Type: SECONDARY

14 **NWSE** 11 22N 24W SANDERS

Period of Diversion: APRIL 15 TO SEPTEMBER 15

Source Name:

Diversion Means: PUMP

Diversion Type: SECONDARY

15 **SESW** 13 22N 24W SANDERS

Period of Diversion: APRIL 15 TO SEPTEMBER 15

Source Name:

Diversion Means: PUMP

Diversion Type: SECONDARY

16 **NWNE** 14 22N 24W SANDERS

Period of Diversion: APRIL 15 TO SEPTEMBER 15

Source Name:

Diversion Means: PUMP

Diversion Type: SECONDARY

17 SENE 14 22N 24W SANDERS

Period of Diversion: APRIL 15 TO SEPTEMBER 15

Source Name:

Diversion Means: PUMP

Diversion Type: SECONDARY

18 SENE 21 22N 24W SANDERS

Period of Diversion: APRIL 15 TO SEPTEMBER 15

Source Name: GARDEN CREEK Diversion Means: HEADGATE **Diversion Type: PRIMARY**

CAMAS C CANAL Ditch Name:

V1.2022_0309 Category: FIIP WATER USE - LITTLE BITTEROOT **APPENDIX 5**

Page 4 of 9

<u>ID</u> Govt Lot Qtr Sec <u>Sec</u> **Twp** Rge County 19 SANDERS **NWSE** 23 22N 24W

Period of Diversion: APRIL 15 TO SEPTEMBER 15

Source Name:

Diversion Means: PUMP

Diversion Type: SECONDARY

20 **NWNE** 25 22N 24W SANDERS

Period of Diversion: APRIL 15 TO SEPTEMBER 15

Source Name:

Diversion Means: PUMP

Diversion Type: SECONDARY

21 NWNW25 22N 24W SANDERS

Period of Diversion: APRIL 15 TO SEPTEMBER 15

Source Name:

Diversion Means: PUMP

Diversion Type: SECONDARY

22 SWSF 25 22N 24W SANDERS

Period of Diversion: APRIL 15 TO SEPTEMBER 15

Source Name:

Diversion Means: PUMP

Diversion Type: SECONDARY

SESW 23 25 22N 24W SANDERS

Period of Diversion: APRIL 15 TO SEPTEMBER 15

Source Name:

Diversion Means: PUMP

Diversion Type: SECONDARY

24 NENE 26 22N 24W SANDERS

Period of Diversion: APRIL 15 TO SEPTEMBER 15

Source Name:

Diversion Means: PUMP

Diversion Type: SECONDARY

25 31 22N 24W SANDERS

Period of Diversion: APRIL 15 TO SEPTEMBER 15

Source Name:

Diversion Means: PUMP

Diversion Type: SECONDARY

26 SESW 27 22N 25W SANDERS

Period of Diversion: APRIL 15 TO SEPTEMBER 15 Flow Rate: 8.00 CFS

Source Name: UNNAMED TRIBUTARY OF MCGINNIS CREEK

Diversion Means: DITCH **Diversion Type: PRIMARY**

Ditch Name: MCGINNIS DITCH

27 **SWNE** 34 22N 25W SANDERS

Period of Diversion: APRIL 15 TO SEPTEMBER 15 Flow Rate: 8.00 CFS

Source Name: MCGINNIS CREEK

Diversion Means: DITCH **Diversion Type: PRIMARY**

Ditch Name: MCGINNIS DITCH

28 22N 25W SANDERS NENW 34

Period of Diversion: APRIL 15 TO SEPTEMBER 15 Flow Rate: 8.00 CFS

UNNAMED TRIBUTARY OF MCGINNIS CREEK **Source Name:**

Diversion Means: DITCH **Diversion Type: PRIMARY**

MCGINNIS DITCH **Ditch Name:**

V1.2022_0309 Category: FIIP WATER USE - LITTLE BITTEROOT **APPENDIX 5** Page 5 of 9

<u>ID</u> Govt Lot Qtr Sec <u>Sec</u> **Twp** Rge County 29 SANDERS **SESW** 16 23N 24W

Period of Diversion: JANUARY 1 TO DECEMBER 31

DRY FORK CREEK **Source Name:**

Diversion Means: DAM **Diversion Type: PRIMARY**

DRY FORK FEEDER CANAL **Ditch Name:**

30 SENW 21 23N 24W SANDERS

Period of Diversion: APRIL 15 TO SEPTEMBER 15

Source Name: DRY FORK CREEK

Diversion Means: HEADGATE **Diversion Type: PRIMARY**

Ditch Name: CAMAS B AND D CANALS

31 SWNW 23N 24W SANDERS

Period of Diversion: APRIL 15 TO SEPTEMBER 15

Source Name: FINLEY CREEK

Diversion Means: DITCH **Diversion Type: PRIMARY**

Ditch Name: CAMAS D CANAL

32 34 23N 24W SANDERS NESE

Period of Diversion: APRIL 15 TO SEPTEMBER 15

Source Name:

Diversion Means: PUMP

Diversion Type: SECONDARY

33 23N 25W SANDERS NWSW 15

Period of Diversion: JANUARY 1 TO DECEMBER 31 25.00 CFS Flow Rate:

Source Name: UNNAMED TRIBUTARY OF ALDER CREEK

Diversion Means: DITCH **Diversion Type: PRIMARY Ditch Name:** ALDER DITCH

34 NWSW 15 23N 25W SANDERS

Period of Diversion: JANUARY 1 TO DECEMBER 31 Flow Rate: 25.00 CFS

UNNAMED TRIBUTARY OF ALDER CREEK **Source Name:**

Diversion Means: HEADGATE **Diversion Type:** PRIMARY **Ditch Name:** ALDER DITCH

35 NESW 16 23N 25W SANDERS

Period of Diversion: JANUARY 1 TO DECEMBER 31 25.00 CFS Flow Rate:

Source Name: ALDER CREEK **Diversion Means: DIVERSION DAM**

Diversion Type: PRIMARY Ditch Name: ALDER DITCH

NWSE 16 24N 24W SANDERS

Period of Diversion: JANUARY 1 TO DECEMBER 31 Flow Rate: 89.00 CFS

Source Name: LITTLE BITTERROOT RIVER

Diversion Means: DIVERSION DAM

Diversion Type: PRIMARY

Ditch Name: CAMAS A CANAL

37 **NENW** 21 24N 24W SANDERS

Period of Diversion: JANUARY 1 TO DECEMBER 31 Flow Rate: 89.00 CFS

Source Name: MILL CREEK **Diversion Means:** HEADGATE **Diversion Type: PRIMARY**

Ditch Name: CAMAS A CANAL

V1.2022_0309 Category: FIIP WATER USE - LITTLE BITTEROOT **APPENDIX 5** Page 6 of 9

<u>ID</u> **Qtr Sec Govt Lot** <u>Sec</u> **Twp** Rge County 38 NWNW 34 24N 24W SANDERS

Period of Diversion: JANUARY 1 TO DECEMBER 31 89.00 CES Flow Rate:

Source Name: MILL POCKET CREEK

Diversion Means: HEADGATE **Diversion Type: PRIMARY**

CAMAS A CANAL Ditch Name:

39 SENE 18 25N 24W FLATHEAD

Period of Diversion: JANUARY 1 TO DECEMBER 31 **Source Name:** LITTLE BITTERROOT RIVER

Diversion Means: DAM **Diversion Type: PRIMARY**

SESW 13 25N 25W FLATHEAD

Period of Diversion: APRIL 15 TO SEPTEMBER 15

Source Name: BRIGGS CREEK Diversion Means: HEADGATE **Diversion Type: PRIMARY**

Ditch Name: BRIGGS-REDMOND DITCH

41 NESW 24 25N 25W FLATHEAD

Period of Diversion: APRIL 15 TO SEPTEMBER 15

Source Name: REDMOND CREEK

Diversion Means: HEADGATE **Diversion Type: PRIMARY**

Ditch Name: BRIGGS-REDMOND DITCH

42 27N 24W FLATHEAD 16

Period of Diversion: JANUARY 1 TO DECEMBER 31 **Source Name:** LITTLE BITTERROOT RIVER

Diversion Means: DAM **Diversion Type: PRIMARY**

> WATER DIVERTED AT #41 (REDMOND CR) AND #40 (BRIGGS CR) IS CONVEYED THROUGH BRIGGS-REDMOND DITCH TO DIVERSION #39 (HUBBART RESERVOIR). WATER PASSED-THROUGH OR IMPOUNDED AT DIVERSIONS #42 (LITTLE BITTERROOT RESERVOIR) AND #39 (HUBBART RESERVOIR) USES LITTLE BITTERROOT RIVER AS A NATURAL CARRIER TO DIVERSION #36 (CAMAS A). WATER DIVERTED AT #36 (L BITTERROOT RIVER), #37 (MILL CR) AND #38 (MILL POCKET CR) IS CONVEYED TO THE PLACE OF USE AND DRY FORK CREEK WHICH IS USED AS A NATURAL CARRIER TO DIVERSIONS #30 (CAMAS B AND D) AND #9 (LOWER DRY FORK RESERVOIR). WATER DIVERTED AT #35 (ALDER CR), #33 (ALDER CR TRIB), & #34 (ALDER CR TRIB) IS CONVEYED THROUGH ALDER DITCH TO DRY FORK CREEK WHICH IS USED AS A NATURAL CARRIER TO DIVERSION #29 (UPPER DRY FORK RESERVOIR).

> WATER PASSED-THROUGH OR IMPOUNDED AT DIVERSION #29 (UPPER DRY FORK RESERVOIR) USES DRY FORK CREEK AS A NATURAL CARRIER TO DIVERSIONS #30 (CAMAS B AND D) AND #9 (LOWER DRY FORK RESERVOIR) AND IS CONVEYED THROUGH DRY FORK FEEDER CANAL TO THE PLACE OF USE. WATER DIVERTED AT #30 (DRY FORK CR), #31 (FINLEY CR), #10 (LETZEN GULCH), AND #11 (LITTLE CR) IS CONVEYED THROUGH CAMAS D CANAL TO THE PLACE OF USE. WATER DIVERTED AT #30 (DRY FORK CR) IS ALSO CONVEYED THROUGH THE CAMAS B CANAL TO THE PLACE OF USE AND MULTIPLE UNNAMED COULEES WHICH ARE USED AS NATURAL CARRIERS TO PUMP-BACK DIVERSIONS #32, #13, #14 AND #7 (RESERVOIR). WATER PASSED-THROUGH OR IMPOUNDED AT DIVERSION #7 (PUMP-BACK RESERVOIR) USES AN UNNAMED COULEE AS A NATURAL CARRIER TO PUMP-BACK DIVERSION #6.

ID Govt Lot Qtr Sec Sec Twp Rge County

WATER PASSED-THROUGH OR IMPOUNDED AT DIVERSION #9 (LOWER DRY FORK RESERVOIR) USES DRY FORK CREEK AS A NATURAL CARRIER TO PUMP-BACK DIVERSIONS #12, #16, #17, #15, #20, #22 AND #8 (RESERVOIR) AND IS CONVEYED THROUGH CAMAS C CANAL TO THE PLACE OF USE, DIVERSION #18 (CAMAS C AT GARDEN CR) AND GARDEN CREEK WHICH IS USED AS A NATURAL CARRIER TO PUMP-BACK DIVERSIONS #19, #24, #21 AND #23. WATER PASSED-THROUGH OR IMPOUNDED AT DIVERSION #8 (PUMP-BACK RESERVOIR) USES DRY FORK CREEK AS A NATURAL CARRIER TO PUMP-BACK DIVERSION #25. WATER DIVERTED AT #26 (MCGINNIS CR TRIB), #28 (MCGINNIS CR TRIB) AND #27 (MCGINNIS CR) IS CONVEYED THROUGH MCGINNIS DITCH TO GARDEN CREEK WHICH IS USED AS A NATURAL CARRIER TO DIVERSION #18 (CAMAS A) AND PUMP-BACK DIVERSIONS #19, #24, #21 AND #23.

WATER DIVERTED AT #18 (GARDEN CR) AND #4 (HOT SPRINGS CR) IS CONVEYED THROUGH CAMAS C CANAL TO THE PLACE OF USE; TO DIVERSION #5 (CAMAS C AT MARKLE CR); AND TO WARM SPRINGS CREEK WHICH IS USED AS A NATURAL CARRIER TO PUMP-BACK DIVERSIONS #3, #2, AND #1. WATER DIVERTED AT #5 (MARKLE CR) IS CONVEYED THROUGH CAMAS C CANAL TO THE PLACE OF USE.

SECONDARY POINT OF DIVERSION WATER SOURCES ARE A MIX OF RELEASES FROM THE PRIMARY POINTS OF DIVERSION.

UNNAMED DRY FORK PUMP-BACK RESERVOIR IS ALSO SUPPLIED BY DIVERSION(S) #35 (ALDER CR), #33 (ALDER CR TRIB), #34 (ALDER CR TRIB), #36 (CAMAS A AT LITTLE BITTERROOT R), #37 (CAMAS A AT MILL CR), AND #38 (CAMAS A AT MILL POCKET CR).

LOWER DRY FORK RESERVOIR IS ALSO SUPPLIED BY DIVERSIONS #35 (ALDER CR), #33 (ALDER CR TRIB), #34 (ALDER CR TRIB), #36 (CAMAS A AT LITTLE BITTERROOT R), #37 (CAMAS A AT MILL CR), AND #38 (CAMAS A AT MILL POCKET CR).

UPPER DRY FORK RESERVOIR IS ALSO SUPPLIED BY DIVERSIONS #35 (ALDER CR), #33 (ALDER CR TRIB), AND #34 (ALDER CR TRIB).

UNNAMED CAMAS B PUMP-BACK RESERVOIR IS ALSO SUPPLIED BY DIVERSIONS #35 (ALDER CR), #33 (ALDER CR TRIB), #34 (ALDER CR TRIB), #36 (CAMAS A AT LITTLE BITTERROOT R), #37 (CAMAS A AT MILL CR), AND #38 (CAMAS A AT MILL POCKET CR).

WATER IN UNNAMED CAMAS B PUMP-BACK RESERVOIR IS IMPOUNDED AT DIVERSION #7.

HUBBART RESERVOIR IS ALSO SUPPLIED BY DIVERSIONS #40 (BRIGGS CR) AND #41 (REDMOND CR).

Reservoir: ON STREAM Reservoir Name UNNAMED DRY FORK PUMP-BACK

Govt LotQtr SecSecTwpRgeCounty23122N23WSANDERS

Diversion to Reservoir: DIVERSION # 8

Reservoir: ON STREAM Reservoir Name LOWER DRY FORK RESERVOIR

Govt Lot Qtr Sec Sec Twp Rge County
4 3 22N 24W SANDERS

Diversion to Reservoir: DIVERSION # 9

Dam Height:29.50 FEETSurface Area:370.00 ACRESCurrent Capacity:3,860.00 ACRE-FEET

Reservoir: ON STREAM Reservoir Name UPPER DRY FORK RESERVOIR

Govt LotQtr SecSecTwpRgeCountySESW1623N24WSANDERS

Diversion to Reservoir: DIVERSION # 29

Dam Height:40.00 FEETSurface Area:320.00 ACRESCurrent Capacity:2,800.00 ACRE-FEET

Reservoir: OFF STREAM Reservoir Name UNNAMED CAMAS B PUMP-BACK

Govt Lot Qtr Sec Sec Twp Rge County
SENW 21 23N 24W SANDERS

Diversion to Reservoir: DIVERSION # 30

Reservoir: ON STREAM Reservoir Name HUBBART RESERVOIR

Diversion to Reservoir: DIVERSION # 39

Dam Height:130.00 FEETSurface Area:1,450.00 ACRESCurrent Capacity:12,000.00 ACRE-FEET

Reservoir: ON STREAM Reservoir Name LITTLE BITTERROOT RESERVOIR

Diversion to Reservoir: DIVERSION # 42

Dam Height:17.00 FEETSurface Area:3,950.00 ACRESCurrent Capacity:26,400.00 ACRE-FEET

SEE THE ATTACHED RESERVOIR DIAGRAMS.

Period of Use: APRIL 15 to OCTOBER 15

Place of Use:

riace of Use:							
<u>ID</u>	<u>Acres</u>	Govt Lot	Qtr Sec	<u>Sec</u>	<u>Twp</u>	Rge	County
1				6	21N	23W	SANDERS
2				7	21N	23W	SANDERS
3				1	21N	24W	SANDERS
4				2	21N	24W	SANDERS
5				3	21N	24W	SANDERS
6				10	21N	24W	SANDERS
7				11	21N	24W	SANDERS
8				12	21N	24W	SANDERS
9				13	21N	24W	SANDERS
10				6	22N	23W	SANDERS
11				7	22N	23W	SANDERS
12				18	22N	23W	SANDERS
13				19	22N	23W	SANDERS
14				20	22N	23W	LAKE
15				29	22N	23W	LAKE
16				30	22N	23W	SANDERS
17				31	22N	23W	SANDERS
18				32	22N	23W	LAKE
19				1	22N	24W	SANDERS
20				2	22N	24W	SANDERS
21				3	22N	24W	SANDERS
22				4	22N	24W	SANDERS
23				9	22N	24W	SANDERS
24				10	22N	24W	SANDERS
25				11	22N	24W	SANDERS
26				12	22N	24W	SANDERS
27				13	22N	24W	SANDERS
28				14	22N	24W	SANDERS
29				15	22N	24W	SANDERS
30				16	22N	24W	SANDERS
31				21	22N	24W	SANDERS
32				22	22N	24W	SANDERS
33				23	22N	24W	SANDERS
34				24	22N	24W	SANDERS
35				25	22N	24W	SANDERS
36				26	22N	24W	SANDERS
37				27	22N	24W	SANDERS
38				34	22N	24W	SANDERS
39				35	22N	24W	SANDERS
40				36	22N	24W	SANDERS
41				3	23N	24W	SANDERS
42				9	23N	24W	SANDERS
43				10	23N	24W	SANDERS
44				15	23N	24W	SANDERS
45				16	23N	24W	SANDERS
46				21	23N	24W	SANDERS
47				26	23N	24W	SANDERS
48				27	23N	24W	SANDERS
49				28	23N	24W	SANDERS
50				33	23N	24W	SANDERS

Acres Govt Lot

V1.2022_0309 APPENDIX 5 Page 9 of 9

Place of Use:

_					
51		34	23N	24W	SANDERS
52		35	23N	24W	SANDERS
53		36	23N	24W	SANDERS
54		34	24N	24W	SANDERS

Twp

Rge County

Remarks:

THE WATER RIGHTS FOLLOWING THIS STATEMENT ARE ASSOCIATED WHICH MEANS THE RIGHTS SHARE THE SAME POINT OF DIVERSION AND RESERVOIR.

Otr Sec Sec

30052927 30052930

THE MAP DATA SOURCE FOR PLACE OF USE AND POINT OF DIVERSION FOR THIS WATER RIGHT ARE CONTAINED IN A GIS DATABASE FILE ENTITLED "CSKT-MT WATER RIGHTS COMPACT." THIS FILE MAY BE DOWNLOADED FROM THE MONTANA STATE LIBRARY (NRIS.MT.GOV) OR OBTAINED IN HARDCOPY FORM FROM THE OFFICE OF THE ENGINEER OF THE FLATHEAD RESERVATION WATER MANAGEMENT BOARD.

NO MORE THAN 135,000 ACRES MAY BE IRRIGATED DURING ANY GIVEN IRRIGATION SEASON WITHIN THE PLACE OF USE DESCRIBED BY WATER RIGHTS 76L 30052930, 76L 30052931, AND 76L 30052932.

THE EXERCISE OF THIS WATER RIGHT IS SUBJECT TO THE TERMS AND CONDITIONS OF THE WATER RIGHTS COMPACT ENTERED INTO BY THE CONFEDERATED SALISH AND KOOTENAI TRIBES, THE STATE OF MONTANA, AND THE UNITED STATES OF AMERICA.

THIS WATER RIGHT CANNOT BE EXERCISED, IN ORDER TO FILL LITTLE BITTERROOT RESERVOIR OR HUBBART RESERVOIR, TO MAKE A CALL ON ANY WATER RIGHT ARISING UNDER STATE LAW THAT WAS IN EXISTENCE AS OF THE EFFECTIVE DATE OF THE WATER RIGHTS COMPACT BETWEEN THE CONFEDERATED SALISH AND KOOTENAI TRIBES, THE STATE OF MONTANA AND THE UNITED STATES OF AMERICA THAT IS OPERATING WITHIN THE LAWFUL PARAMETERS OF THAT WATER RIGHT. THE EXERCISE OF THIS WATER RIGHT CANNOT EXTEND TO REQUIRING THE USE OF ANY OTHER PERSON'S WATER RIGHT SO AS TO MAKE WATER AVAILABLE TO SATISFY THIS WATER RIGHT'S ABILITY TO FILL LITTLE BITTERROOT RESERVOIR AND HUBBART RESERVOIR.

SEE 30052930 MAP EXHIBIT(S) 1 THROUGH 15.

THE FOLLOWING ADMINISTRATIVE AREAS, AS DEFINED IN APPENDIX 3.2 TO THE COMPACT, ARE PERTINENT TO THIS WATER RIGHT: LITTLE BITTERROOT LAKE, HUBBART RESERVOIR, LITTLE BITTERROOT RIVER, ALDER DIVERSION, MCGINNIS DIVERSION.

THIS WATER RIGHT IS LOCATED IN WHOLE OR IN PART WITHIN THE EXTERIOR BOUNDARY OF THE FLATHEAD INDIAN RESERVATION.

V1.2022_0309 Category: FIIP WATER USE - JOCKO **APPENDIX 5** Page 1 of 8

STATE OF MONTANA DEPARTMENT OF NATURAL RESOURCES AND CONSERVATION

1424 9TH AVENUE P.O.BOX 201601 HELENA, MONTANA 59620-1601

GENERAL ABSTRACT

**** THIS IS AN INTERBASIN TRANSFER ****

THIS APPROPRIATION OF WATER TAKES WATER FROM THE FLATHEAD RIVER, BELOW FLATHEAD LAKE (BASIN 76L) AND FROM TRIBUTARIES TO THE BLACKFOOT RIVER (BASIN 76F) AND USES THE WATER IN THE FLATHEAD RIVER DRAINAGE, BELOW FLATHEAD LAKE (BASIN 76L).

Water Right Number: 76L 30052931 COMPACT

Version: 1 -- ORIGINAL RIGHT

Version Status:

USA (DEPT OF INTERIOR BUREAU OF INDIAN AFF) **Owners:**

IN TRUST FOR CONFEDERATED SALISH & KOOTENAI

TRIBES OF MONTANA

911 NE 11TH AVENUE PORTLAND, OR 97232-4169

ALL COMMUNICATION SHALL BE COPIED TO THE CSKT TRIBAL CHAIRMAN AS THE

BENEFICIAL OWNER AT PO BOX 278, PABLO, MT 59855-0278.

Priority Date: JULY 16, 1855 at 12:00 A.M.

Enforceable Priority Date: JULY 16, 1855 at 12:00 A.M.

Purpose (use): **IRRIGATION**

> SPRINKLER/FLOOD **Irrigation Type:**

> > THIS WATER RIGHT IS INCIDENTALLY USED FOR STOCKWATER, WETLANDS,

AND LAWN AND GARDEN.

Maximum Flow Rate:

THE MAXIMUM FLOW RATE IS SUBJECT TO ARTICLE IV.C THROUGH F OF THE

COMPACT.

Maximum Volume:

THE MAXIMUM VOLUME (RIVER DIVERSION ALLOWANCE) IS SUBJECT TO

ARTICLE IV.C THROUGH F OF THE COMPACT AND APPENDIX 3.2.

Maximum Acres: 11.163.69

Source Name: GOLD CREEK

Source Type: SURFACE WATER **Source Name:** AGATE STEVENS CREEK **Source Type:** SURFACE WATER

Source Name: JOCKO RIVER

> SURFACE WATER **Source Type:**

Source Name: PLACID CREEK, NORTH FORK

> SURFACE WATER **Source Type:**

Source Name: REVAIS CREEK

SURFACE WATER **Source Type: Source Name:** BLODGETT CREEK

> **Source Type:** SURFACE WATER

Source Name: MCCLURE CREEK **Source Type:** SURFACE WATER

Source Name: BARNABY CREEK SURFACE WATER **Source Type:**

Source Name: BIG KNIFE CREEK SURFACE WATER **Source Type:**

Source Name: SCHLEY CREEK

> SURFACE WATER **Source Type:**

Source Name: AGENCY CREEK

> SURFACE WATER **Source Type:**

Source Name: FINLEY CREEK

> **Source Type:** SURFACE WATER

PROPOSED.V1.2015

Category: FIIP WATER USE - JOCKO

V1.2022_0309 APPENDIX 5 Page 2 of 8

Source Name: JOCKO RIVER, MIDDLE FORK

Source Type: SURFACE WATER

Source Name: STEVENS CREEK

Source Type: SURFACE WATER

Source Name: PELLEW CREEK

Source Type: SURFACE WATER

Source Name: LAMOOSE CREEK

Source Type: SURFACE WATER

Source Name: MOIESE CREEK

Source Type: SURFACE WATER

Source Name: FINLEY CREEK, EAST FORK

Source Type: SURFACE WATER

Source Name: COLD CREEK

Source Type: SURFACE WATER

COLD CREEK IS A TRIBUTARY OF JOCKO RIVER. FINLEY CREEK IS A TRIBUTARY OF JOCKO RIVER.

Point of Diversion and Means of Diversion:

IDGovt LotQtr SecSecTwpRgeCounty1NENE615N19WMISSOULA

Period of Diversion: APRIL 15 TO SEPTEMBER 15

Source Name: SCHLEY CREEK
Diversion Means: HEADGATE
Diversion Type: PRIMARY
Ditch Name: DONEY DITCH

2 NESW 1 16N 19W LAKE

Period of Diversion: APRIL 15 TO SEPTEMBER 15 Flow Rate: 50.00 CFS

Source Name: GOLD CREEK
Diversion Means: HEADGATE
Diversion Type: PRIMARY

Ditch Name: UPPER JOCKO S CANAL

3 SWNW 5 16N 19W LAKE

Period of Diversion: APRIL 15 TO SEPTEMBER 15

Source Name: MOIESE CREEK

Diversion Means: DITCH **Diversion Type:** PRIMARY

Ditch Name: JOCKO K CANAL

4 NWNW 9 16N 19W LAKE

Period of Diversion: APRIL 15 TO SEPTEMBER 15 **Source Name:** AGATE STEVENS CREEK

Diversion Means: DITCH **Diversion Type:** PRIMARY

Ditch Name: JOCKO K CANAL

5 SWNE 10 16N 19W LAKE

Period of Diversion: APRIL 15 TO SEPTEMBER 15 Flow Rate: 245.00 CFS

Source Name: JOCKO RIVER

Diversion Means: DIVERSION DAM

Diversion Type: PRIMARY

Ditch Name: JOCKO K CANAL

6 SWNW 14 16N 19W LAKE

Period of Diversion: APRIL 15 TO SEPTEMBER 15 Flow Rate: 55.00 CFS

Source Name: BIG KNIFE CREEK
Diversion Means: DIVERSION DAM

Diversion Type: PRIMARY

Ditch Name: UPPER JOCKO S CANAL

V1.2022_0309 APPENDIX 5 Page 3 of 8

IDGovt LotQtr SecSecTwpRgeCounty7SWSE1516N19WLAKE

Period of Diversion: APRIL 15 TO SEPTEMBER 15 Flow Rate: 55.00 CFS

Source Name: BLODGETT CREEK

Diversion Means: DITCH **Diversion Type:** PRIMARY

Ditch Name: UPPER JOCKO S CANAL

8 SWSW 15 16N 19W LAKE

Period of Diversion: APRIL 15 TO SEPTEMBER 15

Source Name:

Diversion Means: HEADGATE

Diversion Type: SECONDARY

Ditch Name: UPPER JOCKO C3

9 NESW 16 16N 19W LAKE

Period of Diversion: APRIL 15 TO SEPTEMBER 15 Flow Rate: 35.00 CFS

Source Name: AGENCY CREEK
Diversion Means: HEADGATE
Diversion Type: PRIMARY

Ditch Name: JOCKO E CANAL

10 NENW 20 16N 19W MISSOULA

Period of Diversion: APRIL 15 TO SEPTEMBER 15

Source Name: MCCLURE CREEK

Diversion Means: DITCH **Diversion Type:** PRIMARY

Ditch Name: JOCKO E CANAL

11 SESE 20 16N 19W MISSOULA

Period of Diversion: APRIL 15 TO SEPTEMBER 15

Source Name: MCCLURE CREEK

Diversion Means: DITCH **Diversion Type:** PRIMARY

Ditch Name: UPPER JOCKO J CANAL

12 NENW 21 16N 19W MISSOULA

Period of Diversion: APRIL 15 TO SEPTEMBER 15

Source Name:

Diversion Means:HEADGATEDiversion Type:SECONDARYDitch Name:UPPER JOCKO C5

NESE 21 16N 19W MISSOULA

Period of Diversion: APRIL 15 TO SEPTEMBER 15 Flow Rate: 10.00 CFS

Source Name: AGENCY CREEK
Diversion Means: DIVERSION DAM

Diversion Type: PRIMARY

Ditch Name: UPPER JOCKO J CANAL

14 SESE 21 16N 19W MISSOULA

Period of Diversion: APRIL 15 TO SEPTEMBER 15 Flow Rate: 55.00 CFS

Source Name: AGENCY CREEK
Diversion Means: HEADGATE
Diversion Type: PRIMARY

Ditch Name: UPPER JOCKO S CANAL

15 NWNW 22 16N 19W MISSOULA

Period of Diversion: APRIL 15 TO SEPTEMBER 15

Source Name:

Diversion Means:HEADGATEDiversion Type:SECONDARYDitch Name:UPPER JOCKO C2

IDGovt LotQtr SecSecTwpRgeCounty16NESW2216N19WMISSOULA

Period of Diversion: APRIL 15 TO SEPTEMBER 15 Flow Rate: 55.00 CFS

Source Name: STEVENS CREEK

Diversion Means: DITCH **Diversion Type:** PRIMARY

Ditch Name: UPPER JOCKO S CANAL

17 SENW 28 16N 19W MISSOULA

Period of Diversion: APRIL 15 TO SEPTEMBER 15

Source Name: MCCLURE CREEK

Diversion Means: DITCH **Diversion Type:** PRIMARY

Ditch Name: UPPER JOCKO S CANAL

18 NWNW 30 16N 19W MISSOULA

Period of Diversion: APRIL 15 TO SEPTEMBER 15 Flow Rate: 14.00 CFS

Source Name: FINLEY CREEK
Diversion Means: DIVERSION DAM

Diversion Type: PRIMARY

Ditch Name: JOCKO E CANAL

19 SESW 32 16N 19W MISSOULA

Period of Diversion: APRIL 15 TO SEPTEMBER 15 Flow Rate: 14.00 CFS

Source Name: FINLEY CREEK, EAST FORK

Diversion Means: DIVERSION DAM

Diversion Type: PRIMARY

Ditch Name: JOCKO N CANAL

20 NWSE 29 17N 16W MISSOULA

Period of Diversion: APRIL 15 TO SEPTEMBER 15 Flow Rate: 120.00 CFS

Source Name: PLACID CREEK, NORTH FORK

Diversion Means: DIVERSION DAM

Diversion Type: PRIMARY **Ditch Name:** PLACID CANAL

21 SENW 26 17N 17W MISSOULA

Period of Diversion: JANUARY 1 TO DECEMBER 31 **Source Name:** JOCKO RIVER, MIDDLE FORK

Diversion Means: DAM **Diversion Type:** PRIMARY

22 SENE 28 17N 17W MISSOULA

Period of Diversion: JANUARY 1 TO DECEMBER 31 **Source Name:** JOCKO RIVER, MIDDLE FORK

Diversion Means: DAM **Diversion Type:** PRIMARY

23 NESE 29 17N 18W LAKE

Period of Diversion: APRIL 15 TO SEPTEMBER 15 Flow Rate: 50.00 CFS

Source Name: JOCKO RIVER **Diversion Means:** DIVERSION DAM

Diversion Type: PRIMARY

Ditch Name: UPPER JOCKO S CANAL

24 SENE 31 17N 18W LAKE

Period of Diversion: APRIL 15 TO SEPTEMBER 15 Flow Rate: 50.00 CFS

Source Name: COLD CREEK

Diversion Means: DITCH **Diversion Type:** PRIMARY

Ditch Name: UPPER JOCKO S CANAL

V1.2022_0309 APPENDIX 5

Page 5 of 8

IDGovt LotQtr SecSecTwpRgeCounty25SESW3017N19WLAKE

Period of Diversion: APRIL 15 TO SEPTEMBER 15

Source Name: BARNABY CREEK

Diversion Means: HEADGATE **Diversion Type:** PRIMARY

Ditch Name: JOCKO K CANAL

26 NWSW 32 17N 19W LAKE

Period of Diversion: APRIL 15 TO SEPTEMBER 15

Source Name: PELLEW CREEK

Diversion Means: DITCH **Diversion Type:** PRIMARY

Ditch Name: JOCKO K CANAL

27 NWNW 23 17N 20W LAKE

Period of Diversion: APRIL 15 TO SEPTEMBER 15

Source Name:

Diversion Means: HEADGATE
Diversion Type: SECONDARY
Ditch Name: JOCKO K44

28 NWNW 24 17N 20W LAKE

Period of Diversion: APRIL 15 TO SEPTEMBER 15

Source Name: LAMOOSE CREEK

Diversion Means: HEADGATE **Diversion Type:** PRIMARY

Ditch Name: JOCKO K CANAL

29 SWSE 35 17N 20W LAKE

Period of Diversion: APRIL 15 TO SEPTEMBER 15 Flow Rate: 15.00 CFS

Source Name: JOCKO RIVER **Diversion Means:** DIVERSION DAM

Diversion Type: PRIMARY

Ditch Name: LOWER JOCKO S CANAL

30 SENW 31 18N 20W LAKE

Period of Diversion: APRIL 15 TO SEPTEMBER 15 Flow Rate: 35.00 CFS

Source Name: JOCKO RIVER

Diversion Means: DIVERSION DAM

Diversion Type: PRIMARY

Ditch Name: LOWER JOCKO J CANAL

31 SENW 22 18N 22W SANDERS

Period of Diversion: APRIL 15 TO SEPTEMBER 15 Flow Rate: 27.00 CFS

Source Name: REVAIS CREEK
Diversion Means: DIVERSION DAM

Diversion Type: PRIMARY

Ditch Name: REVAIS R CANAL

32 SWNE 23 18N 22W SANDERS

Period of Diversion: APRIL 15 TO SEPTEMBER 15

Source Name:

Diversion Means: PUMP

Diversion Type: SECONDARY

V1.2022_0309 APPENDIX 5

Page 6 of 8

ID Govt Lot Qtr Sec Sec Twp Rge County

WATER DIVERTED AT #20 (N FORK PLACID) IS CONVEYED THROUGH PLACID CANAL TO JOCKO RIVER, MIDDLE FORK WHICH IS USED AS A NATURAL CARRIER TO DIVERSIONS #21 (UPPER JOCKO RESERVOIR) AND #22 (LOWER JOCKO RESERVOIR). WATER PASSED-THROUGH OR IMPOUNDED AT DIVERSIONS #21 (UPPER JOCKO RESERVOIR) AND #22 (LOWER JOCKO RESERVOIR) USES JOCKO RIVER, MIDDLE FORK (JOCKO RIVER) AS A NATURAL CARRIER TO DIVERSIONS #23 (UPPER S), #5 (JOCKO K), #29 (LOWER S) AND #30 (LOWER J). WATER DIVERTED AT #23 (JOCKO R), #24 (COLD CR), #2 (GOLD CR), #6 (BIG KNIFE), AND #7 (BLODGETT CR) IS CONVEYED THROUGH UPPER JOCKO S CANAL TO THE PLACE OF USE; TO DIVERSION #16 (UPPER S AT STEVENS CR); TO STEVENS CREEK WHICH IS USED AS A NATURAL CARRIER TO DIVERSIONS #15 (UPPER C2) AND #8 (UPPER C3); AND THROUGH JOCKO D CANAL AND JOCKO R CANAL TO THE PLACE OF USE.

WATER DIVERTED AT #16 (STEVENS CR) IS CONVEYED THROUGH UPPER JOCKO S CANAL TO DIVERSION #14 (UPPER S AT AGENCY CR) AND AGENCY CREEK WHICH IS USED AS A NATURAL CARRIER TO DIVERSIONS #13 (UPPER J), #12 (UPPER C5), AND #9 (JOCKO E). WATER DIVERTED AT #14 (AGENCY CR) AND #17 (MCCLURE CR) IS CONVEYED THROUGH UPPER JOCKO S CANAL TO THE PLACE OF USE. WATER DIVERTED AT #13 (AGENCY CR) AND #11 (MCCLURE CR) IS CONVEYED THROUGH UPPER JOCKO J CANAL TO THE PLACE OF USE. WATER DIVERTED AT #5 (JOCKO R) IS CONVEYED THROUGH JOCKO K CANAL TO THE PLACE OF USE; TO DIVERSION #4 (JOCKO K AT AGATE STEVENS CR); AND THROUGH JOCKO R CANAL TO THE PLACE OF USE AND DIVERSION #9 (JOCKO E AT AGENCY CR). WATER DIVERTED AT #9 (AGENCY CR), #10 (MCCLURE CR), AND #18 (FINLEY CR) IS CONVEYED THROUGH JOCKO E CANAL TO THE PLACE OF USE. WATER DIVERTED AT #19 (E FORK FINLEY) IS CONVEYED THROUGH JOCKO N CANAL TO THE PLACE OF USE.

WATER DIVERTED AT #1 (SCHLEY CR) IS CONVEYED THROUGH DONEY DITCH TO THE PLACE OF USE. WATER DIVERTED AT #4 (AGATE STEVENS CR), #3 (MOIESE CR), #26 (PELLEW CR), AND #25 (BARNABY CR) IS CONVEYED TO THE PLACE OF USE; TO DIVERSION #28 (JOCKO K AT LAMOOSE CR); AND TO LAMOOSE CREEK WHICH IS USED AS A NATURAL CARRIER TO DIVERSION #27 (JOCKO K44). WATER DIVERTED AT #30 (JOCKO R) IS CONVEYED THROUGH LOWER JOCKO J CANAL AND REVAIS PUMP CANAL TO THE PLACE OF USE AND AN UNNAMED COULEE WHICH IS USED AS A NATURAL CARRIER TO PUMP-BACK DIVERSION #32. WATER DIVERTED AT #31 (REVAIS CR) IS CONVEYED THROUGH REVAIS R CANAL AND REVAIS PUMP CANAL TO THE PLACE OF USE AND AN UNNAMED COULEE WHICH IS USED AS A NATURAL CARRIER TO PUMP-BACK DIVERSION #32.

SECONDARY POINT OF DIVERSION WATER SOURCES ARE A MIX OF RELEASES FROM THE PRIMARY POINTS OF DIVERSION.

UPPER JOCKO RESERVOIR IS ALSO SUPPLIED BY DIVERSION #20 (N FK PLACID CR).

LOWER JOCKO RESERVOIR IS ALSO SUPPLIED BY DIVERSION #20 (N FK PLACID CR).

Reservoir: ON STREAM Reservoir Name UPPER JOCKO RESERVOIR

 $\begin{array}{c|cccc} \underline{Govt\ Lot} & \underline{Qtr\ Sec} & \underline{Sec} & \underline{Twp} & \underline{Rge} & \underline{County} \\ & SENW & 26 & 17N & 17W & MISSOULA \end{array}$

Diversion to Reservoir: DIVERSION # 21

Dam Height:75.00 FEETSurface Area:165.00 ACRESCurrent Capacity:5,200.00 ACRE-FEET

Reservoir: ON STREAM Reservoir Name LOWER JOCKO RESERVOIR

Govt Lot Sec Sec Twp Rge County
SENE 28 17N 17W MISSOULA

Diversion to Reservoir: DIVERSION # 22

Dam Height:20.00 FEETSurface Area:130.00 ACRESCurrent Capacity:6,497.00 ACRE-FEET

SEE THE RESERVOIR DIAGRAMS INCLUDED IN APPENDIX 5 TO THE COMPACT.

Period of Use: APRIL 15 to OCTOBER 15

Pl

Place of Use:							
<u>ID</u>	Acres	Govt Lot	Qtr Sec	<u>Sec</u>	Twp	Rge	County
1			<u> </u>	5	16N	19W	LAKE
2				6	16N	19W	LAKE
3				7	16N	19W	LAKE
4				8	16N	19W	LAKE
5				9	16N	19W	LAKE
6				15	16N	19W	LAKE
7				16	16N	19W	LAKE
8				17	16N	19W	LAKE
9				18	16N	19W	LAKE
10				19	16N	19W	MISSOULA
11				20	16N	19W	MISSOULA
12				21	16N	19W	MISSOULA
13				22	16N	19W	MISSOULA
14				28	16N	19W	MISSOULA
15				29	16N	19W	MISSOULA
16				30	16N	19W	MISSOULA
17				31	16N	19W	MISSOULA
18				32	16N	19W	MISSOULA
19				1	16N	20W	LAKE
20				2	16N	20W	LAKE
21				11	16N	20W	LAKE
22				12	16N	20W	LAKE
23				13	16N	20W	LAKE
24				14	16N	20W	LAKE
25				23	16N	20W	MISSOULA
26				24	16N	20W	MISSOULA
27				25	16N	20W	MISSOULA
28				30	17N	19W	LAKE
29				31	17N	19W	LAKE
30				32	17N	19W	LAKE
31				14	17N	20W	LAKE
32				15	17N	20W	LAKE
33				16	17N	20W	LAKE
34				21	17N	20W	LAKE
35 36				22 23	17N 17N	20W 20W	LAKE LAKE
37				23 24	17N 17N	20W	LAKE
38				2 4 25	17N	20W	LAKE
39				26	17N	20W	LAKE
40				27	17N	20W	LAKE
41				35	17N	20W	LAKE
42				36	17N	20W	LAKE
43				31	18N	20W	LAKE
44				17	18N	21W	SANDERS
45				18	18N	21W	SANDERS
46				19	18N	21W	SANDERS
47				20	18N	21W	SANDERS
48				21	18N	21W	SANDERS
49				26	18N	21W	SANDERS
50				27	18N	21W	SANDERS
51				28	18N	21W	SANDERS
52				35	18N	21W	SANDERS
53				36	18N	21W	SANDERS
54				13	18N	22W	SANDERS
55				14	18N	22W	SANDERS
56				22	18N	22W	SANDERS
57				23	18N	22W	SANDERS
58				24	18N	22W	SANDERS

Remarks:

THE WATER RIGHTS FOLLOWING THIS STATEMENT ARE ASSOCIATED WHICH MEANS THE RIGHTS SHARE THE SAME RESERVOIR.

30052931 30052932

V1.2022_0309 APPENDIX 5 Page 8 of 8

Remarks:

THE WATER RIGHTS FOLLOWING THIS STATEMENT ARE ASSOCIATED WHICH MEANS THE RIGHTS SHARE THE SAME POINT OF DIVERSION.

30052929 30052931 30052932

THE MAP DATA SOURCE FOR PLACE OF USE AND POINT OF DIVERSION FOR THIS WATER RIGHT ARE CONTAINED IN A GIS DATABASE FILE ENTITLED "CSKT-MT WATER RIGHTS COMPACT." THIS FILE MAY BE DOWNLOADED FROM THE MONTANA STATE LIBRARY (NRIS.MT.GOV) OR OBTAINED IN HARDCOPY FORM FROM THE OFFICE OF THE ENGINEER OF THE FLATHEAD RESERVATION WATER MANAGEMENT BOARD.

THE FOLLOWING ADMINISTRATIVE AREAS, AS DEFINED IN APPENDIX 3.2 TO THE COMPACT, ARE PERTINENT TO THIS WATER RIGHT: PLACID CANAL DIVERSION, UPPER JOCKO RIVER, AGENCY / FINLEY CREEK, LOWER JOCKO RIVER, REVAIS CREEK.

THE EXERCISE OF THIS WATER RIGHT IS SUBJECT TO THE TERMS AND CONDITIONS OF THE WATER RIGHTS COMPACT ENTERED INTO BY THE CONFEDERATED SALISH AND KOOTENAI TRIBES, THE STATE OF MONTANA, AND THE UNITED STATES OF AMERICA.

SEE 30052931 MAP EXHIBIT(S) 1 THROUGH 13.

NO MORE THAN 135,000 ACRES MAY BE IRRIGATED DURING ANY GIVEN IRRIGATION SEASON WITHIN THE PLACE OF USE DESCRIBED BY WATER RIGHTS 76L 30052930, 76L 30052931, AND 76L 30052932.

THIS WATER RIGHT IS LOCATED IN WHOLE OR IN PART WITHIN THE EXTERIOR BOUNDARY OF THE FLATHEAD INDIAN RESERVATION.

V1.2022_0309 APPENDIX 5

Page 1 of 29

STATE OF MONTANA DEPARTMENT OF NATURAL RESOURCES AND CONSERVATION

1424 9TH AVENUE P.O.BOX 201601 HELENA, MONTANA 59620-1601

GENERAL ABSTRACT

**** THIS IS AN INTERBASIN TRANSFER ****

THIS APPROPRIATION OF WATER TAKES WATER FROM THE FLATHEAD RIVER, BELOW AND INCLUDING FLATHEAD LAKE (BASINS 76L AND 76LJ) AND FROM TRIBUTARIES TO THE BLACKFOOT RIVER (BASIN 76F) AND USES THE WATER IN THE FLATHEAD RIVER, BELOW AND INCLUDING FLATHEAD LAKE (BASINS 76L AND 76LJ).

Water Right Number: 76L 30052932 COMPACT

Version: 1 -- ORIGINAL RIGHT

Version Status:

Owners: USA (DEPT OF INTERIOR BUREAU OF INDIAN AFF)

IN TRUST FOR CONFEDERATED SALISH & KOOTENAL

TRIBES

OF MONTANA

911 NE 11TH AVENUE PORTLAND, OR 97232-4169

ALL COMMUNICATION SHALL BE COPIED TO THE CSKT TRIBAL CHAIRMAN AS THE

BENEFICIAL OWNER AT PO BOX 278, PABLO, MT 59855-0278.

Priority Date: JULY 16, 1855 at 12:00 A.M.

Enforceable Priority Date: JULY 16, 1855 at 12:00 A.M.

Purpose (use): IRRIGATION

Irrigation Type: SPRINKLER/FLOOD

THIS WATER RIGHT IS INCIDENTALLY USED FOR STOCKWATER, WETLANDS,

AND LAWN AND GARDEN.

Maximum Flow Rate:

THE MAXIMUM FLOW RATE IS SUBJECT TO ARTICLE IV.C THROUGH F OF THE

COMPACT.

Maximum Volume:

THE MAXIMUM VOLUME (RIVER DIVERSION ALLOWANCE) IS SUBJECT TO

ARTICLE IV.C THROUGH F OF THE COMPACT AND APPENDIX 3.2.

Maximum Acres: 110,069.25

Source Name: COLD CREEK

Source Type: SURFACE WATER

Source Name: HELLROARING CREEK

Source Type: SURFACE WATER

Source Name: FLATHEAD RIVER

Source Type: SURFACE WATER

Source Name: ASHLEY CREEK

Source Type: SURFACE WATER

Source Name: SABINE CREEK

Source Type: SURFACE WATER
Source Name: SOUTH CROW CREEK
Source Type: SURFACE WATER

Source Name: ROCK CREEK

Source Type: SURFACE WATER
Source Name: POISON OAK CREEK
Source Type: SURFACE WATER

Source Name: MARSH CREEK

Source Type: SURFACE WATER

Source Name: SPRING CREEK

Source Type: SURFACE WATER
Source Name: NORTH CROW CREEK
Source Type: SURFACE WATER

Source Name: JOCKO RIVER, MIDDLE FORK

Source Type: SURFACE WATER

Source Name: CROW CREEK

Source Type: SURFACE WATER
Source Name: CENTIPEDE CREEK
Source Type: SURFACE WATER

Source Name: BISSON CREEK

Source Type: SURFACE WATER

Source Name: FALLS CREEK

Source Type: SURFACE WATER

Source Name: JOCKO RIVER, NORTH FORK

Source Type: SURFACE WATER

Source Name: MISSION CREEK

Source Type: SURFACE WATER

Source Name: THORNE CREEK

Source Type: SURFACE WATER

Source Name: LOST CREEK

Source Type: SURFACE WATER

Source Name: POIRIER CREEK

Source Type: SURFACE WATER **Source Name:** COURVILLE CREEK **Source Type:** SURFACE WATER **Source Name:** MCCOLLUM CREEK SURFACE WATER **Source Type:** VALENTINE CREEK **Source Name: Source Type:** SURFACE WATER **MOLLMAN CREEK Source Name:** SURFACE WATER **Source Type:**

Source Name: MIKES CREEK

Source Type: SURFACE WATER

Source Name: POST CREEK

Source Type: SURFACE WATER
Source Name: EAGLE PASS CREEK
Source Type: SURFACE WATER

Source Name: MUD CREEK

Source Type: SURFACE WATER

Source Name: FLATHEAD RIVER (IMPOUNDMENTS BEHIND KERR DAM)

Source Type: SURFACE WATER

Source Name: PLACID CREEK, NORTH FORK

Source Type: SURFACE WATER

Source Name: DRY CREEK

Source Type: SURFACE WATER

Source Name: S-14 CREEK

Source Type: SURFACE WATER

Source Name: GRIZZLY CREEK

Source Type: SURFACE WATER
Source Name: MIDDLE CROW CREEK
Source Type: SURFACE WATER

DRY CREEK IS A TRIBUTARY OF MISSION CREEK. COLD CREEK IS A TRIBUTARY OF DRY CREEK.

DRY CREEK, A TRIBUTARY OF ASHLEY CREEK, IS ALSO KNOWN AS NORTH

DRY CREEK.

ASHLEY CREEK IS A TRIBUTARY OF POST CREEK.

Page 3 of 29

SPRING CREEK, A TRIBUTARY OF CROW CREEK, IS ALSO KNOWN AS RONAN SPRING CREEK.

ASHLEY CREEK, A TRIBUTARY OF MUD CREEK, IS ALSO KNOWN AS NORTH ASHLEY CREEK.

WATER IMPOUNDED BY KERR DAM MAY BE DIVERTED PER ARTICLES #41 THROUGH #43 OF THE FERC LICENSE IN ORDER TO MEET THE IRRIGATION DEMANDS OF THIS WATER RIGHT, INCLUDING STORAGE IN PABLO AND HORTE RESERVOIRS.

Point of Diversion and Means of Diversion:

IDGovt LotQtr SecSecTwpRgeCounty1NWSE2917N16WMISSOULA

Period of Diversion: APRIL 15 TO SEPTEMBER 15 Flow Rate: 120.00 CFS

Source Name: PLACID CREEK, NORTH FORK

Diversion Means: DIVERSION DAM

Diversion Type: PRIMARY **Ditch Name:** PLACID CANAL

2 SWSW 20 17N 17W MISSOULA

Period of Diversion: MARCH 1 TO OCTOBER 15 Flow Rate: 150.00 CFS

Source Name: JOCKO RIVER, MIDDLE FORK

Diversion Means: DIVERSION DAM

Diversion Type: PRIMARY

Ditch Name: TABOR FEEDER CANAL

3 SENW 26 17N 17W MISSOULA

Period of Diversion: JANUARY 1 TO DECEMBER 31 **Source Name:** JOCKO RIVER, MIDDLE FORK

Diversion Means: DAM **Diversion Type:** PRIMARY

4 SENE 28 17N 17W MISSOULA

Period of Diversion: JANUARY 1 TO DECEMBER 31 **Source Name:** JOCKO RIVER, MIDDLE FORK

Diversion Means: DAM
Diversion Type: PRIMARY

5 2 6 17N 18W LAKE

Period of Diversion: JANUARY 1 TO DECEMBER 31

Source Name: DRY CREEK

Diversion Means: DAM **Diversion Type:** PRIMARY

Ditch Name: DRY CREEK LINING

6 SESE 15 17N 18W LAKE

Period of Diversion: MARCH 1 TO OCTOBER 15 Flow Rate: 450.00 CFS

Source Name: FALLS CREEK
Diversion Means: HEADGATE
Diversion Type: PRIMARY

Ditch Name: TABOR FEEDER CANAL

7 SWSW 15 17N 18W LAKE

Period of Diversion: MARCH 1 TO OCTOBER 15 Flow Rate: 450.00 CFS

Source Name: S-14 CREEK
Diversion Means: HEADGATE
Diversion Type: PRIMARY

Ditch Name: TABOR FEEDER CANAL

8 NWNW 16 17N 18W LAKE

Period of Diversion: MARCH 1 TO OCTOBER 15 Flow Rate: 450.00 CFS

Source Name: GRIZZLY CREEK

Diversion Means: DITCH **Diversion Type:** PRIMARY

Ditch Name: TABOR FEEDER CANAL

IDGovt LotQtr SecSecTwpRgeCounty9NWNE2417N18WLAKE

Period of Diversion: MARCH 1 TO OCTOBER 15 Flow Rate: 420.00 CFS

Source Name: JOCKO RIVER, NORTH FORK

Diversion Means: DIVERSION DAM

Diversion Type: PRIMARY

Ditch Name: TABOR FEEDER CANAL

10 2 4 18N 19W LAKE

Period of Diversion: JANUARY 1 TO DECEMBER 31 Flow Rate: 300.00 CFS

Source Name: ASHLEY CREEK
Diversion Means: HEADGATE
Diversion Type: PRIMARY

Ditch Name: PABLO FEEDER CANAL

11 SENW 5 18N 19W LAKE

Period of Diversion: APRIL 15 TO SEPTEMBER 15

Source Name: ASHLEY CREEK

Diversion Means: DITCH **Diversion Type:** PRIMARY

Ditch Name: MISSION B CANAL

12 NESW 5 18N 19W LAKE

Period of Diversion: APRIL 15 TO SEPTEMBER 15

Source Name: DRY CREEK
Diversion Means: DITCH
Diversion Type: PRIMARY

Ditch Name: MISSION B CANAL

13 7 18N 19W LAKE

Period of Diversion: APRIL 15 TO SEPTEMBER 15

Source Name:

Diversion Means: DITCH

Diversion Type: SECONDARY **Ditch Name:** MISSION 13B-1

14 NWNW 10 18N 19W LAKE

Period of Diversion: JANUARY 1 TO DECEMBER 31 Flow Rate: 300.00 CFS

Source Name: DRY CREEK
Diversion Means: DITCH
Diversion Type: PRIMARY

Ditch Name: PABLO FEEDER CANAL

15 4 16 18N 19W LAKE

Period of Diversion: JANUARY 1 TO DECEMBER 31

Source Name: MISSION CREEK

Diversion Means: DAM **Diversion Type:** PRIMARY

16 4 16 18N 19W LAKE

Period of Diversion: JANUARY 1 TO DECEMBER 31 Flow Rate: 300.00 CFS

Source Name: MISSION CREEK

Diversion Means: OTHER **Diversion Type:** PRIMARY

Ditch Name: PABLO FEEDER CANAL

17 SWNE 19 18N 19W LAKE

Period of Diversion: APRIL 15 TO SEPTEMBER 15 Flow Rate: 60.00 CFS

Source Name: MISSION CREEK **Diversion Means:** DIVERSION DAM

Diversion Type: PRIMARY

Ditch Name: MISSION B CANAL

V1.2022_0309 Category: FIIP WATER USE - MISSION **APPENDIX 5** Page 5 of 29

<u>ID</u> Govt Lot Qtr Sec <u>Sec</u> **Twp** Rge County 18 SWSE 21 18N 19W LAKE

Period of Diversion: JANUARY 1 TO DECEMBER 31 255.00 CFS Flow Rate:

Source Name: MIKES CREEK

Diversion Means: DITCH **Diversion Type: PRIMARY**

PABLO FEEDER CANAL **Ditch Name:**

19 SWSW 28 18N 19W LAKE

Period of Diversion: APRIL 15 TO SEPTEMBER 15 27.00 CFS Flow Rate:

Source Name: DRY CREEK Diversion Means: HEADGATE **Diversion Type: PRIMARY**

Ditch Name: MISSION F CANAL

20 28 18N 19W LAKE SWSW

Period of Diversion: JANUARY 1 TO DECEMBER 31 Flow Rate: 255.00 CFS

Source Name: DRY CREEK Diversion Means: OTHER Diversion Type: PRIMARY

Ditch Name: PABLO FEEDER CANAL

21 29 18N 19W LAKE SESE

Period of Diversion: APRIL 15 TO SEPTEMBER 15 Flow Rate: 27.00 CFS

Source Name: THORNE CREEK

Diversion Means: DITCH **Diversion Type: PRIMARY**

Ditch Name: MISSION F CANAL

22 SESE 18N 19W LAKE 31

Period of Diversion: APRIL 15 TO SEPTEMBER 15

Source Name: SABINE CREEK

Diversion Means: DITCH **Diversion Type: PRIMARY**

Ditch Name: MISSION F CANAL

23 **NESW** 34 18N 19W LAKE

Period of Diversion: APRIL 15 TO SEPTEMBER 15

Source Name: COLD CREEK **Diversion Means:** DIVERSION DAM

Diversion Type: PRIMARY

Ditch Name: COLD CREEK DITCH

24 SWSW 35 18N 19W LAKE

Period of Diversion: APRIL 15 TO SEPTEMBER 15

Source Name: DRY CREEK Diversion Means: HEADGATE **Diversion Type: PRIMARY Ditch Name:** DC-2

25 **SWNW** 1 18N 20W LAKE

Period of Diversion: APRIL 15 TO SEPTEMBER 15

Source Name:

Diversion Means: HEADGATE **Diversion Type: SECONDARY Ditch Name: MISSION 21C-3-3**

18N 20W LAKE 26 **SWSE** 1

Period of Diversion: APRIL 15 TO SEPTEMBER 15

Source Name:

Diversion Means: HEADGATE **Diversion Type: SECONDARY** MISSION 21C **Ditch Name:**

Category: FIIP WATER USE - MISSION

V1.2022_0309 APPENDIX 5 Page 6 of 29

IDGovt LotQtr SecSecTwpRgeCounty27NESW118N20WLAKE

Period of Diversion: APRIL 15 TO SEPTEMBER 15

Source Name:

Diversion Means: HEADGATE

Diversion Type: SECONDARY

Ditch Name: MISSION 21C-3-2

28 NESW 1 18N 20W LAKE

Period of Diversion: APRIL 15 TO SEPTEMBER 15

Source Name:

Diversion Means: HEADGATE

Diversion Type: SECONDARY

Ditch Name: MISSION 21C-3-1

29 SENE 2 18N 20W LAKE

Period of Diversion: APRIL 15 TO SEPTEMBER 15

Source Name:

Diversion Means: HEADGATE

Diversion Type: SECONDARY

Ditch Name: MISSION 21C-3-5

30 SESE 2 18N 20W LAKE

Period of Diversion: APRIL 15 TO SEPTEMBER 15

Source Name:

Diversion Means: HEADGATE

Diversion Type: SECONDARY

Ditch Name: MISSION 17C-1

31 SENE 3 18N 20W LAKE

Period of Diversion: APRIL 15 TO SEPTEMBER 15

Source Name:

Diversion Means: PUMP

Diversion Type: SECONDARY

32 SWNW 3 18N 20W LAKE

Period of Diversion: APRIL 15 TO SEPTEMBER 15

Source Name:

Diversion Means: HEADGATE

Diversion Type: SECONDARY

Ditch Name: MISSION 11C-2B

33 3 18N 20W LAKE

Period of Diversion: APRIL 15 TO SEPTEMBER 15

Source Name:

Diversion Means: PUMP

Diversion Type: SECONDARY

34 1 1 4 18N 20W LAKE

Period of Diversion: APRIL 15 TO SEPTEMBER 15

Source Name:

Diversion Means: PUMP

Diversion Type: SECONDARY

35 SENW 11 18N 20W LAKE

Period of Diversion: APRIL 15 TO SEPTEMBER 15

Source Name:

Diversion Means:HEADGATEDiversion Type:SECONDARYDitch Name:MISSION 11CX

V1.2022_0309 APPENDIX 5 Page 7 of 29

IDGovt LotQtr SecSecTwpRgeCounty36SWSW1118N20WLAKE

Period of Diversion: APRIL 15 TO SEPTEMBER 15

Source Name:

Diversion Means: PUMP

Diversion Type: SECONDARY

37 NWNW 12 18N 20W LAKE

Period of Diversion: APRIL 15 TO SEPTEMBER 15

Source Name:

Diversion Means: DITCH

Diversion Type: SECONDARY **Ditch Name:** MISSION 17C

38 SWNW 12 18N 20W LAKE

Period of Diversion: APRIL 15 TO SEPTEMBER 15

Source Name:

Diversion Means: HEADGATE
Diversion Type: SECONDARY
Ditch Name: MISSION 13C

39 SWNE 14 18N 20W LAKE

Period of Diversion: APRIL 15 TO SEPTEMBER 15 Flow Rate: 10.00 CFS

Source Name: MISSION CREEK
Diversion Means: DIVERSION DAM

Diversion Type: PRIMARY **Ditch Name:** MISSION 6C

40 NWNE 24 18N 20W LAKE

Period of Diversion: APRIL 15 TO SEPTEMBER 15 Flow Rate: 100.00 CFS

Source Name: MISSION CREEK
Diversion Means: DIVERSION DAM

Diversion Type: PRIMARY

Ditch Name: MISSION C CANAL

41 SENE 24 18N 20W LAKE

Period of Diversion: APRIL 15 TO SEPTEMBER 15

Source Name: MISSION CREEK
Diversion Means: HEADGATE
Diversion Type: PRIMARY
Ditch Name: TOWN DITCH

42 SWNE 36 18N 20W LAKE

Period of Diversion: APRIL 15 TO SEPTEMBER 15

Source Name: MCCOLLUM CREEK

Diversion Means: DITCH **Diversion Type:** PRIMARY

Ditch Name: MISSION F CANAL

43 SENE 4 19N 19W LAKE

Period of Diversion: JANUARY 1 TO DECEMBER 31 Flow Rate: 220.00 CFS

Source Name: POST CREEK
Diversion Means: DIVERSION DAM

Diversion Type: PRIMARY

Ditch Name: PABLO FEEDER CANAL

44 SWNE 5 19N 19W LAKE

Period of Diversion: JANUARY 1 TO DECEMBER 31 Flow Rate: 250.00 CFS

Source Name: POST CREEK
Diversion Means: DIVERSION DAM

Diversion Type: PRIMARY

Ditch Name: KICKING HORSE FEEDER CANAL

Category: FIIP WATER USE - MISSION

V1.2022_0309 APPENDIX 5 Page 8 of 29

IDGovt LotQtr SecSecTwpRgeCounty454619N19WLAKE

Period of Diversion: APRIL 15 TO SEPTEMBER 15

Source Name:

Diversion Means: HEADGATE
Diversion Type: SECONDARY
Ditch Name: MISSION 29C

46 SWSW 7 19N 19W LAKE

Period of Diversion: APRIL 15 TO SEPTEMBER 15 Flow Rate: 70.00 CFS

Source Name: POST CREEK **Diversion Means:** DIVERSION DAM

Diversion Type: PRIMARY **Ditch Name:** POST F CANAL

47 1 10 19N 19W LAKE

Period of Diversion: JANUARY 1 TO DECEMBER 31

Source Name: POST CREEK

Diversion Means: DAM **Diversion Type:** PRIMARY

48 NWSE 16 19N 19W LAKE

Period of Diversion: JANUARY 1 TO DECEMBER 31 Flow Rate: 300.00 CFS

Source Name: VALENTINE CREEK

Diversion Means: DITCH **Diversion Type:** PRIMARY

Ditch Name: PABLO FEEDER CANAL

49 SESE 17 19N 19W LAKE

Period of Diversion: APRIL 15 TO SEPTEMBER 15

Source Name: VALENTINE CREEK

Diversion Means: DITCH **Diversion Type:** PRIMARY

Ditch Name: MISSION B CANAL

50 NENE 20 19N 19W LAKE

 $\textbf{Period of Diversion:} \, \mathsf{APRIL} \,\, \mathsf{15} \,\, \mathsf{TO} \,\, \mathsf{SEPTEMBER} \,\, \mathsf{15}$

Source Name: POISON OAK CREEK

Diversion Means: DITCH
Diversion Type: PRIMARY

Ditch Name: MISSION B CANAL

51 NENW 20 19N 19W LAKE

Period of Diversion: APRIL 15 TO SEPTEMBER 15

Source Name: POISON OAK CREEK

Diversion Means: DITCH **Diversion Type:** PRIMARY

Ditch Name: MISSION C CANAL

52 SWNE 21 19N 19W LAKE

Period of Diversion: JANUARY 1 TO DECEMBER 31 Flow Rate: 300.00 CFS

Source Name: POISON OAK CREEK

Diversion Means: DITCH **Diversion Type:** PRIMARY

Ditch Name: PABLO FEEDER CANAL

53 NWNW 30 19N 19W LAKE

Period of Diversion: APRIL 15 TO SEPTEMBER 15

Source Name:

Diversion Means: DITCH

Diversion Type: SECONDARY **Ditch Name:** MISSION 44C-3

V1.2022_0309 APPENDIX 5 Page 9 of 29

IDGovt LotQtr SecSecTwpRgeCounty54NESW3019N19WLAKE

Period of Diversion: APRIL 15 TO SEPTEMBER 15

Source Name:

Diversion Means: HEADGATE

Diversion Type: SECONDARY

Ditch Name: MISSION 44C-2

55 NESW 30 19N 19W LAKE

Period of Diversion: APRIL 15 TO SEPTEMBER 15

Source Name:

Diversion Means: HEADGATE

Diversion Type: SECONDARY

Ditch Name: MISSION 44C-26

56 SWSE 31 19N 19W LAKE

Period of Diversion: APRIL 15 TO SEPTEMBER 15

Source Name: ASHLEY CREEK

Diversion Means: DITCH **Diversion Type:** PRIMARY

Ditch Name: MISSION C CANAL

57 NWNW 8 19N 20W LAKE

Period of Diversion: APRIL 15 TO SEPTEMBER 15

Source Name:

Diversion Means: PUMP

Diversion Type: SECONDARY

58 NENW 13 19N 20W LAKE

Period of Diversion: APRIL 15 TO SEPTEMBER 15

Source Name:

Diversion Means: PUMP

Diversion Type: SECONDARY

59 1 18 19N 20W LAKE

Period of Diversion: APRIL 15 TO SEPTEMBER 15

Source Name:

Diversion Means: PUMP

Diversion Type: SECONDARY

60 1 19 19N 20W LAKE

Period of Diversion: APRIL 15 TO SEPTEMBER 15

Source Name:

Diversion Means: PUMP

Diversion Type: SECONDARY

61 NWNW 20 19N 20W LAKE

Period of Diversion: APRIL 15 TO SEPTEMBER 15 Flow Rate: 22.00 CFS

Source Name:

Diversion Means:DIVERSION DAMDiversion Type:SECONDARYDitch Name:DUBLIN DITCH

62 NESE 21 19N 20W LAKE

Period of Diversion: APRIL 15 TO SEPTEMBER 15

Source Name:

Diversion Means: HEADGATE
Diversion Type: SECONDARY
Ditch Name: POST 22F

V1.2022_0309 Category: FIIP WATER USE - MISSION **APPENDIX 5** Page 10 of 29

<u>ID</u> Govt Lot Qtr Sec <u>Sec</u> **Twp** Rge County 63 20W LAKE SWSE 21 19N

Period of Diversion: APRIL 15 TO SEPTEMBER 15

Source Name:

Diversion Means: DITCH

Diversion Type: SECONDARY POST 24F **Ditch Name:**

64 SESE 22 19N 20W LAKE

Period of Diversion: APRIL 15 TO SEPTEMBER 15

Source Name:

Diversion Means: PUMP

Diversion Type: SECONDARY

SWSE 19N 20W LAKE 22

Period of Diversion: APRIL 15 TO SEPTEMBER 15

Source Name:

Diversion Means: PUMP

Diversion Type: SECONDARY

66 **NESW** 19N 20W LAKE 22

Period of Diversion: APRIL 15 TO SEPTEMBER 15

Source Name:

Diversion Means: HEADGATE **Diversion Type: SECONDARY Ditch Name:** POST 21F

67 19N 20W LAKE **NWSW** 24

Period of Diversion: APRIL 15 TO SEPTEMBER 15

Source Name:

Diversion Means: PUMP

Diversion Type: SECONDARY

68 **SESW** 24 19N 20W LAKE

Period of Diversion: APRIL 15 TO SEPTEMBER 15

Source Name:

Diversion Means: PUMP

Diversion Type: SECONDARY

69 **SENW** 19N 20W LAKE 29

Period of Diversion: APRIL 15 TO SEPTEMBER 15

Source Name:

Diversion Means: HEADGATE **Diversion Type: SECONDARY** POST 33F **Ditch Name:**

70 19N 20W LAKE **NENW** 30

Period of Diversion: APRIL 15 TO SEPTEMBER 15

Source Name:

Diversion Means: HEADGATE **Diversion Type: SECONDARY Ditch Name:** POST 40F

71 33 19N 20W LAKE NESE

Period of Diversion: APRIL 15 TO SEPTEMBER 15

Source Name:

Diversion Means: PUMP

Diversion Type: SECONDARY

19N 20W LAKE SWSE 34

Period of Diversion: APRIL 15 TO SEPTEMBER 15

Source Name:

Diversion Means: PUMP

Category: FIIP WATER USE - MISSION

V1.2022_0309 APPENDIX 5 Page 11 of 29

IDGovt LotQtr SecSecTwpRgeCounty73NESW3419N20WLAKE

Period of Diversion: APRIL 15 TO SEPTEMBER 15

Source Name:

Diversion Means: PUMP

Diversion Type: SECONDARY

74 SESW 34 19N 20W LAKE

Period of Diversion: APRIL 15 TO SEPTEMBER 15

Source Name:

Diversion Means: PUMP

Diversion Type: SECONDARY

75 SESE 35 19N 20W LAKE

Period of Diversion: APRIL 15 TO SEPTEMBER 15

Source Name:

Diversion Means: HEADGATE
Diversion Type: SECONDARY
Ditch Name: MISSION 21C-3-11

76 1 2 19N 21W LAKE

Period of Diversion: APRIL 15 TO SEPTEMBER 15

Source Name:

Diversion Means: PUMP

Diversion Type: SECONDARY

77 NESE 12 19N 21W LAKE

Period of Diversion: APRIL 15 TO SEPTEMBER 15

Source Name:

Diversion Means: PUMP

Diversion Type: SECONDARY

78 SESE 12 19N 21W LAKE

Period of Diversion: APRIL 15 TO SEPTEMBER 15

Source Name:

Diversion Means: PUMP

Diversion Type: SECONDARY

79 NWSE 15 19N 21W LAKE

Period of Diversion: JANUARY 1 TO DECEMBER 31 Flow Rate: 52.00 CFS

Source Name:

Diversion Means: DAM

Diversion Type: SECONDARY
Ditch Name: HILLSIDE DITCH

80 NWNE 25 19N 21W LAKE

Period of Diversion: APRIL 15 TO SEPTEMBER 15

Source Name:

Diversion Means: HEADGATE

Diversion Type: SECONDARY

Ditch Name: POST 45F-1-B

81 SENW 25 19N 21W LAKE

Period of Diversion: APRIL 15 TO SEPTEMBER 15

Source Name:

Diversion Means: HEADGATE
Diversion Type: SECONDARY
Ditch Name: POST 45F

82 NWNW 26 19N 21W LAKE

Period of Diversion: APRIL 15 TO SEPTEMBER 15

Source Name:

Diversion Means: PUMP

IDGovt LotQtr SecSecTwpRgeCounty83SENW3619N21WLAKE

Period of Diversion: APRIL 15 TO SEPTEMBER 15 Flow Rate: 15.00 CFS

Source Name: MISSION CREEK
Diversion Means: HEADGATE
Diversion Type: PRIMARY

Ditch Name: MISSION H CANAL

84 NWSW 4 20N 19W LAKE

Period of Diversion: JANUARY 1 TO DECEMBER 31 Flow Rate: 270.00 CFS

Source Name: LOST CREEK

Diversion Means: DITCH **Diversion Type:** PRIMARY

Ditch Name: PABLO FEEDER CANAL

85 NWSW 16 20N 19W LAKE

Period of Diversion: JANUARY 1 TO DECEMBER 31 Flow Rate: 270.00 CFS

Source Name: SOUTH CROW CREEK

Diversion Means: OTHER **Diversion Type:** PRIMARY

Ditch Name: PABLO FEEDER CANAL

86 NENE 19 20N 19W LAKE

Period of Diversion: JANUARY 1 TO DECEMBER 31 Flow Rate: 275.00 CFS

Source Name: SOUTH CROW CREEK Diversion Means: DIVERSION DAM

Diversion Type: PRIMARY

Ditch Name: SOUTH CROW FEEDER CANAL

87 NWNE 28 20N 19W LAKE

Period of Diversion: JANUARY 1 TO DECEMBER 31 Flow Rate: 220.00 CFS

Source Name: MOLLMAN CREEK

Diversion Means: DITCH **Diversion Type:** PRIMARY

Ditch Name: PABLO FEEDER CANAL

88 SWSE 28 20N 19W LAKE

Period of Diversion: JANUARY 1 TO DECEMBER 31 Flow Rate: 220.00 CFS

Source Name: MARSH CREEK
Diversion Means: HEADGATE
Diversion Type: PRIMARY

Ditch Name: PABLO FEEDER CANAL

89 NENE 31 20N 19W LAKE

Period of Diversion: APRIL 15 TO SEPTEMBER 15

Source Name:MARSH CREEKDiversion Means:HEADGATEDiversion Type:PRIMARY

Ditch Name: MARSH CREEK CANAL

90 NWSE 31 20N 19W LAKE

Period of Diversion: JANUARY 1 TO DECEMBER 31 Flow Rate: 250.00 CFS

Source Name: MARSH CREEK

Diversion Means: DITCH **Diversion Type:** PRIMARY

Ditch Name: KICKING HORSE FEEDER CANAL

91 SESE 33 20N 19W LAKE

Period of Diversion: JANUARY 1 TO DECEMBER 31 Flow Rate: 220.00 CFS

Source Name: EAGLE PASS CREEK

Diversion Means: DITCH **Diversion Type:** PRIMARY

Ditch Name: PABLO FEEDER CANAL

IDGovt LotQtr SecSecTwpRgeCounty92NWSE220N20WLAKE

Period of Diversion: APRIL 15 TO SEPTEMBER 15

Source Name: SPRING CREEK

Diversion Means: PUMP **Diversion Type:** PRIMARY

93 SENW 5 20N 20W LAKE

Period of Diversion: APRIL 15 TO SEPTEMBER 15

Source Name:

Diversion Means: PUMP

Diversion Type: SECONDARY

94 1 5 20N 20W LAKE

Period of Diversion: APRIL 15 TO SEPTEMBER 15

Source Name:

Diversion Means: PUMP

Diversion Type: SECONDARY

95 NESE 6 20N 20W LAKE

Period of Diversion: APRIL 15 TO SEPTEMBER 15

Source Name:

Diversion Means: PUMP

Diversion Type: SECONDARY

96 SENW 10 20N 20W LAKE

Period of Diversion: APRIL 15 TO SEPTEMBER 15

Source Name:

Diversion Means: PUMP

Diversion Type: SECONDARY

97 SWSW 10 20N 20W LAKE

Period of Diversion: APRIL 15 TO SEPTEMBER 15

Source Name:

Diversion Means: PUMP

Diversion Type: SECONDARY

98 NWNE 11 20N 20W LAKE

Period of Diversion: APRIL 15 TO SEPTEMBER 15

Source Name: SPRING CREEK

Diversion Means: PUMP **Diversion Type:** PRIMARY

99 SWSW 13 20N 20W LAKE

Period of Diversion: APRIL 15 TO SEPTEMBER 15

Source Name: CROW CREEK

Diversion Means: PUMP **Diversion Type:** PRIMARY

100 SWNE 14 20N 20W LAKE

Period of Diversion: APRIL 15 TO SEPTEMBER 15

Source Name:

Diversion Means: PUMP

Diversion Type: SECONDARY

101 SESW 14 20N 20W LAKE

Period of Diversion: APRIL 15 TO SEPTEMBER 15

Source Name: CROW CREEK

Diversion Means: PUMP **Diversion Type:** PRIMARY

Category: FIIP WATER USE - MISSION

V1.2022_0309 APPENDIX 5 Page 14 of 29

IDGovt LotQtr SecSecTwpRgeCounty102NESE1620N20WLAKE

Period of Diversion: JANUARY 1 TO DECEMBER 31 Flow Rate: 22.00 CFS

Source Name: CROW CREEK

Diversion Means: OTHER **Diversion Type:** PRIMARY

Ditch Name: CROW PUMP CANAL

103 NESW 31 20N 20W LAKE

Period of Diversion: APRIL 15 TO SEPTEMBER 15

Source Name:

Diversion Means: PUMP

Diversion Type: SECONDARY

104 NWNW 34 20N 20W LAKE

Period of Diversion: APRIL 15 TO SEPTEMBER 15

Source Name:

Diversion Means: DAM

Diversion Type: SECONDARY **Ditch Name:** POST C CANAL

105 36 20N 20W LAKE

Period of Diversion: JANUARY 1 TO DECEMBER 31

Source Name:

Diversion Means: DAM

Diversion Type: SECONDARY

Ditch Name: NINEPIPE FEEDER CANAL

106 NWNE 9 20N 21W LAKE

Period of Diversion: APRIL 15 TO SEPTEMBER 15

Source Name:

Diversion Means: PUMP

Diversion Type: SECONDARY

107 11 20N 21W LAKE

Period of Diversion: JANUARY 1 TO DECEMBER 31

Source Name: CROW CREEK

Diversion Means: DAM **Diversion Type:** PRIMARY

108 NENW 14 20N 21W LAKE

Period of Diversion: APRIL 15 TO OCTOBER 15 Flow Rate: 150.00 CFS

Source Name: CROW CREEK
Diversion Means: DIVERSION DAM

Diversion Type: PRIMARY

Ditch Name: MOIESE A CANAL

109 NWNW 16 20N 21W LAKE

Period of Diversion: APRIL 15 TO SEPTEMBER 15

Source Name:

Diversion Means: PUMP

Diversion Type: SECONDARY

110 SWNW 36 20N 21W LAKE

Period of Diversion: APRIL 15 TO SEPTEMBER 15

Source Name:

Diversion Means: PUMP

Category: FIIP WATER USE - MISSION

V1.2022_0309 APPENDIX 5 Page 15 of 29

IDGovt LotQtr SecSecTwpRgeCounty111SENW521N19WLAKE

Period of Diversion: APRIL 15 TO SEPTEMBER 15 Flow Rate: 24.00 CFS

Source Name: MUD CREEK
Diversion Means: OTHER
Diversion Type: PRIMARY

Ditch Name: RONAN B CANAL

112 NESE 20 21N 19W LAKE

Period of Diversion: JANUARY 1 TO DECEMBER 31 Flow Rate: 470.00 CFS

Source Name: ROCK CREEK

Diversion Means: DITCH **Diversion Type:** PRIMARY

Ditch Name: PABLO FEEDER CANAL

113 NWNW 28 21N 19W LAKE

Period of Diversion: JANUARY 1 TO DECEMBER 31 Flow Rate: 470.00 CFS

Source Name: NORTH CROW CREEK
Diversion Means: DIVERSION DAM

Diversion Type: PRIMARY

Ditch Name: PABLO FEEDER CANAL

114 1 31 21N 19W LAKE

Period of Diversion: APRIL 15 TO SEPTEMBER 15

Source Name: SPRING CREEK

Diversion Means: PUMP **Diversion Type:** PRIMARY

115 6 31 21N 19W LAKE

Period of Diversion: APRIL 15 TO SEPTEMBER 15

Source Name: SPRING CREEK

Diversion Means: PUMP **Diversion Type:** PRIMARY

116 NENW 33 21N 19W LAKE

Period of Diversion: JANUARY 1 TO DECEMBER 31 Flow Rate: 270.00 CFS

Source Name: MIDDLE CROW CREEK

Diversion Means: HEADGATE **Diversion Type:** PRIMARY

Ditch Name: PABLO FEEDER CANAL

117 SESE 17 21N 20W LAKE

Period of Diversion: APRIL 15 TO SEPTEMBER 15

Source Name:

Diversion Means: PUMP

Diversion Type: SECONDARY

118 SWSE 20 21N 20W LAKE

Period of Diversion: APRIL 15 TO SEPTEMBER 15

Source Name:

Diversion Means: PUMP

Diversion Type: SECONDARY

119 NENE 28 21N 20W LAKE

Period of Diversion: APRIL 15 TO SEPTEMBER 15

Source Name:

Diversion Means: PUMP

Diversion Type: SECONDARY

120 NENW 29 21N 20W LAKE

Period of Diversion: APRIL 15 TO SEPTEMBER 15

Source Name:

Diversion Means: PUMP

IDGovt LotQtr SecSecTwpRgeCounty121SESE3121N20WLAKE

Period of Diversion: APRIL 15 TO SEPTEMBER 15

Source Name:

Diversion Means: PUMP

Diversion Type: SECONDARY

122 NENE 34 21N 20W LAKE

Period of Diversion: APRIL 15 TO SEPTEMBER 15

Source Name: MUD CREEK
Diversion Means: PUMP
Diversion Type: PRIMARY

123 SWSE 34 21N 20W LAKE

Period of Diversion: APRIL 15 TO SEPTEMBER 15

Source Name: MUD CREEK
Diversion Means: PUMP
Diversion Type: PRIMARY

124 SWSE 34 21N 20W LAKE

Period of Diversion: APRIL 15 TO SEPTEMBER 15

Source Name: MUD CREEK
Diversion Means: PUMP
Diversion Type: PRIMARY

125 NWSW 35 21N 20W LAKE

Period of Diversion: APRIL 15 TO SEPTEMBER 15

Source Name:

Diversion Means: OTHER **Diversion Type:** SECONDARY

126 SENW 25 21N 21W LAKE

Period of Diversion: APRIL 15 TO SEPTEMBER 15

Source Name:

Diversion Means: PUMP

Diversion Type: SECONDARY

127 NWSE 25 21N 21W LAKE

Period of Diversion: APRIL 15 TO SEPTEMBER 15

Source Name:

Diversion Means: PUMP

Diversion Type: SECONDARY

128 NESE 26 21N 21W LAKE

Period of Diversion: APRIL 15 TO SEPTEMBER 15

Source Name:

Diversion Means: PUMP

Diversion Type: SECONDARY

129 SWNE 34 21N 21W LAKE

Period of Diversion: JANUARY 1 TO DECEMBER 31

Source Name:

Diversion Means: DAM

Diversion Type: SECONDARY **Ditch Name:** PABLO 71A

130 NWNE 36 21N 21W LAKE

Period of Diversion: APRIL 15 TO SEPTEMBER 15

Source Name:

Diversion Means: PUMP

V1.2022_0309 APPENDIX 5 Page 17 of 29

IDGovt LotQtr SecSecTwpRgeCounty131SESE3621N21WLAKE

Period of Diversion: APRIL 15 TO SEPTEMBER 15

Source Name:

Diversion Means: PUMP

Diversion Type: SECONDARY

132 4 4 22N 19W LAKE

Period of Diversion: APRIL 15 TO SEPTEMBER 15 Flow Rate: 15.00 CFS

Source Name: HELLROARING CREEK

Diversion Means: HEADGATE **Diversion Type:** PRIMARY

Ditch Name: TWIN FEEDER CANAL

133 NWNW 9 22N 19W LAKE

Period of Diversion: APRIL 15 TO SEPTEMBER 15 Flow Rate: 15.00 CFS

Source Name: CENTIPEDE CREEK

Diversion Means: DITCH **Diversion Type:** PRIMARY

Ditch Name: TWIN FEEDER CANAL

134 NENW 16 22N 19W LAKE

Period of Diversion: APRIL 15 TO SEPTEMBER 15 Flow Rate: 8.00 CFS

Source Name: BISSON CREEK **Diversion Means:** DIVERSION DAM

Diversion Type: PRIMARY

Ditch Name: LOWER TWIN FEEDER CANAL

135 18 22N 19W LAKE

Period of Diversion: JANUARY 1 TO DECEMBER 31 Flow Rate: 15.00 CFS

Source Name:

Diversion Means: DAM

Diversion Type: SECONDARY
Ditch Name: POLSON D CANAL

136 SENW 28 22N 19W LAKE

Period of Diversion: JANUARY 1 TO DECEMBER 31 Flow Rate: 400.00 CFS

Source Name: POIRIER CREEK

Diversion Means: DITCH **Diversion Type:** PRIMARY

Ditch Name: PABLO FEEDER CANAL

137 NWSW 28 22N 19W LAKE

Period of Diversion: JANUARY 1 TO DECEMBER 31 Flow Rate: 400.00 CFS

Source Name: ASHLEY CREEK

Diversion Means: DITCH **Diversion Type:** PRIMARY

Ditch Name: PABLO FEEDER CANAL

138 SENE 32 22N 19W LAKE

Period of Diversion: APRIL 15 TO SEPTEMBER 15

Source Name: MUD CREEK
Diversion Means: HEADGATE
Diversion Type: PRIMARY
Ditch Name: RONAN B1

139 SESE 32 22N 19W LAKE

Period of Diversion: JANUARY 1 TO DECEMBER 31 Flow Rate: 470.00 CFS

Source Name: COURVILLE CREEK

Diversion Means: DITCH **Diversion Type:** PRIMARY

Ditch Name: PABLO FEEDER CANAL

Category: FIIP WATER USE - MISSION

V1.2022_0309 APPENDIX 5 Page 18 of 29

<u>ID</u> <u>Govt Lot</u> <u>Qtr Sec</u> <u>Sec</u> <u>Twp</u> <u>Rge</u> <u>County</u> 140 NWNW 33 22N 19W LAKE

Period of Diversion: JANUARY 1 TO DECEMBER 31 Flow Rate: 400.00 CFS

Source Name: MUD CREEK
Diversion Means: OTHER
Diversion Type: PRIMARY

Ditch Name: PABLO FEEDER CANAL

141 3 17 22N 20W LAKE

Period of Diversion: JANUARY 1 TO DECEMBER 31 Flow Rate: 210.00 CFS

Source Name: FLATHEAD RIVER

Diversion Means: OTHER **Diversion Type:** PRIMARY

Ditch Name: FLATHEAD PUMP CANAL

142 SWNE 27 22N 20W LAKE

Period of Diversion: JANUARY 1 TO DECEMBER 31 Flow Rate: 340.00 CFS

Source Name:

Diversion Means: DAM

Diversion Type: SECONDARY **Ditch Name:** PABLO A CANAL

143 12 22N 21W LAKE

Period of Diversion: JANUARY 1 TO DECEMBER 31

Source Name: FLATHEAD RIVER (IMPOUNDMENTS BEHIND KERR DAM)

Diversion Means: DAM **Diversion Type:** PRIMARY

144 NWNE 34 22N 21W LAKE

Period of Diversion: APRIL 15 TO SEPTEMBER 15

Source Name:

Diversion Means: PUMP

Diversion Type: SECONDARY

145 NESE 34 22N 21W LAKE

Period of Diversion: APRIL 15 TO SEPTEMBER 15

Source Name:

Diversion Means: PUMP

Diversion Type: SECONDARY

146 NWNE 35 22N 21W LAKE

Period of Diversion: APRIL 15 TO SEPTEMBER 15

Source Name:

Diversion Means: PUMP

Diversion Type: SECONDARY

WATER DIVERTED AT #1 (N FORK PLACID) IS CONVEYED THROUGH PLACID CANAL TO JOCKO RIVER, MIDDLE FORK WHICH IS USED AS A NATURAL CARRIER TO DIVERSIONS #3 (UPPER JOCKO RESERVOIR) AND #4 (LOWER JOCKO RESERVOIR). WATER PASSED-THROUGH OR IMPOUNDED AT DIVERSIONS #3 (UPPER JOCKO RESERVOIR) AND #4 (LOWER JOCKO

RESERVOIR) USES JOCKO RIVER, MIDDLE FORK AS A NATURAL CARRIER TO DIVERSION #2 (TABOR FEEDER). WATER DIVERTED AT #2 (MIDDLE FORK JOCKO), #9 (N FORK JOCKO), #6 (FALLS CR), #7 (S-14 CR) AND #8 (GRIZZLY CR) IS CONVEYED THROUGH TABOR FEEDER CANAL TO DIVERSION #5 (TABOR RESERVOIR). WATER PASSED-THROUGH OR IMPOUNDED AT DIVERSION #5 (TABOR RESERVOIR) USES DRY CREEK (LINING) AS A NATURAL CARRIER TO DIVERSIONS #24 (DC-2), 19 (MISSION F), AND #20 (PABLO FEEDER). WATER DIVERTED AT #23 (COLD CR) IS CONVEYED THROUGH COLD CREEK DITCH TO THE PLACE OF USE. WATER DIVERTED AT #24 (DRY CR) IS CONVEYED

THROUGH DC-2 TO THE PLACE OF USE.

<u>ID</u> <u>Govt Lot</u> <u>Qtr Sec</u> <u>Sec</u> <u>Twp</u> <u>Rge</u> <u>County</u>

WATER DIVERTED AT #19 (DRY CR), #21 (THORNE CR), #22 (SABINE CR) AND #42 (MCCOLLUM CR) IS CONVEYED THROUGH MISSION F CANAL TO THE PLACE OF USE. WATER DIVERTED AT #20 (DRY CR) AND #18 (MIKES CR) IS CONVEYED THROUGH PABLO FEEDER CANAL TO THE PLACE OF USE; TO DIVERSION #16 (PABLO FEEDER AT MISSION CR); AND TO MISSION CREEK WHICH IS USED AS A NATURAL CARRIER TO DIVERSIONS #17 (MISSION B), #41 (TOWN), #40 (MISSION C), #39 (MISSION 6C) AND #83 (MISSION H). WATER PASSED-THROUGH OR IMPOUNDED AT DIVERSION #15 (MISSION RESERVOIR) USES MISSION CREEK AS A NATURAL CARRIER TO DIVERSIONS #17 (MISSION B), #41 (TOWN), #40 (MISSION C), #39 (MISSION 6C), #16 (PABLO FEEDER) AND #83 (MISSION H). WATER DIVERTED AT #17 (MISSION B) IS CONVEYED THROUGH MISSION B CANAL TO THE PLACE OF USE; TO DIVERSION #12 (MISSION B AT N DRY CR); AND TO AN UNNAMED COULEE WHICH IS USED AS A NATURAL CARRIER TO DIVERSION #13 (MISSION 13B-1).

WATER DIVERTED AT #12 (N DRY CR), #11 (ASHLEY CR), #50 (POISON OAK CR) AND #49 (VALENTINE CR) IS CONVEYED THROUGH MISSION B CANAL TO THE PLACE OF USE. WATER DIVERTED AT #40 (MISSION CR) IS CONVEYED THROUGH MISSION C CANAL TO THE PLACE OF USE; TO DIVERSION #56 (MISSION C AT ASHLEY CR); TO MATT CREEK WHICH IS USED AS A NATURAL CARRIER TO DIVERSION #32 (MISSION 11C-2B) AND PUMP-BACK DIVERSIONS #36 AND #34; TO ASHLEY CREEK WHICH IS USED AS A NATURAL CARRIER TO PUMP-BACK DIVERSIONS #68 AND #67; AND TO MULTIPLE UNNAMED COULEES WHICH ARE USED AS NATURAL CARRIERS TO DIVERSIONS #35 (MISSION 11CX), #38 (MISSION 13C), #37 (MISSION 17C), #30 (MISSION 17C-1), #26 (MISSION 21C), #28 (MISSION 21C-3-1), #27 (MISSION 21C-3-2), #25 (MISSION 29C) AND PUMP-BACK DIVERSIONS #31, #74, #33, #71, #72 AND 7#3.

WATER DIVERTED AT #56 (ASHLEY CR) IS CONVEYED THROUGH MISSION C CANAL TO THE PLACE OF USE; TO DIVERSION #51 (MISSION C AT POISON OAK CR); AND TO MULTIPLE UNNAMED COULEES WHICH ARE USED AS NATURAL CARRIER TO DIVERSIONS #54 (MISSION 44C-2), #55 (MISSION 44C-26) AND #53 (MISSION 44C-3). WATER DIVERTED AT #51 (POISON OAK CR) IS CONVEYED THROUGH MISSION C CANAL TO THE PLACE OF USE AND DIVERSION #46 (POST F). WATER DIVERTED AT #16 (MISSION CR), #14 (N DRY CR), #10 (ASHLEY CR), #52 (POISON OAK CR) AND #48 (VALENTINE CR) IS CONVEYED THROUGH PABLO FEEDER CANAL TO THE PLACE OF USE; TO DIVERSION #43 (PABLO FEEDER AT POST CR); AND TO POST CREEK WHICH IS USED AS A NATURAL CARRIER TO DIVERSIONS #44 (KICKING HORSE FEEDER), #46 (POST F) AND #83 (MISSION H). WATER PASSED-THROUGH OR IMPOUNDED AT DIVERSION #47 (MCDONALD RESERVOIR) USES POST CREEK AS A NATURAL CARRIER TO DIVERSIONS #44 (KICKING HORSE FEEDER), #46 (POST F), 83 (MISSION H) AND #43 (PABLO FEEDER).

WATER DIVERTED AT #44 (POST CR) IS CONVEYED THROUGH KICKING HORSE FEEDER CANAL TO THE PLACE OF USE AND DIVERSION #90 (KICKING HORSE FEEDER AT MARSH CR). WATER DIVERTED AT #46 (POST CR) IS CONVEYED THROUGH POST F CANAL TO THE PLACE OF USE; TO DIVERSION #79 (HILLSIDE RESERVOIR); AND TO MULTIPLE UNNAMED COULEES WHICH ARE USED AS NATURAL CARRIER TO DIVERSIONS #66 (POST 21F), #62 (POST 22F), #63 (POST 24F), #69 (POST 33F), #70 (POST 40F), 80 (POST 45F-1-B) AND #81 (POST 45F) AND PUMP-BACK DIVERSIONS #65, #64 AND #82. WATER DIVERTED AT #43 (POST CR) AND #91 (EAGLE PASS CR) IS CONVEYED THROUGH PABLO FEEDER CANAL TO DIVERSION #88 (PABLO FEEDER AT MARSH CR) AND MARSH CREEK WHICH IS USED AS A NATURAL CARRIER TO DIVERSIONS #90 (KICKING HORSE FEEDER) AND #89 (MARSH CR CANAL). WATER DIVERTED AT #90 (MARSH CR) IS CONVEYED THROUGH KICKING HORSE FEEDER CANAL TO DIVERSION #105 (KICKING HORSE RESERVOIR).

WATER PASSED-THROUGH OR IMPOUNDED AT DIVERSION #105 (KICKING HORSE RESERVOIR) IS CONVEYED THROUGH NINEPIPE FEEDER CANAL TO DIVERSION #104 (NINEPIPE RESERVOIR) AND THROUGH POST A CANAL AND POST G CANAL TO THE PLACE OF USE AND AN UNNAMED COULEE WHICH IS USED AS A NATURAL CARRIER TO PUMP-BACK DIVERSION #58. WATER PASSED-THROUGH OR IMPOUNDED AT DIVERSION #104 (NINEPIPE RESERVOIR) IS CONVEYED THROUGH POST C CANAL AND POST D CANAL TO THE PLACE OF USE; TO DUBLIN GULCH WHICH IS USED AS A NATURAL CARRIER TO DIVERSION #61 (DUBLIN DITCH); TO COLEMAN COULEE WHICH IS USED AS A NATURAL CARRIER TO DIVERSION #79 (HILLSIDE RESERVOIR) AND PUMP-BACK DIVERSIONS #110 AND #76; AND TO MULTIPLE UNNAMED COULEES WHICH ARE USED AS NATURAL CARRIER TO PUMP-BACK DIVERSIONS #57, #103, #77, #78, #59, #60.

ID Govt Lot Qtr Sec Sec Twp Rge County

WATER DIVERTED AT #61 (DUBLIN GULCH) IS CONVEYED THROUGH DUBLIN DITCH AND POST F CANAL TO THE PLACE OF USE; TO DIVERSION #79 (HILLSIDE RESERVOIR); AND TO MULTIPLE UNNAMED COULEES WHICH ARE USED AS NATURAL CARRIERS TO DIVERSIONS #70 (POST 40F), #80 (POST 45F-1-B) AND #81 (POST 45F) AND PUMP-BACK DIVERSION #82. WATER PASSED-THROUGH OR IMPOUNDED AT DIVERSION #79 (HILLSIDE RESERVOIR) IS CONVEYED THROUGH HILLSIDE DITCH AND MOIESE A CANAL TO THE PLACE OF USE. WATER DIVERTED AT #89 (MARSH CR) IS CONVEYED THROUGH MARSH CREEK CANAL TO THE PLACE OF USE. WATER DIVERTED AT #88 (MARSH CR) AND #87 (MOLLMAN CR) IS CONVEYED THROUGH PABLO FEEDER CANAL TO THE PLACE OF USE; TO DIVERSION #85 (PABLO FEEDER AT S CROW CR) AND SOUTH CROW CREEK (CROW CREEK) WHICH IS USED AS A NATURAL CARRIER TO DIVERSIONS #86 (S CROW FEEDER), #102 (CROW PUMP) AND #107 (LOWER CROW RESERVOIR) AND PUMP-BACK DIVERSIONS #99 AND #101.

WATER DIVERTED AT #86 (S CROW CR) IS CONVEYED THROUGH SOUTH CROW FEEDER CANAL TO DIVERSION #105 (KICKING HORSE RESERVOIR). WATER DIVERTED AT #102 (CROW CR) IS CONVEYED THROUGH CROW PUMP CANAL AND POST A CANAL TO THE PLACE OF USE AND DIVERSION #104 (NINEPIPE RESERVOIR). WATER PASSED-THROUGH OR IMPOUNDED AT DIVERSION #107 (LOWER CROW RESERVOIR) USES CROW CREEK AS A NATURAL CARRIER TO DIVERSION #108 (MOIESE A). WATER DIVERTED AT #108 IS CONVEYED THROUGH MOIESE A CANAL TO THE PLACE OF USE. WATER DIVERTED AT #85 (S CROW CR), #84 (LOST CR), #116 (MIDDLE CROW), #113 (N CROW CR), AND #112 (ROCK CR) IS CONVEYED THROUGH PABLO FEEDER CANAL TO THE PLACE OF USE; TO DIVERSION #139 (PABLO FEEDER AT COURVILLE CR); AND THROUGH RONAN A CANAL TO THE PLACE OF USE, TO RONAN SPRING CREEK WHICH IS USED AS A NATURAL CARRIER TO PUMP-BACK DIVERSIONS #114, #115, #92 AND #98 AND TO AN UNNAMED COULEE WHICH IS USED AS A NATURAL CARRIER TO PUMP-BACK DIVERSION #100.

WATER DIVERTED AT #139 (COURVILLE CR) IS CONVEYED THROUGH PABLO FEEDER CANAL TO DIVERSION #140 (PABLO FEEDER AT MUD CR) AND MUD CREEK WHICH IS USED AS A NATURAL CARRIER TO DIVERSIONS #138 (RONAN B1) AND #111 (RONAN B) AND PUMP-BACK DIVERSIONS #122, #123 AND #124. WATER DIVERTED AT #138 (MUD CR) IS CONVEYED THROUGH RONAN B1 TO THE PLACE OF USE. WATER DIVERTED AT #111 (MUD CR) IS CONVEYED THROUGH RONAN B CANAL TO THE PLACE OF USE AND MULTIPLE UNNAMED COULEES WHICH ARE USED AS NATURAL CARRIERS TO PUMP-BACK DIVERSIONS #125, #96 AND #97. WATER DIVERTED AT #140 (MUD CR), #137 (N ASHLEY CR), AND #136 (POIRIER CR) IS CONVEYED THROUGH PABLO FEEDER CANAL TO THE PLACE OF USE; THROUGH FLATHEAD PUMP CANAL TO DIVERSION #142 (PABLO RESERVOIR); AND THROUGH POLSON Z CANAL AND POLSON C CANAL TO THE PLACE OF USE.

WATER IN FLATHEAD RIVER OR IMPOUNDED AT DIVERSION #143 (KERR DAM) IS DIVERTED AT #141 (FLATHEAD PUMP) AND CONVEYED THROUGH FLATHEAD PUMP CANAL AND POLSON C CANAL TO THE PLACE OF USE; THROUGH PABLO FEEDER CANAL TO THE PLACE OF USE AND DIVERSION #142 (PABLO RESERVOIR). WATER PASSED-THROUGH OR IMPOUNDED AT DIVERSION #142 (PABLO RESERVOIR) IS CONVEYED THROUGH PABLO A CANAL TO THE PLACE OF USE; TO HOPKINS DRAW WHICH IS USED AS A NATURAL CARRIER TO DIVERSION #129 (HORTE RESERVOIR); TO WEST MILLER COULEE WHICH IS USED AS A NATURAL CARRIER TO PUMP-BACK DIVERSIONS #117, #119, #94, #93 AND #95; TO WALCHUCK COULEE WHICH IS USED AS A NATURAL CARRIER TO PUMP-BACK DIVERSIONS #127, #130 AND #131; AND TO MULTIPLE UNNAMED COULEES WHICH ARE USED AS NATURAL CARRIERS TO PUMP-BACK DIVERSIONS #118, #120, #121, #128, #126, #146, #145 AND #144.

WATER PASSED-THROUGH OR IMPOUNDED AT DIVERSION #129 (HORTE RESERVOIR) USES HOPKINS DRAW AS A NATURAL CARRIER TO PUMP-BACK DIVERSION #106 AND IS CONVEYED THROUGH PABLO 71A TO THE PLACE OF USE AND AN UNNAMED COULEE WHICH IS USED AS A NATURAL CARRIER TO PUMP-BACK DIVERSION #109. WATER DIVERTED AT #134 (BISSON CR) IS CONVEYED THROUGH LOWER TWIN FEEDER CANAL TO DIVERSION #135 (TURTLE RESERVOIR). WATER DIVERTED AT #132 (HELLROARING CR) AND #133 (CENTIPEDE CR) IS CONVEYED TO THE PLACE OF USE AND DIVERSION #135 (TURTLE RESERVOIR). WATER PASSED-THROUGH OR IMPOUNDED AT DIVERSION #135 (TURTLE RESERVOIR) IS CONVEYED THROUGH POLSON D CANAL AND POLSON B CANAL TO THE PLACE OF USE.

THE MEANS OF DIVERSION FOR #20, #16, #85, #140, AND #111 IS HEADWORKS.

THE MEANS OF DIVERSION FOR #102 IS DIVERSION DAM WITH PUMPING PLANT.

THE MEANS OF DIVERSION FOR #125 IS PUMP AND PIT.

ID Govt Lot Qtr Sec Sec Twp Rge County

THE MEANS OF DIVERSION FOR #141 IS PUMPING PLANT AND PENSTOCK.

SECONDARY POINT OF DIVERSION WATER SOURCES ARE A MIX OF RELEASES FROM THE PRIMARY POINTS OF DIVERSION.

UPPER JOCKO RESERVOIR IS ALSO SUPPLIED BY DIVERSION #1 (N FK PLACID CR).

LOWER JOCKO RESERVOIR IS ALSO SUPPLIED BY DIVERSION #1 (N FK PLACID CR).

TABOR RESERVOIR IS ALSO SUPPLIED BY DIVERSION #1 (N FK PLACID CR), #2 (TABOR FEEDER AT MDL FK JOCKO R), #9 (TABOR FEEDER AT N FK JOCKO R), #6 (TABOR FEEDER AT FALLS CR), #7 (TABOR FEEDER AT S-14 CR), AND #8 (TABOR FEEDER AT GRIZZLY CR).

HILLSIDE RESERVOIR IS ALSO SUPPLIED BY DIVERSION #1 (N FK PLACID CR), #2 (TABOR FEEDER AT MDL FK JOCKO R), #9 (TABOR FEEDER AT N FK JOCKO R), #6 (TABOR FEEDER AT FALLS CR), #7 (TABOR FEEDER AT S-14 CR), #8 (TABOR FEEDER AT GRIZZLY CR), #20 (PABLO FEEDER AT DRY CR), #18 (PABLO FEEDER AT MIKES CR), #16 (PABLO FEEDER AT MISSION CR), #14 (PABLO FEEDER AT N DRY CR), #10 (PABLO FEEDER AT ASHLEY CR), #52 (PABLO FEEDER AT POISON OAK CR), AND #48 (PABLO FEEDER AT VALENTINE CR).

WATER IN HILLSIDE RESERVOIR IS IMPOUNDED AT DIVERSION #79.

KICKING HORSE RESERVOIR IS ALSO SUPPLIED BY DIVERSION #1 (N FK PLACID CR), 2 (TABOR FEEDER AT MDL FK JOCKO R), 9 (TABOR FEEDER AT N FK JOCKO R), 6 (TABOR FEEDER AT FALLS CR), 7 (TABOR FEEDER AT S-14 CR), 8 (TABOR FEEDER AT GRIZZLY CR), 20 (PABLO FEEDER AT DRY CR), 18 (PABLO FEEDER AT MIKES CR), 16 (PABLO FEEDER AT MISSION CR), 14 (PABLO FEEDER AT N DRY CR), 10 (PABLO FEEDER AT ASHLEY CR), 52 (PABLO FEEDER AT POISON OAK CR), 48 (PABLO FEEDER AT VALENTINE CR), 44 (KICKING HORSE FEEDER AT POST CR), 91 (PABLO FEEDER AT EAGLE PASS CR), AND 90 (KICKING HORSE FEEDER AT MARSH CR).

WATER IN KICKING HORSE RESERVOIR IS IMPOUNDED AT DIVERSION #105.

NINEPIPE RESERVOIR IS ALSO SUPPLIED BY DIVERSION #1 (N FK PLACID CR), #2 (TABOR FEEDER AT MDL FK JOCKO R), #9 (TABOR FEEDER AT N FK JOCKO R), #6 (TABOR FEEDER AT FALLS CR), #7 (TABOR FEEDER AT S-14 CR), #8 (TABOR FEEDER AT GRIZZLY CR), #20 (PABLO FEEDER AT DRY CR), #18 (PABLO FEEDER AT MIKES CR), #16 (PABLO FEEDER AT MISSION CR), #14 (PABLO FEEDER AT N DRY CR), #10 (PABLO FEEDER AT ASHLEY CR), #52 (PABLO FEEDER AT POISON OAK CR), #48 (PABLO FEEDER AT VALENTINE CR), #44 (KICKING HORSE FEEDER AT POST CR), #91 (PABLO FEEDER AT EAGLE PASS CR), #90 (KICKING HORSE FEEDER AT MARSH CR), AND #86 (S CROW FEEDER CANAL AT S CROW CR).

WATER IN NINEPIPE RESERVOIR IS IMPOUNDED AT DIVERSION #104.

LOWER CROW RESERVOIR IS ALSO SUPPLIED BY DIVERSION #1 (N FK PLACID CR), #2 (TABOR FEEDER AT MDL FK JOCKO R), #9 (TABOR FEEDER AT N FK JOCKO R), #6 (TABOR FEEDER AT FALLS CR), #7 (TABOR FEEDER AT S-14 CR), #8 (TABOR FEEDER AT GRIZZLY CR), #20 (PABLO FEEDER AT DRY CR), #18 (PABLO FEEDER AT MIKES CR), #16 (PABLO FEEDER AT MISSION CR), #14 (PABLO FEEDER AT N DRY CR), #10 (PABLO FEEDER AT ASHLEY CR), #52 (PABLO FEEDER AT POISON OAK CR), #48 (PABLO FEEDER AT VALENTINE CR), #43 (PABLO FEEDER AT POST CR), #91 (PABLO FEEDER AT EAGLE PASS CR), #88 (PABLO FEEDER AT MARSH CR), AND #87 (PABLO FEEDER AT MOLLMAN CR).

PABLO RESERVOIR IS ALSO SUPPLIED BY DIVERSION #1 (N FK PLACID CR), #2 (TABOR FEEDER AT MDL FK JOCKO R), #9 (TABOR FEEDER AT N FK JOCKO R), #6 (TABOR FEEDER AT FALLS CR), #7 (TABOR FEEDER AT S-14 CR), #8 (TABOR FEEDER AT GRIZZLY CR), #20 (PABLO FEEDER AT DRY CR), #18 (PABLO FEEDER AT MIKES CR), #16 (PABLO FEEDER AT MISSION CR), #14 (PABLO FEEDER AT N DRY CR), #10 (PABLO FEEDER AT ASHLEY CR), #52 (PABLO FEEDER AT POISON OAK CR), #48 (PABLO FEEDER AT VALENTINE CR), #43 (PABLO FEEDER AT POST CR), #91 (PABLO FEEDER AT EAGLE PASS CR), #88 (PABLO FEEDER AT MARSH CR), #87 (PABLO FEEDER AT MOLLMAN CR), #85 (PABLO FEEDER AT S CROW CR), #84 (PABLO FEEDER AT LOST CR), #116 (PABLO FEEDER AT MDL CROW CR), #113 (PABLO FEEDER AT N CROW CR), #112 (PABLO FEEDER AT MOCK CR), #139 (PABLO FEEDER AT COURVILLE CR), #140 (PABLO FEEDER AT MUD CR), #137 (PABLO FEEDER AT N ASHLEY CR), #136 (PABLO FEEDER AT POIRIER CR) AND #143 (KERR DAM).

WATER IN PABLO RESERVOIR IS IMPOUNDED AT DIVERSION #142.

V1.2022_0309 APPENDIX 5 Page 22 of 29

<u>ID</u> <u>Govt Lot</u> <u>Qtr Sec</u> <u>Sec</u> <u>Twp</u> <u>Rge</u> <u>County</u>

HORTE RESERVOIR IS ALSO SUPPLIED BY DIVERSION #1 (N FK PLACID CR), #2 (TABOR FEEDER AT MDL FK JOCKO R), #9 (TABOR FEEDER AT N FK JOCKO R), #6 (TABOR FEEDER AT FALLS CR), #7 (TABOR FEEDER AT S-14 CR), #8 (TABOR FEEDER AT GRIZZLY CR), #20 (PABLO FEEDER AT DRY CR), #18 (PABLO FEEDER AT MIKES CR), #16 (PABLO FEEDER AT MISSION CR), #14 (PABLO FEEDER AT N DRY CR), #10 (PABLO FEEDER AT ASHLEY CR), #52 (PABLO FEEDER AT POISON OAK CR), #48 (PABLO FEEDER AT VALENTINE CR), #43 (PABLO FEEDER AT POST CR), #91 (PABLO FEEDER AT EAGLE PASS CR), #88 (PABLO FEEDER AT MARSH CR), #87 (PABLO FEEDER AT MOLLMAN CR), #85 (PABLO FEEDER AT S CROW CR), #84 (PABLO FEEDER AT LOST CR), #116 (PABLO FEEDER AT MDL CROW CR), #13 (PABLO FEEDER AT N CROW CR), #112 (PABLO FEEDER AT MOL CR), #139 (PABLO FEEDER AT N ASHLEY CR), #140 (PABLO FEEDER AT MUD CR), #137 (PABLO FEEDER AT N ASHLEY CR), #141 (FLATHEAD PMP AT FLATHEAD R), AND #143 (KERR DAM).

WATER IN HORTE RESERVOIR IS IMPOUNDED AT DIVERSION #129.

TURTLE RESERVOIR IS ALSO SUPPLIED BY DIVERSION #132 (TWIN FDR AT

HELLROARING CR) AND #134 (LWR TWIN FDR AT BISSON CR).

WATER IN TURTLE RESERVOIR IS IMPOUNDED AT DIVERSION #135.

Reservoir: ON STREAM Reservoir Name UPPER JOCKO RESERVOIR

Govt Lot SENW SENW Rge County MISSOULA

Diversion to Reservoir: DIVERSION #3

Dam Height: 75.00 FEET
Surface Area: 165.00 ACRES
Current Capacity: 5,200.00 ACRE-FEET

Reservoir: ON STREAM Reservoir Name LOWER JOCKO RESERVOIR

Govt Lot Qtr Sec Sec Twp Rge County

SENE 28 17N 17W MISSOULA

Diversion to Reservoir: DIVERSION # 4

Dam Height:20.00 FEETSurface Area:130.00 ACRESCurrent Capacity:6,497.00 ACRE-FEET

Reservoir: ON STREAM Reservoir Name TABOR (ST. MARY'S) RESERVOIR

Diversion to Reservoir: DIVERSION #5

Dam Height: 53.00 FEET Surface Area: 285.00 ACRES

Current Capacity: 23,200.00 ACRE-FEET

Reservoir: ON STREAM Reservoir Name MISSION RESERVOIR

 Govt Lot
 Qtr Sec
 Sec
 Twp
 Rge
 County

 4
 16
 18N
 19W
 LAKE

Diversion to Reservoir: DIVERSION # 15

Dam Height:83.00 FEETSurface Area:290.00 ACRESCurrent Capacity:7,250.00 ACRE-FEET

Reservoir: OFF STREAM Reservoir Name HILLSIDE RESERVOIR

Govt Lot Qtr Sec Sec Twp Rge County
SWSW 7 19N 19W LAKE

Diversion to Reservoir: DIVERSION # 46

Dam Height:30.00 FEETSurface Area:11.00 ACRESCurrent Capacity:95.00 ACRE-FEET

Reservoir: ON STREAM Reservoir Name MCDONALD RESERVOIR

Govt LotQtr SecSecTwpRgeCounty11019N19WLAKE

Diversion to Reservoir: DIVERSION # 47

Dam Height:48.00 FEETSurface Area:200.00 ACRESCurrent Capacity:8,200.00 ACRE-FEET

Reservoir: OFF STREAM Reservoir Name KICKING HORSE RESERVOIR

Govt Lot Qtr Sec Sec Twp Rge County
NENE 19 20N 19W LAKE

Diversion to Reservoir: DIVERSION #86

Dam Height:29.00 FEETSurface Area:800.00 ACRESCurrent Capacity:8,400.00 ACRE-FEET

Reservoir: OFF STREAM Reservoir Name NINEPIPE RESERVOIR

Diversion to Reservoir: DIVERSION # 102

Dam Height:38.00 FEETSurface Area:1,550.00 ACRESCurrent Capacity:15,000.00 ACRE-FEET

Reservoir: ON STREAM Reservoir Name LOWER CROW RESERVOIR

 $\begin{array}{c|cccc} \underline{Govt\ Lot} & \underline{Qtr\ Sec} & \underline{Sec} & \underline{Twp} & \underline{Rge} & \underline{County} \\ & 11 & 20N & 21W & LAKE \end{array}$

Diversion to Reservoir: DIVERSION # 107

Dam Height: 99.00 FEET Surface Area: 345.00 ACRES

Current Capacity: 10,350.00 ACRE-FEET

Reservoir: OFF STREAM Reservoir Name TURTLE (TWIN) RESERVOIR

 $\begin{array}{c|cccc} \underline{\textbf{Govt Lot}} & \underline{\textbf{Qtr Sec}} & \underline{\textbf{Sec}} & \underline{\textbf{Twp}} & \underline{\textbf{Rge}} & \underline{\textbf{County}} \\ \hline \textbf{NWNW} & 9 & 22N & 19W & LAKE \end{array}$

Diversion to Reservoir: DIVERSION # 133

Dam Height: 20.00 FEET **Surface Area:** 65.00 ACRES

Current Capacity: 1,900.00 ACRE-FEET

Reservoir: OFF STREAM Reservoir Name HORTE RESERVOIR

Govt Lot Qtr Sec Sec Twp Rge County SENW 28 22N 19W LAKE

Diversion to Reservoir: DIVERSION # 136

Dam Height:16.00 FEETSurface Area:173.00 ACRESCurrent Capacity:260.00 ACRE-FEET

Reservoir: OFF STREAM Reservoir Name PABLO RESERVOIR

Govt Lot Sec Sec Twp Rge County 17 22N 20W LAKE

Diversion to Reservoir: DIVERSION # 141

Dam Height: 43.00 FEET Surface Area: 205.00 ACRES

Current Capacity: 27,100.00 ACRE-FEET

SEE THE ATTACHED RESERVOIR DIAGRAMS.

Period of Use: APRIL 15 to OCTOBER 15

<u>ID</u>	Acres Govt Lot	<u>Qtr Sec</u>	<u>Sec</u>	<u>Twp</u>	<u>Rge</u>	County
1			3	18N	19W	LAKE
2			4	18N	19W	LAKE
3			5	18N	19W	LAKE
4			6	18N	19W	LAKE
5			7	18N	19W	LAKE
6			8	18N	19W	LAKE
7			9	18N	19W	LAKE
8			10	18N	19W	LAKE
9			16	18N	19W	LAKE
10			17	18N	19W	LAKE
11			18	18N	19W	LAKE
12			19	18N	19W	LAKE
13			20	18N	19W	LAKE
14			21	18N	19W	LAKE
15			28	18N	19W	LAKE
16			29	18N	19W	LAKE

Place of Use:							
<u>ID</u>	Acres	Govt Lot	Qtr Sec	<u>Sec</u>	<u>Twp</u>	Rge	County
17				30	18N	19W	LAKE
18				31	18N	19W	LAKE
19				32	18N	19W	LAKE
20				33	18N	19W	LAKE
21				34	18N	19W	LAKE
22				1	18N	20W	LAKE
23				2	18N	20W	LAKE
24				3	18N	20W	LAKE
25				4	18N	20W	LAKE
26				10	18N	20W	LAKE
27				11	18N	20W	LAKE
28				12	18N	20W	LAKE
29				13	18N	20W	LAKE
30				14	18N	20W	LAKE
31				15	18N	20W	LAKE
32				22	18N	20W	LAKE
33				23	18N	20W	LAKE
34				24	18N	20W	LAKE
35				25	18N	20W	LAKE
36				26	18N	20W	LAKE
37				36	18N	20W	LAKE
38				4	18N	21W	SANDERS
39				5	18N	21W	SANDERS
40				8	18N	21W	SANDERS
41				9	18N	21W	SANDERS
42				17	18N	21W	SANDERS
43				4	19N	19W	LAKE
44				5	19N	19W	LAKE
45				6	19N	19W	LAKE
46				7	19N	19W	LAKE
47				8	19N	19W	LAKE
48				9	19N	19W	LAKE
49				16	19N	19W	LAKE
50				17	19N	19W	LAKE
51				18	19N	19W	LAKE
52				19	19N	19W	LAKE
53				20	19N	19W	LAKE
54				21	19N	19W	LAKE
55				28	19N	19W	LAKE
56				29	19N	19W	LAKE
57				30	19N	19W	LAKE
58				31	19N	19W	LAKE
59				32	19N	19W	LAKE
60				33	19N	19W	LAKE
					19N	20W	LAKE
61				1			
62				2	19N	20W	LAKE
63				3	19N	20W	LAKE
64				4	19N	20W	LAKE
65				5	19N	20W	LAKE
66				6	19N	20W	LAKE
67				7	19N	20W	LAKE
68				8	19N	20W	LAKE
69				9	19N	20W	LAKE
70				10	19N	20W	LAKE
71				11	19N	20W	LAKE
72				12	19N	20W	LAKE
73				13	19N	20W	LAKE
73 74				14	19N	20W	LAKE
75 76				15 16	19N	20W	LAKE
76				16	19N	20W	LAKE
77 				17	19N	20W	LAKE
78				18	19N	20W	LAKE
79				19	19N	20W	LAKE
80				20	19N	20W	LAKE
81				21	19N	20W	LAKE
82				22	19N	20W	LAKE
83				23	19N	20W	LAKE
84				24	19N	20W	LAKE
85				25	19N	20W	LAKE
					. 5. 1	,	

Place of Use:							
<u>ID</u>	<u>Acres</u>	Govt Lot	Qtr Sec	<u>Sec</u>	Twp	Rge	County
86				26	19N	20W	LAKE
87				27	19N	20W	LAKE
88 89				28 29	19N 19N	20W 20W	LAKE LAKE
90				30	19N	20W	LAKE
91				32	19N	20W	LAKE
92				33	19N	20W	LAKE
93				34	19N	20W	LAKE
94				35	19N	20W	LAKE
95				36	19N	20W	LAKE
96				1	19N	21W	LAKE
97 98				2 3	19N 19N	21W 21W	LAKE LAKE
99				4	19N	21W	LAKE
100				5	19N	21W	LAKE
101				6	19N	21W	LAKE
102				7	19N	21W	LAKE
103				8	19N	21W	LAKE
104				9	19N	21W	LAKE
105 106				10 11	19N 19N	21W 21W	LAKE LAKE
107				12	19N	21W	LAKE
108				13	19N	21W	LAKE
109				14	19N	21W	LAKE
110				15	19N	21W	LAKE
111				16	19N	21W	LAKE
112				17	19N	21W	LAKE
113 114				18 19	19N 19N	21W 21W	LAKE LAKE
115				20	19N	21W	LAKE
116				21	19N	21W	LAKE
117				22	19N	21W	LAKE
118				23	19N	21W	LAKE
119				24	19N	21W	LAKE
120				25	19N	21W	LAKE
121 122				26 27	19N 19N	21W 21W	LAKE LAKE
123				28	19N	21W	LAKE
124				29	19N	21W	LAKE
125				30	19N	21W	LAKE
126				32	19N	21W	LAKE
127				33	19N	21W	LAKE
128 129				34 35	19N 19N	21W 21W	LAKE LAKE
130				1	19N	22W	LAKE
131				12	19N	22W	LAKE
132				13	19N	22W	LAKE
133				23	19N	22W	LAKE
134				24	19N	22W	LAKE
135 136				25 4	19N 20N	22W 19W	LAKE LAKE
137				5	20N	19W	LAKE
138				6	20N	19W	LAKE
139				7	20N	19W	LAKE
140				8	20N	19W	LAKE
141				9	20N	19W	LAKE
142				16	20N	19W	LAKE
143 144				17 18	20N 20N	19W 19W	LAKE LAKE
144				19	20N	19W	LAKE
146				20	20N	19W	LAKE
147				21	20N	19W	LAKE
148				28	20N	19W	LAKE
149				29	20N	19W	LAKE
150				30	20N	19W	LAKE
151 152				31 32	20N 20N	19W 19W	LAKE LAKE
152				32 33	20N	19W	LAKE
154				1	20N	20W	LAKE
				-	2 - •	•	- -

Place of Use:							
<u>ID</u>	<u>Acres</u>	Govt Lot	Qtr Sec	<u>Sec</u>	<u>Twp</u>	Rge	County
155				2	20N	20W	LAKE
156				3	20N	20W	LAKE
157 158				4 5	20N 20N	20W 20W	LAKE LAKE
159				6	20N	20W	LAKE
160				7	20N	20W	LAKE
161				8	20N	20W	LAKE
162				9	20N	20W	LAKE
163				10	20N	20W	LAKE
164				11	20N	20W	LAKE
165				12	20N	20W	LAKE
166				13	20N	20W	LAKE
167 168				14 15	20N 20N	20W 20W	LAKE LAKE
169				16	20N	20W	LAKE
170				17	20N	20W	LAKE
171				18	20N	20W	LAKE
172				19	20N	20W	LAKE
173				20	20N	20W	LAKE
174				21	20N	20W	LAKE
175				22	20N	20W	LAKE
176				23	20N	20W	LAKE
177 178				24 25	20N 20N	20W 20W	LAKE LAKE
179				26	20N	20W	LAKE
180				27	20N	20W	LAKE
181				28	20N	20W	LAKE
182				29	20N	20W	LAKE
183				30	20N	20W	LAKE
184				31	20N	20W	LAKE
185 186				32 33	20N 20N	20W 20W	LAKE LAKE
187				34	20N	20W	LAKE
188				35	20N	20W	LAKE
189				36	20N	20W	LAKE
190				1	20N	21W	LAKE
191				2	20N	21W	LAKE
192				3	20N	21W	LAKE
193				4	20N	21W	LAKE
194 195				5 6	20N 20N	21W 21W	LAKE LAKE
196				7	20N	21W	LAKE
197				8	20N	21W	LAKE
198				9	20N	21W	LAKE
199				10	20N	21W	LAKE
200				11	20N	21W	LAKE
201				12	20N	21W	LAKE
202				13 14	20N	21W 21W	LAKE
203 204				15	20N 20N	21W	LAKE LAKE
205				16	20N	21W	LAKE
206				17	20N	21W	LAKE
207				18	20N	21W	LAKE
208				20	20N	21W	LAKE
209				21	20N	21W	LAKE
210				22	20N	21W	LAKE
211				23	20N	21W	LAKE
212 213				24 25	20N 20N	21W 21W	LAKE LAKE
214				26	20N	21W	LAKE
215				27	20N	21W	LAKE
216				28	20N	21W	LAKE
217				29	20N	21W	LAKE
218				31	20N	21W	LAKE
219				32	20N	21W	LAKE
220 221				33 34	20N 20N	21W 21W	LAKE LAKE
222				35	20N	21W	LAKE
223				36	20N	21W	LAKE
-					.	- •	-

Place of Use:							
<u>ID</u>	<u>Acres</u>	Govt Lot	Qtr Sec	<u>Sec</u>	<u>Twp</u>	Rge	County
224				1	20N	22W	LAKE
225				2	20N	22W	LAKE
226				11	20N	22W	LAKE
227				12	20N	22W	LAKE
228				13	20N	22W	LAKE
229				14	20N	22W	LAKE
230				5	21N	19W	LAKE
231 232				6 7	21N 21N	19W 19W	LAKE LAKE
233				8	21N	19W	LAKE
234				16	21N	19W	LAKE
235				17	21N	19W	LAKE
236				18	21N	19W	LAKE
237				19	21N	19W	LAKE
238				20	21N	19W	LAKE
239				28	21N	19W	LAKE
240				29	21N	19W	LAKE
241				30	21N	19W	LAKE
242 243				31 32	21N 21N	19W 19W	LAKE LAKE
243 244				33	21N 21N	19W	LAKE
245				1	21N	20W	LAKE
246				2	21N	20W	LAKE
247				3	21N	20W	LAKE
248				4	21N	20W	LAKE
249				5	21N	20W	LAKE
250				6	21N	20W	LAKE
251				7	21N	20W	LAKE
252				8	21N	20W	LAKE
253				9	21N	20W	LAKE
254 255				10 11	21N 21N	20W 20W	LAKE LAKE
256 256				12	21N 21N	20W	LAKE
257				13	21N	20W	LAKE
258				14	21N	20W	LAKE
259				15	21N	20W	LAKE
260				16	21N	20W	LAKE
261				17	21N	20W	LAKE
262				18	21N	20W	LAKE
263				19	21N	20W	LAKE
264 265				20 21	21N 21N	20W 20W	LAKE LAKE
266				22	21N 21N	20W	LAKE
267				23	21N	20W	LAKE
268				24	21N	20W	LAKE
269				25	21N	20W	LAKE
270				26	21N	20W	LAKE
271				27	21N	20W	LAKE
272				28	21N	20W	LAKE
273				29	21N	20W	LAKE
274				30	21N	20W	LAKE
275 276				31 32	21N 21N	20W 20W	LAKE LAKE
277				33	21N	20W	LAKE
278				34	21N	20W	LAKE
279				35	21N	20W	LAKE
280				36	21N	20W	LAKE
281				1	21N	21W	LAKE
282				2	21N	21W	LAKE
283				3	21N	21W	LAKE
284				4	21N	21W	LAKE
285 286				5 6	21N 21N	21W 21W	LAKE LAKE
287				8	21N 21N	21W	LAKE
288				9	21N	21W	LAKE
289				10	21N	21W	LAKE
290				11	21N	21W	LAKE
291				12	21N	21W	LAKE
292				13	21N	21W	LAKE

Place of Use:							
<u>ID</u>	Acres	Govt Lot	Qtr Sec	<u>Sec</u>	Twp	Rge	County
293				14	21N	21W	LAKE
294				15	21N	21W	LAKE
295				16	21N	21W	LAKE
296				20	21N	21W	LAKE
297				21	21N	21W	LAKE
298				22	21N	21W	LAKE
299				23	21N	21W	LAKE
300				24	21N	21W	LAKE
301				25	21N	21W	LAKE
302				26	21N	21W	LAKE
303				27	21N	21W	LAKE
304				28	21N	21W	LAKE
305				29	21N	21W	LAKE
306				30	21N	21W	LAKE
307				31	21N	21W	LAKE
308				32	21N	21W	LAKE
309				33	21N	21W	LAKE
310				34	21N	21W	LAKE
311				35	21N	21W	LAKE
312				36	21N	21W	LAKE
313				4	22N	19W	LAKE
314				5	22N	19W	LAKE
315				6	22N	19W	LAKE
316				7	22N	19W	LAKE
317				8	22N	19W	LAKE
318				9	22N	19W	LAKE
319				16	22N	19W	LAKE
320				17	22N	19W	LAKE
321				18	22N	19W	LAKE
322				19	22N	19W	LAKE
323				20	22N	19W	LAKE
324				21	22N	19W	LAKE
325				28	22N	19W	LAKE
326				29	22N	19W	LAKE
327				30	22N	19W	LAKE
328				31	22N	19W	LAKE
329				32	22N	19W	LAKE
330				33	22N	19W	LAKE
331				1	22N	20W	LAKE
332				2	22N	20W	LAKE
333				3	22N	20W	LAKE
334				8	22N	20W	LAKE
335				9	22N	20W	LAKE
336 337				10 11	22N 22N	20W 20W	LAKE LAKE
338				12	22N 22N	20W	LAKE
339				13	22N 22N	20W	LAKE
340				14	22N	20W	LAKE
341				15	22N	20W	LAKE
342				16	22N	20W	LAKE
343				17	22N	20W	LAKE
344				18	22N	20W	LAKE
345				19	22N	20W	LAKE
346				20	22N	20W	LAKE
347				21	22N	20W	LAKE
348				22	22N	20W	LAKE
349				23	22N	20W	LAKE
350				24	22N	20W	LAKE
351				25	22N	20W	LAKE
352				26	22N	20W	LAKE
353				27	22N	20W	LAKE
354				28	22N	20W	LAKE
355				29	22N	20W	LAKE
356				30	22N	20W	LAKE
357				31	22N	20W	LAKE
358				32	22N	20W	LAKE
359				33	22N	20W	LAKE
360				34	22N	20W	LAKE
361				35	22N	20W	LAKE

<u>Acres</u>	Govt Lot	Qtr Sec	<u>Sec</u>	<u>Twp</u>	Rge	County
			36	22N	20W	LAKE
			13	22N	21W	LAKE
			14	22N	21W	LAKE
			15	22N	21W	LAKE
			19	22N	21W	LAKE
			20	22N	21W	LAKE
			21	22N	21W	LAKE
			22	22N	21W	LAKE
			23	22N	21W	LAKE
			24	22N	21W	LAKE
			25	22N	21W	LAKE
			26	22N	21W	LAKE
			27	22N	21W	LAKE
			28	22N	21W	LAKE
			29	22N	21W	LAKE
			30	22N	21W	LAKE
			31	22N	21W	LAKE
			32	22N	21W	LAKE
			33	22N	21W	LAKE
			34	22N	21W	LAKE
			35	22N	21W	LAKE
			36	22N	21W	LAKE
	Acres	Acres Govt Lot	Acres Govt Lot Qtr Sec	36 13 14 15 19 20 21 22 23 24 25 26 27 28 29 30 31 32 33 34 35	36 22N 13 22N 14 22N 15 22N 19 22N 20 22N 21 22N 22 22N 23 22N 24 22N 25 22N 26 22N 27 22N 28 22N 29 22N 30 22N 31 22N 32 22N 31 22N 32 22N 33 22N	36 22N 20W 13 22N 21W 14 22N 21W 15 22N 21W 19 22N 21W 20 22N 21W 21 22N 21W 22 22N 21W 23 22N 21W 24 22N 21W 25 22N 21W 26 22N 21W 27 22N 21W 27 22N 21W 28 22N 21W 29 22N 21W 30 22N 21W 30 22N 21W 31 22N 21W 31 22N 21W 31 22N 21W 32 22N 21W 33 22N 21W 34 22N 21W 35 22N 21W

Remarks:

THE WATER RIGHTS FOLLOWING THIS STATEMENT ARE ASSOCIATED WHICH MEANS THE RIGHTS SHARE THE SAME RESERVOIR.

30052931 30052932

THE WATER RIGHTS FOLLOWING THIS STATEMENT ARE ASSOCIATED WHICH MEANS THE RIGHTS SHARE THE SAME POINT OF DIVERSION.

30052929 30052931 30052932

THE WATER RIGHTS FOLLOWING THIS STATEMENT ARE ASSOCIATED WHICH MEANS THE RIGHTS SHARE THE SAME RESERVOIR.

30052929 30052932

THE MAP DATA SOURCE FOR PLACE OF USE AND POINT OF DIVERSION FOR THIS WATER RIGHT ARE CONTAINED IN A GIS DATABASE FILE ENTITLED "CSKT-MT WATER RIGHTS COMPACT." THIS FILE MAY BE DOWNLOADED FROM THE MONTANA STATE LIBRARY (NRIS.MT.GOV) OR OBTAINED IN HARDCOPY FORM FROM THE OFFICE OF THE ENGINEER OF THE FLATHEAD RESERVATION WATER MANAGEMENT BOARD.

NO MORE THAN 135,000 ACRES MAY BE IRRIGATED DURING ANY GIVEN IRRIGATION SEASON WITHIN THE PLACE OF USE DESCRIBED BY WATER RIGHTS 76L 30052930, 76L 30052931, AND 76L 30052932.

SEE 30052932 MAP EXHIBIT(S) 1 THROUGH 37.

THE EXERCISE OF THIS WATER RIGHT IS SUBJECT TO THE TERMS AND CONDITIONS OF THE WATER RIGHTS COMPACT ENTERED INTO BY THE CONFEDERATED SALISH AND KOOTENAI TRIBES, THE STATE OF MONTANA, AND THE UNITED STATES OF AMERICA.

THE FOLLOWING ADMINISTRATIVE AREAS, AS DEFINED IN APPENDIX 3.2 TO THE COMPACT, ARE PERTINENT TO THIS WATER RIGHT: PLACID CANAL DIVERSION, TABOR FEEDER CANAL, PABLO FEEDER CANAL, UPPER MISSION CREEK, LOWER MISSION CREEK, UPPER CROW CREEK, LOWER CROW CREEK, HELLROARING / CENTIPEDE / BISSON CREEKS, FLATHEAD RIVER PUMPING PLANT.

THIS WATER RIGHT IS LOCATED IN WHOLE OR IN PART WITHIN THE EXTERIOR BOUNDARY OF THE FLATHEAD INDIAN RESERVATION.

V1.2022_0309 **APPENDIX 9**

Page 2 of 3

<u>ID</u> Govt Lot Qtr Sec <u>Sec</u> <u>Twp</u> Rge County 5

Period of Diversion: JANUARY 1 TO DECEMBER 31

Source Name: FLATHEAD RIVER (FLATHEAD LAKE)

Diversion Means: ANY MEANS **Diversion Type: PRIMARY**

FLATHEAD

Period of Diversion: JANUARY 1 TO DECEMBER 31 **Source Name:** FLATHEAD RIVER, SOUTH FORK

Diversion Means: ANY MEANS **Diversion Type:** PRIMARY

> ANY POINT OF DIVERSION FROM FLATHEAD LAKE, THE FLATHEAD RIVER, OR THE SOUTH FORK OF THE FLATHEAD RIVER, EITHER ON OR OFF OF THE

FLATHEAD

FLATHEAD INDIAN RESERVATION.

Period of Use: JANUARY 1 to DECEMBER 31

Place of Use:

Acres Govt Lot ID Otr Sec <u>Twp</u> Rge County Sec

ANY PLACE OF USE WITHIN FLATHEAD AND CLARK FORK RIVER BASINS WITHIN

MONTANA.

Remarks:

THE MAXIMUM ANNUAL VOLUME DIVERTED (229,383 ACRE-FEET) SHALL BE SUCH THAT IT IS LIMITED TO A MAXIMUM ANNUAL CONSUMED VOLUME OF 128,158 ACRE-FEET.

SEE 76LJ 30063812 MAP EXHIBIT(S) 1.

THE RELEASE OF UP TO 90,000 ACRE-FEET PER YEAR, AS MEASURED AT THE DAM, OF STORAGE WATER IN HUNGRY HORSE RESERVOIR SHALL BE LIMITED IN ACCORDANCE WITH THE "BIOLOGICAL IMPACT EVALUATION AND OPERATIONAL CONSTRAINTS FOR A PROPOSED 90,000 ACRE-FOOT WITHDRAWAL" (STATE OF MONTANA, SEPTEMBER 14, 2011) APPENDED TO THIS WATER RIGHT. THE CONFEDERATED SALISH AND KOOTENAI TRIBES, THE STATE OF MONTANA, AND THE UNITED STATES OF AMERICA UPON MUTUAL WRITTEN AGREEMENT, AND IN CONFORMANCE WITH OTHER APPLICABLE PROVISIONS OF LAW INCLUDING BUT NOT LIMITED TO THE ENDANGERED SPECIES ACT OF 1973, 16 U.S.C. 1531, ET SEQ., MAY AMEND THE BIOLOGICAL IMPACT EVALUATION CONSTRAINTS IDENTIFIED IN THE SEPTEMBER 14, 2011 REPORT. SUCH AMENDMENTS SHALL BE CHRONICLED AND APPENDED TO THIS WATER RIGHT.

THE EXERCISE OF THIS WATER RIGHT IS SUBJECT TO THE TERMS AND CONDITIONS OF THE WATER RIGHTS COMPACT ENTERED INTO BY THE CONFEDERATED SALISH AND KOOTENAI TRIBES, THE STATE OF MONTANA, AND THE UNITED STATES OF AMERICA.

ANY NEW DEVELOPMENT OF THIS WATER RIGHT OFF THE FLATHEAD INDIAN RESERVATION SHALL BE TREATED AS A CHANGE IN USE PURSUANT TO 85-2-302, 307-310 AND 314, MCA. PRIOR TO DEVELOPING THIS WATER RIGHT FOR BENEFICIAL USE OFF THE FLATHEAD INDIAN RESERVATION, THE USER MUST COMPLY WITH THE PROVISIONS OF SUBSECTIONS (1)-(3) AND (8)-(17) OF 85-2-402, MCA, AS THOSE PROVISIONS READ ON DECEMBER 31, 2012.

ANY NEW DEVELOPMENT OF THIS WATER RIGHT ON THE FLATHEAD INDIAN RESERVATION MAY ONLY PROCEED UPON THE ISSUANCE OF AN APPROPRIATION RIGHT FOR THE NEW DEVELOPMENT BY THE FLATHEAD RESERVATION WATER MANAGEMENT BOARD PURSUANT TO THE LAW OF ADMINISTRATION.

THE EXERCISE OF THIS WATER RIGHT SHALL ALSO CONFORM WITH THE FLATHEAD LAKE FILLING CRITERIA IDENTIFIED ON PAGE 12 OF THE UNITED STATES BUREAU OF RECLAMATION'S FINAL FLATHEAD BASIN DEPLETIONS STUDY (USBR, OCTOBER 2012) APPENDED TO THIS WATER RIGHT.

V1.2022_0309 APPENDIX 9

Page 3 of 3

Remarks:

THE EXERCISE OF THIS WATER RIGHT SHALL CONFORM WITH THE MINIMUM INSTREAM FLOW SCHEDULES, AS MEASURED AT THE USGS GAGING STATION ON THE FLATHEAD RIVER AT COLUMBIA FALLS (12363000) AND THE USGS GAGING STATION ON THE FLATHEAD RIVER AT POLSON (12372000) AS IDENTIFIED IN TABLES 3 THROUGH 6 OF THE UNITED STATES BUREAU OF RECLAMATION'S FINAL FLATHEAD BASIN DEPLETIONS STUDY (USBR, OCTOBER 2012) APPENDED TO THIS WATER RIGHT, AS WELL AS THE MINIMUM FLOW REQUIREMENTS SET FORTH IN TABLE 5 AS MEASURED AT THE USGS GAGING STATION ON THE FLATHEAD RIVER AT PERMA (123887000). THE EXERCISE OF THIS WATER RIGHT SHALL ALSO CONFORM TO THE RAMPING RATES, AS MEASURED BELOW KERR AND HUNGRY HORSE DAMS, AND IDENTIFIED IN TABLES 3 THROUGH 6 OF THE UNITED STATES BUREAU OF RECLAMATION'S FINAL FLATHEAD BASIN DEPLETIONS STUDY (USBR, OCTOBER 2012) APPENDED TO THIS WATER RIGHT. IN THE EVENT THAT THE MINIMUM INSTREAM FLOW SCHEDULES OR RAMPING RATES ARE NOT MET, THE USE OF THIS WATER RIGHT SHALL BE SUSPENDED UNTIL SUCH TIME AS THOSE MINIMUM INSTREAM FLOW SCHEDULES AND RAMPING RATES ARE ACHIEVED. THE CONFEDERATED SALISH AND KOOTENAI TRIBES, THE STATE OF MONTANA, AND THE UNITED STATES OF AMERICA, UPON MUTUAL WRITTEN AGREEMENT, AND IN CONFORMANCE WITH APPLICABLE ENDANGERED SPECIES ACT AND FEDERAL ENERGY REGULATORY COMMISSION LICENSING REQUIREMENTS FOR THE THREE PREVIOUSLY IDENTIFIED SITES, MAY AMEND THE LIMITATIONS FOR RELEASES FROM HUNGRY HORSE RESERVOIR THAT ARE REQUIRED TO CONFORM WITH MINIMUM INSTREAM FLOW AND RAMPING RATE SCHEDULES AT THESE SITES. SUCH AMENDMENTS SHALL BE CHRONICLED AND APPENDED TO THIS WATER RIGHT.

THIS WATER RIGHT SHALL BE USED IN A MANNER THAT ENSURES IMPACTS ASSOCIATED WITH THE EXERCISE OF THIS WATER RIGHT ARE SUCH THAT THOSE IMPACTS ARE NO GREATER THAN THOSE IDENTIFIED IN MODEL RUN: NATURAL Q + 90K OF THE UNITED STATES BUREAU OF RECLAMATION'S FINAL FLATHEAD BASIN DEPLETIONS STUDY (USBR, OCTOBER 2012) APPENDED TO THIS WATER RIGHT. IN THE EVENT THAT THE IMPACTS EXCEED THOSE IDENTIFIED IN MODEL RUN: NATURAL Q + 90K OF THE UNITED STATES BUREAU OF RECLAMATION'S FINAL FLATHEAD BASIN DEPLETIONS STUDY, THE USE OF THE WATER RIGHT SHALL BE REDUCED IN SUCH AMOUNTS AS ARE NECESSARY TO IMMEDIATELY ACHIEVE IMPACTS THAT ARE NO GREATER THAN THOSE IDENTIFIED IN MODEL RUN: NATURAL Q + 90K OF THE UNITED STATES BUREAU OF RECLAMATION'S FINAL FLATHEAD BASIN DEPLETIONS STUDY.

THE TRIBES OR ANY PERSON USING DIVERSION OR TRANSPORTATION FACILITIES LOCATED OFF THE FLATHEAD INDIAN RESERVATION IN CONNECTION WITH A USE OF THIS WATER RIGHT, SHALL APPLY FOR AND OBTAIN ALL PERMITS, CERTIFICATES, VARIANCES AND OTHER AUTHORIZATIONS REQUIRED BY STATE LAWS REGULATING, CONDITIONING OR PERMITTING THE SITING, CONSTRUCTION, OPERATION, ALTERATION OR USE OF ANY EQUIPMENT, DEVICE, FACILITY OR ASSOCIATED FACILITY PROPOSED TO USE OR TRANSPORT WATER, PRIOR TO EXERCISING A USE OF THIS WATER RIGHT OFF THE RESERVATION

THE TRIBES SHALL MAKE AVAILABLE FOR LEASE OFF THE RESERVATION 11,000 ACRE-FEET OF THIS WATER RIGHT FROM WATER STORED IN HUNGRY HORSE RESERVOIR, PURSUANT TO THE TERMS AND CONDITIONS SET FORTH IN ARTICLE IV.B.7 OF THE WATER RIGHTS COMPACT ENTERED INTO BY THE CONFEDERATED SALISH AND KOOTENAI TRIBES, THE STATE OF MONTANA, AND THE UNITED STATES OF AMERICA.

THE CONFEDERATED SALISH AND KOOTENAI TRIBES MAY LEASE ANY PORTION OF THIS WATER RIGHT FOR USE ON OR OFF THE FLATHEAD INDIAN RESERVATION PURSUANT TO THE TERMS AND CONDITIONS SET FORTH IN ARTICLE IV.B.6.C OF THE WATER RIGHTS COMPACT ENTERED INTO BY THE CONFEDERATED SALISH AND KOOTENAI TRIBES, THE STATE OF MONTANA, AND THE UNITED STATES OF AMERICA.

AS INCREMENTAL PORTIONS OF THIS WATER RIGHT ARE USED, BOTH DIVERTED AND CONSUMED MONTHLY VOLUMES AS WELL AS MAXIMUM FLOW RATES SHALL BE ACCOUNTED FOR IN THE DNRC WATER RIGHTS DATABASE RECORD FOR 76L 30063812. THE FLATHEAD RESERVATION WATER MANAGEMENT BOARD IS RESPONSIBLE FOR ENTERING INCREMENTAL USES OF THIS WATER RIGHT WHOSE PLACES OF USE ARE LOCATED ON THE FLATHEAD INDIAN RESERVATION; THE DNRC IS RESPONSIBLE FOR ENTERING INCREMENTAL USES OF THIS WATER RIGHT WHOSE PLACES OF USE ARE LOCATED OFF THE FLATHEAD INDIAN RESERVATION. RECORD UPDATES SHALL OCCUR IN A TIMELY MANNER UPON APPROVING USES ASSOCIATED WITH THIS WATER RIGHT.

THE CONFEDERATED SALISH AND KOOTENAI TRIBES MAY USE ANY OF AMOUNT OF THE 90,000 ACREFEET PER YEAR, AS MEASURED AT THE DAM, OF STORAGE WATER IN HUNGRY HORSE RESERVOIR THAT IS NOT NECESSARY TO BE RELEASED TO MITIGATE DOWNSTREAM DEPLETIONS IMPACTS ASSOCIATED WITH THE EXERCISE OF THIS DIRECT FLOW RIGHT, FOR ANY BENEFICIAL PURPOSE, SUBJECT TO THE TERMS AND CONDITIONS OF THE WATER RIGHTS COMPACT ENTERED INTO BY THE CONFEDERATED SALISH AND KOOTENAI TRIBES, THE STATE OF MONTANA, AND THE UNITED STATES OF AMERICA, INCLUDING THE TOTAL DIVERSION AND DEPLETIONS VOLUMES OF THIS WATER RIGHT.

AS PART OF THIS WATER RIGHT, THE TRIBES SHALL BE ENTITLED TO AN ALLOCATION OF 90,000 ACRE-FEET PER YEAR, AS MEASURED AT THE HUNGRY HORSE DAM, OF STORAGE WATER IN HUNGRY HORSE RESERVOIR.

THIS WATER RIGHT IS LOCATED IN WHOLE OR IN PART WITHIN THE EXTERIOR BOUNDARY OF THE FLATHEAD INDIAN RESERVATION.

Compact Appendix 9: Flathead System Compact Water Abstract

V1.2022_0309 Category: FLATHEADSYSTEMCOMPACTWR **APPENDIX 9** Page 1 of 3

STATE OF MONTANA DEPARTMENT OF NATURAL RESOURCES AND CONSERVATION

1424 9TH AVENUE P.O.BOX 201601 HELENA, MONTANA 59620-1601

GENERAL ABSTRACT

**** THIS IS AN INTERBASIN TRANSFER ****

THIS APPROPRIATION OF WATER TAKES WATER FROM THE SOUTH FORK OF THE FLATHEAD RIVER, THE FLATHEAD RIVER ABOVE FLATHEAD LAKE, FLATHEAD LAKE, AND THE FLATHEAD RIVER BELOW FLATHEAD LAKE IN BASINS 76J, 76L, AND 76LJ.

Water Right Number: 76LJ 30063812 COMPACT

Version: 1 -- ORIGINAL RIGHT

Version Status:

USA (DEPT OF INTERIOR BUREAU OF INDIAN AFF) **Owners:**

IN TRUST FOR CONFEDERATED SALISH & KOOTENAI

TRIBES OF MONTANA

911 NE 11TH AVENUE PORTLAND, OR 97232-4169

ALL COMMUNICATION SHALL BE COPIED TO THE CSKT TRIBAL CHAIRMAN AS THE

BENEFICIAL OWNER AT PO BOX 278, PABLO, MT 59855-0278.

Priority Date: JULY 16, 1855 at 12:00 A.M.

Enforceable Priority Date: JULY 16, 1855 at 12:00 A.M.

Purpose (use): ANY PURPOSE

Maximum Flow Rate:

NO FLOW RATE IS DEFINED FOR THIS WATER RIGHT.

Maximum Volume: 229,383.00 AC-FT **Source Name:** FLATHEAD RIVER

Source Type: SURFACE WATER

Source Name: FLATHEAD RIVER (FLATHEAD LAKE)

Source Type: SURFACE WATER

Source Name: FLATHEAD RIVER, SOUTH FORK

SURFACE WATER **Source Type:**

Point of Diversion and Means of Diversion:

ID **Govt Lot Twp** Rge County LAKE

Period of Diversion: JANUARY 1 TO DECEMBER 31

Source Name: FLATHEAD RIVER **Diversion Means: ANY MEANS Diversion Type: PRIMARY**

2 **FLATHEAD**

Period of Diversion: JANUARY 1 TO DECEMBER 31

Source Name: FLATHEAD RIVER **Diversion Means:** ANY MEANS **Diversion Type: PRIMARY**

SANDERS

Period of Diversion: JANUARY 1 TO DECEMBER 31

Source Name: FLATHFAD RIVER **Diversion Means:** ANY MEANS **Diversion Type: PRIMARY**

LAKE

Period of Diversion: JANUARY 1 TO DECEMBER 31 **Source Name:** FLATHEAD RIVER (FLATHEAD LAKE)

Diversion Means: ANY MEANS **Diversion Type: PRIMARY**

V1.2022_0309 **APPENDIX 9**

Page 2 of 3

<u>ID</u> Govt Lot Qtr Sec <u>Sec</u> <u>Twp</u> Rge County 5

Period of Diversion: JANUARY 1 TO DECEMBER 31

Source Name: FLATHEAD RIVER (FLATHEAD LAKE)

Diversion Means: ANY MEANS **Diversion Type: PRIMARY**

FLATHEAD

Period of Diversion: JANUARY 1 TO DECEMBER 31 **Source Name:** FLATHEAD RIVER, SOUTH FORK

Diversion Means: ANY MEANS **Diversion Type:** PRIMARY

> ANY POINT OF DIVERSION FROM FLATHEAD LAKE, THE FLATHEAD RIVER, OR THE SOUTH FORK OF THE FLATHEAD RIVER, EITHER ON OR OFF OF THE

FLATHEAD

FLATHEAD INDIAN RESERVATION.

Period of Use: JANUARY 1 to DECEMBER 31

Place of Use:

Acres Govt Lot ID Otr Sec <u>Twp</u> Rge County Sec

ANY PLACE OF USE WITHIN FLATHEAD AND CLARK FORK RIVER BASINS WITHIN

MONTANA.

Remarks:

THE MAXIMUM ANNUAL VOLUME DIVERTED (229,383 ACRE-FEET) SHALL BE SUCH THAT IT IS LIMITED TO A MAXIMUM ANNUAL CONSUMED VOLUME OF 128,158 ACRE-FEET.

SEE 76LJ 30063812 MAP EXHIBIT(S) 1.

THE RELEASE OF UP TO 90,000 ACRE-FEET PER YEAR, AS MEASURED AT THE DAM, OF STORAGE WATER IN HUNGRY HORSE RESERVOIR SHALL BE LIMITED IN ACCORDANCE WITH THE "BIOLOGICAL IMPACT EVALUATION AND OPERATIONAL CONSTRAINTS FOR A PROPOSED 90,000 ACRE-FOOT WITHDRAWAL" (STATE OF MONTANA, SEPTEMBER 14, 2011) APPENDED TO THIS WATER RIGHT. THE CONFEDERATED SALISH AND KOOTENAI TRIBES, THE STATE OF MONTANA, AND THE UNITED STATES OF AMERICA UPON MUTUAL WRITTEN AGREEMENT, AND IN CONFORMANCE WITH OTHER APPLICABLE PROVISIONS OF LAW INCLUDING BUT NOT LIMITED TO THE ENDANGERED SPECIES ACT OF 1973, 16 U.S.C. 1531, ET SEQ., MAY AMEND THE BIOLOGICAL IMPACT EVALUATION CONSTRAINTS IDENTIFIED IN THE SEPTEMBER 14, 2011 REPORT. SUCH AMENDMENTS SHALL BE CHRONICLED AND APPENDED TO THIS WATER RIGHT.

THE EXERCISE OF THIS WATER RIGHT IS SUBJECT TO THE TERMS AND CONDITIONS OF THE WATER RIGHTS COMPACT ENTERED INTO BY THE CONFEDERATED SALISH AND KOOTENAI TRIBES, THE STATE OF MONTANA, AND THE UNITED STATES OF AMERICA.

ANY NEW DEVELOPMENT OF THIS WATER RIGHT OFF THE FLATHEAD INDIAN RESERVATION SHALL BE TREATED AS A CHANGE IN USE PURSUANT TO 85-2-302, 307-310 AND 314, MCA. PRIOR TO DEVELOPING THIS WATER RIGHT FOR BENEFICIAL USE OFF THE FLATHEAD INDIAN RESERVATION, THE USER MUST COMPLY WITH THE PROVISIONS OF SUBSECTIONS (1)-(3) AND (8)-(17) OF 85-2-402, MCA, AS THOSE PROVISIONS READ ON DECEMBER 31, 2012.

ANY NEW DEVELOPMENT OF THIS WATER RIGHT ON THE FLATHEAD INDIAN RESERVATION MAY ONLY PROCEED UPON THE ISSUANCE OF AN APPROPRIATION RIGHT FOR THE NEW DEVELOPMENT BY THE FLATHEAD RESERVATION WATER MANAGEMENT BOARD PURSUANT TO THE LAW OF ADMINISTRATION.

THE EXERCISE OF THIS WATER RIGHT SHALL ALSO CONFORM WITH THE FLATHEAD LAKE FILLING CRITERIA IDENTIFIED ON PAGE 12 OF THE UNITED STATES BUREAU OF RECLAMATION'S FINAL FLATHEAD BASIN DEPLETIONS STUDY (USBR, OCTOBER 2012) APPENDED TO THIS WATER RIGHT.

V1.2022_0309 APPENDIX 9

Page 3 of 3

Remarks:

THE EXERCISE OF THIS WATER RIGHT SHALL CONFORM WITH THE MINIMUM INSTREAM FLOW SCHEDULES, AS MEASURED AT THE USGS GAGING STATION ON THE FLATHEAD RIVER AT COLUMBIA FALLS (12363000) AND THE USGS GAGING STATION ON THE FLATHEAD RIVER AT POLSON (12372000) AS IDENTIFIED IN TABLES 3 THROUGH 6 OF THE UNITED STATES BUREAU OF RECLAMATION'S FINAL FLATHEAD BASIN DEPLETIONS STUDY (USBR, OCTOBER 2012) APPENDED TO THIS WATER RIGHT, AS WELL AS THE MINIMUM FLOW REQUIREMENTS SET FORTH IN TABLE 5 AS MEASURED AT THE USGS GAGING STATION ON THE FLATHEAD RIVER AT PERMA (123887000). THE EXERCISE OF THIS WATER RIGHT SHALL ALSO CONFORM TO THE RAMPING RATES, AS MEASURED BELOW KERR AND HUNGRY HORSE DAMS, AND IDENTIFIED IN TABLES 3 THROUGH 6 OF THE UNITED STATES BUREAU OF RECLAMATION'S FINAL FLATHEAD BASIN DEPLETIONS STUDY (USBR, OCTOBER 2012) APPENDED TO THIS WATER RIGHT. IN THE EVENT THAT THE MINIMUM INSTREAM FLOW SCHEDULES OR RAMPING RATES ARE NOT MET, THE USE OF THIS WATER RIGHT SHALL BE SUSPENDED UNTIL SUCH TIME AS THOSE MINIMUM INSTREAM FLOW SCHEDULES AND RAMPING RATES ARE ACHIEVED. THE CONFEDERATED SALISH AND KOOTENAI TRIBES, THE STATE OF MONTANA, AND THE UNITED STATES OF AMERICA, UPON MUTUAL WRITTEN AGREEMENT, AND IN CONFORMANCE WITH APPLICABLE ENDANGERED SPECIES ACT AND FEDERAL ENERGY REGULATORY COMMISSION LICENSING REQUIREMENTS FOR THE THREE PREVIOUSLY IDENTIFIED SITES, MAY AMEND THE LIMITATIONS FOR RELEASES FROM HUNGRY HORSE RESERVOIR THAT ARE REQUIRED TO CONFORM WITH MINIMUM INSTREAM FLOW AND RAMPING RATE SCHEDULES AT THESE SITES. SUCH AMENDMENTS SHALL BE CHRONICLED AND APPENDED TO THIS WATER RIGHT.

THIS WATER RIGHT SHALL BE USED IN A MANNER THAT ENSURES IMPACTS ASSOCIATED WITH THE EXERCISE OF THIS WATER RIGHT ARE SUCH THAT THOSE IMPACTS ARE NO GREATER THAN THOSE IDENTIFIED IN MODEL RUN: NATURAL Q + 90K OF THE UNITED STATES BUREAU OF RECLAMATION'S FINAL FLATHEAD BASIN DEPLETIONS STUDY (USBR, OCTOBER 2012) APPENDED TO THIS WATER RIGHT. IN THE EVENT THAT THE IMPACTS EXCEED THOSE IDENTIFIED IN MODEL RUN: NATURAL Q + 90K OF THE UNITED STATES BUREAU OF RECLAMATION'S FINAL FLATHEAD BASIN DEPLETIONS STUDY, THE USE OF THE WATER RIGHT SHALL BE REDUCED IN SUCH AMOUNTS AS ARE NECESSARY TO IMMEDIATELY ACHIEVE IMPACTS THAT ARE NO GREATER THAN THOSE IDENTIFIED IN MODEL RUN: NATURAL Q + 90K OF THE UNITED STATES BUREAU OF RECLAMATION'S FINAL FLATHEAD BASIN DEPLETIONS STUDY.

THE TRIBES OR ANY PERSON USING DIVERSION OR TRANSPORTATION FACILITIES LOCATED OFF THE FLATHEAD INDIAN RESERVATION IN CONNECTION WITH A USE OF THIS WATER RIGHT, SHALL APPLY FOR AND OBTAIN ALL PERMITS, CERTIFICATES, VARIANCES AND OTHER AUTHORIZATIONS REQUIRED BY STATE LAWS REGULATING, CONDITIONING OR PERMITTING THE SITING, CONSTRUCTION, OPERATION, ALTERATION OR USE OF ANY EQUIPMENT, DEVICE, FACILITY OR ASSOCIATED FACILITY PROPOSED TO USE OR TRANSPORT WATER, PRIOR TO EXERCISING A USE OF THIS WATER RIGHT OFF THE RESERVATION

THE TRIBES SHALL MAKE AVAILABLE FOR LEASE OFF THE RESERVATION 11,000 ACRE-FEET OF THIS WATER RIGHT FROM WATER STORED IN HUNGRY HORSE RESERVOIR, PURSUANT TO THE TERMS AND CONDITIONS SET FORTH IN ARTICLE IV.B.7 OF THE WATER RIGHTS COMPACT ENTERED INTO BY THE CONFEDERATED SALISH AND KOOTENAI TRIBES, THE STATE OF MONTANA, AND THE UNITED STATES OF AMERICA.

THE CONFEDERATED SALISH AND KOOTENAI TRIBES MAY LEASE ANY PORTION OF THIS WATER RIGHT FOR USE ON OR OFF THE FLATHEAD INDIAN RESERVATION PURSUANT TO THE TERMS AND CONDITIONS SET FORTH IN ARTICLE IV.B.6.C OF THE WATER RIGHTS COMPACT ENTERED INTO BY THE CONFEDERATED SALISH AND KOOTENAI TRIBES, THE STATE OF MONTANA, AND THE UNITED STATES OF AMERICA.

AS INCREMENTAL PORTIONS OF THIS WATER RIGHT ARE USED, BOTH DIVERTED AND CONSUMED MONTHLY VOLUMES AS WELL AS MAXIMUM FLOW RATES SHALL BE ACCOUNTED FOR IN THE DNRC WATER RIGHTS DATABASE RECORD FOR 76L 30063812. THE FLATHEAD RESERVATION WATER MANAGEMENT BOARD IS RESPONSIBLE FOR ENTERING INCREMENTAL USES OF THIS WATER RIGHT WHOSE PLACES OF USE ARE LOCATED ON THE FLATHEAD INDIAN RESERVATION; THE DNRC IS RESPONSIBLE FOR ENTERING INCREMENTAL USES OF THIS WATER RIGHT WHOSE PLACES OF USE ARE LOCATED OFF THE FLATHEAD INDIAN RESERVATION. RECORD UPDATES SHALL OCCUR IN A TIMELY MANNER UPON APPROVING USES ASSOCIATED WITH THIS WATER RIGHT.

THE CONFEDERATED SALISH AND KOOTENAI TRIBES MAY USE ANY OF AMOUNT OF THE 90,000 ACREFEET PER YEAR, AS MEASURED AT THE DAM, OF STORAGE WATER IN HUNGRY HORSE RESERVOIR THAT IS NOT NECESSARY TO BE RELEASED TO MITIGATE DOWNSTREAM DEPLETIONS IMPACTS ASSOCIATED WITH THE EXERCISE OF THIS DIRECT FLOW RIGHT, FOR ANY BENEFICIAL PURPOSE, SUBJECT TO THE TERMS AND CONDITIONS OF THE WATER RIGHTS COMPACT ENTERED INTO BY THE CONFEDERATED SALISH AND KOOTENAI TRIBES, THE STATE OF MONTANA, AND THE UNITED STATES OF AMERICA, INCLUDING THE TOTAL DIVERSION AND DEPLETIONS VOLUMES OF THIS WATER RIGHT.

AS PART OF THIS WATER RIGHT, THE TRIBES SHALL BE ENTITLED TO AN ALLOCATION OF 90,000 ACRE-FEET PER YEAR, AS MEASURED AT THE HUNGRY HORSE DAM, OF STORAGE WATER IN HUNGRY HORSE RESERVOIR.

THIS WATER RIGHT IS LOCATED IN WHOLE OR IN PART WITHIN THE EXTERIOR BOUNDARY OF THE FLATHEAD INDIAN RESERVATION.

Compact Appendix 10: Instream Flow-Natural Sites Abstracts

1424 9TH AVENUE P.O.BOX 201601 HELENA, MONTANA 59620-1601

GENERAL ABSTRACT

Water Right Number: 76LJ 30052674 COMPACT

Version: 1 -- ORIGINAL RIGHT

Version Status:

Owners: USA (DEPT OF INTERIOR BUREAU OF INDIAN AFF)

IN TRUST FOR CONFEDERATED SALISH & KOOTENAI

TRIBES

OF MONTANA

911 NE 11TH AVENUE PORTLAND, OR 97232-4169

ALL COMMUNICATION SHALL BE COPIED TO THE CSKT TRIBAL CHAIRMAN AS THE

BENEFICIAL OWNER AT PO BOX 278, PABLO, MT 59855-0278.

Priority Date: TIME IMMEMORIAL
Purpose (use): FISH AND WILDLIFE

Maximum Flow Rate: 2.50 CFS

THE MEASUREMENT POINT FOR THIS WATER RIGHT SHALL BE WITHIN LOLO CREEK (SESE SEC 33 T25N R19W) (LAT 47° 52' 51.30" N LONG 114° 0' 45.70" W).

Maximum Volume:

Source Name: LOLO CREEK

Source Type: SURFACE WATER

Point of Diversion and Means of Diversion:

<u>ID</u>	Govt Lot	Qtr Sec	<u>Sec</u>	Twp	Rge	County
1		SESE	33	25N	19W	LAKE

Period of Diversion: JANUARY 1 TO JANUARY 31 Flow Rate: 0.20 CFS FEBRUARY 1 TO FEBRUARY 28 Flow Rate: 0.20 CFS MARCH 1 TO MARCH 31 Flow Rate: 0.40 CFS **APRIL 1 TO APRIL 30** Flow Rate: 0.70 CFS MAY 1 TO MAY 31 Flow Rate: 2.00 CFS JUNE 1 TO JUNE 30 2.50 CFS Flow Rate: JULY 1 TO JULY 31 Flow Rate: 1.40 CFS AUGUST 1 TO AUGUST 31 Flow Rate: 0.70 CFS SEPTEMBER 1 TO SEPTEMBER 30 Flow Rate: 0.50 CFS OCTOBER 1 TO OCTOBER 31 Flow Rate: 0.40 CFS **NOVEMBER 1 TO NOVEMBER 30** Flow Rate: 0.40 CFS

Diversion Means: INSTREAM **Diversion Type:** PRIMARY

THE POINT OF DIVERSION IS THE ADMINISTRATION POINT.

Flow Rate:

0.30 CFS

Period of Use: JANUARY 1 to DECEMBER 31

Place of Use:

<u>ID</u>	Acres Govt Lot	Qtr Sec	<u>Sec</u>	<u>Twp</u>	Rge	County
1			33	25N	19W	LAKE
2			34	25N	19W	LAKE

DECEMBER 1 TO DECEMBER 31

Remarks:

THE MAP DATA SOURCE FOR PLACE OF USE AND POINT OF DIVERSION FOR THIS WATER RIGHT ARE CONTAINED IN A GIS DATABASE FILE ENTITLED "CSKT-MT WATER RIGHTS COMPACT." THIS FILE MAY BE DOWNLOADED FROM THE MONTANA STATE LIBRARY (NRIS.MT.GOV) OR OBTAINED IN HARDCOPY FORM FROM THE OFFICE OF THE ENGINEER OF THE FLATHEAD RESERVATION WATER MANAGEMENT BOARD.

THIS RIGHT SHALL PERTAIN TO ALL TRIBUTARIES AND SURFACE WATER SOURCES WITHIN THE WATERSHED AREA UPSTREAM OF THE IDENTIFIED POINT OF DIVERSION FOR THIS RIGHT.

THIS WATER RIGHT HAS NO ARTIFICIAL MEANS OF DIVERSION OR CONTROL OF WATER THAT CAN BE USED TO CONTROL, MANIPULATE OR OTHERWISE AFFECT THE QUANTITY OF WATER AVAILABLE TO SATISFY THIS RIGHT.

Page 2 of 2

Remarks:

THIS IS A NONCONSUMPTIVE INSTREAM FLOW WATER RIGHT; THE PURPOSE AND INSTREAM PLACE OF USE CANNOT BE CHANGED.

SEE 30052674 MAP EXHIBIT(S) 1.

THE EXERCISE OF THIS WATER RIGHT IS SUBJECT TO THE TERMS AND CONDITIONS OF THE WATER RIGHTS COMPACT ENTERED INTO BY THE CONFEDERATED SALISH AND KOOTENAI TRIBES, THE STATE OF MONTANA, AND THE UNITED STATES OF AMERICA.

1424 9TH AVENUE P.O.BOX 201601 HELENA, MONTANA 59620-1601

GENERAL ABSTRACT

Water Right Number: 76LJ 30052675 COMPACT

Version: 1 -- ORIGINAL RIGHT

Version Status:

Owners: USA (DEPT OF INTERIOR BUREAU OF INDIAN AFF)

IN TRUST FOR CONFEDERATED SALISH & KOOTENAI

TRIBES

OF MONTANA

911 NE 11TH AVENUE PORTLAND, OR 97232-4169

ALL COMMUNICATION SHALL BE COPIED TO THE CSKT TRIBAL CHAIRMAN AS THE

BENEFICIAL OWNER AT PO BOX 278, PABLO, MT 59855-0278.

Priority Date: TIME IMMEMORIAL
Purpose (use): FISH AND WILDLIFE

Maximum Flow Rate: 13.80 CFS

THE MEASUREMENT POINT FOR THIS WATER RIGHT SHALL BE WITHIN YELLOW BAY CREEK (NWNW SEC 2 T24N R19W) (LAT 47° 52' 36.38" N LONG

114° 0' 9.38" W).

Maximum Volume:

Source Name: YELLOW BAY CREEK
Source Type: SURFACE WATER

Point of Diversion and Means of Diversion:

IDGovt LotQtr SecSecTwpRgeCounty1NWNW224N19WLAKE

Period of Diversion: JANUARY 1 TO JANUARY 31 Flow Rate: 1.20 CFS FEBRUARY 1 TO FEBRUARY 28 Flow Rate: 1.10 CFS MARCH 1 TO MARCH 31 Flow Rate: 2.20 CFS APRIL 1 TO APRIL 30 3.80 CFS Flow Rate: MAY 1 TO MAY 31 Flow Rate: 10.80 CFS JUNE 1 TO JUNE 30 Flow Rate: 13.80 CFS JULY 1 TO JULY 31 Flow Rate: 7.90 CFS AUGUST 1 TO AUGUST 31 Flow Rate: 3.60 CFS SEPTEMBER 1 TO SEPTEMBER 30 Flow Rate: 2.50 CFS OCTOBER 1 TO OCTOBER 31 Flow Rate: 2.10 CFS **NOVEMBER 1 TO NOVEMBER 30** Flow Rate: 2.20 CFS

Diversion Means: INSTREAM **Diversion Type:** PRIMARY

THE POINT OF DIVERSION IS THE ADMINISTRATION POINT.

Flow Rate:

1.80 CFS

Period of Use: JANUARY 1 to DECEMBER 31

Place of Use:

<u> 110</u>	Acres Govt Lot	<u>Qtr Sec</u>	<u>Sec</u>	<u>Twp</u>	<u>Rge</u>	County
1			1	24N	19W	LAKE
2			2	24N	19W	LAKE
3			31	25N	18W	LAKE
4			34	25N	19W	LAKE
5			35	25N	19W	LAKE
6			36	25N	19W	LAKE

DECEMBER 1 TO DECEMBER 31

Remarks:

THE MAP DATA SOURCE FOR PLACE OF USE AND POINT OF DIVERSION FOR THIS WATER RIGHT ARE CONTAINED IN A GIS DATABASE FILE ENTITLED "CSKT-MT WATER RIGHTS COMPACT." THIS FILE MAY BE DOWNLOADED FROM THE MONTANA STATE LIBRARY (NRIS.MT.GOV) OR OBTAINED IN HARDCOPY FORM FROM THE OFFICE OF THE ENGINEER OF THE FLATHEAD RESERVATION WATER MANAGEMENT BOARD.

Page 2 of 2

Remarks:

THE EXERCISE OF THIS WATER RIGHT IS SUBJECT TO THE TERMS AND CONDITIONS OF THE WATER RIGHTS COMPACT ENTERED INTO BY THE CONFEDERATED SALISH AND KOOTENAI TRIBES, THE STATE OF MONTANA, AND THE UNITED STATES OF AMERICA.

SEE 30052675 MAP EXHIBIT(S) 1.

THIS IS A NONCONSUMPTIVE INSTREAM FLOW WATER RIGHT; THE PURPOSE AND INSTREAM PLACE OF USE CANNOT BE CHANGED.

THIS WATER RIGHT HAS NO ARTIFICIAL MEANS OF DIVERSION OR CONTROL OF WATER THAT CAN BE USED TO CONTROL, MANIPULATE OR OTHERWISE AFFECT THE QUANTITY OF WATER AVAILABLE TO SATISFY THIS RIGHT.

THIS RIGHT SHALL PERTAIN TO ALL TRIBUTARIES AND SURFACE WATER SOURCES WITHIN THE WATERSHED AREA UPSTREAM OF THE IDENTIFIED POINT OF DIVERSION FOR THIS RIGHT.

76LJ 30052676 Category: INSTREAM - NATURAL

V1.2022_0309 **APPENDIX 10** Page 1 of 2

STATE OF MONTANA DEPARTMENT OF NATURAL RESOURCES AND CONSERVATION

1424 9TH AVENUE P.O.BOX 201601 HELENA, MONTANA 59620-1601

GENERAL ABSTRACT

Water Right Number: 76LJ 30052676 COMPACT

Version: 1 -- ORIGINAL RIGHT

Version Status:

USA (DEPT OF INTERIOR BUREAU OF INDIAN AFF) **Owners:**

IN TRUST FOR CONFEDERATED SALISH & KOOTENAI

TRIBES

OF MONTANA

911 NE 11TH AVENUE PORTLAND, OR 97232-4169

ALL COMMUNICATION SHALL BE COPIED TO THE CSKT TRIBAL CHAIRMAN AS THE

BENEFICIAL OWNER AT PO BOX 278, PABLO, MT 59855-0278.

Priority Date: TIME IMMEMORIAL Purpose (use): FISH AND WILDLIFE

Maximum Flow Rate: 2.80 CFS

> THE MEASUREMENT POINT FOR THIS WATER RIGHT SHALL BE WITHIN THE UNNAMED TRIBUTARY OF FLATHEAD LAKE (SESW SEC 3 T24N R19W) (LAT 47°

51' 48.91" N LONG 114° 1' 17.25" W).

Maximum Volume:

Source Name: UNNAMED TRIBUTARY OF FLATHEAD RIVER (FLATHEAD LAKE)

Source Type: SURFACE WATER

Point of Diversion and Means of Diversion:

<u>ID</u>	Govt Lot	Qtr Sec	<u>Sec</u>	<u>Twp</u>	Rge	County
1		SESW	3	24N	19W	LAKE

Period of Diversion: JANUARY 1 TO JANUARY 31	Flow Rate:	0.20 CFS
FEBRUARY 1 TO FEBRUARY 28	Flow Rate:	0.20 CFS
MARCH 1 TO MARCH 31	Flow Rate:	0.50 CFS
APRIL 1 TO APRIL 30	Flow Rate:	0.80 CFS
MAY 1 TO MAY 31	Flow Rate:	2.20 CFS
JUNE 1 TO JUNE 30	Flow Rate:	2.80 CFS
JULY 1 TO JULY 31	Flow Rate:	1.60 CFS
AUGUST 1 TO AUGUST 31	Flow Rate:	0.70 CFS
SEPTEMBER 1 TO SEPTEMBER 30	Flow Rate:	0.50 CFS
OCTOBER 1 TO OCTOBER 31	Flow Rate:	0.40 CFS
NOVEMBER 1 TO NOVEMBER 30	Flow Rate:	0.40 CFS
DECEMBER 1 TO DECEMBER 31	Flow Rate:	0.40 CFS

Diversion Means: INSTREAM Diversion Type: PRIMARY

THE POINT OF DIVERSION IS THE ADMINISTRATION POINT.

Period of Use: JANUARY 1 to DECEMBER 31

Place of Use:

<u>ID</u>	Acres Govt Lot	<u>Qtr Sec</u>	<u>Sec</u>	<u>Twp</u>	<u>Rge</u>	County
1			2	24N	19W	LAKE
2			3	24N	19W	LAKE
3			10	24N	19W	LAKE
4			11	24N	19W	LAKE

Remarks:

THE MAP DATA SOURCE FOR PLACE OF USE AND POINT OF DIVERSION FOR THIS WATER RIGHT ARE CONTAINED IN A GIS DATABASE FILE ENTITLED "CSKT-MT WATER RIGHTS COMPACT." THIS FILE MAY BE DOWNLOADED FROM THE MONTANA STATE LIBRARY (NRIS.MT.GOV) OR OBTAINED IN HARDCOPY FORM FROM THE OFFICE OF THE ENGINEER OF THE FLATHEAD RESERVATION WATER MANAGEMENT BOARD.

THE EXERCISE OF THIS WATER RIGHT IS SUBJECT TO THE TERMS AND CONDITIONS OF THE WATER RIGHTS COMPACT ENTERED INTO BY THE CONFEDERATED SALISH AND KOOTENAI TRIBES, THE STATE OF MONTANA, AND THE UNITED STATES OF AMERICA.

PROPOSED.V1.2015

Page 2 of 2

Remarks:

SEE 30052676 MAP EXHIBIT(S) 1.

THIS IS A NONCONSUMPTIVE INSTREAM FLOW WATER RIGHT; THE PURPOSE AND INSTREAM PLACE OF USE CANNOT BE CHANGED.

THIS WATER RIGHT HAS NO ARTIFICIAL MEANS OF DIVERSION OR CONTROL OF WATER THAT CAN BE USED TO CONTROL, MANIPULATE OR OTHERWISE AFFECT THE QUANTITY OF WATER AVAILABLE TO SATISFY THIS RIGHT.

THIS RIGHT SHALL PERTAIN TO ALL TRIBUTARIES AND SURFACE WATER SOURCES WITHIN THE WATERSHED AREA UPSTREAM OF THE IDENTIFIED POINT OF DIVERSION FOR THIS RIGHT.

Category: INSTREAM - NATURAL

V1.2022_0309 APPENDIX 10

Page 1 of 2

STATE OF MONTANA DEPARTMENT OF NATURAL RESOURCES AND CONSERVATION

1424 9TH AVENUE P.O.BOX 201601 HELENA, MONTANA 59620-1601

GENERAL ABSTRACT

Water Right Number: 76LJ 30052677 COMPACT

Version: 1 -- ORIGINAL RIGHT

Version Status:

Owners: USA (DEPT OF INTERIOR BUREAU OF INDIAN AFF)

IN TRUST FOR CONFEDERATED SALISH & KOOTENAI

TRIBES

OF MONTANA

911 NE 11TH AVENUE PORTLAND, OR 97232-4169

ALL COMMUNICATION SHALL BE COPIED TO THE CSKT TRIBAL CHAIRMAN AS THE

BENEFICIAL OWNER AT PO BOX 278, PABLO, MT 59855-0278.

Priority Date: TIME IMMEMORIAL
Purpose (use): FISH AND WILDLIFE

Maximum Flow Rate: 12.20 CFS

THE MEASUREMENT POINT FOR THIS WATER RIGHT SHALL BE WITHIN BLUE BAY CREEK (NENW SEC 15 T24N R19W) (LAT 47° 50' 45.26" N LONG 114° 1'

18.75" W).

Maximum Volume:

Source Name: BLUE BAY CREEK
Source Type: SURFACE WATER

Point of Diversion and Means of Diversion:

IDGovt LotQtr SecSecTwpRgeCounty1NENW1524N19WLAKE

Period of Diversion: JANUARY 1 TO JANUARY 31 1.00 CFS Flow Rate: FEBRUARY 1 TO FEBRUARY 28 Flow Rate: 1.00 CFS MARCH 1 TO MARCH 31 Flow Rate: 2.00 CFS **APRIL 1 TO APRIL 30** 3.40 CFS Flow Rate: MAY 1 TO MAY 31 9.50 CFS Flow Rate: JUNE 1 TO JUNE 30 Flow Rate: 12.20 CFS JULY 1 TO JULY 31 Flow Rate: 7.00 CFS **AUGUST 1 TO AUGUST 31** Flow Rate: 3.20 CFS SEPTEMBER 1 TO SEPTEMBER 30 Flow Rate: 2.20 CFS OCTOBER 1 TO OCTOBER 31 Flow Rate: 1.90 CFS **NOVEMBER 1 TO NOVEMBER 30** Flow Rate: 1.90 CFS

Diversion Means: INSTREAM **Diversion Type:** PRIMARY

THE POINT OF DIVERSION IS THE ADMINISTRATION POINT.

Flow Rate:

1.50 CFS

Period of Use: JANUARY 1 to DECEMBER 31

Place of Use:

<u>ID</u>	Acres Go	ovt Lot	Qtr Sec	<u>Sec</u>	Twp	Rge	County
1				7	24N	18W	LAKE
2				11	24N	19W	LAKE
3				12	24N	19W	LAKE
4				14	24N	19W	LAKE
5				15	24N	19W	LAKE

DECEMBER 1 TO DECEMBER 31

Remarks:

THE MAP DATA SOURCE FOR PLACE OF USE AND POINT OF DIVERSION FOR THIS WATER RIGHT ARE CONTAINED IN A GIS DATABASE FILE ENTITLED "CSKT-MT WATER RIGHTS COMPACT." THIS FILE MAY BE DOWNLOADED FROM THE MONTANA STATE LIBRARY (NRIS.MT.GOV) OR OBTAINED IN HARDCOPY FORM FROM THE OFFICE OF THE ENGINEER OF THE FLATHEAD RESERVATION WATER MANAGEMENT BOARD.

Page 2 of 2

Remarks:

THIS RIGHT SHALL PERTAIN TO ALL TRIBUTARIES AND SURFACE WATER SOURCES WITHIN THE WATERSHED AREA UPSTREAM OF THE IDENTIFIED POINT OF DIVERSION FOR THIS RIGHT.

SEE 30052677 MAP EXHIBIT(S) 1.

THIS IS A NONCONSUMPTIVE INSTREAM FLOW WATER RIGHT; THE PURPOSE AND INSTREAM PLACE OF USE CANNOT BE CHANGED.

THIS WATER RIGHT HAS NO ARTIFICIAL MEANS OF DIVERSION OR CONTROL OF WATER THAT CAN BE USED TO CONTROL, MANIPULATE OR OTHERWISE AFFECT THE QUANTITY OF WATER AVAILABLE TO SATISFY THIS RIGHT.

THE EXERCISE OF THIS WATER RIGHT IS SUBJECT TO THE TERMS AND CONDITIONS OF THE WATER RIGHTS COMPACT ENTERED INTO BY THE CONFEDERATED SALISH AND KOOTENAI TRIBES, THE STATE OF MONTANA, AND THE UNITED STATES OF AMERICA.

1424 9TH AVENUE P.O.BOX 201601 HELENA, MONTANA 59620-1601

GENERAL ABSTRACT

Water Right Number: 76LJ 30052678 COMPACT

Version: 1 -- ORIGINAL RIGHT

Version Status:

USA (DEPT OF INTERIOR BUREAU OF INDIAN AFF) **Owners:**

IN TRUST FOR CONFEDERATED SALISH & KOOTENAI

TRIBES

OF MONTANA

911 NE 11TH AVENUE PORTLAND, OR 97232-4169

ALL COMMUNICATION SHALL BE COPIED TO THE CSKT TRIBAL CHAIRMAN AS THE

BENEFICIAL OWNER AT PO BOX 278, PABLO, MT 59855-0278.

Priority Date: TIME IMMEMORIAL Purpose (use): FISH AND WILDLIFE

Maximum Flow Rate: 4.50 CFS

THE MEASUREMENT POINT FOR THIS WATER RIGHT SHALL BE WITHIN

TEEPEE CREEK (SESW SEC 22 T24N R19W) (LAT 47° 49' 21.35" N LONG 114° 1'

16.70" W).

Maximum Volume:

Source Name: TEEPEE CREEK

> SURFACE WATER **Source Type:**

Point of Diversion and Means of Diversion:

<u>ID</u>	Govt Lot	Qtr Sec	<u>Sec</u>	<u>Twp</u>	Rge	County
1		SESW	22	24N	19W	LAKE

Period of Diversion: JANUARY 1 TO JANUARY 31 0.40 CFS Flow Rate: FEBRUARY 1 TO FEBRUARY 28 Flow Rate: 0.40 CFS MARCH 1 TO MARCH 31 Flow Rate: 0.70 CFS **APRIL 1 TO APRIL 30** Flow Rate: 1.20 CFS MAY 1 TO MAY 31 Flow Rate: 3.50 CFS JUNE 1 TO JUNE 30 Flow Rate: 4.50 CFS JULY 1 TO JULY 31 Flow Rate: 2.60 CFS AUGUST 1 TO AUGUST 31 Flow Rate: 1.20 CFS SEPTEMBER 1 TO SEPTEMBER 30 Flow Rate: 0.80 CFS OCTOBER 1 TO OCTOBER 31 Flow Rate: 0.70 CFS **NOVEMBER 1 TO NOVEMBER 30** Flow Rate: 0.70 CFS **DECEMBER 1 TO DECEMBER 31** Flow Rate: 0.60 CFS

Diversion Means: INSTREAM Diversion Type: PRIMARY

THE POINT OF DIVERSION IS THE ADMINISTRATION POINT.

Period of Use: JANUARY 1 to DECEMBER 31

Place of Use:

<u>ID</u>	<u>Acres</u>	Govt Lot	Qtr Sec	<u>Sec</u>	<u>Twp</u>	Rge	County
1				18	24N	18W	LAKE
2				13	24N	19W	LAKE
3				14	24N	19W	LAKE
4				22	24N	19W	LAKE
5				23	24N	19W	LAKE

Remarks:

THE MAP DATA SOURCE FOR PLACE OF USE AND POINT OF DIVERSION FOR THIS WATER RIGHT ARE CONTAINED IN A GIS DATABASE FILE ENTITLED "CSKT-MT WATER RIGHTS COMPACT." THIS FILE MAY BE DOWNLOADED FROM THE MONTANA STATE LIBRARY (NRIS.MT.GOV) OR OBTAINED IN HARDCOPY FORM FROM THE OFFICE OF THE ENGINEER OF THE FLATHEAD RESERVATION WATER MANAGEMENT BOARD.

Page 2 of 2

Remarks:

THIS IS A NONCONSUMPTIVE INSTREAM FLOW WATER RIGHT; THE PURPOSE AND INSTREAM PLACE OF USE CANNOT BE CHANGED.

THIS RIGHT SHALL PERTAIN TO ALL TRIBUTARIES AND SURFACE WATER SOURCES WITHIN THE WATERSHED AREA UPSTREAM OF THE IDENTIFIED POINT OF DIVERSION FOR THIS RIGHT.

THIS WATER RIGHT HAS NO ARTIFICIAL MEANS OF DIVERSION OR CONTROL OF WATER THAT CAN BE USED TO CONTROL, MANIPULATE OR OTHERWISE AFFECT THE QUANTITY OF WATER AVAILABLE TO SATISFY THIS RIGHT.

THE EXERCISE OF THIS WATER RIGHT IS SUBJECT TO THE TERMS AND CONDITIONS OF THE WATER RIGHTS COMPACT ENTERED INTO BY THE CONFEDERATED SALISH AND KOOTENAI TRIBES, THE STATE OF MONTANA, AND THE UNITED STATES OF AMERICA.

SEE 30052678 MAP EXHIBIT(S) 1.

Category: INSTREAM - NATURAL

V1.2022_0309 APPENDIX 10

Page 1 of 2

STATE OF MONTANA DEPARTMENT OF NATURAL RESOURCES AND CONSERVATION

1424 9TH AVENUE P.O.BOX 201601 HELENA, MONTANA 59620-1601

GENERAL ABSTRACT

Water Right Number: 76LJ 30052679 COMPACT

Version: 1 -- ORIGINAL RIGHT

Version Status:

Owners: USA (DEPT OF INTERIOR BUREAU OF INDIAN AFF)

IN TRUST FOR CONFEDERATED SALISH & KOOTENAI

TRIBES

OF MONTANA

911 NE 11TH AVENUE PORTLAND, OR 97232-4169

ALL COMMUNICATION SHALL BE COPIED TO THE CSKT TRIBAL CHAIRMAN AS THE

BENEFICIAL OWNER AT PO BOX 278, PABLO, MT 59855-0278.

Priority Date: TIME IMMEMORIAL
Purpose (use): FISH AND WILDLIFE

Maximum Flow Rate: 5.10 CFS

THE MEASUREMENT POINT FOR THIS WATER RIGHT SHALL BE WITHIN

TALKING WATER CREEK (NENE SEC 27 T24N R19W) (LAT 47° 48' 58.35" N LONG

114° 0' 31.39" W).

Maximum Volume:

Source Name: TALKING WATER CREEK
Source Type: SURFACE WATER

Point of Diversion and Means of Diversion:

<u>ID</u>	Govt Lot	Qtr Sec	<u>Sec</u>	Twp	Rge	County
1		NENE	27	24N	19W	LAKE

Period of Diversion: JANUARY 1 TO JANUARY 31	Flow Rate:	1.20 CFS
FEBRUARY 1 TO FEBRUARY 28	Flow Rate:	1.30 CFS
MARCH 1 TO MARCH 31	Flow Rate:	1.40 CFS
APRIL 1 TO APRIL 30	Flow Rate:	2.20 CFS
MAY 1 TO MAY 31	Flow Rate:	4.30 CFS
JUNE 1 TO JUNE 30	Flow Rate:	5.10 CFS
JULY 1 TO JULY 31	Flow Rate:	2.60 CFS
AUGUST 1 TO AUGUST 31	Flow Rate:	2.10 CFS
SEPTEMBER 1 TO SEPTEMBER 30	Flow Rate:	2.10 CFS
OCTOBER 1 TO OCTOBER 31	Flow Rate:	1.30 CFS
NOVEMBER 1 TO NOVEMBER 30	Flow Rate:	1.30 CFS
DECEMBER 1 TO DECEMBER 31	Flow Rate:	1.30 CFS

Diversion Means: INSTREAM **Diversion Type:** PRIMARY

THE POINT OF DIVERSION IS THE ADMINISTRATION POINT.

Period of Use: JANUARY 1 to DECEMBER 31

Place of Use:

<u>ID</u>	Acres Govt Lot	Qtr Sec	<u>Sec</u>	<u>Twp</u>	Rge	County
1			19	24N	18W	LAKE
2			20	24N	18W	LAKE
3			23	24N	19W	LAKE
4			24	24N	19W	LAKE
5			26	24N	19W	LAKE
6			27	24N	19W	LAKE

Remarks:

THE MAP DATA SOURCE FOR PLACE OF USE AND POINT OF DIVERSION FOR THIS WATER RIGHT ARE CONTAINED IN A GIS DATABASE FILE ENTITLED "CSKT-MT WATER RIGHTS COMPACT." THIS FILE MAY BE DOWNLOADED FROM THE MONTANA STATE LIBRARY (NRIS.MT.GOV) OR OBTAINED IN HARDCOPY FORM FROM THE OFFICE OF THE ENGINEER OF THE FLATHEAD RESERVATION WATER MANAGEMENT BOARD.

Remarks:

SEE 30052679 MAP EXHIBIT(S) 1.

THIS RIGHT SHALL PERTAIN TO ALL TRIBUTARIES AND SURFACE WATER SOURCES WITHIN THE WATERSHED AREA UPSTREAM OF THE IDENTIFIED POINT OF DIVERSION FOR THIS RIGHT.

THE EXERCISE OF THIS WATER RIGHT IS SUBJECT TO THE TERMS AND CONDITIONS OF THE WATER RIGHTS COMPACT ENTERED INTO BY THE CONFEDERATED SALISH AND KOOTENAI TRIBES, THE STATE OF MONTANA, AND THE UNITED STATES OF AMERICA.

THIS WATER RIGHT HAS NO ARTIFICIAL MEANS OF DIVERSION OR CONTROL OF WATER THAT CAN BE USED TO CONTROL, MANIPULATE OR OTHERWISE AFFECT THE QUANTITY OF WATER AVAILABLE TO SATISFY THIS RIGHT.

THIS IS A NONCONSUMPTIVE INSTREAM FLOW WATER RIGHT; THE PURPOSE AND INSTREAM PLACE OF USE CANNOT BE CHANGED.

1424 9TH AVENUE P.O.BOX 201601 HELENA, MONTANA 59620-1601

GENERAL ABSTRACT

Water Right Number: 76LJ 30052680 COMPACT

Version: 1 -- ORIGINAL RIGHT

Version Status:

Owners: USA (DEPT OF INTERIOR BUREAU OF INDIAN AFF)

IN TRUST FOR CONFEDERATED SALISH & KOOTENAI

TRIBES

OF MONTANA

911 NE 11TH AVENUE PORTLAND, OR 97232-4169

ALL COMMUNICATION SHALL BE COPIED TO THE CSKT TRIBAL CHAIRMAN AS THE

BENEFICIAL OWNER AT PO BOX 278, PABLO, MT 59855-0278.

Priority Date: TIME IMMEMORIAL
Purpose (use): FISH AND WILDLIFE

Maximum Flow Rate: 19.10 CFS

THE MEASUREMENT POINT FOR THIS WATER RIGHT SHALL BE WITHIN

BOULDER CREEK (SWSW SEC 35 T24N R19W) (LAT 47° 48' 18.27" N LONG 114°

0' 13.14" W).

Maximum Volume:

Source Name: BOULDER CREEK
Source Type: SURFACE WATER

Point of Diversion and Means of Diversion:

IDGovt LotQtr SecSecTwpRgeCounty1SWSW3524N19WLAKE

Period of Diversion: JANUARY 1 TO JANUARY 31 4.60 CFS Flow Rate: FEBRUARY 1 TO FEBRUARY 28 Flow Rate: 4.70 CFS MARCH 1 TO MARCH 31 Flow Rate: 5.30 CFS APRIL 1 TO APRIL 30 Flow Rate: 8.10 CFS MAY 1 TO MAY 31 16.10 CFS Flow Rate: JUNE 1 TO JUNE 30 Flow Rate: 19.10 CFS JULY 1 TO JULY 31 Flow Rate: 9.50 CFS AUGUST 1 TO AUGUST 31 Flow Rate: 7.80 CFS SEPTEMBER 1 TO SEPTEMBER 30 Flow Rate: 7.80 CFS OCTOBER 1 TO OCTOBER 31 Flow Rate: 4.90 CFS **NOVEMBER 1 TO NOVEMBER 30** Flow Rate: 4.90 CFS **DECEMBER 1 TO DECEMBER 31** Flow Rate: 4.80 CFS

Diversion Means: INSTREAM **Diversion Type:** PRIMARY

THE POINT OF DIVERSION IS THE ADMINISTRATION POINT.

Period of Use: JANUARY 1 to DECEMBER 31

Place of Use:

<u>ID</u>	Acres Govt Lot	Qtr Sec	<u>Sec</u>	<u>Twp</u>	Rge	County
1			29	24N	18W	LAKE
2			30	24N	18W	LAKE
3			25	24N	19W	LAKE
4			26	24N	19W	LAKE
5			35	24N	19W	LAKE

Remarks:

THE MAP DATA SOURCE FOR PLACE OF USE AND POINT OF DIVERSION FOR THIS WATER RIGHT ARE CONTAINED IN A GIS DATABASE FILE ENTITLED "CSKT-MT WATER RIGHTS COMPACT." THIS FILE MAY BE DOWNLOADED FROM THE MONTANA STATE LIBRARY (NRIS.MT.GOV) OR OBTAINED IN HARDCOPY FORM FROM THE OFFICE OF THE ENGINEER OF THE FLATHEAD RESERVATION WATER MANAGEMENT BOARD.

Page 2 of 2

Remarks:

THIS WATER RIGHT HAS NO ARTIFICIAL MEANS OF DIVERSION OR CONTROL OF WATER THAT CAN BE USED TO CONTROL, MANIPULATE OR OTHERWISE AFFECT THE QUANTITY OF WATER AVAILABLE TO SATISFY THIS RIGHT.

THIS IS A NONCONSUMPTIVE INSTREAM FLOW WATER RIGHT; THE PURPOSE AND INSTREAM PLACE OF USE CANNOT BE CHANGED.

THIS RIGHT SHALL PERTAIN TO ALL TRIBUTARIES AND SURFACE WATER SOURCES WITHIN THE WATERSHED AREA UPSTREAM OF THE IDENTIFIED POINT OF DIVERSION FOR THIS RIGHT.

SEE 30052680 MAP EXHIBIT(S) 1.

THE EXERCISE OF THIS WATER RIGHT IS SUBJECT TO THE TERMS AND CONDITIONS OF THE WATER RIGHTS COMPACT ENTERED INTO BY THE CONFEDERATED SALISH AND KOOTENAI TRIBES, THE STATE OF MONTANA, AND THE UNITED STATES OF AMERICA.

1424 9TH AVENUE P.O.BOX 201601 HELENA, MONTANA 59620-1601

GENERAL ABSTRACT

Water Right Number: 76LJ 30052681 COMPACT

Version: 1 -- ORIGINAL RIGHT

Version Status:

Owners: USA (DEPT OF INTERIOR BUREAU OF INDIAN AFF)

IN TRUST FOR CONFEDERATED SALISH & KOOTENAI

TRIBES

OF MONTANA

911 NE 11TH AVENUE PORTLAND, OR 97232-4169

ALL COMMUNICATION SHALL BE COPIED TO THE CSKT TRIBAL CHAIRMAN AS THE

BENEFICIAL OWNER AT PO BOX 278, PABLO, MT 59855-0278.

Priority Date: TIME IMMEMORIAL
Purpose (use): FISH AND WILDLIFE

Maximum Flow Rate: 3.10 CFS

THE MEASUREMENT POINT FOR THIS WATER RIGHT SHALL BE WITHIN DEE CREEK (SESE SEC 34 T24N R19W) (LAT 47° 47' 27.16" N LONG 114° 0' 25.45" W).

Maximum Volume:

Source Name: DEE CREEK

Source Type: SURFACE WATER

Point of Diversion and Means of Diversion:

<u>ID</u>	Govt Lot	Qtr Sec	<u>Sec</u>	$\underline{\mathbf{Twp}}$	Rge	County
1		SESE	34	24N	19W	LAKE

Period of Diversion: JANUARY 1 TO JANUARY 31 0.70 CFS Flow Rate: FEBRUARY 1 TO FEBRUARY 28 Flow Rate: 0.80 CFS MARCH 1 TO MARCH 31 Flow Rate: 0.90 CFS **APRIL 1 TO APRIL 30** Flow Rate: 1.30 CFS MAY 1 TO MAY 31 Flow Rate: 2.60 CFS JUNE 1 TO JUNE 30 3.10 CFS Flow Rate: JULY 1 TO JULY 31 Flow Rate: 1.50 CFS AUGUST 1 TO AUGUST 31 Flow Rate: 1.30 CFS SEPTEMBER 1 TO SEPTEMBER 30 Flow Rate: 1.30 CFS OCTOBER 1 TO OCTOBER 31 Flow Rate: 0.80 CFS **NOVEMBER 1 TO NOVEMBER 30** Flow Rate: 0.80 CFS **DECEMBER 1 TO DECEMBER 31** Flow Rate: 0.80 CFS

Diversion Means: INSTREAM **Diversion Type:** PRIMARY

THE POINT OF DIVERSION IS THE ADMINISTRATION POINT.

Period of Use: JANUARY 1 to DECEMBER 31

Place of Use:

<u>ID</u>	Acres Govt Lot	Qtr Sec	Sec	Twp	Rge	County
1			2	23N	19W	LAKE
2			34	24N	19W	LAKE
3			35	24N	19W	LAKE
4			36	24N	19W	LAKE

Remarks:

THE MAP DATA SOURCE FOR PLACE OF USE AND POINT OF DIVERSION FOR THIS WATER RIGHT ARE CONTAINED IN A GIS DATABASE FILE ENTITLED "CSKT-MT WATER RIGHTS COMPACT." THIS FILE MAY BE DOWNLOADED FROM THE MONTANA STATE LIBRARY (NRIS.MT.GOV) OR OBTAINED IN HARDCOPY FORM FROM THE OFFICE OF THE ENGINEER OF THE FLATHEAD RESERVATION WATER MANAGEMENT BOARD.

SEE 30052681 MAP EXHIBIT(S) 1.

Page 2 of 2

Remarks:

THE EXERCISE OF THIS WATER RIGHT IS SUBJECT TO THE TERMS AND CONDITIONS OF THE WATER RIGHTS COMPACT ENTERED INTO BY THE CONFEDERATED SALISH AND KOOTENAI TRIBES, THE STATE OF MONTANA, AND THE UNITED STATES OF AMERICA.

THIS IS A NONCONSUMPTIVE INSTREAM FLOW WATER RIGHT; THE PURPOSE AND INSTREAM PLACE OF USE CANNOT BE CHANGED.

THIS RIGHT SHALL PERTAIN TO ALL TRIBUTARIES AND SURFACE WATER SOURCES WITHIN THE WATERSHED AREA UPSTREAM OF THE IDENTIFIED POINT OF DIVERSION FOR THIS RIGHT.

THIS WATER RIGHT HAS NO ARTIFICIAL MEANS OF DIVERSION OR CONTROL OF WATER THAT CAN BE USED TO CONTROL, MANIPULATE OR OTHERWISE AFFECT THE QUANTITY OF WATER AVAILABLE TO SATISFY THIS RIGHT.

1424 9TH AVENUE P.O.BOX 201601 HELENA, MONTANA 59620-1601

GENERAL ABSTRACT

Water Right Number: 76LJ 30052682 COMPACT

Version: 1 -- ORIGINAL RIGHT

Version Status:

Owners: USA (DEPT OF INTERIOR BUREAU OF INDIAN AFF)

IN TRUST FOR CONFEDERATED SALISH & KOOTENAI

TRIBES

OF MONTANA

911 NE 11TH AVENUE PORTLAND, OR 97232-4169

ALL COMMUNICATION SHALL BE COPIED TO THE CSKT TRIBAL CHAIRMAN AS THE

BENEFICIAL OWNER AT PO BOX 278, PABLO, MT 59855-0278.

Priority Date: TIME IMMEMORIAL
Purpose (use): FISH AND WILDLIFE

Maximum Flow Rate: 2.40 CFS

THE MEASUREMENT POINT FOR THIS WATER RIGHT SHALL BE WITHIN THE UNNAMED TRIBUTARY OF FLATHEAD LAKE (NENE SEC 10 T23N R19W) (LAT

47° 46' 22.57" N LONG 114° 0' 36.90" W).

Maximum Volume:

Source Name: UNNAMED TRIBUTARY OF FLATHEAD RIVER (FLATHEAD LAKE)

Source Type: SURFACE WATER

Point of Diversion and Means of Diversion:

<u>ID</u>	Govt Lot	Qtr Sec	<u>Sec</u>	Twp	Rge	County
1		NENE	10	23N	19W	LAKE

Period of Diversion: JANUARY 1 TO JANUARY 31	Flow Rate:	0.60 CFS
FEBRUARY 1 TO FEBRUARY 28	Flow Rate:	0.60 CFS
MARCH 1 TO MARCH 31	Flow Rate:	0.70 CFS
APRIL 1 TO APRIL 30	Flow Rate:	0.10 CFS
MAY 1 TO MAY 31	Flow Rate:	2.00 CFS
JUNE 1 TO JUNE 30	Flow Rate:	2.40 CFS
JULY 1 TO JULY 31	Flow Rate:	1.20 CFS
AUGUST 1 TO AUGUST 31	Flow Rate:	1.00 CFS
SEPTEMBER 1 TO SEPTEMBER 30	Flow Rate:	1.00 CFS
OCTOBER 1 TO OCTOBER 31	Flow Rate:	0.60 CFS
NOVEMBER 1 TO NOVEMBER 30	Flow Rate:	0.60 CFS
DECEMBER 1 TO DECEMBER 31	Flow Rate:	0.60 CFS

Diversion Means: INSTREAM **Diversion Type:** PRIMARY

THE POINT OF DIVERSION IS THE ADMINISTRATION POINT.

Period of Use: JANUARY 1 to DECEMBER 31

Place of Use:

<u>ID</u>	Acres Govt Lot	Qtr Sec	<u>Sec</u>	<u>Twp</u>	Rge	County
1			6	23N	18W	LAKE
2			7	23N	18W	LAKE
3			10	23N	19W	LAKE
4			11	23N	19W	LAKE
5			12	23N	19W	LAKE

Remarks:

THE MAP DATA SOURCE FOR PLACE OF USE AND POINT OF DIVERSION FOR THIS WATER RIGHT ARE CONTAINED IN A GIS DATABASE FILE ENTITLED "CSKT-MT WATER RIGHTS COMPACT." THIS FILE MAY BE DOWNLOADED FROM THE MONTANA STATE LIBRARY (NRIS.MT.GOV) OR OBTAINED IN HARDCOPY FORM FROM THE OFFICE OF THE ENGINEER OF THE FLATHEAD RESERVATION WATER MANAGEMENT BOARD.

Remarks:

THIS IS A NONCONSUMPTIVE INSTREAM FLOW WATER RIGHT; THE PURPOSE AND INSTREAM PLACE OF USE CANNOT BE CHANGED.

THE EXERCISE OF THIS WATER RIGHT IS SUBJECT TO THE TERMS AND CONDITIONS OF THE WATER RIGHTS COMPACT ENTERED INTO BY THE CONFEDERATED SALISH AND KOOTENAI TRIBES, THE STATE OF MONTANA, AND THE UNITED STATES OF AMERICA.

THIS RIGHT SHALL PERTAIN TO ALL TRIBUTARIES AND SURFACE WATER SOURCES WITHIN THE WATERSHED AREA UPSTREAM OF THE IDENTIFIED POINT OF DIVERSION FOR THIS RIGHT.

SEE 30052682 MAP EXHIBIT(S) 1.

THIS WATER RIGHT HAS NO ARTIFICIAL MEANS OF DIVERSION OR CONTROL OF WATER THAT CAN BE USED TO CONTROL, MANIPULATE OR OTHERWISE AFFECT THE QUANTITY OF WATER AVAILABLE TO SATISFY THIS RIGHT.

Category: INSTREAM - NATURAL

V1.2022_0309 APPENDIX 10

Page 1 of 2

STATE OF MONTANA DEPARTMENT OF NATURAL RESOURCES AND CONSERVATION

1424 9TH AVENUE P.O.BOX 201601 HELENA, MONTANA 59620-1601

GENERAL ABSTRACT

Water Right Number: 76LJ 30052683 COMPACT

Version: 1 -- ORIGINAL RIGHT

Version Status:

Owners: USA (DEPT OF INTERIOR BUREAU OF INDIAN AFF)

IN TRUST FOR CONFEDERATED SALISH & KOOTENAI

TRIBES

OF MONTANA

911 NE 11TH AVENUE PORTLAND, OR 97232-4169

ALL COMMUNICATION SHALL BE COPIED TO THE CSKT TRIBAL CHAIRMAN AS THE

BENEFICIAL OWNER AT PO BOX 278, PABLO, MT 59855-0278.

Priority Date: TIME IMMEMORIAL
Purpose (use): FISH AND WILDLIFE

Maximum Flow Rate: 6.70 CFS

THE MEASUREMENT POINT FOR THIS WATER RIGHT SHALL BE WITHIN STATION CREEK (NWNW SEC 11 T23N R19W) (LAT 47° 45' 40.16" N LONG 114°

0' 3.38" W).

Maximum Volume:

Source Name: STATION CREEK

Source Type: SURFACE WATER

Point of Diversion and Means of Diversion:

<u>ID</u>	Govt Lot	Qtr Sec	<u>Sec</u>	Twp	Rge	County
1		NWNW	11	23N	19W	LAKE

Period of Diversion: JANUARY 1 TO JANUARY 31	Flow Rate:	1.00 CFS
FEBRUARY 1 TO FEBRUARY 28	Flow Rate:	0.90 CFS
MARCH 1 TO MARCH 31	Flow Rate:	1.20 CFS
APRIL 1 TO APRIL 30	Flow Rate:	1.80 CFS
MAY 1 TO MAY 31	Flow Rate:	5.30 CFS
JUNE 1 TO JUNE 30	Flow Rate:	6.70 CFS
JULY 1 TO JULY 31	Flow Rate:	2.30 CFS
AUGUST 1 TO AUGUST 31	Flow Rate:	1.70 CFS
SEPTEMBER 1 TO SEPTEMBER 30	Flow Rate:	1.60 CFS
OCTOBER 1 TO OCTOBER 31	Flow Rate:	1.00 CFS
NOVEMBER 1 TO NOVEMBER 30	Flow Rate:	1.10 CFS
DECEMBER 1 TO DECEMBER 31	Flow Rate:	1.00 CFS

Diversion Means: INSTREAM **Diversion Type:** PRIMARY

THE POINT OF DIVERSION IS THE ADMINISTRATION POINT.

Period of Use: JANUARY 1 to DECEMBER 31

Place of Use:

<u>ID</u>	Acres Govt Lot	<u>Qtr Sec</u>	<u>Sec</u>	<u>Twp</u>	<u>Rge</u>	County
1			7	23N	18W	LAKE
2			8	23N	18W	LAKE
3			11	23N	19W	LAKE
4			12	23N	19W	LAKE

Remarks:

THE MAP DATA SOURCE FOR PLACE OF USE AND POINT OF DIVERSION FOR THIS WATER RIGHT ARE CONTAINED IN A GIS DATABASE FILE ENTITLED "CSKT-MT WATER RIGHTS COMPACT." THIS FILE MAY BE DOWNLOADED FROM THE MONTANA STATE LIBRARY (NRIS.MT.GOV) OR OBTAINED IN HARDCOPY FORM FROM THE OFFICE OF THE ENGINEER OF THE FLATHEAD RESERVATION WATER MANAGEMENT BOARD.

THIS RIGHT SHALL PERTAIN TO ALL TRIBUTARIES AND SURFACE WATER SOURCES WITHIN THE WATERSHED AREA UPSTREAM OF THE IDENTIFIED POINT OF DIVERSION FOR THIS RIGHT.

Page 2 of 2

Remarks:

THE EXERCISE OF THIS WATER RIGHT IS SUBJECT TO THE TERMS AND CONDITIONS OF THE WATER RIGHTS COMPACT ENTERED INTO BY THE CONFEDERATED SALISH AND KOOTENAI TRIBES, THE STATE OF MONTANA, AND THE UNITED STATES OF AMERICA.

SEE 30052683 MAP EXHIBIT(S) 1.

THIS WATER RIGHT HAS NO ARTIFICIAL MEANS OF DIVERSION OR CONTROL OF WATER THAT CAN BE USED TO CONTROL, MANIPULATE OR OTHERWISE AFFECT THE QUANTITY OF WATER AVAILABLE TO SATISFY THIS RIGHT.

THIS IS A NONCONSUMPTIVE INSTREAM FLOW WATER RIGHT; THE PURPOSE AND INSTREAM PLACE OF USE CANNOT BE CHANGED.

1424 9TH AVENUE P.O.BOX 201601 HELENA, MONTANA 59620-1601

GENERAL ABSTRACT

Water Right Number: 76LJ 30052684 COMPACT

Version: 1 -- ORIGINAL RIGHT

Version Status:

Owners: USA (DEPT OF INTERIOR BUREAU OF INDIAN AFF)

IN TRUST FOR CONFEDERATED SALISH & KOOTENAI

TRIBES

OF MONTANA

911 NE 11TH AVENUE PORTLAND, OR 97232-4169

ALL COMMUNICATION SHALL BE COPIED TO THE CSKT TRIBAL CHAIRMAN AS THE

BENEFICIAL OWNER AT PO BOX 278, PABLO, MT 59855-0278.

Priority Date: TIME IMMEMORIAL
Purpose (use): FISH AND WILDLIFE

Maximum Flow Rate: 13.30 CFS

THE MEASUREMENT POINT FOR THIS WATER RIGHT SHALL BE WITHIN

SKIDOO CREEK (NESW SEC 22 T23N R19W) (LAT 47° 44' 21.96" N LONG 114° 1'

1.93" W).

Maximum Volume:

Source Name: SKIDOO CREEK

Source Type: SURFACE WATER

Point of Diversion and Means of Diversion:

<u>ID</u>	Govt Lot	Qtr Sec	<u>Sec</u>	<u>Twp</u>	Rge	County
1		NESW	22	23N	19W	LAKE

Period of Diversion: JANUARY 1 TO JANUARY 31 1.90 CFS Flow Rate: FEBRUARY 1 TO FEBRUARY 28 Flow Rate: 1.90 CFS MARCH 1 TO MARCH 31 Flow Rate: 2.30 CFS APRIL 1 TO APRIL 30 Flow Rate: 3.60 CFS MAY 1 TO MAY 31 10.70 CFS Flow Rate: JUNE 1 TO JUNE 30 Flow Rate: 13.30 CFS JULY 1 TO JULY 31 Flow Rate: 4.70 CFS **AUGUST 1 TO AUGUST 31** Flow Rate: 3.40 CFS SEPTEMBER 1 TO SEPTEMBER 30 Flow Rate: 3.30 CFS OCTOBER 1 TO OCTOBER 31 Flow Rate: 2.10 CFS **NOVEMBER 1 TO NOVEMBER 30** Flow Rate: 2.30 CFS

Diversion Means: INSTREAM **Diversion Type:** PRIMARY

THE POINT OF DIVERSION IS THE ADMINISTRATION POINT.

Flow Rate:

2.00 CFS

Period of Use: JANUARY 1 to DECEMBER 31

Place of Use:

$\overline{\mathbf{D}}$	Acres Govt Lot	Qtr Sec	<u>Sec</u>	<u>Twp</u>	Rge	County
1			22	23N	19W	LAKE
2			23	23N	19W	LAKE
3			24	23N	19W	LAKE

DECEMBER 1 TO DECEMBER 31

Remarks:

THE MAP DATA SOURCE FOR PLACE OF USE AND POINT OF DIVERSION FOR THIS WATER RIGHT ARE CONTAINED IN A GIS DATABASE FILE ENTITLED "CSKT-MT WATER RIGHTS COMPACT." THIS FILE MAY BE DOWNLOADED FROM THE MONTANA STATE LIBRARY (NRIS.MT.GOV) OR OBTAINED IN HARDCOPY FORM FROM THE OFFICE OF THE ENGINEER OF THE FLATHEAD RESERVATION WATER MANAGEMENT BOARD.

THIS WATER RIGHT HAS NO ARTIFICIAL MEANS OF DIVERSION OR CONTROL OF WATER THAT CAN BE USED TO CONTROL, MANIPULATE OR OTHERWISE AFFECT THE QUANTITY OF WATER AVAILABLE TO SATISFY THIS RIGHT.

Page 2 of 2

Remarks:

THE EXERCISE OF THIS WATER RIGHT IS SUBJECT TO THE TERMS AND CONDITIONS OF THE WATER RIGHTS COMPACT ENTERED INTO BY THE CONFEDERATED SALISH AND KOOTENAI TRIBES, THE STATE OF MONTANA, AND THE UNITED STATES OF AMERICA.

THIS RIGHT SHALL PERTAIN TO ALL TRIBUTARIES AND SURFACE WATER SOURCES WITHIN THE WATERSHED AREA UPSTREAM OF THE IDENTIFIED POINT OF DIVERSION FOR THIS RIGHT.

THIS IS A NONCONSUMPTIVE INSTREAM FLOW WATER RIGHT; THE PURPOSE AND INSTREAM PLACE OF USE CANNOT BE CHANGED.

SEE 30052684 MAP EXHIBIT(S) 1.

1424 9TH AVENUE P.O.BOX 201601 HELENA, MONTANA 59620-1601

GENERAL ABSTRACT

Water Right Number: 76LJ 30052685 COMPACT

Version: 1 -- ORIGINAL RIGHT

Version Status:

USA (DEPT OF INTERIOR BUREAU OF INDIAN AFF) **Owners:**

IN TRUST FOR CONFEDERATED SALISH & KOOTENAI

TRIBES

OF MONTANA

911 NE 11TH AVENUE PORTLAND, OR 97232-4169

ALL COMMUNICATION SHALL BE COPIED TO THE CSKT TRIBAL CHAIRMAN AS THE

BENEFICIAL OWNER AT PO BOX 278, PABLO, MT 59855-0278.

Priority Date: TIME IMMEMORIAL Purpose (use): FISH AND WILDLIFE

Maximum Flow Rate: 2.50 CFS

> THE MEASUREMENT POINT FOR THIS WATER RIGHT SHALL BE WITHIN HOLMES CREEK (SWSE SEC 22 T23N R19W) (LAT 47° 44' 4.37" N LONG 114° 1'

1.15" W).

Maximum Volume:

Source Name: HOLMES CREEK

> SURFACE WATER **Source Type:**

Point of Diversion and Means of Diversion:

<u>ID</u>	Govt Lot	Qtr Sec	<u>Sec</u>	<u>Twp</u>	Rge	County
1		SWSE	22	23N	19W	LAKE

Period of Diversion: JANUARY 1 TO JANUARY 31 0.40 CFS Flow Rate: FEBRUARY 1 TO FEBRUARY 28 Flow Rate: 0.30 CFS MARCH 1 TO MARCH 31 Flow Rate: 0.40 CFS APRIL 1 TO APRIL 30 Flow Rate: 0.70 CFS MAY 1 TO MAY 31 Flow Rate: 2.00 CFS JUNE 1 TO JUNE 30 Flow Rate: 2.50 CFS JULY 1 TO JULY 31 Flow Rate: 0.90 CFS **AUGUST 1 TO AUGUST 31** Flow Rate: 0.60 CFS SEPTEMBER 1 TO SEPTEMBER 30 Flow Rate: 0.60 CFS OCTOBER 1 TO OCTOBER 31 Flow Rate: 0.40 CFS **NOVEMBER 1 TO NOVEMBER 30** Flow Rate: 0.40 CFS **DECEMBER 1 TO DECEMBER 31** Flow Rate: 0.40 CFS

Diversion Means: INSTREAM Diversion Type: PRIMARY

THE POINT OF DIVERSION IS THE ADMINISTRATION POINT.

Period of Use: JANUARY 1 to DECEMBER 31

Place of Use:

<u>ID</u>	Acres	Govt Lot	<u>Qtr Sec</u>	<u>Sec</u>	<u>Twp</u>	<u>Rge</u>	County
1				22	23N	19W	LAKE
2				25	23N	19W	LAKE
3				26	23N	19W	LAKE
4				27	23N	19W	LAKE

Remarks:

THE MAP DATA SOURCE FOR PLACE OF USE AND POINT OF DIVERSION FOR THIS WATER RIGHT ARE CONTAINED IN A GIS DATABASE FILE ENTITLED "CSKT-MT WATER RIGHTS COMPACT." THIS FILE MAY BE DOWNLOADED FROM THE MONTANA STATE LIBRARY (NRIS.MT.GOV) OR OBTAINED IN HARDCOPY FORM FROM THE OFFICE OF THE ENGINEER OF THE FLATHEAD RESERVATION WATER MANAGEMENT BOARD.

THIS WATER RIGHT HAS NO ARTIFICIAL MEANS OF DIVERSION OR CONTROL OF WATER THAT CAN BE USED TO CONTROL, MANIPULATE OR OTHERWISE AFFECT THE QUANTITY OF WATER AVAILABLE TO SATISFY THIS RIGHT.

PROPOSED.V1.2015

Page 2 of 2

Remarks:

THE EXERCISE OF THIS WATER RIGHT IS SUBJECT TO THE TERMS AND CONDITIONS OF THE WATER RIGHTS COMPACT ENTERED INTO BY THE CONFEDERATED SALISH AND KOOTENAI TRIBES, THE STATE OF MONTANA, AND THE UNITED STATES OF AMERICA.

THIS IS A NONCONSUMPTIVE INSTREAM FLOW WATER RIGHT; THE PURPOSE AND INSTREAM PLACE OF USE CANNOT BE CHANGED.

THIS RIGHT SHALL PERTAIN TO ALL TRIBUTARIES AND SURFACE WATER SOURCES WITHIN THE WATERSHED AREA UPSTREAM OF THE IDENTIFIED POINT OF DIVERSION FOR THIS RIGHT.

SEE 30052685 MAP EXHIBIT(S) 1.

Page 1 of 2

STATE OF MONTANA DEPARTMENT OF NATURAL RESOURCES AND CONSERVATION

1424 9TH AVENUE P.O.BOX 201601 HELENA, MONTANA 59620-1601

GENERAL ABSTRACT

Water Right Number: 76LJ 30052686 COMPACT

Version: 1 -- ORIGINAL RIGHT

Version Status:

Owners: USA (DEPT OF INTERIOR BUREAU OF INDIAN AFF)

IN TRUST FOR CONFEDERATED SALISH & KOOTENAI

TRIBES

OF MONTANA

911 NE 11TH AVENUE PORTLAND, OR 97232-4169

ALL COMMUNICATION SHALL BE COPIED TO THE CSKT TRIBAL CHAIRMAN AS THE

BENEFICIAL OWNER AT PO BOX 278, PABLO, MT 59855-0278.

Priority Date: TIME IMMEMORIAL
Purpose (use): FISH AND WILDLIFE

Maximum Flow Rate: 49.80 CFS

THE MEASUREMENT POINT FOR THIS WATER RIGHT SHALL BE WITHIN HELLROARING CREEK (NESW SEC 34 T23N R19W) (LAT 47° 42' 32.16" N LONG

114° 1' 11.23" W).

Maximum Volume:

Source Name: HELLROARING CREEK
Source Type: SURFACE WATER

Point of Diversion and Means of Diversion:

 ID
 Govt Lot
 Qtr Sec
 Sec
 Twp
 Rge
 County

 1
 NESW
 34
 23N
 19W
 LAKE

Period of Diversion: JANUARY 1 TO JANUARY 31 Flow Rate: 7.20 CFS
FEBRUARY 1 TO FEBRUARY 28 Flow Rate: 7.00 CFS

MARCH 1 TO MARCH 31 Flow Rate: 8.70 CFS APRIL 1 TO APRIL 30 Flow Rate: 13.60 CFS MAY 1 TO MAY 31 Flow Rate: 40.00 CFS JUNE 1 TO JUNE 30 Flow Rate: 49.80 CFS JULY 1 TO JULY 31 Flow Rate: 17.60 CFS AUGUST 1 TO AUGUST 31 Flow Rate: 12.80 CFS SEPTEMBER 1 TO SEPTEMBER 30 Flow Rate: 12.20 CFS OCTOBER 1 TO OCTOBER 31 Flow Rate: 7.80 CFS

NOVEMBER 1 TO NOVEMBER 30 Flow Rate: 8.60 CFS
DECEMBER 1 TO DECEMBER 31 Flow Rate: 7.60 CFS

Diversion Means: INSTREAM **Diversion Type:** PRIMARY

THE POINT OF DIVERSION IS THE ADMINISTRATION POINT.

Period of Use: JANUARY 1 to DECEMBER 31

Place of Use:

$\underline{\mathbf{ID}}$	Acres Govt Lot	Qtr Sec	<u>Sec</u>	<u>Twp</u>	Rge	County
1			6	22N	18W	LAKE
2			1	22N	19W	LAKE
3			34	23N	19W	LAKE
4			35	23N	19W	LAKE
5			36	23N	19W	LAKE

Remarks:

THE MAP DATA SOURCE FOR PLACE OF USE AND POINT OF DIVERSION FOR THIS WATER RIGHT ARE CONTAINED IN A GIS DATABASE FILE ENTITLED "CSKT-MT WATER RIGHTS COMPACT." THIS FILE MAY BE DOWNLOADED FROM THE MONTANA STATE LIBRARY (NRIS.MT.GOV) OR OBTAINED IN HARDCOPY FORM FROM THE OFFICE OF THE ENGINEER OF THE FLATHEAD RESERVATION WATER MANAGEMENT BOARD.

Page 2 of 2

Remarks:

THE EXERCISE OF THIS WATER RIGHT IS SUBJECT TO THE TERMS AND CONDITIONS OF THE WATER RIGHTS COMPACT ENTERED INTO BY THE CONFEDERATED SALISH AND KOOTENAI TRIBES, THE STATE OF MONTANA, AND THE UNITED STATES OF AMERICA.

SEE 30052686 MAP EXHIBIT(S) 1.

THIS WATER RIGHT HAS NO ARTIFICIAL MEANS OF DIVERSION OR CONTROL OF WATER THAT CAN BE USED TO CONTROL, MANIPULATE OR OTHERWISE AFFECT THE QUANTITY OF WATER AVAILABLE TO SATISFY THIS RIGHT.

THIS RIGHT SHALL PERTAIN TO ALL TRIBUTARIES AND SURFACE WATER SOURCES WITHIN THE WATERSHED AREA UPSTREAM OF THE IDENTIFIED POINT OF DIVERSION FOR THIS RIGHT.

THIS IS A NONCONSUMPTIVE INSTREAM FLOW WATER RIGHT; THE PURPOSE AND INSTREAM PLACE OF USE CANNOT BE CHANGED.

1424 9TH AVENUE P.O.BOX 201601 HELENA, MONTANA 59620-1601

GENERAL ABSTRACT

Water Right Number: 76LJ 30052687 COMPACT

Version: 1 -- ORIGINAL RIGHT

Version Status:

Owners: USA (DEPT OF INTERIOR BUREAU OF INDIAN AFF)

IN TRUST FOR CONFEDERATED SALISH & KOOTENAI

TRIBES

OF MONTANA

911 NE 11TH AVENUE PORTLAND, OR 97232-4169

ALL COMMUNICATION SHALL BE COPIED TO THE CSKT TRIBAL CHAIRMAN AS THE

BENEFICIAL OWNER AT PO BOX 278, PABLO, MT 59855-0278.

Priority Date: TIME IMMEMORIAL
Purpose (use): FISH AND WILDLIFE

Maximum Flow Rate: 6.80 CFS

THE MEASUREMENT POINT FOR THIS WATER RIGHT SHALL BE WITHIN

CENTIPEDE CREEK (SESW SEC 4 T22N R19W) (LAT 47° 41' 24.28" N LONG 114°

2' 33.65" W).

Maximum Volume:

Source Name: CENTIPEDE CREEK
Source Type: SURFACE WATER

Point of Diversion and Means of Diversion:

<u>ID</u> <u>Govt Lot</u> <u>Qtr Sec</u> <u>Sec</u> <u>Twp</u> <u>Rge</u> <u>County</u> 1 SESW 4 22N 19W LAKE

Period of Diversion: JANUARY 1 TO JANUARY 31 Flow Rate: 0.80 CFS

FEBRUARY 1 TO FEBRUARY 28 Flow Rate: 0.80 CFS MARCH 1 TO MARCH 31 Flow Rate: 1.00 CFS APRIL 1 TO APRIL 30 2.10 CFS Flow Rate: MAY 1 TO MAY 31 Flow Rate: 5.40 CFS JUNE 1 TO JUNE 30 Flow Rate: 6.80 CFS JULY 1 TO JULY 31 Flow Rate: 2.30 CFS **AUGUST 1 TO AUGUST 31** Flow Rate: 1.70 CFS SEPTEMBER 1 TO SEPTEMBER 30 Flow Rate: 1.60 CFS OCTOBER 1 TO OCTOBER 31 Flow Rate: 0.90 CFS **NOVEMBER 1 TO NOVEMBER 30** Flow Rate: 1.00 CFS **DECEMBER 1 TO DECEMBER 31** Flow Rate: 0.90 CFS

Diversion Means: INSTREAM **Diversion Type:** PRIMARY

THE POINT OF DIVERSION IS THE ADMINISTRATION POINT.

Period of Use: JANUARY 1 to DECEMBER 31

Place of Use:

$\overline{\mathbf{D}}$	Acres Govt Lot	Qtr Sec	<u>Sec</u>	Twp	Rge	County
1			2	22N	19W	LAKE
2			3	22N	19W	LAKE
3			4	22N	19W	LAKE

Remarks:

THE MAP DATA SOURCE FOR PLACE OF USE AND POINT OF DIVERSION FOR THIS WATER RIGHT ARE CONTAINED IN A GIS DATABASE FILE ENTITLED "CSKT-MT WATER RIGHTS COMPACT." THIS FILE MAY BE DOWNLOADED FROM THE MONTANA STATE LIBRARY (NRIS.MT.GOV) OR OBTAINED IN HARDCOPY FORM FROM THE OFFICE OF THE ENGINEER OF THE FLATHEAD RESERVATION WATER MANAGEMENT BOARD.

THIS RIGHT SHALL PERTAIN TO ALL TRIBUTARIES AND SURFACE WATER SOURCES WITHIN THE WATERSHED AREA UPSTREAM OF THE IDENTIFIED POINT OF DIVERSION FOR THIS RIGHT.

Page 2 of 2

Remarks:

THIS WATER RIGHT HAS NO ARTIFICIAL MEANS OF DIVERSION OR CONTROL OF WATER THAT CAN BE USED TO CONTROL, MANIPULATE OR OTHERWISE AFFECT THE QUANTITY OF WATER AVAILABLE TO SATISFY THIS RIGHT.

THIS IS A NONCONSUMPTIVE INSTREAM FLOW WATER RIGHT; THE PURPOSE AND INSTREAM PLACE OF USE CANNOT BE CHANGED.

SEE 30052687 MAP EXHIBIT(S) 1.

THE EXERCISE OF THIS WATER RIGHT IS SUBJECT TO THE TERMS AND CONDITIONS OF THE WATER RIGHTS COMPACT ENTERED INTO BY THE CONFEDERATED SALISH AND KOOTENAI TRIBES, THE STATE OF MONTANA, AND THE UNITED STATES OF AMERICA.

1424 9TH AVENUE P.O.BOX 201601 HELENA, MONTANA 59620-1601

GENERAL ABSTRACT

Water Right Number: 76L 30052688 COMPACT

Version: 1 -- ORIGINAL RIGHT

Version Status:

Owners: USA (DEPT OF INTERIOR BUREAU OF INDIAN AFF)

IN TRUST FOR CONFEDERATED SALISH & KOOTENAI

TRIBES

OF MONTANA

911 NE 11TH AVENUE PORTLAND, OR 97232-4169

ALL COMMUNICATION SHALL BE COPIED TO THE CSKT TRIBAL CHAIRMAN AS THE

BENEFICIAL OWNER AT PO BOX 278, PABLO, MT 59855-0278.

Priority Date: TIME IMMEMORIAL
Purpose (use): FISH AND WILDLIFE

Maximum Flow Rate: 35.00 CFS

THE MEASUREMENT POINT FOR THIS WATER RIGHT SHALL BE WITHIN

BISSON CREEK (NENW SEC 16 T22N R19W) (LAT 47° 40' 16.91" N LONG 114° 2'

20.08" W).

Maximum Volume:

Source Name: BISSON CREEK

Source Type: SURFACE WATER

Point of Diversion and Means of Diversion:

<u>ID</u>	Govt Lot	Qtr Sec	<u>Sec</u>	Twp	Rge	County
1		NENW	16	22N	19W	LAKE

Period of Diversion: JANUARY 1 TO JANUARY 31	Flow Rate:	4.40 CFS
FEBRUARY 1 TO FEBRUARY 28	Flow Rate:	4.20 CFS
MARCH 1 TO MARCH 31	Flow Rate:	5.40 CFS
APRIL 1 TO APRIL 30	Flow Rate:	11.00 CFS
MAY 1 TO MAY 31	Flow Rate:	28.10 CFS
JUNE 1 TO JUNE 30	Flow Rate:	35.00 CFS
JULY 1 TO JULY 31	Flow Rate:	12.00 CFS
AUGUST 1 TO AUGUST 31	Flow Rate:	8.90 CFS
SEPTEMBER 1 TO SEPTEMBER 30	Flow Rate:	8.20 CFS
OCTOBER 1 TO OCTOBER 31	Flow Rate:	4.80 CFS
NOVEMBER 1 TO NOVEMBER 30	Flow Rate:	5.30 CFS

Diversion Means: INSTREAM
Diversion Type: PRIMARY

THE POINT OF DIVERSION IS THE ADMINISTRATION POINT.

Flow Rate:

4.70 CFS

Period of Use: JANUARY 1 to DECEMBER 31

Place of Use:

<u>ID</u>	Acres Govt Lot	Qtr Sec	<u>Sec</u>	<u>Twp</u>	Rge	County
1			10	22N	19W	LAKE
2			11	22N	19W	LAKE
3			12	22N	19W	LAKE
4			15	22N	19W	LAKE
5			16	22N	19W	LAKE

DECEMBER 1 TO DECEMBER 31

Remarks:

THE MAP DATA SOURCE FOR PLACE OF USE AND POINT OF DIVERSION FOR THIS WATER RIGHT ARE CONTAINED IN A GIS DATABASE FILE ENTITLED "CSKT-MT WATER RIGHTS COMPACT." THIS FILE MAY BE DOWNLOADED FROM THE MONTANA STATE LIBRARY (NRIS.MT.GOV) OR OBTAINED IN HARDCOPY FORM FROM THE OFFICE OF THE ENGINEER OF THE FLATHEAD RESERVATION WATER MANAGEMENT BOARD.

Page 2 of 2

Remarks:

THE EXERCISE OF THIS WATER RIGHT IS SUBJECT TO THE TERMS AND CONDITIONS OF THE WATER RIGHTS COMPACT ENTERED INTO BY THE CONFEDERATED SALISH AND KOOTENAI TRIBES, THE STATE OF MONTANA, AND THE UNITED STATES OF AMERICA.

THIS IS A NONCONSUMPTIVE INSTREAM FLOW WATER RIGHT; THE PURPOSE AND INSTREAM PLACE OF USE CANNOT BE CHANGED.

SEE 30052688 MAP EXHIBIT(S) 1.

THIS RIGHT SHALL PERTAIN TO ALL TRIBUTARIES AND SURFACE WATER SOURCES WITHIN THE WATERSHED AREA UPSTREAM OF THE IDENTIFIED POINT OF DIVERSION FOR THIS RIGHT.

THIS WATER RIGHT HAS NO ARTIFICIAL MEANS OF DIVERSION OR CONTROL OF WATER THAT CAN BE USED TO CONTROL, MANIPULATE OR OTHERWISE AFFECT THE QUANTITY OF WATER AVAILABLE TO SATISFY THIS RIGHT.

1424 9TH AVENUE P.O.BOX 201601 HELENA, MONTANA 59620-1601

GENERAL ABSTRACT

Water Right Number: 76L 30052689 COMPACT

Version: 1 -- ORIGINAL RIGHT

Version Status:

Owners: USA (DEPT OF INTERIOR BUREAU OF INDIAN AFF)

IN TRUST FOR CONFEDERATED SALISH & KOOTENAI

TRIBES

OF MONTANA

911 NE 11TH AVENUE PORTLAND, OR 97232-4169

ALL COMMUNICATION SHALL BE COPIED TO THE CSKT TRIBAL CHAIRMAN AS THE

BENEFICIAL OWNER AT PO BOX 278, PABLO, MT 59855-0278.

Priority Date: TIME IMMEMORIAL
Purpose (use): FISH AND WILDLIFE

Maximum Flow Rate: 5.50 CFS

THE MEASUREMENT POINT FOR THIS WATER RIGHT SHALL BE WITHIN DUBAY CREEK (SWNE SEC 16 T22N R19W) (LAT 47° 40′ 2.67" N LONG 114° 2′ 8.05" W).

Maximum Volume:

Source Name: DUBAY CREEK

Source Type: SURFACE WATER

Point of Diversion and Means of Diversion:

<u>ID</u>	Govt Lot	Qtr Sec	<u>Sec</u>	<u>Twp</u>	Rge	County
1		SWNE	16	22N	19W	LAKE

Period of Diversion: JANUARY 1 TO JANUARY 31	Flow Rate:	0.70 CFS
FEBRUARY 1 TO FEBRUARY 28	Flow Rate:	0.70 CFS
MARCH 1 TO MARCH 31	Flow Rate:	0.80 CFS
APRIL 1 TO APRIL 30	Flow Rate:	1.70 CFS
MAY 1 TO MAY 31	Flow Rate:	4.40 CFS
JUNE 1 TO JUNE 30	Flow Rate:	5.50 CFS
JULY 1 TO JULY 31	Flow Rate:	1.90 CFS
AUGUST 1 TO AUGUST 31	Flow Rate:	1.40 CFS
SEPTEMBER 1 TO SEPTEMBER 30	Flow Rate:	1.30 CFS
OCTOBER 1 TO OCTOBER 31	Flow Rate:	0.70 CFS
NOVEMBER 1 TO NOVEMBER 30	Flow Rate:	0.80 CFS
DECEMBER 1 TO DECEMBER 31	Flow Rate:	0.70 CFS

Diversion Means: INSTREAM **Diversion Type:** PRIMARY

THE POINT OF DIVERSION IS THE ADMINISTRATION POINT.

Period of Use: JANUARY 1 to DECEMBER 31

Place of Use:

<u>ID</u>	Acres Govt Lot	Qtr Sec	<u>Sec</u>	<u>Twp</u>	Rge	County
1			13	22N	19W	LAKE
2			14	22N	19W	LAKE
3			15	22N	19W	LAKE
4			16	22N	19W	LAKE
5			24	22N	19W	LAKE

Remarks:

THE MAP DATA SOURCE FOR PLACE OF USE AND POINT OF DIVERSION FOR THIS WATER RIGHT ARE CONTAINED IN A GIS DATABASE FILE ENTITLED "CSKT-MT WATER RIGHTS COMPACT." THIS FILE MAY BE DOWNLOADED FROM THE MONTANA STATE LIBRARY (NRIS.MT.GOV) OR OBTAINED IN HARDCOPY FORM FROM THE OFFICE OF THE ENGINEER OF THE FLATHEAD RESERVATION WATER MANAGEMENT BOARD.

SEE 30052689 MAP EXHIBIT(S) 1.

Page 2 of 2

Remarks:

THIS RIGHT SHALL PERTAIN TO ALL TRIBUTARIES AND SURFACE WATER SOURCES WITHIN THE WATERSHED AREA UPSTREAM OF THE IDENTIFIED POINT OF DIVERSION FOR THIS RIGHT.

THE EXERCISE OF THIS WATER RIGHT IS SUBJECT TO THE TERMS AND CONDITIONS OF THE WATER RIGHTS COMPACT ENTERED INTO BY THE CONFEDERATED SALISH AND KOOTENAI TRIBES, THE STATE OF MONTANA, AND THE UNITED STATES OF AMERICA.

THIS WATER RIGHT HAS NO ARTIFICIAL MEANS OF DIVERSION OR CONTROL OF WATER THAT CAN BE USED TO CONTROL, MANIPULATE OR OTHERWISE AFFECT THE QUANTITY OF WATER AVAILABLE TO SATISFY THIS RIGHT.

THIS IS A NONCONSUMPTIVE INSTREAM FLOW WATER RIGHT; THE PURPOSE AND INSTREAM PLACE OF USE CANNOT BE CHANGED.

1424 9TH AVENUE P.O.BOX 201601 HELENA, MONTANA 59620-1601

GENERAL ABSTRACT

Water Right Number: 76L 30052690 COMPACT

Version: 1 -- ORIGINAL RIGHT

Version Status:

Owners: USA (DEPT OF INTERIOR BUREAU OF INDIAN AFF)

IN TRUST FOR CONFEDERATED SALISH & KOOTENAI

TRIBES

OF MONTANA

911 NE 11TH AVENUE PORTLAND, OR 97232-4169

ALL COMMUNICATION SHALL BE COPIED TO THE CSKT TRIBAL CHAIRMAN AS THE

BENEFICIAL OWNER AT PO BOX 278, PABLO, MT 59855-0278.

Priority Date: TIME IMMEMORIAL
Purpose (use): FISH AND WILDLIFE

Maximum Flow Rate: 1.90 CFS

THE MEASUREMENT POINT FOR THIS WATER RIGHT SHALL BE WITHIN MINESINGER CREEK (NESE SEC 16 T22N R19W) (LAT 47° 39' 56.72" N LONG

114° 1' 57.58" W).

Maximum Volume:

Source Name: MINESINGER CREEK
Source Type: SURFACE WATER

Point of Diversion and Means of Diversion:

 ID
 Govt Lot
 Qtr Sec
 Sec
 Twp
 Rge
 County

 1
 NESE
 16
 22N
 19W
 LAKE

Period of Diversion: JANUARY 1 TO JANUARY 31 Flow Rate: 0.20 CFS

FEBRUARY 1 TO FEBRUARY 28 Flow Rate: 0.20 CFS MARCH 1 TO MARCH 31 Flow Rate: 0.30 CFS APRIL 1 TO APRIL 30 0.60 CFS Flow Rate: MAY 1 TO MAY 31 Flow Rate: 1.50 CFS JUNE 1 TO JUNE 30 Flow Rate: 1.90 CFS JULY 1 TO JULY 31 Flow Rate: 0.70 CFS **AUGUST 1 TO AUGUST 31** Flow Rate: 0.50 CFS SEPTEMBER 1 TO SEPTEMBER 30 Flow Rate: 0.40 CFS OCTOBER 1 TO OCTOBER 31 Flow Rate: 0.30 CFS **NOVEMBER 1 TO NOVEMBER 30** Flow Rate: 0.30 CFS **DECEMBER 1 TO DECEMBER 31** Flow Rate: 0.20 CFS

Diversion Means: INSTREAM **Diversion Type:** PRIMARY

THE POINT OF DIVERSION IS THE ADMINISTRATION POINT.

Period of Use: JANUARY 1 to DECEMBER 31

Place of Use:

$\overline{\mathbf{D}}$	Acres Govt Lot	Qtr Sec Sec	Twp	Rge	County
1		14	22N	19W	LAKE
2		15	22N	19W	LAKE
3		16	22N	19W	LAKE

Remarks:

THE MAP DATA SOURCE FOR PLACE OF USE AND POINT OF DIVERSION FOR THIS WATER RIGHT ARE CONTAINED IN A GIS DATABASE FILE ENTITLED "CSKT-MT WATER RIGHTS COMPACT." THIS FILE MAY BE DOWNLOADED FROM THE MONTANA STATE LIBRARY (NRIS.MT.GOV) OR OBTAINED IN HARDCOPY FORM FROM THE OFFICE OF THE ENGINEER OF THE FLATHEAD RESERVATION WATER MANAGEMENT BOARD.

THIS RIGHT SHALL PERTAIN TO ALL TRIBUTARIES AND SURFACE WATER SOURCES WITHIN THE WATERSHED AREA UPSTREAM OF THE IDENTIFIED POINT OF DIVERSION FOR THIS RIGHT.

Page 2 of 2

Remarks:

THIS IS A NONCONSUMPTIVE INSTREAM FLOW WATER RIGHT; THE PURPOSE AND INSTREAM PLACE OF USE CANNOT BE CHANGED.

THE EXERCISE OF THIS WATER RIGHT IS SUBJECT TO THE TERMS AND CONDITIONS OF THE WATER RIGHTS COMPACT ENTERED INTO BY THE CONFEDERATED SALISH AND KOOTENAI TRIBES, THE STATE OF MONTANA, AND THE UNITED STATES OF AMERICA.

THIS WATER RIGHT HAS NO ARTIFICIAL MEANS OF DIVERSION OR CONTROL OF WATER THAT CAN BE USED TO CONTROL, MANIPULATE OR OTHERWISE AFFECT THE QUANTITY OF WATER AVAILABLE TO SATISFY THIS RIGHT.

SEE 30052690 MAP EXHIBIT(S) 1.

1424 9TH AVENUE P.O.BOX 201601 HELENA, MONTANA 59620-1601

GENERAL ABSTRACT

Water Right Number: 76L 30052691 COMPACT

Version: 1 -- ORIGINAL RIGHT

Version Status:

Owners: USA (DEPT OF INTERIOR BUREAU OF INDIAN AFF)

IN TRUST FOR CONFEDERATED SALISH & KOOTENAI

TRIBES

OF MONTANA

911 NE 11TH AVENUE PORTLAND, OR 97232-4169

ALL COMMUNICATION SHALL BE COPIED TO THE CSKT TRIBAL CHAIRMAN AS THE

BENEFICIAL OWNER AT PO BOX 278, PABLO, MT 59855-0278.

Priority Date: TIME IMMEMORIAL
Purpose (use): FISH AND WILDLIFE

Maximum Flow Rate: 187.40 CFS

THE MEASUREMENT POINT FOR THIS WATER RIGHT SHALL BE WITHIN BIG CREEK (SWNW SEC 22 T22N R19W) (LAT 47° 39' 19.41" N LONG 114° 1' 39.75"

W).

Maximum Volume:

Source Name: BIG CREEK

Source Type: SURFACE WATER

Point of Diversion and Means of Diversion:

<u>ID</u>	Govt Lot	Qtr Sec	<u>Sec</u>	<u>Twp</u>	Rge	County
1		SWNW	22	22N	19W	LAKE

Period of Diversion: JANUARY 1 TO JANUARY 31 0.90 CFS Flow Rate: FEBRUARY 1 TO FEBRUARY 28 Flow Rate: 0.70 CFS MARCH 1 TO MARCH 31 Flow Rate: 1.60 CFS APRIL 1 TO APRIL 30 5.10 CFS Flow Rate: MAY 1 TO MAY 31 Flow Rate: 108.70 CFS JUNE 1 TO JUNE 30 Flow Rate: 187.40 CFS JULY 1 TO JULY 31 Flow Rate: 11.10 CFS AUGUST 1 TO AUGUST 31 Flow Rate: 4.60 CFS SEPTEMBER 1 TO SEPTEMBER 30 Flow Rate: 3.80 CFS OCTOBER 1 TO OCTOBER 31 Flow Rate: 1.20 CFS **NOVEMBER 1 TO NOVEMBER 30** Flow Rate: 1.50 CFS **DECEMBER 1 TO DECEMBER 31** Flow Rate: 1.10 CFS

Diversion Means: INSTREAM **Diversion Type:** PRIMARY

THE POINT OF DIVERSION IS THE ADMINISTRATION POINT.

Period of Use: JANUARY 1 to DECEMBER 31

Place of Use:

<u>ID</u>	Acres Govt Lot	Qtr Sec	<u>Sec</u>	<u>Twp</u>	Rge	County
1			22	22N	19W	LAKE
2			23	22N	19W	LAKE
3			25	22N	19W	LAKE
4			26	22N	19W	LAKE

Remarks:

THE MAP DATA SOURCE FOR PLACE OF USE AND POINT OF DIVERSION FOR THIS WATER RIGHT ARE CONTAINED IN A GIS DATABASE FILE ENTITLED "CSKT-MT WATER RIGHTS COMPACT." THIS FILE MAY BE DOWNLOADED FROM THE MONTANA STATE LIBRARY (NRIS.MT.GOV) OR OBTAINED IN HARDCOPY FORM FROM THE OFFICE OF THE ENGINEER OF THE FLATHEAD RESERVATION WATER MANAGEMENT BOARD.

SEE 30052691 MAP EXHIBIT(S) 1.

V1.2022_0309 APPENDIX 10 Page 2 of 2

1 ago 2 01 1

Remarks:

THE EXERCISE OF THIS WATER RIGHT IS SUBJECT TO THE TERMS AND CONDITIONS OF THE WATER RIGHTS COMPACT ENTERED INTO BY THE CONFEDERATED SALISH AND KOOTENAI TRIBES, THE STATE OF MONTANA, AND THE UNITED STATES OF AMERICA.

THIS IS A NONCONSUMPTIVE INSTREAM FLOW WATER RIGHT; THE PURPOSE AND INSTREAM PLACE OF USE CANNOT BE CHANGED.

THIS WATER RIGHT HAS NO ARTIFICIAL MEANS OF DIVERSION OR CONTROL OF WATER THAT CAN BE USED TO CONTROL, MANIPULATE OR OTHERWISE AFFECT THE QUANTITY OF WATER AVAILABLE TO SATISFY THIS RIGHT.

THIS RIGHT SHALL PERTAIN TO ALL TRIBUTARIES AND SURFACE WATER SOURCES WITHIN THE WATERSHED AREA UPSTREAM OF THE IDENTIFIED POINT OF DIVERSION FOR THIS RIGHT.

1424 9TH AVENUE P.O.BOX 201601 HELENA, MONTANA 59620-1601

GENERAL ABSTRACT

Water Right Number: 76L 30052692 COMPACT

Version: 1 -- ORIGINAL RIGHT

Version Status:

Owners: USA (DEPT OF INTERIOR BUREAU OF INDIAN AFF)

IN TRUST FOR CONFEDERATED SALISH & KOOTENAI

TRIBES

OF MONTANA

911 NE 11TH AVENUE PORTLAND, OR 97232-4169

ALL COMMUNICATION SHALL BE COPIED TO THE CSKT TRIBAL CHAIRMAN AS THE

BENEFICIAL OWNER AT PO BOX 278, PABLO, MT 59855-0278.

Priority Date: TIME IMMEMORIAL
Purpose (use): FISH AND WILDLIFE

Maximum Flow Rate: 78.40 CFS

THE MEASUREMENT POINT FOR THIS WATER RIGHT SHALL BE WITHIN

POIRIER CREEK (NWSW SEC 27 T22N R19W) (LAT 47° 38' 16.90" N LONG 114° 1'

39.34" W).

Maximum Volume:

Source Name: POIRIER CREEK

Source Type: SURFACE WATER

Point of Diversion and Means of Diversion:

<u>ID</u>	Govt Lot	Qtr Sec	<u>Sec</u>	<u>Twp</u>	Rge	County
1		NWSW	27	22N	19W	LAKE

Period of Diversion: JANUARY 1 TO JANUARY 31 1.10 CFS Flow Rate: FEBRUARY 1 TO FEBRUARY 28 Flow Rate: 1.00 CFS MARCH 1 TO MARCH 31 Flow Rate: 4.30 CFS APRIL 1 TO APRIL 30 Flow Rate: 10.00 CFS MAY 1 TO MAY 31 Flow Rate: 78.40 CFS JUNE 1 TO JUNE 30 Flow Rate: 59.10 CFS JULY 1 TO JULY 31 Flow Rate: 7.00 CFS **AUGUST 1 TO AUGUST 31** Flow Rate: 2.40 CFS SEPTEMBER 1 TO SEPTEMBER 30 Flow Rate: 1.40 CFS OCTOBER 1 TO OCTOBER 31 Flow Rate: 1.30 CFS **NOVEMBER 1 TO NOVEMBER 30** Flow Rate: 1.50 CFS **DECEMBER 1 TO DECEMBER 31** Flow Rate: 1.00 CFS

Diversion Means: INSTREAM **Diversion Type:** PRIMARY

THE POINT OF DIVERSION IS THE ADMINISTRATION POINT.

Period of Use: JANUARY 1 to DECEMBER 31

Place of Use:

<u>ID</u>	Acres Gov	t Lot Qtr Sec	<u>Sec</u>	<u>Twp</u>	Rge	County
1			26	22N	19W	LAKE
2			27	22N	19W	LAKE
3			35	22N	19W	LAKE

Remarks:

THE MAP DATA SOURCE FOR PLACE OF USE AND POINT OF DIVERSION FOR THIS WATER RIGHT ARE CONTAINED IN A GIS DATABASE FILE ENTITLED "CSKT-MT WATER RIGHTS COMPACT." THIS FILE MAY BE DOWNLOADED FROM THE MONTANA STATE LIBRARY (NRIS.MT.GOV) OR OBTAINED IN HARDCOPY FORM FROM THE OFFICE OF THE ENGINEER OF THE FLATHEAD RESERVATION WATER MANAGEMENT BOARD.

THIS WATER RIGHT HAS NO ARTIFICIAL MEANS OF DIVERSION OR CONTROL OF WATER THAT CAN BE USED TO CONTROL, MANIPULATE OR OTHERWISE AFFECT THE QUANTITY OF WATER AVAILABLE TO SATISFY THIS RIGHT.

Page 2 of 2

Remarks:

THIS IS A NONCONSUMPTIVE INSTREAM FLOW WATER RIGHT; THE PURPOSE AND INSTREAM PLACE OF USE CANNOT BE CHANGED.

SEE 30052692 MAP EXHIBIT(S) 1.

THIS RIGHT SHALL PERTAIN TO ALL TRIBUTARIES AND SURFACE WATER SOURCES WITHIN THE WATERSHED AREA UPSTREAM OF THE IDENTIFIED POINT OF DIVERSION FOR THIS RIGHT.

THE EXERCISE OF THIS WATER RIGHT IS SUBJECT TO THE TERMS AND CONDITIONS OF THE WATER RIGHTS COMPACT ENTERED INTO BY THE CONFEDERATED SALISH AND KOOTENAI TRIBES, THE STATE OF MONTANA, AND THE UNITED STATES OF AMERICA.

1424 9TH AVENUE P.O.BOX 201601 HELENA, MONTANA 59620-1601

GENERAL ABSTRACT

Water Right Number: 76L 30052693 COMPACT

Version: 1 -- ORIGINAL RIGHT

Version Status:

Owners: USA (DEPT OF INTERIOR BUREAU OF INDIAN AFF)

IN TRUST FOR CONFEDERATED SALISH & KOOTENAI

TRIBES

OF MONTANA

911 NE 11TH AVENUE PORTLAND, OR 97232-4169

ALL COMMUNICATION SHALL BE COPIED TO THE CSKT TRIBAL CHAIRMAN AS THE

BENEFICIAL OWNER AT PO BOX 278, PABLO, MT 59855-0278.

Priority Date: TIME IMMEMORIAL
Purpose (use): FISH AND WILDLIFE

Maximum Flow Rate: 43.20 CFS

THE MEASUREMENT POINT FOR THIS WATER RIGHT SHALL BE WITHIN NORTH ASHLEY CREEK (SWSE SEC 33 T22N R19W) (LAT 47° 37′ 52.09″ N LONG 114° 2′

3.66" W).

Maximum Volume:

Source Name: ASHLEY CREEK

Source Type: SURFACE WATER

ALSO KNOWN AS NORTH ASHLEY CREEK

THE SOURCE IS A TRIBUTARY OF MUD CREEK.

Point of Diversion and Means of Diversion:

<u>ID</u>	Govt Lot	Qtr Sec	<u>Sec</u>	<u>Twp</u>	Rge	County
1		SWSE	33	22N	19W	LAKE

Period of Diversion: JANUARY 1 TO JANUARY 31 0.60 CFS Flow Rate: FEBRUARY 1 TO FEBRUARY 28 Flow Rate: 0.50 CFS MARCH 1 TO MARCH 31 Flow Rate: 2.40 CFS APRIL 1 TO APRIL 30 Flow Rate: 5.50 CFS MAY 1 TO MAY 31 Flow Rate: 43.20 CFS JUNE 1 TO JUNE 30 Flow Rate: 32.50 CFS JULY 1 TO JULY 31 Flow Rate: 3.90 CFS **AUGUST 1 TO AUGUST 31** Flow Rate: 1.30 CFS SEPTEMBER 1 TO SEPTEMBER 30 Flow Rate: 0.80 CFS OCTOBER 1 TO OCTOBER 31 Flow Rate: 0.70 CFS **NOVEMBER 1 TO NOVEMBER 30** Flow Rate: 0.90 CFS **DECEMBER 1 TO DECEMBER 31** Flow Rate: 0.50 CFS

Diversion Means: INSTREAM **Diversion Type:** PRIMARY

THE POINT OF DIVERSION IS THE ADMINISTRATION POINT.

Period of Use: JANUARY 1 to DECEMBER 31

Place of Use:

<u>ID</u>	<u>Acres</u>	Govt Lot	Qtr Sec	<u>Sec</u>	Twp	Rge	County
1				33	22N	19W	LAKE
2				34	22N	19W	LAKE

Remarks:

THE MAP DATA SOURCE FOR PLACE OF USE AND POINT OF DIVERSION FOR THIS WATER RIGHT ARE CONTAINED IN A GIS DATABASE FILE ENTITLED "CSKT-MT WATER RIGHTS COMPACT." THIS FILE MAY BE DOWNLOADED FROM THE MONTANA STATE LIBRARY (NRIS.MT.GOV) OR OBTAINED IN HARDCOPY FORM FROM THE OFFICE OF THE ENGINEER OF THE FLATHEAD RESERVATION WATER MANAGEMENT BOARD.

THIS RIGHT SHALL PERTAIN TO ALL TRIBUTARIES AND SURFACE WATER SOURCES WITHIN THE WATERSHED AREA UPSTREAM OF THE IDENTIFIED POINT OF DIVERSION FOR THIS RIGHT.

PROPOSED.V1.2015

Page 2 of 2

Remarks:

THIS IS A NONCONSUMPTIVE INSTREAM FLOW WATER RIGHT; THE PURPOSE AND INSTREAM PLACE OF USE CANNOT BE CHANGED.

THE EXERCISE OF THIS WATER RIGHT IS SUBJECT TO THE TERMS AND CONDITIONS OF THE WATER RIGHTS COMPACT ENTERED INTO BY THE CONFEDERATED SALISH AND KOOTENAI TRIBES, THE STATE OF MONTANA, AND THE UNITED STATES OF AMERICA.

SEE 30052693 MAP EXHIBIT(S) 1.

THIS WATER RIGHT HAS NO ARTIFICIAL MEANS OF DIVERSION OR CONTROL OF WATER THAT CAN BE USED TO CONTROL, MANIPULATE OR OTHERWISE AFFECT THE QUANTITY OF WATER AVAILABLE TO SATISFY THIS RIGHT.

Page 1 of 2

STATE OF MONTANA DEPARTMENT OF NATURAL RESOURCES AND CONSERVATION

1424 9TH AVENUE P.O.BOX 201601 HELENA, MONTANA 59620-1601

GENERAL ABSTRACT

Water Right Number: 76L 30052694 COMPACT

Version: 1 -- ORIGINAL RIGHT

Version Status:

Owners: USA (DEPT OF INTERIOR BUREAU OF INDIAN AFF)

IN TRUST FOR CONFEDERATED SALISH & KOOTENAI

TRIBES

OF MONTANA

911 NE 11TH AVENUE PORTLAND, OR 97232-4169

ALL COMMUNICATION SHALL BE COPIED TO THE CSKT TRIBAL CHAIRMAN AS THE

BENEFICIAL OWNER AT PO BOX 278, PABLO, MT 59855-0278.

Priority Date: TIME IMMEMORIAL
Purpose (use): FISH AND WILDLIFE

Maximum Flow Rate: 29.00 CFS

THE MEASUREMENT POINT FOR THIS WATER RIGHT SHALL BE WITHIN MUD CREEK (NWNW SEC 33 T22N R19W) (LAT 47° 37′ 43.72″ N LONG 114° 2′ 47.53″

W).

Maximum Volume:

Source Name: MUD CREEK

Source Type: SURFACE WATER

Point of Diversion and Means of Diversion:

$\overline{\mathbf{ID}}$	Govt Lot	Qtr Sec	<u>Sec</u>	<u>Twp</u>	Rge	County
1		NWNW	33	22N	19W	LAKE

Period of Diversion: JANUARY 1 TO JANUARY 31	Flow Rate:	1.40 CFS
FEBRUARY 1 TO FEBRUARY 28	Flow Rate:	1.10 CFS
MARCH 1 TO MARCH 31	Flow Rate:	1.40 CFS
APRIL 1 TO APRIL 30	Flow Rate:	4.00 CFS
MAY 1 TO MAY 31	Flow Rate:	22.50 CFS
JUNE 1 TO JUNE 30	Flow Rate:	29.00 CFS
JULY 1 TO JULY 31	Flow Rate:	17.20 CFS
AUGUST 1 TO AUGUST 31	Flow Rate:	4.20 CFS
SEPTEMBER 1 TO SEPTEMBER 30	Flow Rate:	2.30 CFS
OCTOBER 1 TO OCTOBER 31	Flow Rate:	1.80 CFS
NOVEMBER 1 TO NOVEMBER 30	Flow Rate:	1.70 CFS
DECEMBER 1 TO DECEMBER 31	Flow Rate:	1.20 CFS

Diversion Means: INSTREAM **Diversion Type:** PRIMARY

THE POINT OF DIVERSION IS THE ADMINISTRATION POINT.

Period of Use: JANUARY 1 to DECEMBER 31

Place of Use:

<u>ID</u>	Acres Govt Lot	Qtr Sec	<u>Sec</u>	<u>Twp</u>	Rge	County
1			1	21N	19W	LAKE
2			2	21N	19W	LAKE
3			3	21N	19W	LAKE
4			33	22N	19W	LAKE
5			34	22N	19W	LAKE
6			35	22N	19W	LAKE

Remarks:

THE MAP DATA SOURCE FOR PLACE OF USE AND POINT OF DIVERSION FOR THIS WATER RIGHT ARE CONTAINED IN A GIS DATABASE FILE ENTITLED "CSKT-MT WATER RIGHTS COMPACT." THIS FILE MAY BE DOWNLOADED FROM THE MONTANA STATE LIBRARY (NRIS.MT.GOV) OR OBTAINED IN HARDCOPY FORM FROM THE OFFICE OF THE ENGINEER OF THE FLATHEAD RESERVATION WATER MANAGEMENT BOARD.

Page 2 of 2

Remarks:

THIS IS A NONCONSUMPTIVE INSTREAM FLOW WATER RIGHT; THE PURPOSE AND INSTREAM PLACE OF USE CANNOT BE CHANGED.

THIS RIGHT SHALL PERTAIN TO ALL TRIBUTARIES AND SURFACE WATER SOURCES WITHIN THE WATERSHED AREA UPSTREAM OF THE IDENTIFIED POINT OF DIVERSION FOR THIS RIGHT.

THIS WATER RIGHT HAS NO ARTIFICIAL MEANS OF DIVERSION OR CONTROL OF WATER THAT CAN BE USED TO CONTROL, MANIPULATE OR OTHERWISE AFFECT THE QUANTITY OF WATER AVAILABLE TO SATISFY THIS RIGHT.

SEE 30052694 MAP EXHIBIT(S) 1.

THE EXERCISE OF THIS WATER RIGHT IS SUBJECT TO THE TERMS AND CONDITIONS OF THE WATER RIGHTS COMPACT ENTERED INTO BY THE CONFEDERATED SALISH AND KOOTENAI TRIBES, THE STATE OF MONTANA, AND THE UNITED STATES OF AMERICA.

1424 9TH AVENUE P.O.BOX 201601 HELENA, MONTANA 59620-1601

GENERAL ABSTRACT

Water Right Number: 76L 30052695 COMPACT

Version: 1 -- ORIGINAL RIGHT

Version Status:

Owners: USA (DEPT OF INTERIOR BUREAU OF INDIAN AFF)

IN TRUST FOR CONFEDERATED SALISH & KOOTENAI

TRIBES

OF MONTANA

911 NE 11TH AVENUE PORTLAND, OR 97232-4169

ALL COMMUNICATION SHALL BE COPIED TO THE CSKT TRIBAL CHAIRMAN AS THE

BENEFICIAL OWNER AT PO BOX 278, PABLO, MT 59855-0278.

Priority Date: TIME IMMEMORIAL
Purpose (use): FISH AND WILDLIFE

Maximum Flow Rate: 52.20 CFS

THE MEASUREMENT POINT FOR THIS WATER RIGHT SHALL BE WITHIN

COURVILLE CREEK (SWNW SEC 3 T21N R19W) (LAT 47° 36' 40.08" N LONG 114°

1' 39.37" W).

Maximum Volume:

Source Name: COURVILLE CREEK
Source Type: SURFACE WATER

Point of Diversion and Means of Diversion:

Period of Diversion: JANUARY 1 TO JANUARY 31 Flow Rate: 2.60 CFS FEBRUARY 1 TO FEBRUARY 28 Flow Rate: 1.90 CFS MARCH 1 TO MARCH 31 Flow Rate: 2.50 CFS APRIL 1 TO APRIL 30 7.30 CFS Flow Rate: MAY 1 TO MAY 31 40.40 CFS Flow Rate: JUNE 1 TO JUNE 30 Flow Rate: 52.20 CFS JULY 1 TO JULY 31 Flow Rate: 30.90 CFS AUGUST 1 TO AUGUST 31 Flow Rate: 7.60 CFS SEPTEMBER 1 TO SEPTEMBER 30 Flow Rate: 4.10 CFS OCTOBER 1 TO OCTOBER 31 Flow Rate: 3.30 CFS **NOVEMBER 1 TO NOVEMBER 30** Flow Rate: 3.10 CFS

Diversion Means: INSTREAM **Diversion Type:** PRIMARY

THE POINT OF DIVERSION IS THE ADMINISTRATION POINT.

Flow Rate:

2.10 CFS

Period of Use: JANUARY 1 to DECEMBER 31

Place of Use:

<u> 110</u>	Acres Govt Lot	<u>Qtr Sec</u>	<u>Sec</u>	<u>Twp</u>	<u>Rge</u>	County
1			3	21N	19W	LAKE
2			10	21N	19W	LAKE
3			11	21N	19W	LAKE
4			12	21N	19W	LAKE

DECEMBER 1 TO DECEMBER 31

Remarks:

THE MAP DATA SOURCE FOR PLACE OF USE AND POINT OF DIVERSION FOR THIS WATER RIGHT ARE CONTAINED IN A GIS DATABASE FILE ENTITLED "CSKT-MT WATER RIGHTS COMPACT." THIS FILE MAY BE DOWNLOADED FROM THE MONTANA STATE LIBRARY (NRIS.MT.GOV) OR OBTAINED IN HARDCOPY FORM FROM THE OFFICE OF THE ENGINEER OF THE FLATHEAD RESERVATION WATER MANAGEMENT BOARD.

SEE 30052695 MAP EXHIBIT(S) 1.

Page 2 of 2

Remarks:

THIS IS A NONCONSUMPTIVE INSTREAM FLOW WATER RIGHT; THE PURPOSE AND INSTREAM PLACE OF USE CANNOT BE CHANGED.

THIS RIGHT SHALL PERTAIN TO ALL TRIBUTARIES AND SURFACE WATER SOURCES WITHIN THE WATERSHED AREA UPSTREAM OF THE IDENTIFIED POINT OF DIVERSION FOR THIS RIGHT.

THIS WATER RIGHT HAS NO ARTIFICIAL MEANS OF DIVERSION OR CONTROL OF WATER THAT CAN BE USED TO CONTROL, MANIPULATE OR OTHERWISE AFFECT THE QUANTITY OF WATER AVAILABLE TO SATISFY THIS RIGHT.

THE EXERCISE OF THIS WATER RIGHT IS SUBJECT TO THE TERMS AND CONDITIONS OF THE WATER RIGHTS COMPACT ENTERED INTO BY THE CONFEDERATED SALISH AND KOOTENAI TRIBES, THE STATE OF MONTANA, AND THE UNITED STATES OF AMERICA.

1424 9TH AVENUE P.O.BOX 201601 HELENA, MONTANA 59620-1601

GENERAL ABSTRACT

Water Right Number: 76L 30052696 COMPACT

Version: 1 -- ORIGINAL RIGHT

Version Status:

Owners: USA (DEPT OF INTERIOR BUREAU OF INDIAN AFF)

IN TRUST FOR CONFEDERATED SALISH & KOOTENAI

TRIBES

OF MONTANA

911 NE 11TH AVENUE PORTLAND, OR 97232-4169

ALL COMMUNICATION SHALL BE COPIED TO THE CSKT TRIBAL CHAIRMAN AS THE

BENEFICIAL OWNER AT PO BOX 278, PABLO, MT 59855-0278.

Priority Date: TIME IMMEMORIAL
Purpose (use): FISH AND WILDLIFE

Maximum Flow Rate: 28.10 CFS

THE MEASUREMENT POINT FOR THIS WATER RIGHT SHALL BE WITHIN ROCK CREEK (NWNW SEC 15 T21N R19W) (LAT 47° 35' 13.41" N LONG 114° 1' 38.01"

W).

Maximum Volume:

Source Name: ROCK CREEK

Source Type: SURFACE WATER

Point of Diversion and Means of Diversion:

IDGovt LotQtr SecSecTwpRgeCounty1NWNW1521N19WLAKE

Period of Diversion: JANUARY 1 TO JANUARY 31 Flow Rate: 0.00 CFS

FEBRUARY 1 TO FEBRUARY 28 Flow Rate: 0.00 CFS MARCH 1 TO MARCH 31 Flow Rate: 0.20 CFS **APRIL 1 TO APRIL 30** 28.10 CFS Flow Rate: MAY 1 TO MAY 31 Flow Rate: 7.70 CFS JUNE 1 TO JUNE 30 Flow Rate: 3.70 CFS JULY 1 TO JULY 31 Flow Rate: 0.10 CFS **AUGUST 1 TO AUGUST 31** Flow Rate: 0.00 CFS SEPTEMBER 1 TO SEPTEMBER 30 Flow Rate: 0.00 CFS OCTOBER 1 TO OCTOBER 31 Flow Rate: 0.00 CFS **NOVEMBER 1 TO NOVEMBER 30** Flow Rate: 0.00 CFS **DECEMBER 1 TO DECEMBER 31** Flow Rate: 0.00 CFS

Diversion Means: INSTREAM **Diversion Type:** PRIMARY

THE POINT OF DIVERSION IS THE ADMINISTRATION POINT.

Period of Use: JANUARY 1 to DECEMBER 31

Place of Use:

ΙD Acres Govt Lot **Otr Sec** Sec Twp Rge County 1 14 21N 19W **LAKE** 2 19W **IAKF** 15 21N

Remarks:

THE MAP DATA SOURCE FOR PLACE OF USE AND POINT OF DIVERSION FOR THIS WATER RIGHT ARE CONTAINED IN A GIS DATABASE FILE ENTITLED "CSKT-MT WATER RIGHTS COMPACT." THIS FILE MAY BE DOWNLOADED FROM THE MONTANA STATE LIBRARY (NRIS.MT.GOV) OR OBTAINED IN HARDCOPY FORM FROM THE OFFICE OF THE ENGINEER OF THE FLATHEAD RESERVATION WATER MANAGEMENT BOARD.

SEE 30052696 MAP EXHIBIT(S) 1.

THIS IS A NONCONSUMPTIVE INSTREAM FLOW WATER RIGHT; THE PURPOSE AND INSTREAM PLACE OF USE CANNOT BE CHANGED.

Page 2 of 2

Remarks:

THIS RIGHT SHALL PERTAIN TO ALL TRIBUTARIES AND SURFACE WATER SOURCES WITHIN THE WATERSHED AREA UPSTREAM OF THE IDENTIFIED POINT OF DIVERSION FOR THIS RIGHT.

THIS WATER RIGHT HAS NO ARTIFICIAL MEANS OF DIVERSION OR CONTROL OF WATER THAT CAN BE USED TO CONTROL, MANIPULATE OR OTHERWISE AFFECT THE QUANTITY OF WATER AVAILABLE TO SATISFY THIS RIGHT.

THE EXERCISE OF THIS WATER RIGHT IS SUBJECT TO THE TERMS AND CONDITIONS OF THE WATER RIGHTS COMPACT ENTERED INTO BY THE CONFEDERATED SALISH AND KOOTENAI TRIBES, THE STATE OF MONTANA, AND THE UNITED STATES OF AMERICA.

Page 1 of 2

STATE OF MONTANA DEPARTMENT OF NATURAL RESOURCES AND CONSERVATION

1424 9TH AVENUE P.O.BOX 201601 HELENA, MONTANA 59620-1601

GENERAL ABSTRACT

Water Right Number: 76L 30052697 COMPACT

Version: 1 -- ORIGINAL RIGHT

Version Status:

Owners: USA (DEPT OF INTERIOR BUREAU OF INDIAN AFF)

IN TRUST FOR CONFEDERATED SALISH & KOOTENAI

TRIBES

OF MONTANA

911 NE 11TH AVENUE PORTLAND, OR 97232-4169

ALL COMMUNICATION SHALL BE COPIED TO THE CSKT TRIBAL CHAIRMAN AS THE

BENEFICIAL OWNER AT PO BOX 278, PABLO, MT 59855-0278.

Priority Date: TIME IMMEMORIAL
Purpose (use): FISH AND WILDLIFE

Maximum Flow Rate: 157.00 CFS

THE MEASUREMENT POINT FOR THIS WATER RIGHT SHALL BE WITHIN NORTH CROW CREEK (SENW SEC 21 T21N R19W) (LAT 47° 34′ 9.44″ N LONG 114° 2′

19.52" W).

Maximum Volume:

Source Name: NORTH CROW CREEK
Source Type: SURFACE WATER

Point of Diversion and Means of Diversion:

IDGovt LotQtr SecSecTwpRgeCounty1SENW2121N19WLAKE

Period of Diversion: JANUARY 1 TO JANUARY 31 13.50 CFS Flow Rate: FEBRUARY 1 TO FEBRUARY 28 Flow Rate: 12.80 CFS MARCH 1 TO MARCH 31 Flow Rate: 18.20 CFS APRIL 1 TO APRIL 30 Flow Rate: 28.60 CFS MAY 1 TO MAY 31 Flow Rate: 94.40 CFS JUNE 1 TO JUNE 30 Flow Rate: 157.00 CFS JULY 1 TO JULY 31 Flow Rate: 128.40 CFS **AUGUST 1 TO AUGUST 31** Flow Rate: 40.70 CFS

SEPTEMBER 1 TO SEPTEMBER 30 Flow Rate: 23.60 CFS
OCTOBER 1 TO OCTOBER 31 Flow Rate: 20.80 CFS
NOVEMBER 1 TO NOVEMBER 30 Flow Rate: 28.30 CFS
DECEMBER 1 TO DECEMBER 31 Flow Rate: 17.70 CFS

Diversion Means: INSTREAM

Diversion Type: PRIMARY

THE POINT OF DIVERSION IS THE ADMINISTRATION POINT.

Period of Use: JANUARY 1 to DECEMBER 31

Place of Use:

<u>ID</u>	Acres Govt Lot	Qtr Sec	<u>Sec</u>	Twp	Rge	County
1			18	21N	18W	LAKE
2			19	21N	18W	LAKE
3			20	21N	18W	LAKE
4			29	21N	18W	LAKE
5			13	21N	19W	LAKE
6			14	21N	19W	LAKE
7			15	21N	19W	LAKE
8			16	21N	19W	LAKE
9			21	21N	19W	LAKE

Remarks:

Page 2 of 2

Remarks:

THE MAP DATA SOURCE FOR PLACE OF USE AND POINT OF DIVERSION FOR THIS WATER RIGHT ARE CONTAINED IN A GIS DATABASE FILE ENTITLED "CSKT-MT WATER RIGHTS COMPACT." THIS FILE MAY BE DOWNLOADED FROM THE MONTANA STATE LIBRARY (NRIS.MT.GOV) OR OBTAINED IN HARDCOPY FORM FROM THE OFFICE OF THE ENGINEER OF THE FLATHEAD RESERVATION WATER MANAGEMENT BOARD.

THIS WATER RIGHT HAS NO ARTIFICIAL MEANS OF DIVERSION OR CONTROL OF WATER THAT CAN BE USED TO CONTROL, MANIPULATE OR OTHERWISE AFFECT THE QUANTITY OF WATER AVAILABLE TO SATISFY THIS RIGHT.

THIS RIGHT SHALL PERTAIN TO ALL TRIBUTARIES AND SURFACE WATER SOURCES WITHIN THE WATERSHED AREA UPSTREAM OF THE IDENTIFIED POINT OF DIVERSION FOR THIS RIGHT.

SEE 30052697 MAP EXHIBIT(S) 1.

THIS IS A NONCONSUMPTIVE INSTREAM FLOW WATER RIGHT; THE PURPOSE AND INSTREAM PLACE OF USE CANNOT BE CHANGED.

THE EXERCISE OF THIS WATER RIGHT IS SUBJECT TO THE TERMS AND CONDITIONS OF THE WATER RIGHTS COMPACT ENTERED INTO BY THE CONFEDERATED SALISH AND KOOTENAI TRIBES, THE STATE OF MONTANA, AND THE UNITED STATES OF AMERICA.

1424 9TH AVENUE P.O.BOX 201601 HELENA, MONTANA 59620-1601

GENERAL ABSTRACT

Water Right Number: 76L 30052698 COMPACT

Version: 1 -- ORIGINAL RIGHT

Version Status:

Owners: USA (DEPT OF INTERIOR BUREAU OF INDIAN AFF)

IN TRUST FOR CONFEDERATED SALISH & KOOTENAI

TRIBES

OF MONTANA

911 NE 11TH AVENUE PORTLAND, OR 97232-4169

ALL COMMUNICATION SHALL BE COPIED TO THE CSKT TRIBAL CHAIRMAN AS THE

BENEFICIAL OWNER AT PO BOX 278, PABLO, MT 59855-0278.

Priority Date: TIME IMMEMORIAL
Purpose (use): FISH AND WILDLIFE

Maximum Flow Rate: 26.90 CFS

THE MEASUREMENT POINT FOR THIS WATER RIGHT SHALL BE WITHIN

MIDDLE CROW CREEK (SWSW SEC 27 T21N R19W) (LAT 47° 32' 45.09" N LONG

114° 1' 38.63" W).

Maximum Volume:

Source Name: MIDDLE CROW CREEK
Source Type: SURFACE WATER

Point of Diversion and Means of Diversion:

IDGovt LotQtr SecSecTwpRgeCounty1SWSW2721N19WLAKE

Period of Diversion: JANUARY 1 TO JANUARY 31 2.30 CFS Flow Rate: FEBRUARY 1 TO FEBRUARY 28 Flow Rate: 2.20 CFS MARCH 1 TO MARCH 31 Flow Rate: 3.10 CFS **APRIL 1 TO APRIL 30** Flow Rate: 4.90 CFS MAY 1 TO MAY 31 16.20 CFS Flow Rate: JUNE 1 TO JUNE 30 Flow Rate: 26.90 CFS JULY 1 TO JULY 31 Flow Rate: 22.00 CFS **AUGUST 1 TO AUGUST 31** Flow Rate: 7.00 CFS SEPTEMBER 1 TO SEPTEMBER 30 Flow Rate: 4.10 CFS OCTOBER 1 TO OCTOBER 31 Flow Rate: 3.60 CFS **NOVEMBER 1 TO NOVEMBER 30** Flow Rate: 4.90 CFS

Diversion Means: INSTREAM **Diversion Type:** PRIMARY

THE POINT OF DIVERSION IS THE ADMINISTRATION POINT.

Flow Rate:

3.00 CFS

Period of Use: JANUARY 1 to DECEMBER 31

Place of Use:

<u>ID</u>	Acres Gov	vt Lot Qtr S	ec Sec	<u>Twp</u>	Rge	County
1			29	21N	18W	LAKE
2			30	21N	18W	LAKE
3			32	21N	18W	LAKE
4			25	21N	19W	LAKE
5			26	21N	19W	LAKE
6			27	21N	19W	LAKE
7			35	21N	19W	LAKE

DECEMBER 1 TO DECEMBER 31

Remarks:

THE MAP DATA SOURCE FOR PLACE OF USE AND POINT OF DIVERSION FOR THIS WATER RIGHT ARE CONTAINED IN A GIS DATABASE FILE ENTITLED "CSKT-MT WATER RIGHTS COMPACT." THIS FILE MAY BE DOWNLOADED FROM THE MONTANA STATE LIBRARY (NRIS.MT.GOV) OR OBTAINED IN HARDCOPY FORM FROM THE OFFICE OF THE ENGINEER OF THE FLATHEAD RESERVATION WATER MANAGEMENT BOARD.

Page 2 of 2

Remarks:

THIS IS A NONCONSUMPTIVE INSTREAM FLOW WATER RIGHT; THE PURPOSE AND INSTREAM PLACE OF USE CANNOT BE CHANGED.

THIS WATER RIGHT HAS NO ARTIFICIAL MEANS OF DIVERSION OR CONTROL OF WATER THAT CAN BE USED TO CONTROL, MANIPULATE OR OTHERWISE AFFECT THE QUANTITY OF WATER AVAILABLE TO SATISFY THIS RIGHT.

THE EXERCISE OF THIS WATER RIGHT IS SUBJECT TO THE TERMS AND CONDITIONS OF THE WATER RIGHTS COMPACT ENTERED INTO BY THE CONFEDERATED SALISH AND KOOTENAI TRIBES, THE STATE OF MONTANA, AND THE UNITED STATES OF AMERICA.

THIS RIGHT SHALL PERTAIN TO ALL TRIBUTARIES AND SURFACE WATER SOURCES WITHIN THE WATERSHED AREA UPSTREAM OF THE IDENTIFIED POINT OF DIVERSION FOR THIS RIGHT.

SEE 30052698 MAP EXHIBIT(S) 1.

1424 9TH AVENUE P.O.BOX 201601 HELENA, MONTANA 59620-1601

GENERAL ABSTRACT

Water Right Number: 76L 30052699 COMPACT

Version: 1 -- ORIGINAL RIGHT

Version Status:

Owners: USA (DEPT OF INTERIOR BUREAU OF INDIAN AFF)

IN TRUST FOR CONFEDERATED SALISH & KOOTENAI

TRIBES

OF MONTANA

911 NE 11TH AVENUE PORTLAND, OR 97232-4169

ALL COMMUNICATION SHALL BE COPIED TO THE CSKT TRIBAL CHAIRMAN AS THE

BENEFICIAL OWNER AT PO BOX 278, PABLO, MT 59855-0278.

Priority Date: TIME IMMEMORIAL
Purpose (use): FISH AND WILDLIFE

Maximum Flow Rate: 241.90 CFS

THE MEASUREMENT POINT FOR THIS WATER RIGHT SHALL BE WITHIN LOST CREEK (SWNW SEC 3 T20N R19W) (LAT 47° 31' 30.69" N LONG 114° 0' 42.17"

W).

Maximum Volume:

Source Name: LOST CREEK

Source Type: SURFACE WATER

Point of Diversion and Means of Diversion:

<u>m</u>	Govt Lot	Qtr Sec	<u>Sec</u>	<u>Twp</u>	<u>Rge</u>	County
1		SWNW	3	20N	19W	LAKE

Period of Diversion: JANUARY 1 TO JANUARY 31 0.00 CFS Flow Rate: FEBRUARY 1 TO FEBRUARY 28 Flow Rate: 0.00 CFS MARCH 1 TO MARCH 31 Flow Rate: 1.40 CFS APRIL 1 TO APRIL 30 241.90 CFS Flow Rate: MAY 1 TO MAY 31 Flow Rate: 66.50 CFS JUNE 1 TO JUNE 30 Flow Rate: 31.70 CFS JULY 1 TO JULY 31 Flow Rate: 0.70 CFS **AUGUST 1 TO AUGUST 31** Flow Rate: 0.00 CFS SEPTEMBER 1 TO SEPTEMBER 30 Flow Rate: 0.00 CFS OCTOBER 1 TO OCTOBER 31 Flow Rate: 0.00 CFS **NOVEMBER 1 TO NOVEMBER 30** Flow Rate: 0.00 CFS **DECEMBER 1 TO DECEMBER 31** Flow Rate: 0.00 CFS

Diversion Means: INSTREAM **Diversion Type:** PRIMARY

THE POINT OF DIVERSION IS THE ADMINISTRATION POINT.

Period of Use: JANUARY 1 to DECEMBER 31

Place of Use:

<u>ID</u>	Acres Govt Lot	<u>Qtr Sec</u>	<u>Sec</u>	<u>Twp</u>	<u>Rge</u>	County
1			3	20N	19W	LAKE
2			31	21N	18W	LAKE
3			35	21N	19W	LAKE
4			36	21N	19W	LAKE

Remarks:

THE MAP DATA SOURCE FOR PLACE OF USE AND POINT OF DIVERSION FOR THIS WATER RIGHT ARE CONTAINED IN A GIS DATABASE FILE ENTITLED "CSKT-MT WATER RIGHTS COMPACT." THIS FILE MAY BE DOWNLOADED FROM THE MONTANA STATE LIBRARY (NRIS.MT.GOV) OR OBTAINED IN HARDCOPY FORM FROM THE OFFICE OF THE ENGINEER OF THE FLATHEAD RESERVATION WATER MANAGEMENT BOARD.

THIS IS A NONCONSUMPTIVE INSTREAM FLOW WATER RIGHT; THE PURPOSE AND INSTREAM PLACE OF USE CANNOT BE CHANGED.

Page 2 of 2

Remarks:

THIS RIGHT SHALL PERTAIN TO ALL TRIBUTARIES AND SURFACE WATER SOURCES WITHIN THE WATERSHED AREA UPSTREAM OF THE IDENTIFIED POINT OF DIVERSION FOR THIS RIGHT.

THIS WATER RIGHT HAS NO ARTIFICIAL MEANS OF DIVERSION OR CONTROL OF WATER THAT CAN BE USED TO CONTROL, MANIPULATE OR OTHERWISE AFFECT THE QUANTITY OF WATER AVAILABLE TO SATISFY THIS RIGHT.

THE EXERCISE OF THIS WATER RIGHT IS SUBJECT TO THE TERMS AND CONDITIONS OF THE WATER RIGHTS COMPACT ENTERED INTO BY THE CONFEDERATED SALISH AND KOOTENAI TRIBES, THE STATE OF MONTANA, AND THE UNITED STATES OF AMERICA.

SEE 30052699 MAP EXHIBIT(S) 1.

Page 1 of 2

STATE OF MONTANA DEPARTMENT OF NATURAL RESOURCES AND CONSERVATION

1424 9TH AVENUE P.O.BOX 201601 HELENA, MONTANA 59620-1601

GENERAL ABSTRACT

Water Right Number: 76L 30052700 COMPACT

Version: 1 -- ORIGINAL RIGHT

Version Status:

Owners: USA (DEPT OF INTERIOR BUREAU OF INDIAN AFF)

IN TRUST FOR CONFEDERATED SALISH & KOOTENAI

TRIBES

OF MONTANA

911 NE 11TH AVENUE PORTLAND, OR 97232-4169

ALL COMMUNICATION SHALL BE COPIED TO THE CSKT TRIBAL CHAIRMAN AS THE

BENEFICIAL OWNER AT PO BOX 278, PABLO, MT 59855-0278.

Priority Date: TIME IMMEMORIAL
Purpose (use): FISH AND WILDLIFE

Maximum Flow Rate: 94.60 CFS

THE MEASUREMENT POINT FOR THIS WATER RIGHT SHALL BE WITHIN SOUTH CROW CREEK (NWSW SEC 16 T20N R19W) (LAT 47° 29' 28.35" N LONG 114° 1'

39.63" W).

Maximum Volume:

Source Name: SOUTH CROW CREEK
Source Type: SURFACE WATER

Point of Diversion and Means of Diversion:

 ID
 Govt Lot
 Qtr Sec
 Sec
 Twp
 Rge
 County

 1
 NWSW
 16
 20N
 19W
 LAKE

Period of Diversion: JANUARY 1 TO JANUARY 31 7.40 CFS Flow Rate: FEBRUARY 1 TO FEBRUARY 28 Flow Rate: 6.90 CFS MARCH 1 TO MARCH 31 Flow Rate: 9.40 CFS APRIL 1 TO APRIL 30 Flow Rate: 14.80 CFS MAY 1 TO MAY 31 Flow Rate: 50.70 CFS JUNE 1 TO JUNE 30 Flow Rate: 94.60 CFS JULY 1 TO JULY 31 Flow Rate: 73.60 CFS AUGUST 1 TO AUGUST 31 Flow Rate: 21.60 CFS SEPTEMBER 1 TO SEPTEMBER 30 Flow Rate: 11.90 CFS OCTOBER 1 TO OCTOBER 31 Flow Rate: 10.80 CFS **NOVEMBER 1 TO NOVEMBER 30** Flow Rate: 14.90 CFS **DECEMBER 1 TO DECEMBER 31** Flow Rate: 9.10 CFS

Diversion Means: INSTREAM **Diversion Type:** PRIMARY

THE POINT OF DIVERSION IS THE ADMINISTRATION POINT.

Period of Use: JANUARY 1 to DECEMBER 31

Place of Use:

<u>ID</u>	Acres Govt Lot	Qtr Sec	<u>Sec</u>	<u>Twp</u>	Rge	County
1			5	20N	18W	LAKE
2			6	20N	18W	LAKE
3			1	20N	19W	LAKE
4			10	20N	19W	LAKE
5			11	20N	19W	LAKE
6			12	20N	19W	LAKE
7			15	20N	19W	LAKE
8			16	20N	19W	LAKE
9			32	21N	18W	LAKE

Remarks:

Page 2 of 2

Remarks:

THE MAP DATA SOURCE FOR PLACE OF USE AND POINT OF DIVERSION FOR THIS WATER RIGHT ARE CONTAINED IN A GIS DATABASE FILE ENTITLED "CSKT-MT WATER RIGHTS COMPACT." THIS FILE MAY BE DOWNLOADED FROM THE MONTANA STATE LIBRARY (NRIS.MT.GOV) OR OBTAINED IN HARDCOPY FORM FROM THE OFFICE OF THE ENGINEER OF THE FLATHEAD RESERVATION WATER MANAGEMENT BOARD.

THIS RIGHT SHALL PERTAIN TO ALL TRIBUTARIES AND SURFACE WATER SOURCES WITHIN THE WATERSHED AREA UPSTREAM OF THE IDENTIFIED POINT OF DIVERSION FOR THIS RIGHT.

THIS IS A NONCONSUMPTIVE INSTREAM FLOW WATER RIGHT; THE PURPOSE AND INSTREAM PLACE OF USE CANNOT BE CHANGED.

THE EXERCISE OF THIS WATER RIGHT IS SUBJECT TO THE TERMS AND CONDITIONS OF THE WATER RIGHTS COMPACT ENTERED INTO BY THE CONFEDERATED SALISH AND KOOTENAI TRIBES, THE STATE OF MONTANA, AND THE UNITED STATES OF AMERICA.

THIS WATER RIGHT HAS NO ARTIFICIAL MEANS OF DIVERSION OR CONTROL OF WATER THAT CAN BE USED TO CONTROL, MANIPULATE OR OTHERWISE AFFECT THE QUANTITY OF WATER AVAILABLE TO SATISFY THIS RIGHT.

SEE 30052700 MAP EXHIBIT(S) 1.

Category: INSTREAM - NATURAL

V1.2022_0309 **APPENDIX 10** Page 1 of 2

STATE OF MONTANA

DEPARTMENT OF NATURAL RESOURCES AND CONSERVATION 1424 9TH AVENUE P.O.BOX 201601 HELENA, MONTANA 59620-1601

GENERAL ABSTRACT

Water Right Number: 76L 30052701 COMPACT

Version: 1 -- ORIGINAL RIGHT

Version Status:

USA (DEPT OF INTERIOR BUREAU OF INDIAN AFF) **Owners:**

IN TRUST FOR CONFEDERATED SALISH & KOOTENAI

TRIBES

OF MONTANA

911 NE 11TH AVENUE PORTLAND, OR 97232-4169

ALL COMMUNICATION SHALL BE COPIED TO THE CSKT TRIBAL CHAIRMAN AS THE

BENEFICIAL OWNER AT PO BOX 278, PABLO, MT 59855-0278.

Priority Date: TIME IMMEMORIAL Purpose (use): FISH AND WILDLIFE

Maximum Flow Rate: 57.00 CFS

THE MEASUREMENT POINT FOR THIS WATER RIGHT SHALL BE WITHIN

MOLLMAN CREEK (NWSW SEC 22 T20N R19W) (LAT 47° 28' 35.80" N LONG 114°

Flow Rate:

1.30 CFS

0' 27.42" W).

Period of Diversion: JANUARY 1 TO JANUARY 31

Maximum Volume:

Source Name: MOLLMAN CREEK Source Type: SURFACE WATER

Point of Diversion and Means of Diversion:

<u>ID</u> **Govt Lot** Qtr Sec Sec Twp Rge County 1 **NWSW** 20N 19W 22 LAKE

FEBRUARY 1 TO FEBRUARY 28 Flow Rate: 1.00 CFS MARCH 1 TO MARCH 31 Flow Rate: 1.30 CFS APRIL 1 TO APRIL 30 Flow Rate: 2.00 CFS MAY 1 TO MAY 31 22.70 CFS Flow Rate: JUNE 1 TO JUNE 30 Flow Rate: 57.00 CFS JULY 1 TO JULY 31 Flow Rate: 23.00 CFS **AUGUST 1 TO AUGUST 31** Flow Rate: 8.50 CFS

> SEPTEMBER 1 TO SEPTEMBER 30 Flow Rate: 4.80 CFS OCTOBER 1 TO OCTOBER 31 Flow Rate: 3.30 CFS **NOVEMBER 1 TO NOVEMBER 30** Flow Rate: 2.30 CFS **DECEMBER 1 TO DECEMBER 31** Flow Rate: 2.00 CFS

Diversion Means: INSTREAM

Diversion Type: PRIMARY

THE POINT OF DIVERSION IS THE ADMINISTRATION POINT.

Period of Use: JANUARY 1 to DECEMBER 31

Place of Use:

<u>ID</u>	<u>Acres</u> <u>Govt</u>	<u>Lot</u> <u>Qtr Se</u>	<u>c Sec</u>	<u>Twp</u>	<u>Rge</u>	County
1			13	20N	19W	LAKE
2			22	20N	19W	LAKE
3			23	20N	19W	LAKE
4			24	20N	19W	LAKE

Remarks:

THE MAP DATA SOURCE FOR PLACE OF USE AND POINT OF DIVERSION FOR THIS WATER RIGHT ARE CONTAINED IN A GIS DATABASE FILE ENTITLED "CSKT-MT WATER RIGHTS COMPACT." THIS FILE MAY BE DOWNLOADED FROM THE MONTANA STATE LIBRARY (NRIS.MT.GOV) OR OBTAINED IN HARDCOPY FORM FROM THE OFFICE OF THE ENGINEER OF THE FLATHEAD RESERVATION WATER MANAGEMENT BOARD.

THIS WATER RIGHT HAS NO ARTIFICIAL MEANS OF DIVERSION OR CONTROL OF WATER THAT CAN BE USED TO CONTROL, MANIPULATE OR OTHERWISE AFFECT THE QUANTITY OF WATER AVAILABLE TO SATISFY THIS RIGHT.

PROPOSED.V1.2015

Page 2 of 2

Remarks:

THE EXERCISE OF THIS WATER RIGHT IS SUBJECT TO THE TERMS AND CONDITIONS OF THE WATER RIGHTS COMPACT ENTERED INTO BY THE CONFEDERATED SALISH AND KOOTENAI TRIBES, THE STATE OF MONTANA, AND THE UNITED STATES OF AMERICA.

THIS IS A NONCONSUMPTIVE INSTREAM FLOW WATER RIGHT; THE PURPOSE AND INSTREAM PLACE OF USE CANNOT BE CHANGED.

SEE 30052701 MAP EXHIBIT(S) 1.

THIS RIGHT SHALL PERTAIN TO ALL TRIBUTARIES AND SURFACE WATER SOURCES WITHIN THE WATERSHED AREA UPSTREAM OF THE IDENTIFIED POINT OF DIVERSION FOR THIS RIGHT.

1424 9TH AVENUE P.O.BOX 201601 HELENA, MONTANA 59620-1601

GENERAL ABSTRACT

Water Right Number: 76L 30052702 COMPACT

Version: 1 -- ORIGINAL RIGHT

Version Status:

Owners: USA (DEPT OF INTERIOR BUREAU OF INDIAN AFF)

IN TRUST FOR CONFEDERATED SALISH & KOOTENAI

TRIBES

OF MONTANA

911 NE 11TH AVENUE PORTLAND, OR 97232-4169

ALL COMMUNICATION SHALL BE COPIED TO THE CSKT TRIBAL CHAIRMAN AS THE

BENEFICIAL OWNER AT PO BOX 278, PABLO, MT 59855-0278.

Priority Date: TIME IMMEMORIAL
Purpose (use): FISH AND WILDLIFE

Maximum Flow Rate: 26.10 CFS

THE MEASUREMENT POINT FOR THIS WATER RIGHT SHALL BE WITHIN MARSH CREEK (SESE SEC 28 T20N R19W) (LAT 47° 27' 36.93" N LONG 114° 1' 0.47" W).

Maximum Volume:

Source Name: MARSH CREEK

Source Type: SURFACE WATER

Point of Diversion and Means of Diversion:

<u>ID</u>	Govt Lot	Qtr Sec	<u>Sec</u>	Twp	Rge	County
1		SESE	28	20N	19W	LAKE

Period of Diversion: JANUARY 1 TO JANUARY 31	Flow Rate:	0.60 CFS
FEBRUARY 1 TO FEBRUARY 28	Flow Rate:	0.40 CFS
MARCH 1 TO MARCH 31	Flow Rate:	0.60 CFS
APRIL 1 TO APRIL 30	Flow Rate:	0.90 CFS
MAY 1 TO MAY 31	Flow Rate:	10.40 CFS
JUNE 1 TO JUNE 30	Flow Rate:	26.10 CFS
JULY 1 TO JULY 31	Flow Rate:	10.50 CFS
AUGUST 1 TO AUGUST 31	Flow Rate:	3.90 CFS
SEPTEMBER 1 TO SEPTEMBER 30	Flow Rate:	2.20 CFS
OCTOBER 1 TO OCTOBER 31	Flow Rate:	1.50 CFS
NOVEMBER 1 TO NOVEMBER 30	Flow Rate:	1.00 CFS
DECEMBER 1 TO DECEMBER 31	Flow Rate:	0.90 CFS

Diversion Means: INSTREAM **Diversion Type:** PRIMARY

THE POINT OF DIVERSION IS THE ADMINISTRATION POINT.

Period of Use: JANUARY 1 to DECEMBER 31

Place of Use:

<u>ID</u>	Acres	Govt Lot	Qtr Sec	Sec	Twp	Rge	County
1				30	20N	18W	LAKE
2				25	20N	19W	LAKE
3				26	20N	19W	LAKE
4				27	20N	19W	LAKE
5				28	20N	19W	LAKE

Remarks:

THE MAP DATA SOURCE FOR PLACE OF USE AND POINT OF DIVERSION FOR THIS WATER RIGHT ARE CONTAINED IN A GIS DATABASE FILE ENTITLED "CSKT-MT WATER RIGHTS COMPACT." THIS FILE MAY BE DOWNLOADED FROM THE MONTANA STATE LIBRARY (NRIS.MT.GOV) OR OBTAINED IN HARDCOPY FORM FROM THE OFFICE OF THE ENGINEER OF THE FLATHEAD RESERVATION WATER MANAGEMENT BOARD.

Page 2 of 2

Remarks:

THE EXERCISE OF THIS WATER RIGHT IS SUBJECT TO THE TERMS AND CONDITIONS OF THE WATER RIGHTS COMPACT ENTERED INTO BY THE CONFEDERATED SALISH AND KOOTENAI TRIBES, THE STATE OF MONTANA, AND THE UNITED STATES OF AMERICA.

THIS IS A NONCONSUMPTIVE INSTREAM FLOW WATER RIGHT; THE PURPOSE AND INSTREAM PLACE OF USE CANNOT BE CHANGED.

THIS WATER RIGHT HAS NO ARTIFICIAL MEANS OF DIVERSION OR CONTROL OF WATER THAT CAN BE USED TO CONTROL, MANIPULATE OR OTHERWISE AFFECT THE QUANTITY OF WATER AVAILABLE TO SATISFY THIS RIGHT.

THIS RIGHT SHALL PERTAIN TO ALL TRIBUTARIES AND SURFACE WATER SOURCES WITHIN THE WATERSHED AREA UPSTREAM OF THE IDENTIFIED POINT OF DIVERSION FOR THIS RIGHT.

SEE 30052702 MAP EXHIBIT(S) 1.

1424 9TH AVENUE P.O.BOX 201601 HELENA, MONTANA 59620-1601

GENERAL ABSTRACT

Water Right Number: 76L 30052703 COMPACT

Version: 1 -- ORIGINAL RIGHT

Version Status:

USA (DEPT OF INTERIOR BUREAU OF INDIAN AFF) **Owners:**

IN TRUST FOR CONFEDERATED SALISH & KOOTENAI

TRIBES

OF MONTANA

911 NE 11TH AVENUE PORTLAND, OR 97232-4169

ALL COMMUNICATION SHALL BE COPIED TO THE CSKT TRIBAL CHAIRMAN AS THE

BENEFICIAL OWNER AT PO BOX 278, PABLO, MT 59855-0278.

Priority Date: TIME IMMEMORIAL Purpose (use): FISH AND WILDLIFE

Maximum Flow Rate: 14.70 CFS

> THE MEASUREMENT POINT FOR THIS WATER RIGHT SHALL BE WITHIN EAGLE PASS CREEK (SWSW SEC 34 T20N R19W) (LAT 47° 26' 41.87" N LONG 114° 0'

25.78" W).

Maximum Volume:

Source Name: EAGLE PASS CREEK Source Type: SURFACE WATER

Point of Diversion and Means of Diversion:

<u>ID</u> **Govt Lot** Qtr Sec Sec Twp Rge County 1 SWSW 20N 19W 34 LAKE

Period of Diversion: JANUARY 1 TO JANUARY 31 1.20 CFS Flow Rate: FEBRUARY 1 TO FEBRUARY 28 Flow Rate: 1.00 CFS MARCH 1 TO MARCH 31 Flow Rate: 1.20 CFS APRIL 1 TO APRIL 30 Flow Rate: 1.60 CFS MAY 1 TO MAY 31 Flow Rate: 9.00 CFS JUNE 1 TO JUNE 30 Flow Rate: 14.70 CFS JULY 1 TO JULY 31 Flow Rate: 8.70 CFS

AUGUST 1 TO AUGUST 31 Flow Rate: 4.50 CFS SEPTEMBER 1 TO SEPTEMBER 30 Flow Rate: 3.00 CFS OCTOBER 1 TO OCTOBER 31 Flow Rate: 2.20 CFS **NOVEMBER 1 TO NOVEMBER 30** Flow Rate: 1.80 CFS

Flow Rate:

1.60 CFS

Diversion Means: INSTREAM Diversion Type: PRIMARY

THE POINT OF DIVERSION IS THE ADMINISTRATION POINT.

Period of Use: JANUARY 1 to DECEMBER 31

Place of Use:

<u>ID</u>	Acres Govt Lot	Qtr Sec	<u>Sec</u>	Twp	Rge	County
1			2	19N	19W	LAKE
2			34	20N	19W	LAKE
3			35	20N	19W	LAKE
4			36	20N	19W	LAKE

DECEMBER 1 TO DECEMBER 31

Remarks:

THE MAP DATA SOURCE FOR PLACE OF USE AND POINT OF DIVERSION FOR THIS WATER RIGHT ARE CONTAINED IN A GIS DATABASE FILE ENTITLED "CSKT-MT WATER RIGHTS COMPACT." THIS FILE MAY BE DOWNLOADED FROM THE MONTANA STATE LIBRARY (NRIS.MT.GOV) OR OBTAINED IN HARDCOPY FORM FROM THE OFFICE OF THE ENGINEER OF THE FLATHEAD RESERVATION WATER MANAGEMENT BOARD.

THIS WATER RIGHT HAS NO ARTIFICIAL MEANS OF DIVERSION OR CONTROL OF WATER THAT CAN BE USED TO CONTROL, MANIPULATE OR OTHERWISE AFFECT THE QUANTITY OF WATER AVAILABLE TO SATISFY THIS RIGHT.

PROPOSED.V1.2015

Page 2 of 2

Remarks:

THIS IS A NONCONSUMPTIVE INSTREAM FLOW WATER RIGHT; THE PURPOSE AND INSTREAM PLACE OF USE CANNOT BE CHANGED.

THE EXERCISE OF THIS WATER RIGHT IS SUBJECT TO THE TERMS AND CONDITIONS OF THE WATER RIGHTS COMPACT ENTERED INTO BY THE CONFEDERATED SALISH AND KOOTENAI TRIBES, THE STATE OF MONTANA, AND THE UNITED STATES OF AMERICA.

THIS RIGHT SHALL PERTAIN TO ALL TRIBUTARIES AND SURFACE WATER SOURCES WITHIN THE WATERSHED AREA UPSTREAM OF THE IDENTIFIED POINT OF DIVERSION FOR THIS RIGHT.

SEE 30052703 MAP EXHIBIT(S) 1.

V1.2022_0309 Category: INSTREAM - NATURAL **APPENDIX 10** Page 1 of 2

> STATE OF MONTANA DEPARTMENT OF NATURAL RESOURCES AND CONSERVATION

> > 1424 9TH AVENUE P.O.BOX 201601 HELENA, MONTANA 59620-1601

GENERAL ABSTRACT

Water Right Number: 76L 30052704 COMPACT

Version: 1 -- ORIGINAL RIGHT

Version Status:

USA (DEPT OF INTERIOR BUREAU OF INDIAN AFF) **Owners:**

IN TRUST FOR CONFEDERATED SALISH & KOOTENAI

TRIBES

OF MONTANA

911 NE 11TH AVENUE PORTLAND, OR 97232-4169

ALL COMMUNICATION SHALL BE COPIED TO THE CSKT TRIBAL CHAIRMAN AS THE

BENEFICIAL OWNER AT PO BOX 278, PABLO, MT 59855-0278.

Priority Date: TIME IMMEMORIAL Purpose (use): FISH AND WILDLIFE

Maximum Flow Rate: 243.80 CFS

> THE MEASUREMENT POINT FOR THIS WATER RIGHT SHALL BE WITHIN POST CREEK (SESW SEC 12 T19N R19W) (LAT 47° 24' 58.91" N LONG 113° 57' 38.94"

W).

Maximum Volume:

Source Name: POST CREEK

> **Source Type:** SURFACE WATER

Point of Diversion and Means of Diversion:

Qtr Sec <u>ID</u> **Govt Lot** Sec Twp Rge County 1 **SESW** 19N 19W 12 LAKE

Period of Diversion: JANUARY 1 TO JANUARY 31 16.80 CFS Flow Rate: FEBRUARY 1 TO FEBRUARY 28 Flow Rate: 12.90 CFS MARCH 1 TO MARCH 31 Flow Rate: 17.60 CFS APRIL 1 TO APRIL 30 Flow Rate: 26.90 CFS MAY 1 TO MAY 31 Flow Rate: 133.30 CFS JUNE 1 TO JUNE 30 Flow Rate: 243.80 CFS JULY 1 TO JULY 31 Flow Rate: 181.00 CFS **AUGUST 1 TO AUGUST 31** Flow Rate: 89.40 CFS

> SEPTEMBER 1 TO SEPTEMBER 30 Flow Rate: 48.70 CFS OCTOBER 1 TO OCTOBER 31 Flow Rate: 37.20 CFS **NOVEMBER 1 TO NOVEMBER 30** Flow Rate: 26.70 CFS **DECEMBER 1 TO DECEMBER 31** Flow Rate: 18.40 CFS

Diversion Means: INSTREAM

Diversion Type: PRIMARY

THE POINT OF DIVERSION IS THE ADMINISTRATION POINT.

Period of Use: JANUARY 1 to DECEMBER 31

Place of Use:

<u>ID</u>	Acres	Govt Lot	Qtr Sec	<u>Sec</u>	Twp	Rge	County
1				8	19N	18W	LAKE
2				16	19N	18W	LAKE
3				17	19N	18W	LAKE
4				18	19N	18W	LAKE
5				21	19N	18W	LAKE
6				22	19N	18W	LAKE
7				27	19N	18W	LAKE
8				12	19N	19W	LAKE
9				13	19N	19W	LAKE

Remarks:

Remarks:

THE MAP DATA SOURCE FOR PLACE OF USE AND POINT OF DIVERSION FOR THIS WATER RIGHT ARE CONTAINED IN A GIS DATABASE FILE ENTITLED "CSKT-MT WATER RIGHTS COMPACT." THIS FILE MAY BE DOWNLOADED FROM THE MONTANA STATE LIBRARY (NRIS.MT.GOV) OR OBTAINED IN HARDCOPY FORM FROM THE OFFICE OF THE ENGINEER OF THE FLATHEAD RESERVATION WATER MANAGEMENT BOARD.

THIS WATER RIGHT HAS NO ARTIFICIAL MEANS OF DIVERSION OR CONTROL OF WATER THAT CAN BE USED TO CONTROL, MANIPULATE OR OTHERWISE AFFECT THE QUANTITY OF WATER AVAILABLE TO SATISFY THIS RIGHT.

THE EXERCISE OF THIS WATER RIGHT IS SUBJECT TO THE TERMS AND CONDITIONS OF THE WATER RIGHTS COMPACT ENTERED INTO BY THE CONFEDERATED SALISH AND KOOTENAI TRIBES, THE STATE OF MONTANA, AND THE UNITED STATES OF AMERICA.

SEE 30052704 MAP EXHIBIT(S) 1.

THIS RIGHT SHALL PERTAIN TO ALL TRIBUTARIES AND SURFACE WATER SOURCES WITHIN THE WATERSHED AREA UPSTREAM OF THE IDENTIFIED POINT OF DIVERSION FOR THIS RIGHT.

THIS IS A NONCONSUMPTIVE INSTREAM FLOW WATER RIGHT; THE PURPOSE AND INSTREAM PLACE OF USE CANNOT BE CHANGED.

Category: INSTREAM - NATURAL

V1.2022_0309 APPENDIX 10

Page 1 of 2

STATE OF MONTANA DEPARTMENT OF NATURAL RESOURCES AND CONSERVATION

1424 9TH AVENUE P.O.BOX 201601 HELENA, MONTANA 59620-1601

GENERAL ABSTRACT

Water Right Number: 76L 30052705 COMPACT

Version: 1 -- ORIGINAL RIGHT

Version Status:

Owners: USA (DEPT OF INTERIOR BUREAU OF INDIAN AFF)

IN TRUST FOR CONFEDERATED SALISH & KOOTENAI

TRIBES

OF MONTANA

911 NE 11TH AVENUE PORTLAND, OR 97232-4169

ALL COMMUNICATION SHALL BE COPIED TO THE CSKT TRIBAL CHAIRMAN AS THE

BENEFICIAL OWNER AT PO BOX 278, PABLO, MT 59855-0278.

Priority Date: TIME IMMEMORIAL
Purpose (use): FISH AND WILDLIFE

Maximum Flow Rate: 3.65 CFS

THE MEASUREMENT POINT FOR THIS WATER RIGHT SHALL BE WITHIN

VALENTINE CREEK (NESE SEC 16 T19N R19W) (LAT 47° 24' 15.12" N LONG 114°

Flow Rate:

0.30 CFS

0' 59.12" W).

Period of Diversion: JANUARY 1 TO JANUARY 31

Maximum Volume:

Source Name: VALENTINE CREEK
Source Type: SURFACE WATER

Point of Diversion and Means of Diversion:

 ID
 Govt Lot
 Qtr Sec
 Sec
 Twp
 Rge
 County

 1
 NESE
 16
 19N
 19W
 LAKE

FEBRUARY 1 TO FEBRUARY 28 Flow Rate: 0.25 CFS MARCH 1 TO MARCH 31 Flow Rate: 0.30 CFS APRIL 1 TO APRIL 30 0.40 CFS Flow Rate: MAY 1 TO MAY 31 2.20 CFS Flow Rate: JUNE 1 TO JUNE 30 Flow Rate: 3.65 CFS JULY 1 TO JULY 31 Flow Rate: 2.20 CFS AUGUST 1 TO AUGUST 31 Flow Rate: 1.10 CFS

SEPTEMBER 1 TO SEPTEMBER 30 Flow Rate: 0.80 CFS
OCTOBER 1 TO OCTOBER 31 Flow Rate: 0.60 CFS
NOVEMBER 1 TO NOVEMBER 30 Flow Rate: 0.40 CFS

DECEMBER 1 TO DECEMBER 31 Flow Rate: 0.40 CFS

Diversion Means: INSTREAM **Diversion Type:** PRIMARY

THE POINT OF DIVERSION IS THE ADMINISTRATION POINT.

Period of Use: JANUARY 1 to DECEMBER 31

Place of Use:

<u>ID</u>	Acres Govt Lot	Qtr Sec	<u>Sec</u>	Twp	<u>Rge</u>	County
1			15	19N	19W	LAKE
2			16	19N	19W	LAKE
3			22	19N	19W	LAKE
4			23	19N	19W	LAKE

Remarks:

THE MAP DATA SOURCE FOR PLACE OF USE AND POINT OF DIVERSION FOR THIS WATER RIGHT ARE CONTAINED IN A GIS DATABASE FILE ENTITLED "CSKT-MT WATER RIGHTS COMPACT." THIS FILE MAY BE DOWNLOADED FROM THE MONTANA STATE LIBRARY (NRIS.MT.GOV) OR OBTAINED IN HARDCOPY FORM FROM THE OFFICE OF THE ENGINEER OF THE FLATHEAD RESERVATION WATER MANAGEMENT BOARD.

SEE 30052705 MAP EXHIBIT(S) 1.

Page 2 of 2

Remarks:

THIS WATER RIGHT HAS NO ARTIFICIAL MEANS OF DIVERSION OR CONTROL OF WATER THAT CAN BE USED TO CONTROL, MANIPULATE OR OTHERWISE AFFECT THE QUANTITY OF WATER AVAILABLE TO SATISFY THIS RIGHT.

THIS RIGHT SHALL PERTAIN TO ALL TRIBUTARIES AND SURFACE WATER SOURCES WITHIN THE WATERSHED AREA UPSTREAM OF THE IDENTIFIED POINT OF DIVERSION FOR THIS RIGHT.

THE EXERCISE OF THIS WATER RIGHT IS SUBJECT TO THE TERMS AND CONDITIONS OF THE WATER RIGHTS COMPACT ENTERED INTO BY THE CONFEDERATED SALISH AND KOOTENAI TRIBES, THE STATE OF MONTANA, AND THE UNITED STATES OF AMERICA.

THIS IS A NONCONSUMPTIVE INSTREAM FLOW WATER RIGHT; THE PURPOSE AND INSTREAM PLACE OF USE CANNOT BE CHANGED.

Category: INSTREAM - NATURAL

V1.2022_0309 APPENDIX 10

Page 1 of 2

STATE OF MONTANA DEPARTMENT OF NATURAL RESOURCES AND CONSERVATION

1424 9TH AVENUE P.O.BOX 201601 HELENA, MONTANA 59620-1601

GENERAL ABSTRACT

Water Right Number: 76L 30052706 COMPACT

Version: 1 -- ORIGINAL RIGHT

Version Status:

Owners: USA (DEPT OF INTERIOR BUREAU OF INDIAN AFF)

IN TRUST FOR CONFEDERATED SALISH & KOOTENAI

TRIBES

OF MONTANA

911 NE 11TH AVENUE PORTLAND, OR 97232-4169

ALL COMMUNICATION SHALL BE COPIED TO THE CSKT TRIBAL CHAIRMAN AS THE

BENEFICIAL OWNER AT PO BOX 278, PABLO, MT 59855-0278.

Priority Date: TIME IMMEMORIAL
Purpose (use): FISH AND WILDLIFE

Maximum Flow Rate: 6.00 CFS

THE MEASUREMENT POINT FOR THIS WATER RIGHT SHALL BE WITHIN POISON OAK CREEK (NWSW SEC 22 T19N R19W) (LAT 47° 23' 20.06" N LONG

114° 0' 36.67" W).

Maximum Volume:

Source Name: POISON OAK CREEK
Source Type: SURFACE WATER

Point of Diversion and Means of Diversion:

IDGovt LotQtr SecSecTwpRgeCounty1NWSW2219N19WLAKE

Period of Diversion: JANUARY 1 TO JANUARY 31 0.50 CFS Flow Rate: FEBRUARY 1 TO FEBRUARY 28 Flow Rate: 0.40 CFS MARCH 1 TO MARCH 31 Flow Rate: 0.50 CFS APRIL 1 TO APRIL 30 Flow Rate: 0.70 CFS MAY 1 TO MAY 31 Flow Rate: 3.70 CFS JUNE 1 TO JUNE 30 Flow Rate: 6.00 CFS JULY 1 TO JULY 31 Flow Rate: 3.60 CFS **AUGUST 1 TO AUGUST 31** Flow Rate: 1.90 CFS SEPTEMBER 1 TO SEPTEMBER 30 Flow Rate: 1.20 CFS

NOVEMBER 1 TO NOVEMBER 30 Flow Rate: 0.70 CFS
DECEMBER 1 TO DECEMBER 31 Flow Rate: 0.70 CFS

Flow Rate:

0.90 CFS

Diversion Means: INSTREAM **Diversion Type:** PRIMARY

THE POINT OF DIVERSION IS THE ADMINISTRATION POINT.

Period of Use: JANUARY 1 to DECEMBER 31

Place of Use:

<u>ID</u>	Acres Govt Lot	<u>Qtr Sec</u>	<u>Sec</u>	<u>Twp</u>	<u>Rge</u>	County
1			22	19N	19W	LAKE
2			23	19N	19W	LAKE
3			26	19N	19W	LAKE
4			27	19N	19W	LAKE

OCTOBER 1 TO OCTOBER 31

Remarks:

THE MAP DATA SOURCE FOR PLACE OF USE AND POINT OF DIVERSION FOR THIS WATER RIGHT ARE CONTAINED IN A GIS DATABASE FILE ENTITLED "CSKT-MT WATER RIGHTS COMPACT." THIS FILE MAY BE DOWNLOADED FROM THE MONTANA STATE LIBRARY (NRIS.MT.GOV) OR OBTAINED IN HARDCOPY FORM FROM THE OFFICE OF THE ENGINEER OF THE FLATHEAD RESERVATION WATER MANAGEMENT BOARD.

THIS WATER RIGHT HAS NO ARTIFICIAL MEANS OF DIVERSION OR CONTROL OF WATER THAT CAN BE USED TO CONTROL, MANIPULATE OR OTHERWISE AFFECT THE QUANTITY OF WATER AVAILABLE TO SATISFY THIS RIGHT.

PROPOSED.V1.2015

V1.2022_0309 APPENDIX 10 Page 2 of 2

Remarks:

SEE 30052706 MAP EXHIBIT(S) 1.

THE EXERCISE OF THIS WATER RIGHT IS SUBJECT TO THE TERMS AND CONDITIONS OF THE WATER RIGHTS COMPACT ENTERED INTO BY THE CONFEDERATED SALISH AND KOOTENAI TRIBES, THE STATE OF MONTANA, AND THE UNITED STATES OF AMERICA.

THIS IS A NONCONSUMPTIVE INSTREAM FLOW WATER RIGHT; THE PURPOSE AND INSTREAM PLACE OF USE CANNOT BE CHANGED.

THIS RIGHT SHALL PERTAIN TO ALL TRIBUTARIES AND SURFACE WATER SOURCES WITHIN THE WATERSHED AREA UPSTREAM OF THE IDENTIFIED POINT OF DIVERSION FOR THIS RIGHT.

1424 9TH AVENUE P.O.BOX 201601 HELENA, MONTANA 59620-1601

GENERAL ABSTRACT

Water Right Number: 76L 30052707 COMPACT

Version: 1 -- ORIGINAL RIGHT

Version Status:

USA (DEPT OF INTERIOR BUREAU OF INDIAN AFF) **Owners:**

IN TRUST FOR CONFEDERATED SALISH & KOOTENAI

TRIBES

OF MONTANA

911 NE 11TH AVENUE PORTLAND, OR 97232-4169

ALL COMMUNICATION SHALL BE COPIED TO THE CSKT TRIBAL CHAIRMAN AS THE

BENEFICIAL OWNER AT PO BOX 278, PABLO, MT 59855-0278.

Priority Date: TIME IMMEMORIAL Purpose (use): FISH AND WILDLIFE

Maximum Flow Rate: 59.40 CFS

THE MEASUREMENT POINT FOR THIS WATER RIGHT SHALL BE WITHIN

ASHLEY CREEK (NESW SEC 34 T19N R19W) (LAT 47° 21' 45.26" N LONG 114° 0'

3.35" W).

Maximum Volume:

Source Name: ASHLEY CREEK

> **Source Type:** SURFACE WATER

THE SOURCE IS A TRIBUTARY OF POST CREEK.

Point of Diversion and Means of Diversion:

<u>ID</u>	Govt Lot	Qtr Sec	<u>Sec</u>	Twp	Rge	County	
1		NESW	34	19N	19W	LAKE	
Period of Divers	sion: JANUARY 1	TO JANUAR	RY 31			Flow Rate:	4.70 CFS
	FEBRUARY	1 TO FEBRU	JARY 2	8		Flow Rate:	4.00 CFS
	MARCH 1 TO	D MARCH 31	l			Flow Rate:	4.70 CFS
	APRIL 1 TO APRIL 30					Flow Rate:	6.60 CFS
	MAY 1 TO MAY 31					Flow Rate:	36.30 CFS
	JUNE 1 TO	JUNE 30				Flow Rate:	59.40 CFS
	JULY 1 TO J	ULY 31				Flow Rate:	35.30 CFS
	AUGUST 1 7	O AUGUST	31			Flow Rate:	18.20 CFS
	SEPTEMBE	R 1 TO SEPT	ГЕМВЕ	R 30		Flow Rate:	12.20 CFS
	OCTOBER 1	то остов	ER 31			Flow Rate:	9.00 CFS
	NOVEMBER	1 TO NOVE	MBER	30		Flow Rate:	7.10 CFS
	DECEMBER	1 TO DECE	MBER	31		Flow Rate:	6.50 CFS
Diversion Mean	s: INSTREAM						
To							

Diversion Type: PRIMARY

THE POINT OF DIVERSION IS THE ADMINISTRATION POINT.

Period of Use: JANUARY 1 to DECEMBER 31

Place of Use:

<u>ID</u>	Acres Govt Lot	Qtr Sec	<u>Sec</u>	<u>Twp</u>	Rge	County
1			30	19N	18W	LAKE
2			31	19N	18W	LAKE
3			25	19N	19W	LAKE
4			26	19N	19W	LAKE
5			27	19N	19W	LAKE
6			34	19N	19W	LAKE

Remarks:

THE MAP DATA SOURCE FOR PLACE OF USE AND POINT OF DIVERSION FOR THIS WATER RIGHT ARE CONTAINED IN A GIS DATABASE FILE ENTITLED "CSKT-MT WATER RIGHTS COMPACT." THIS FILE MAY BE DOWNLOADED FROM THE MONTANA STATE LIBRARY (NRIS.MT.GOV) OR OBTAINED IN HARDCOPY FORM FROM THE OFFICE OF THE ENGINEER OF THE FLATHEAD RESERVATION WATER MANAGEMENT BOARD.

V1.2022_0309 APPENDIX 10 Page 2 of 2

Remarks:

SEE 30052707 MAP EXHIBIT(S) 1.

THIS WATER RIGHT HAS NO ARTIFICIAL MEANS OF DIVERSION OR CONTROL OF WATER THAT CAN BE USED TO CONTROL, MANIPULATE OR OTHERWISE AFFECT THE QUANTITY OF WATER AVAILABLE TO SATISFY THIS RIGHT.

THIS IS A NONCONSUMPTIVE INSTREAM FLOW WATER RIGHT; THE PURPOSE AND INSTREAM PLACE OF USE CANNOT BE CHANGED.

THIS RIGHT SHALL PERTAIN TO ALL TRIBUTARIES AND SURFACE WATER SOURCES WITHIN THE WATERSHED AREA UPSTREAM OF THE IDENTIFIED POINT OF DIVERSION FOR THIS RIGHT.

THE EXERCISE OF THIS WATER RIGHT IS SUBJECT TO THE TERMS AND CONDITIONS OF THE WATER RIGHTS COMPACT ENTERED INTO BY THE CONFEDERATED SALISH AND KOOTENAI TRIBES, THE STATE OF MONTANA, AND THE UNITED STATES OF AMERICA.

1424 9TH AVENUE P.O.BOX 201601 HELENA, MONTANA 59620-1601

GENERAL ABSTRACT

Water Right Number: 76L 30052708 COMPACT

Version: 1 -- ORIGINAL RIGHT

Version Status:

Owners: USA (DEPT OF INTERIOR BUREAU OF INDIAN AFF)

IN TRUST FOR CONFEDERATED SALISH & KOOTENAI

TRIBES

OF MONTANA

911 NE 11TH AVENUE PORTLAND, OR 97232-4169

ALL COMMUNICATION SHALL BE COPIED TO THE CSKT TRIBAL CHAIRMAN AS THE

BENEFICIAL OWNER AT PO BOX 278, PABLO, MT 59855-0278.

Priority Date: TIME IMMEMORIAL
Purpose (use): FISH AND WILDLIFE

Maximum Flow Rate: 134.70 CFS

THE MEASUREMENT POINT FOR THIS WATER RIGHT SHALL BE WITHIN THE UNNAMED TRIBUTARY OF ASHLEY CREEK (SENE SEC 3 T18N R19W) (LAT 47°

20' 59.72" N LONG 113° 59' 43.10" W).

Maximum Volume:

Source Name: UNNAMED TRIBUTARY OF ASHLEY CREEK

Source Type: SURFACE WATER

Point of Diversion and Means of Diversion:

<u>ID</u>	Govt Lot	Qtr Sec	<u>Sec</u>	<u>Twp</u>	Rge	County
1		SENE	3	18N	19W	LAKE

Period of Diversion: JANUARY 1 TO JANUARY 31 0.00 CFS Flow Rate: FEBRUARY 1 TO FEBRUARY 28 Flow Rate: 0.00 CFS MARCH 1 TO MARCH 31 Flow Rate: 0.80 CFS APRIL 1 TO APRIL 30 134.70 CFS Flow Rate: MAY 1 TO MAY 31 Flow Rate: 37.00 CFS JUNE 1 TO JUNE 30 Flow Rate: 17.60 CFS JULY 1 TO JULY 31 Flow Rate: 0.40 CFS **AUGUST 1 TO AUGUST 31** Flow Rate: 0.00 CFS SEPTEMBER 1 TO SEPTEMBER 30 Flow Rate: 0.00 CFS OCTOBER 1 TO OCTOBER 31 Flow Rate: 0.00 CFS **NOVEMBER 1 TO NOVEMBER 30** Flow Rate: 0.00 CFS **DECEMBER 1 TO DECEMBER 31** Flow Rate: 0.00 CFS

Diversion Means: INSTREAM **Diversion Type:** PRIMARY

THE POINT OF DIVERSION IS THE ADMINISTRATION POINT.

Period of Use: JANUARY 1 to DECEMBER 31

Place of Use:

<u>ID</u>	Acres Govt Lot	Qtr Sec	<u>Sec</u>	Twp	Rge	County
1			2	18N	19W	LAKE
2			3	18N	19W	LAKE
3			35	19N	19W	LAKE
4			36	19N	19W	LAKE

Remarks:

THE MAP DATA SOURCE FOR PLACE OF USE AND POINT OF DIVERSION FOR THIS WATER RIGHT ARE CONTAINED IN A GIS DATABASE FILE ENTITLED "CSKT-MT WATER RIGHTS COMPACT." THIS FILE MAY BE DOWNLOADED FROM THE MONTANA STATE LIBRARY (NRIS.MT.GOV) OR OBTAINED IN HARDCOPY FORM FROM THE OFFICE OF THE ENGINEER OF THE FLATHEAD RESERVATION WATER MANAGEMENT BOARD.

SEE 30052708 MAP EXHIBIT(S) 1.

V1.2022_0309 APPENDIX 10 Page 2 of 2

Remarks:

THE EXERCISE OF THIS WATER RIGHT IS SUBJECT TO THE TERMS AND CONDITIONS OF THE WATER RIGHTS COMPACT ENTERED INTO BY THE CONFEDERATED SALISH AND KOOTENAI TRIBES, THE STATE OF MONTANA, AND THE UNITED STATES OF AMERICA.

THIS WATER RIGHT HAS NO ARTIFICIAL MEANS OF DIVERSION OR CONTROL OF WATER THAT CAN BE USED TO CONTROL, MANIPULATE OR OTHERWISE AFFECT THE QUANTITY OF WATER AVAILABLE TO SATISFY THIS RIGHT.

THIS RIGHT SHALL PERTAIN TO ALL TRIBUTARIES AND SURFACE WATER SOURCES WITHIN THE WATERSHED AREA UPSTREAM OF THE IDENTIFIED POINT OF DIVERSION FOR THIS RIGHT.

THIS IS A NONCONSUMPTIVE INSTREAM FLOW WATER RIGHT; THE PURPOSE AND INSTREAM PLACE OF USE CANNOT BE CHANGED.

1424 9TH AVENUE P.O.BOX 201601 HELENA, MONTANA 59620-1601

GENERAL ABSTRACT

Water Right Number: 76L 30052709 COMPACT

Version: 1 -- ORIGINAL RIGHT

Version Status:

Owners: USA (DEPT OF INTERIOR BUREAU OF INDIAN AFF)

IN TRUST FOR CONFEDERATED SALISH & KOOTENAI

TRIBES

OF MONTANA

911 NE 11TH AVENUE PORTLAND, OR 97232-4169

ALL COMMUNICATION SHALL BE COPIED TO THE CSKT TRIBAL CHAIRMAN AS THE

BENEFICIAL OWNER AT PO BOX 278, PABLO, MT 59855-0278.

Priority Date: TIME IMMEMORIAL
Purpose (use): FISH AND WILDLIFE

Maximum Flow Rate: 5.20 CFS

THE MEASUREMENT POINT FOR THIS WATER RIGHT SHALL BE WITHIN NORTH DRY CREEK (SWSW SEC 2 T18N R19W) (LAT 47° 20' 34.91" N LONG 113° 59'

24.54" W).

Maximum Volume:

Source Name: DRY CREEK

Source Type: SURFACE WATER

THE SOURCE IS A TRIBUTARY OF (NORTH) ASHLEY CREEK.

Point of Diversion and Means of Diversion:

Period of Diversion: JANUARY 1 TO JANUARY 31 Flow Rate: 0.40 CFS
FEBRUARY 1 TO FEBRUARY 28 Flow Rate: 0.40 CFS

MARCH 1 TO MARCH 31 Flow Rate: 0.40 CFS APRIL 1 TO APRIL 30 Flow Rate: 0.60 CFS MAY 1 TO MAY 31 Flow Rate: 3.20 CFS JUNE 1 TO JUNE 30 Flow Rate: 5.20 CFS JULY 1 TO JULY 31 Flow Rate: 3.10 CFS AUGUST 1 TO AUGUST 31 Flow Rate: 1.60 CFS SEPTEMBER 1 TO SEPTEMBER 30 Flow Rate: 1.10 CFS OCTOBER 1 TO OCTOBER 31 Flow Rate: 0.80 CFS **NOVEMBER 1 TO NOVEMBER 30** Flow Rate: 0.60 CFS **DECEMBER 1 TO DECEMBER 31** Flow Rate: 0.60 CFS

Diversion Means: INSTREAM **Diversion Type:** PRIMARY

THE POINT OF DIVERSION IS THE ADMINISTRATION POINT.

Period of Use: JANUARY 1 to DECEMBER 31

Place of Use:

<u>ID</u> Acres Govt Lot Qtr Sec <u>Sec</u> <u>Twp</u> Rge **County** 1 1 18N 19W LAKE 2 2 18N 19W **LAKE**

Remarks:

THE MAP DATA SOURCE FOR PLACE OF USE AND POINT OF DIVERSION FOR THIS WATER RIGHT ARE CONTAINED IN A GIS DATABASE FILE ENTITLED "CSKT-MT WATER RIGHTS COMPACT." THIS FILE MAY BE DOWNLOADED FROM THE MONTANA STATE LIBRARY (NRIS.MT.GOV) OR OBTAINED IN HARDCOPY FORM FROM THE OFFICE OF THE ENGINEER OF THE FLATHEAD RESERVATION WATER MANAGEMENT BOARD.

THIS RIGHT SHALL PERTAIN TO ALL TRIBUTARIES AND SURFACE WATER SOURCES WITHIN THE WATERSHED AREA UPSTREAM OF THE IDENTIFIED POINT OF DIVERSION FOR THIS RIGHT.

Page 2 of 2

Remarks:

THIS IS A NONCONSUMPTIVE INSTREAM FLOW WATER RIGHT; THE PURPOSE AND INSTREAM PLACE OF USE CANNOT BE CHANGED.

THE EXERCISE OF THIS WATER RIGHT IS SUBJECT TO THE TERMS AND CONDITIONS OF THE WATER RIGHTS COMPACT ENTERED INTO BY THE CONFEDERATED SALISH AND KOOTENAI TRIBES, THE STATE OF MONTANA, AND THE UNITED STATES OF AMERICA.

THIS WATER RIGHT HAS NO ARTIFICIAL MEANS OF DIVERSION OR CONTROL OF WATER THAT CAN BE USED TO CONTROL, MANIPULATE OR OTHERWISE AFFECT THE QUANTITY OF WATER AVAILABLE TO SATISFY THIS RIGHT.

SEE 30052709 MAP EXHIBIT(S) 1.

1424 9TH AVENUE P.O.BOX 201601 HELENA, MONTANA 59620-1601

GENERAL ABSTRACT

Water Right Number: 76L 30052710 COMPACT

Version: 1 -- ORIGINAL RIGHT

Version Status:

Owners: USA (DEPT OF INTERIOR BUREAU OF INDIAN AFF)

IN TRUST FOR CONFEDERATED SALISH & KOOTENAI

TRIBES

OF MONTANA

911 NE 11TH AVENUE PORTLAND, OR 97232-4169

ALL COMMUNICATION SHALL BE COPIED TO THE CSKT TRIBAL CHAIRMAN AS THE

BENEFICIAL OWNER AT PO BOX 278, PABLO, MT 59855-0278.

Priority Date: TIME IMMEMORIAL
Purpose (use): FISH AND WILDLIFE

Maximum Flow Rate: 222.50 CFS

THE MEASUREMENT POINT FOR THIS WATER RIGHT SHALL BE WITHIN MISSION CREEK (SWNW SEC 14 T18N R19W) (LAT 47° 19' 12.24" N LONG 113°

59' 19.04" W).

Maximum Volume:

Source Name: MISSION CREEK

Source Type: SURFACE WATER

Point of Diversion and Means of Diversion:

<u>ID</u>	Govt Lot	Qtr Sec	<u>Sec</u>	<u>Twp</u>	Rge	County
1		SWNW	14	18N	19W	LAKE

Period of Diversion: JANUARY 1 TO JANUARY 31	Flow Rate:	12.10 CFS
FEBRUARY 1 TO FEBRUARY 28	Flow Rate:	9.10 CFS
MARCH 1 TO MARCH 31	Flow Rate:	12.80 CFS
APRIL 1 TO APRIL 30	Flow Rate:	20.20 CFS
MAY 1 TO MAY 31	Flow Rate:	115.70 CFS
JUNE 1 TO JUNE 30	Flow Rate:	222.50 CFS
JULY 1 TO JULY 31	Flow Rate:	161.40 CFS
AUGUST 1 TO AUGUST 31	Flow Rate:	74.90 CFS
SEPTEMBER 1 TO SEPTEMBER 30	Flow Rate:	38.60 CFS
OCTOBER 1 TO OCTOBER 31	Flow Rate:	28.90 CFS
NOVEMBER 1 TO NOVEMBER 30	Flow Rate:	20.00 CFS
DECEMBER 1 TO DECEMBER 31	Flow Rate:	13.40 CFS

Diversion Means: INSTREAM **Diversion Type:** PRIMARY

THE POINT OF DIVERSION IS THE ADMINISTRATION POINT.

Period of Use: JANUARY 1 to DECEMBER 31

Place of Use:

$\overline{\mathbf{ID}}$	Acres Govt Lo	Qtr Sec	<u>Sec</u>	<u>Twp</u>	<u>Rge</u>	County
1			5	18N	18W	LAKE
2			7	18N	18W	LAKE
3			8	18N	18W	LAKE
4			12	18N	19W	LAKE
5			13	18N	19W	LAKE
6			14	18N	19W	LAKE
7			32	19N	18W	LAKE

Remarks:

V1.2022_0309 APPENDIX 10 Page 2 of 2

Remarks:

THIS WATER RIGHT HAS NO ARTIFICIAL MEANS OF DIVERSION OR CONTROL OF WATER THAT CAN BE USED TO CONTROL, MANIPULATE OR OTHERWISE AFFECT THE QUANTITY OF WATER AVAILABLE TO SATISFY THIS RIGHT.

SEE 30052710 MAP EXHIBIT(S) 1.

THE EXERCISE OF THIS WATER RIGHT IS SUBJECT TO THE TERMS AND CONDITIONS OF THE WATER RIGHTS COMPACT ENTERED INTO BY THE CONFEDERATED SALISH AND KOOTENAI TRIBES, THE STATE OF MONTANA, AND THE UNITED STATES OF AMERICA.

THIS RIGHT SHALL PERTAIN TO ALL TRIBUTARIES AND SURFACE WATER SOURCES WITHIN THE WATERSHED AREA UPSTREAM OF THE IDENTIFIED POINT OF DIVERSION FOR THIS RIGHT.

THIS IS A NONCONSUMPTIVE INSTREAM FLOW WATER RIGHT; THE PURPOSE AND INSTREAM PLACE OF USE CANNOT BE CHANGED.

1424 9TH AVENUE P.O.BOX 201601 HELENA, MONTANA 59620-1601

GENERAL ABSTRACT

Water Right Number: 76L 30052711 COMPACT

Version: 1 -- ORIGINAL RIGHT

Version Status:

Owners: USA (DEPT OF INTERIOR BUREAU OF INDIAN AFF)

IN TRUST FOR CONFEDERATED SALISH & KOOTENAI

TRIBES

OF MONTANA

911 NE 11TH AVENUE PORTLAND, OR 97232-4169

ALL COMMUNICATION SHALL BE COPIED TO THE CSKT TRIBAL CHAIRMAN AS THE

BENEFICIAL OWNER AT PO BOX 278, PABLO, MT 59855-0278.

Priority Date: TIME IMMEMORIAL
Purpose (use): FISH AND WILDLIFE

Maximum Flow Rate: 14.21 CFS

THE MEASUREMENT POINT FOR THIS WATER RIGHT SHALL BE WITHIN THE NORTH FORK OF MIKES CREEK (NESE SEC 22 T18N R19W) (LAT 47° 18' 15.68"

N LONG 113° 59' 44.88" W).

Maximum Volume:

Source Name: MIKES CREEK, NORTH FORK

Source Type: SURFACE WATER

Point of Diversion and Means of Diversion:

<u>ID</u>	Govt Lot	Qtr Sec	<u>Sec</u>	Twp	Rge	County
1		NESE	22	18N	19W	LAKE

Period of Diversion: JANUARY 1 TO JANUARY 31	Flow Rate:	0.92 CFS
FEBRUARY 1 TO FEBRUARY 28	Flow Rate:	1.28 CFS
MARCH 1 TO MARCH 31	Flow Rate:	3.43 CFS
APRIL 1 TO APRIL 30	Flow Rate:	9.33 CFS
MAY 1 TO MAY 31	Flow Rate:	14.21 CFS
JUNE 1 TO JUNE 30	Flow Rate:	7.75 CFS
JULY 1 TO JULY 31	Flow Rate:	3.36 CFS
AUGUST 1 TO AUGUST 31	Flow Rate:	1.59 CFS
SEPTEMBER 1 TO SEPTEMBER 30	Flow Rate:	1.52 CFS
OCTOBER 1 TO OCTOBER 31	Flow Rate:	1.16 CFS
NOVEMBER 1 TO NOVEMBER 30	Flow Rate:	1.22 CFS
DECEMBER 1 TO DECEMBER 31	Flow Rate:	1.04 CFS

Diversion Means: INSTREAM **Diversion Type:** PRIMARY

THE POINT OF DIVERSION IS THE ADMINISTRATION POINT.

Period of Use: JANUARY 1 to DECEMBER 31

Place of Use:

<u>ID</u>	Acres Govt Lot	Qtr Sec	<u>Sec</u>	<u>Twp</u>	Rge	County
1			18	18N	18W	LAKE
2			19	18N	18W	LAKE
3			13	18N	19W	LAKE
4			22	18N	19W	LAKE
5			23	18N	19W	LAKE
6			24	18N	19W	LAKE

Remarks:

Page 2 of 2

Remarks:

THIS IS A NONCONSUMPTIVE INSTREAM FLOW WATER RIGHT; THE PURPOSE AND INSTREAM PLACE OF USE CANNOT BE CHANGED.

SEE 30052711 MAP EXHIBIT(S) 1.

THE EXERCISE OF THIS WATER RIGHT IS SUBJECT TO THE TERMS AND CONDITIONS OF THE WATER RIGHTS COMPACT ENTERED INTO BY THE CONFEDERATED SALISH AND KOOTENAI TRIBES, THE STATE OF MONTANA, AND THE UNITED STATES OF AMERICA.

THIS WATER RIGHT HAS NO ARTIFICIAL MEANS OF DIVERSION OR CONTROL OF WATER THAT CAN BE USED TO CONTROL, MANIPULATE OR OTHERWISE AFFECT THE QUANTITY OF WATER AVAILABLE TO SATISFY THIS RIGHT.

THIS RIGHT SHALL PERTAIN TO ALL TRIBUTARIES AND SURFACE WATER SOURCES WITHIN THE WATERSHED AREA UPSTREAM OF THE IDENTIFIED POINT OF DIVERSION FOR THIS RIGHT.

1424 9TH AVENUE P.O.BOX 201601 HELENA, MONTANA 59620-1601

GENERAL ABSTRACT

Water Right Number: 76L 30052712 COMPACT

Version: 1 -- ORIGINAL RIGHT

Version Status:

Owners: USA (DEPT OF INTERIOR BUREAU OF INDIAN AFF)

IN TRUST FOR CONFEDERATED SALISH & KOOTENAI

TRIBES

OF MONTANA

911 NE 11TH AVENUE PORTLAND, OR 97232-4169

ALL COMMUNICATION SHALL BE COPIED TO THE CSKT TRIBAL CHAIRMAN AS THE

BENEFICIAL OWNER AT PO BOX 278, PABLO, MT 59855-0278.

Priority Date: TIME IMMEMORIAL
Purpose (use): FISH AND WILDLIFE

Maximum Flow Rate: 9.09 CFS

THE MEASUREMENT POINT FOR THIS WATER RIGHT SHALL BE WITHIN THE SOUTH FORK OF MIKES CREEK (SWSW SEC 22 T18N R19W) (LAT 47° 17' 58.58"

N LONG 114° 0' 33.42" W).

Maximum Volume:

Source Name: MIKES CREEK, SOUTH FORK

Source Type: SURFACE WATER

Point of Diversion and Means of Diversion:

<u>ID</u>	Govt Lot	Qtr Sec	<u>Sec</u>	Twp	Rge	County
1		SWSW	22	18N	19W	LAKE

Period of Diversion: JANUARY 1 TO JANUARY 31	Flow Rate:	0.59 CFS
FEBRUARY 1 TO FEBRUARY 28	Flow Rate:	0.82 CFS
MARCH 1 TO MARCH 31	Flow Rate:	2.46 CFS
APRIL 1 TO APRIL 30	Flow Rate:	5.97 CFS
MAY 1 TO MAY 31	Flow Rate:	9.09 CFS
JUNE 1 TO JUNE 30	Flow Rate:	4.95 CFS
JULY 1 TO JULY 31	Flow Rate:	2.15 CFS
AUGUST 1 TO AUGUST 31	Flow Rate:	1.01 CFS
SEPTEMBER 1 TO SEPTEMBER 30	Flow Rate:	0.98 CFS
OCTOBER 1 TO OCTOBER 31	Flow Rate:	0.74 CFS
NOVEMBER 1 TO NOVEMBER 30	Flow Rate:	0.78 CFS
DECEMBER 1 TO DECEMBER 31	Flow Rate:	0.66 CFS

Diversion Means: INSTREAM **Diversion Type:** PRIMARY

THE POINT OF DIVERSION IS THE ADMINISTRATION POINT.

Period of Use: JANUARY 1 to DECEMBER 31

Place of Use:

<u>ID</u>	Acres Govt Lot	Qtr Sec	<u>Sec</u>	<u>Twp</u>	Rge	County
1			22	18N	19W	LAKE
2			23	18N	19W	LAKE
3			24	18N	19W	LAKE
4			26	18N	19W	LAKE
5			27	18N	19W	LAKE

Remarks:

Page 2 of 2

Remarks:

THIS RIGHT SHALL PERTAIN TO ALL TRIBUTARIES AND SURFACE WATER SOURCES WITHIN THE WATERSHED AREA UPSTREAM OF THE IDENTIFIED POINT OF DIVERSION FOR THIS RIGHT.

SEE 30052712 MAP EXHIBIT(S) 1.

THIS IS A NONCONSUMPTIVE INSTREAM FLOW WATER RIGHT; THE PURPOSE AND INSTREAM PLACE OF USE CANNOT BE CHANGED.

THIS WATER RIGHT HAS NO ARTIFICIAL MEANS OF DIVERSION OR CONTROL OF WATER THAT CAN BE USED TO CONTROL, MANIPULATE OR OTHERWISE AFFECT THE QUANTITY OF WATER AVAILABLE TO SATISFY THIS RIGHT.

THE EXERCISE OF THIS WATER RIGHT IS SUBJECT TO THE TERMS AND CONDITIONS OF THE WATER RIGHTS COMPACT ENTERED INTO BY THE CONFEDERATED SALISH AND KOOTENAI TRIBES, THE STATE OF MONTANA, AND THE UNITED STATES OF AMERICA.

1424 9TH AVENUE P.O.BOX 201601 HELENA, MONTANA 59620-1601

GENERAL ABSTRACT

Water Right Number: 76L 30052713 COMPACT

Version: 1 -- ORIGINAL RIGHT

Version Status:

Owners: USA (DEPT OF INTERIOR BUREAU OF INDIAN AFF)

IN TRUST FOR CONFEDERATED SALISH & KOOTENAI

TRIBES

OF MONTANA

911 NE 11TH AVENUE PORTLAND, OR 97232-4169

ALL COMMUNICATION SHALL BE COPIED TO THE CSKT TRIBAL CHAIRMAN AS THE

BENEFICIAL OWNER AT PO BOX 278, PABLO, MT 59855-0278.

Priority Date: TIME IMMEMORIAL
Purpose (use): FISH AND WILDLIFE

Maximum Flow Rate: 146.40 CFS

THE MEASUREMENT POINT FOR THIS WATER RIGHT SHALL BE WITHIN COLD CREEK (NWNW SEC 35 T18N R19W) (LAT 47° 16' 58.12" N LONG 113° 59' 27.05"

0.00 CES

W).

Maximum Volume:

Source Name: COLD CREEK

Source Type: SURFACE WATER

THE SOURCE IS A TRIBUTARY OF DRY CREEK.

Point of Diversion and Means of Diversion:

<u>ID</u>	Govt Lot	Qtr Sec	<u>Sec</u>	Twp	Rge	County
1		NWNW	35	18N	19W	LAKE
Period of Diversion: JANUARY 1 TO JANUARY 31						Flow Rate:

VEISIOII. JANUAINT TO JANUAINT ST	riow Rate.	0.00 Ci 3
FEBRUARY 1 TO FEBRUARY 28	Flow Rate:	0.00 CFS
MARCH 1 TO MARCH 31	Flow Rate:	0.90 CFS
APRIL 1 TO APRIL 30	Flow Rate:	146.40 CFS
MAY 1 TO MAY 31	Flow Rate:	40.20 CFS
JUNE 1 TO JUNE 30	Flow Rate:	19.20 CFS
JULY 1 TO JULY 31	Flow Rate:	0.40 CFS
AUGUST 1 TO AUGUST 31	Flow Rate:	0.00 CFS
SEPTEMBER 1 TO SEPTEMBER 30	Flow Rate:	0.00 CFS
OCTOBER 1 TO OCTOBER 31	Flow Rate:	0.00 CFS
NOVEMBER 1 TO NOVEMBER 30	Flow Rate:	0.00 CFS
DECEMBER 1 TO DECEMBER 31	Flow Rate:	0.00 CFS

Diversion Means: INSTREAM **Diversion Type:** PRIMARY

THE POINT OF DIVERSION IS THE ADMINISTRATION POINT.

Period of Use: JANUARY 1 to DECEMBER 31

Place of Use:

<u>ID</u>	Acres Govt Lot	Qtr Sec	Sec	<u>Twp</u>	Rge	County
1			20	18N	18W	LAKE
2			29	18N	18W	LAKE
3			30	18N	18W	LAKE
4			25	18N	19W	LAKE
5			26	18N	19W	LAKE
6			35	18N	19W	LAKE

Remarks:

Remarks:

SEE 30052713 MAP EXHIBIT(S) 1.

THIS RIGHT SHALL PERTAIN TO ALL TRIBUTARIES AND SURFACE WATER SOURCES WITHIN THE WATERSHED AREA UPSTREAM OF THE IDENTIFIED POINT OF DIVERSION FOR THIS RIGHT.

THIS WATER RIGHT HAS NO ARTIFICIAL MEANS OF DIVERSION OR CONTROL OF WATER THAT CAN BE USED TO CONTROL, MANIPULATE OR OTHERWISE AFFECT THE QUANTITY OF WATER AVAILABLE TO SATISFY THIS RIGHT.

THE EXERCISE OF THIS WATER RIGHT IS SUBJECT TO THE TERMS AND CONDITIONS OF THE WATER RIGHTS COMPACT ENTERED INTO BY THE CONFEDERATED SALISH AND KOOTENAI TRIBES, THE STATE OF MONTANA, AND THE UNITED STATES OF AMERICA.

THIS IS A NONCONSUMPTIVE INSTREAM FLOW WATER RIGHT; THE PURPOSE AND INSTREAM PLACE OF USE CANNOT BE CHANGED.

1424 9TH AVENUE P.O.BOX 201601 HELENA, MONTANA 59620-1601

GENERAL ABSTRACT

Water Right Number: 76L 30052714 COMPACT

Version: 1 -- ORIGINAL RIGHT

Version Status:

Owners: USA (DEPT OF INTERIOR BUREAU OF INDIAN AFF)

IN TRUST FOR CONFEDERATED SALISH & KOOTENAI

TRIBES

OF MONTANA

911 NE 11TH AVENUE PORTLAND, OR 97232-4169

ALL COMMUNICATION SHALL BE COPIED TO THE CSKT TRIBAL CHAIRMAN AS THE

BENEFICIAL OWNER AT PO BOX 278, PABLO, MT 59855-0278.

Priority Date: TIME IMMEMORIAL
Purpose (use): FISH AND WILDLIFE

Maximum Flow Rate: 22.70 CFS

THE MEASUREMENT POINT FOR THIS WATER RIGHT SHALL BE WITHIN

POWER CREEK (SESW SEC 31 T18N R18W) (LAT 47° 16' 19.45" N LONG 113° 56'

34.35" W).

Maximum Volume:

Source Name: POWER CREEK

Source Type: SURFACE WATER

Point of Diversion and Means of Diversion:

 ID
 Govt Lot
 Qtr Sec
 Sec
 Twp
 Rge
 County

 1
 SESW
 31
 18N
 18W
 LAKE

Period of Diversion: JANUARY 1 TO JANUARY 31 Flow Rate: 0.50 CFS

FEBRUARY 1 TO FEBRUARY 28 Flow Rate: 0.40 CFS MARCH 1 TO MARCH 31 Flow Rate: 0.50 CFS APRIL 1 TO APRIL 30 0.80 CFS Flow Rate: MAY 1 TO MAY 31 Flow Rate: 9.10 CFS JUNE 1 TO JUNE 30 Flow Rate: 22.70 CFS JULY 1 TO JULY 31 Flow Rate: 9.20 CFS **AUGUST 1 TO AUGUST 31** Flow Rate: 3.40 CFS SEPTEMBER 1 TO SEPTEMBER 30 Flow Rate: 1.90 CFS OCTOBER 1 TO OCTOBER 31 Flow Rate: 1.30 CFS **NOVEMBER 1 TO NOVEMBER 30** Flow Rate: 0.90 CFS **DECEMBER 1 TO DECEMBER 31** Flow Rate: 0.80 CFS

Diversion Means: INSTREAM **Diversion Type:** PRIMARY

THE POINT OF DIVERSION IS THE ADMINISTRATION POINT.

Period of Use: JANUARY 1 to DECEMBER 31

Place of Use:

<u>ID</u>	Acres G	Fovt Lot	Qtr Sec	<u>Sec</u>	Twp	Rge	County
1				29	18N	18W	LAKE
2				31	18N	18W	LAKE
3				32	18N	18W	LAKE

Remarks:

THE MAP DATA SOURCE FOR PLACE OF USE AND POINT OF DIVERSION FOR THIS WATER RIGHT ARE CONTAINED IN A GIS DATABASE FILE ENTITLED "CSKT-MT WATER RIGHTS COMPACT." THIS FILE MAY BE DOWNLOADED FROM THE MONTANA STATE LIBRARY (NRIS.MT.GOV) OR OBTAINED IN HARDCOPY FORM FROM THE OFFICE OF THE ENGINEER OF THE FLATHEAD RESERVATION WATER MANAGEMENT BOARD.

THIS IS A NONCONSUMPTIVE INSTREAM FLOW WATER RIGHT; THE PURPOSE AND INSTREAM PLACE OF USE CANNOT BE CHANGED.

Page 2 of 2

Remarks:

THIS WATER RIGHT HAS NO ARTIFICIAL MEANS OF DIVERSION OR CONTROL OF WATER THAT CAN BE USED TO CONTROL, MANIPULATE OR OTHERWISE AFFECT THE QUANTITY OF WATER AVAILABLE TO SATISFY THIS RIGHT.

THE EXERCISE OF THIS WATER RIGHT IS SUBJECT TO THE TERMS AND CONDITIONS OF THE WATER RIGHTS COMPACT ENTERED INTO BY THE CONFEDERATED SALISH AND KOOTENAI TRIBES, THE STATE OF MONTANA, AND THE UNITED STATES OF AMERICA.

THIS RIGHT SHALL PERTAIN TO ALL TRIBUTARIES AND SURFACE WATER SOURCES WITHIN THE WATERSHED AREA UPSTREAM OF THE IDENTIFIED POINT OF DIVERSION FOR THIS RIGHT.

SEE 30052714 MAP EXHIBIT(S) 1.

1424 9TH AVENUE P.O.BOX 201601 HELENA, MONTANA 59620-1601

GENERAL ABSTRACT

Water Right Number: 76L 30052715 COMPACT

Version: 1 -- ORIGINAL RIGHT

Version Status:

Owners: USA (DEPT OF INTERIOR BUREAU OF INDIAN AFF)

IN TRUST FOR CONFEDERATED SALISH & KOOTENAI

TRIBES

OF MONTANA

911 NE 11TH AVENUE PORTLAND, OR 97232-4169

ALL COMMUNICATION SHALL BE COPIED TO THE CSKT TRIBAL CHAIRMAN AS THE

BENEFICIAL OWNER AT PO BOX 278, PABLO, MT 59855-0278.

Priority Date: TIME IMMEMORIAL
Purpose (use): FISH AND WILDLIFE

Maximum Flow Rate: 499.80 CFS

THE MEASUREMENT POINT FOR THIS WATER RIGHT SHALL BE WITHIN DRY LAKE CREEK (NWSW SEC 4 T17N R18W) (LAT 47° 15' 33.53" N LONG 113° 54'

15.10" W).

Maximum Volume:

Source Name: DRY LAKE CREEK
Source Type: SURFACE WATER

Point of Diversion and Means of Diversion:

Period of Diversion: JANUARY 1 TO JANUARY 31 0.00 CFS Flow Rate: FEBRUARY 1 TO FEBRUARY 28 Flow Rate: 0.00 CFS MARCH 1 TO MARCH 31 Flow Rate: 2.90 CFS APRIL 1 TO APRIL 30 499.80 CFS Flow Rate: MAY 1 TO MAY 31 137.40 CFS Flow Rate: JUNE 1 TO JUNE 30 Flow Rate: 65.40 CFS JULY 1 TO JULY 31 Flow Rate: 1.50 CFS

AUGUST 1 TO AUGUST 31 Flow Rate: 0.10 CFS
SEPTEMBER 1 TO SEPTEMBER 30 Flow Rate: 0.00 CFS
OCTOBER 1 TO OCTOBER 31 Flow Rate: 0.00 CFS
NOVEMBER 1 TO NOVEMBER 30 Flow Rate: 0.00 CFS

Flow Rate:

0.00 CFS

Diversion Means: INSTREAM **Diversion Type:** PRIMARY

THE POINT OF DIVERSION IS THE ADMINISTRATION POINT.

Period of Use: JANUARY 1 to DECEMBER 31

Place of Use:

<u>ID</u>	Acres Govt Lot	<u>Qtr Sec</u>	<u>Sec</u>	<u>Twp</u>	<u>Rge</u>	County
1			4	17N	18W	LAKE
2			21	18N	18W	LAKE
3			22	18N	18W	LAKE
4			27	18N	18W	LAKE
5			33	18N	18W	LAKE
6			34	18N	18W	LAKE

DECEMBER 1 TO DECEMBER 31

Remarks:

Page 2 of 2

Remarks:

THE EXERCISE OF THIS WATER RIGHT IS SUBJECT TO THE TERMS AND CONDITIONS OF THE WATER RIGHTS COMPACT ENTERED INTO BY THE CONFEDERATED SALISH AND KOOTENAI TRIBES, THE STATE OF MONTANA, AND THE UNITED STATES OF AMERICA.

THIS WATER RIGHT HAS NO ARTIFICIAL MEANS OF DIVERSION OR CONTROL OF WATER THAT CAN BE USED TO CONTROL, MANIPULATE OR OTHERWISE AFFECT THE QUANTITY OF WATER AVAILABLE TO SATISFY THIS RIGHT.

THIS IS A NONCONSUMPTIVE INSTREAM FLOW WATER RIGHT; THE PURPOSE AND INSTREAM PLACE OF USE CANNOT BE CHANGED.

THIS RIGHT SHALL PERTAIN TO ALL TRIBUTARIES AND SURFACE WATER SOURCES WITHIN THE WATERSHED AREA UPSTREAM OF THE IDENTIFIED POINT OF DIVERSION FOR THIS RIGHT.

SEE 30052715 MAP EXHIBIT(S) 1.

1424 9TH AVENUE P.O.BOX 201601 HELENA, MONTANA 59620-1601

GENERAL ABSTRACT

Water Right Number: 76L 30052716 COMPACT

Version: 1 -- ORIGINAL RIGHT

Version Status:

Owners: USA (DEPT OF INTERIOR BUREAU OF INDIAN AFF)

IN TRUST FOR CONFEDERATED SALISH & KOOTENAI

TRIBES

OF MONTANA

911 NE 11TH AVENUE PORTLAND, OR 97232-4169

ALL COMMUNICATION SHALL BE COPIED TO THE CSKT TRIBAL CHAIRMAN AS THE

BENEFICIAL OWNER AT PO BOX 278, PABLO, MT 59855-0278.

Priority Date: TIME IMMEMORIAL
Purpose (use): FISH AND WILDLIFE

Maximum Flow Rate: 27.10 CFS

THE MEASUREMENT POINT FOR THIS WATER RIGHT SHALL BE WITHIN THE UNNAMED TRIBUTARY OF DRY CREEK (SWSE SEC 2 T17N R19W) (LAT 47° 15'

27.24" N LONG 113° 58' 36.10" W).

Maximum Volume:

Source Name: UNNAMED TRIBUTARY OF DRY CREEK

Source Type: SURFACE WATER

Point of Diversion and Means of Diversion:

<u>ID</u>	Govt Lot	Qtr Sec	<u>Sec</u>	Twp	Rge	County
1		SWSE	2	17N	19W	LAKE

Period of Diversion: JANUARY 1 TO JANUARY 31	Flow Rate:	0.00 CFS
FEBRUARY 1 TO FEBRUARY 28	Flow Rate:	0.00 CFS
MARCH 1 TO MARCH 31	Flow Rate:	0.20 CFS
APRIL 1 TO APRIL 30	Flow Rate:	27.10 CFS
MAY 1 TO MAY 31	Flow Rate:	7.40 CFS
JUNE 1 TO JUNE 30	Flow Rate:	3.50 CFS
JULY 1 TO JULY 31	Flow Rate:	0.10 CFS
AUGUST 1 TO AUGUST 31	Flow Rate:	0.00 CFS
SEPTEMBER 1 TO SEPTEMBER 30	Flow Rate:	0.00 CFS
OCTOBER 1 TO OCTOBER 31	Flow Rate:	0.00 CFS
NOVEMBER 1 TO NOVEMBER 30	Flow Rate:	0.00 CFS
DECEMBER 1 TO DECEMBER 31	Flow Rate:	0.00 CFS

Diversion Means: INSTREAM **Diversion Type:** PRIMARY

THE POINT OF DIVERSION IS THE ADMINISTRATION POINT.

Period of Use: JANUARY 1 to DECEMBER 31

Place of Use:

<u> 110</u>	Acres Govt Lo	Qtr Sec	<u>Sec</u>	<u>Twp</u>	<u>Rge</u>	County
1			7	17N	18W	LAKE
2			2	17N	19W	LAKE
3			11	17N	19W	LAKE
4			12	17N	19W	LAKE

Remarks:

THE MAP DATA SOURCE FOR PLACE OF USE AND POINT OF DIVERSION FOR THIS WATER RIGHT ARE CONTAINED IN A GIS DATABASE FILE ENTITLED "CSKT-MT WATER RIGHTS COMPACT." THIS FILE MAY BE DOWNLOADED FROM THE MONTANA STATE LIBRARY (NRIS.MT.GOV) OR OBTAINED IN HARDCOPY FORM FROM THE OFFICE OF THE ENGINEER OF THE FLATHEAD RESERVATION WATER MANAGEMENT BOARD.

THIS RIGHT SHALL PERTAIN TO ALL TRIBUTARIES AND SURFACE WATER SOURCES WITHIN THE WATERSHED AREA UPSTREAM OF THE IDENTIFIED POINT OF DIVERSION FOR THIS RIGHT.

Page 2 of 2

Remarks:

SEE 30052716 MAP EXHIBIT(S) 1.

THIS IS A NONCONSUMPTIVE INSTREAM FLOW WATER RIGHT; THE PURPOSE AND INSTREAM PLACE OF USE CANNOT BE CHANGED.

THIS WATER RIGHT HAS NO ARTIFICIAL MEANS OF DIVERSION OR CONTROL OF WATER THAT CAN BE USED TO CONTROL, MANIPULATE OR OTHERWISE AFFECT THE QUANTITY OF WATER AVAILABLE TO SATISFY THIS RIGHT.

THE EXERCISE OF THIS WATER RIGHT IS SUBJECT TO THE TERMS AND CONDITIONS OF THE WATER RIGHTS COMPACT ENTERED INTO BY THE CONFEDERATED SALISH AND KOOTENAI TRIBES, THE STATE OF MONTANA, AND THE UNITED STATES OF AMERICA.

Category: INSTREAM - NATURAL

V1.2022_0309 APPENDIX 10

Page 1 of 2

STATE OF MONTANA DEPARTMENT OF NATURAL RESOURCES AND CONSERVATION

1424 9TH AVENUE P.O.BOX 201601 HELENA, MONTANA 59620-1601

GENERAL ABSTRACT

Water Right Number: 76L 30052717 COMPACT

Version: 1 -- ORIGINAL RIGHT

Version Status:

Owners: USA (DEPT OF INTERIOR BUREAU OF INDIAN AFF)

IN TRUST FOR CONFEDERATED SALISH & KOOTENAI

TRIBES

OF MONTANA

911 NE 11TH AVENUE PORTLAND, OR 97232-4169

ALL COMMUNICATION SHALL BE COPIED TO THE CSKT TRIBAL CHAIRMAN AS THE

BENEFICIAL OWNER AT PO BOX 278, PABLO, MT 59855-0278.

Priority Date: TIME IMMEMORIAL
Purpose (use): FISH AND WILDLIFE

Maximum Flow Rate: 10.10 CFS

THE MEASUREMENT POINT FOR THIS WATER RIGHT SHALL BE WITHIN THORNE CREEK (NENW SEC 4 T17N R19W) (LAT 47° 16' 6.35" N LONG 114° 1'

36.74" W).

Maximum Volume:

Source Name: THORNE CREEK

Source Type: SURFACE WATER

Point of Diversion and Means of Diversion:

<u>ID</u>	Govt Lot	Qtr Sec	<u>Sec</u>	<u>Twp</u>	Rge	County
1		NENW	4	17N	19W	LAKE

Period of Diversion: JANUARY 1 TO JANUARY 31 0.70 CFS Flow Rate: FEBRUARY 1 TO FEBRUARY 28 Flow Rate: 0.90 CFS MARCH 1 TO MARCH 31 Flow Rate: 2.70 CFS APRIL 1 TO APRIL 30 Flow Rate: 6.70 CFS MAY 1 TO MAY 31 Flow Rate: 10.10 CFS JUNE 1 TO JUNE 30 Flow Rate: 5.50 CFS JULY 1 TO JULY 31 Flow Rate: 2.40 CFS **AUGUST 1 TO AUGUST 31** Flow Rate: 1.10 CFS SEPTEMBER 1 TO SEPTEMBER 30 Flow Rate: 1.10 CFS OCTOBER 1 TO OCTOBER 31 Flow Rate: 0.80 CFS **NOVEMBER 1 TO NOVEMBER 30** Flow Rate: 0.90 CFS

Diversion Means: INSTREAM **Diversion Type:** PRIMARY

THE POINT OF DIVERSION IS THE ADMINISTRATION POINT.

Flow Rate:

0.70 CFS

Period of Use: JANUARY 1 to DECEMBER 31

Place of Use:

<u>ID</u>	Acres Govt L	ot Qtr Sec	<u>Sec</u>	<u>Twp</u>	<u>Rge</u>	County
1			3	17N	19W	LAKE
2			4	17N	19W	LAKE
3			10	17N	19W	LAKE

DECEMBER 1 TO DECEMBER 31

Remarks:

THE MAP DATA SOURCE FOR PLACE OF USE AND POINT OF DIVERSION FOR THIS WATER RIGHT ARE CONTAINED IN A GIS DATABASE FILE ENTITLED "CSKT-MT WATER RIGHTS COMPACT." THIS FILE MAY BE DOWNLOADED FROM THE MONTANA STATE LIBRARY (NRIS.MT.GOV) OR OBTAINED IN HARDCOPY FORM FROM THE OFFICE OF THE ENGINEER OF THE FLATHEAD RESERVATION WATER MANAGEMENT BOARD.

THIS IS A NONCONSUMPTIVE INSTREAM FLOW WATER RIGHT; THE PURPOSE AND INSTREAM PLACE OF USE CANNOT BE CHANGED.

SEE 30052717 MAP EXHIBIT(S) 1.

PROPOSED.V1.2015

Page 2 of 2

Remarks:

THIS WATER RIGHT HAS NO ARTIFICIAL MEANS OF DIVERSION OR CONTROL OF WATER THAT CAN BE USED TO CONTROL, MANIPULATE OR OTHERWISE AFFECT THE QUANTITY OF WATER AVAILABLE TO SATISFY THIS RIGHT.

THIS RIGHT SHALL PERTAIN TO ALL TRIBUTARIES AND SURFACE WATER SOURCES WITHIN THE WATERSHED AREA UPSTREAM OF THE IDENTIFIED POINT OF DIVERSION FOR THIS RIGHT.

THE EXERCISE OF THIS WATER RIGHT IS SUBJECT TO THE TERMS AND CONDITIONS OF THE WATER RIGHTS COMPACT ENTERED INTO BY THE CONFEDERATED SALISH AND KOOTENAI TRIBES, THE STATE OF MONTANA, AND THE UNITED STATES OF AMERICA.

1424 9TH AVENUE P.O.BOX 201601 HELENA, MONTANA 59620-1601

GENERAL ABSTRACT

Water Right Number: 76L 30052718 COMPACT

Version: 1 -- ORIGINAL RIGHT

Version Status:

Owners: USA (DEPT OF INTERIOR BUREAU OF INDIAN AFF)

IN TRUST FOR CONFEDERATED SALISH & KOOTENAI

TRIBES

OF MONTANA

911 NE 11TH AVENUE PORTLAND, OR 97232-4169

ALL COMMUNICATION SHALL BE COPIED TO THE CSKT TRIBAL CHAIRMAN AS THE

BENEFICIAL OWNER AT PO BOX 278, PABLO, MT 59855-0278.

Priority Date: TIME IMMEMORIAL
Purpose (use): FISH AND WILDLIFE

Maximum Flow Rate: 359.06 GPM

THE MEASUREMENT POINT FOR THIS WATER RIGHT SHALL BE WITHIN SABINE CREEK (SESE SEC 32 T18N R19W) (LAT 47° 16' 17.05" N LONG 114° 3' 19.18" W).

Maximum Volume:

Source Name: SABINE CREEK

Source Type: SURFACE WATER

Point of Diversion and Means of Diversion:

<u>ID</u>	Govt Lot	Qtr Sec	<u>Sec</u>	<u>Twp</u>	Rge	County
1		SESE	32	18N	19W	LAKE

Period of Diversion: JANUARY 1 TO JANUARY 31 Flow Rate: 134.65 GPM FEBRUARY 1 TO FEBRUARY 28 Flow Rate: 224.42 GPM MARCH 1 TO MARCH 31 Flow Rate: 179.53 GPM **APRIL 1 TO APRIL 30** Flow Rate: 359 06 GPM MAY 1 TO MAY 31 Flow Rate: 359.06 GPM JUNE 1 TO JUNE 30 359.06 GPM Flow Rate: JULY 1 TO JULY 31 Flow Rate: 179.53 GPM AUGUST 1 TO AUGUST 31 Flow Rate: 134.65 GPM SEPTEMBER 1 TO SEPTEMBER 30 Flow Rate: 89.77 GPM OCTOBER 1 TO OCTOBER 31 Flow Rate: 89.77 GPM **NOVEMBER 1 TO NOVEMBER 30** Flow Rate: 89.77 GPM **DECEMBER 1 TO DECEMBER 31** Flow Rate: 89.77 GPM

Diversion Means: INSTREAM **Diversion Type:** PRIMARY

THE POINT OF DIVERSION IS THE ADMINISTRATION POINT.

Period of Use: JANUARY 1 to DECEMBER 31

Place of Use:

<u>ID</u>	Acres Govt Lot	Qtr Sec	Sec	Twp	Rge	County
1			5	17N	19W	LAKE
2			8	17N	19W	LAKE
3			31	18N	19W	LAKE
4			32	18N	19W	LAKE

Remarks:

THE MAP DATA SOURCE FOR PLACE OF USE AND POINT OF DIVERSION FOR THIS WATER RIGHT ARE CONTAINED IN A GIS DATABASE FILE ENTITLED "CSKT-MT WATER RIGHTS COMPACT." THIS FILE MAY BE DOWNLOADED FROM THE MONTANA STATE LIBRARY (NRIS.MT.GOV) OR OBTAINED IN HARDCOPY FORM FROM THE OFFICE OF THE ENGINEER OF THE FLATHEAD RESERVATION WATER MANAGEMENT BOARD.

THE EXERCISE OF THIS WATER RIGHT IS SUBJECT TO THE TERMS AND CONDITIONS OF THE WATER RIGHTS COMPACT ENTERED INTO BY THE CONFEDERATED SALISH AND KOOTENAI TRIBES, THE STATE OF MONTANA, AND THE UNITED STATES OF AMERICA.

V1.2022_0309 APPENDIX 10 Page 2 of 2

Remarks:

SEE 30052718 MAP EXHIBIT(S) 1.

THIS IS A NONCONSUMPTIVE INSTREAM FLOW WATER RIGHT; THE PURPOSE AND INSTREAM PLACE OF USE CANNOT BE CHANGED.

THIS WATER RIGHT HAS NO ARTIFICIAL MEANS OF DIVERSION OR CONTROL OF WATER THAT CAN BE USED TO CONTROL, MANIPULATE OR OTHERWISE AFFECT THE QUANTITY OF WATER AVAILABLE TO SATISFY THIS RIGHT.

THIS RIGHT SHALL PERTAIN TO ALL TRIBUTARIES AND SURFACE WATER SOURCES WITHIN THE WATERSHED AREA UPSTREAM OF THE IDENTIFIED POINT OF DIVERSION FOR THIS RIGHT.

1424 9TH AVENUE P.O.BOX 201601 HELENA, MONTANA 59620-1601

GENERAL ABSTRACT

Water Right Number: 76L 30052719 COMPACT

Version: 1 -- ORIGINAL RIGHT

Version Status:

Owners: USA (DEPT OF INTERIOR BUREAU OF INDIAN AFF)

IN TRUST FOR CONFEDERATED SALISH & KOOTENAI

TRIBES

OF MONTANA

911 NE 11TH AVENUE PORTLAND, OR 97232-4169

ALL COMMUNICATION SHALL BE COPIED TO THE CSKT TRIBAL CHAIRMAN AS THE

BENEFICIAL OWNER AT PO BOX 278, PABLO, MT 59855-0278.

Priority Date: TIME IMMEMORIAL
Purpose (use): FISH AND WILDLIFE

Maximum Flow Rate: 224.42 GPM

THE MEASUREMENT POINT FOR THIS WATER RIGHT SHALL BE WITHIN MCCOLLUM CREEK (NWSE SEC 36 T18N R20W) (LAT 47° 16' 33.46" N LONG

114° 4' 53.15" W).

Maximum Volume:

Source Name: MCCOLLUM CREEK
Source Type: SURFACE WATER

Point of Diversion and Means of Diversion:

<u>ID</u> <u>Govt Lot</u> <u>Qtr Sec</u> <u>Sec</u> <u>Twp</u> <u>Rge</u> <u>County</u> 1 NWSE 36 18N 20W LAKE

Period of Diversion: JANUARY 1 TO JANUARY 31 Flow Rate: 0.00 GPM

FEBRUARY 1 TO FEBRUARY 28 Flow Rate: 0.00 GPM MARCH 1 TO MARCH 31 Flow Rate: 0.00 GPM **APRIL 1 TO APRIL 30** 224.42 GPM Flow Rate: MAY 1 TO MAY 31 Flow Rate: 44.88 GPM JUNE 1 TO JUNE 30 Flow Rate: 44.88 GPM JULY 1 TO JULY 31 Flow Rate: 0.00 GPM **AUGUST 1 TO AUGUST 31** Flow Rate: 0.00 GPM SEPTEMBER 1 TO SEPTEMBER 30 Flow Rate: 0.00 GPM OCTOBER 1 TO OCTOBER 31 Flow Rate: 0.00 GPM **NOVEMBER 1 TO NOVEMBER 30** Flow Rate: 0.00 GPM **DECEMBER 1 TO DECEMBER 31** Flow Rate: 0.00 GPM

Diversion Means: INSTREAM **Diversion Type:** PRIMARY

THE POINT OF DIVERSION IS THE ADMINISTRATION POINT.

Period of Use: JANUARY 1 to DECEMBER 31

Place of Use:

ΙD Acres Govt Lot **Otr Sec** Twp Rge Sec County 1 17N 20W **LAKE** 1 36 2 18N 20W I AKF

Remarks:

THE MAP DATA SOURCE FOR PLACE OF USE AND POINT OF DIVERSION FOR THIS WATER RIGHT ARE CONTAINED IN A GIS DATABASE FILE ENTITLED "CSKT-MT WATER RIGHTS COMPACT." THIS FILE MAY BE DOWNLOADED FROM THE MONTANA STATE LIBRARY (NRIS.MT.GOV) OR OBTAINED IN HARDCOPY FORM FROM THE OFFICE OF THE ENGINEER OF THE FLATHEAD RESERVATION WATER MANAGEMENT BOARD.

SEE 30052719 MAP EXHIBIT(S) 1.

THIS IS A NONCONSUMPTIVE INSTREAM FLOW WATER RIGHT; THE PURPOSE AND INSTREAM PLACE OF USE CANNOT BE CHANGED.

Page 2 of 2

Remarks:

THIS RIGHT SHALL PERTAIN TO ALL TRIBUTARIES AND SURFACE WATER SOURCES WITHIN THE WATERSHED AREA UPSTREAM OF THE IDENTIFIED POINT OF DIVERSION FOR THIS RIGHT.

THE OWNERS OF THIS WATER RIGHT SHALL BE ENTITLED TO MAKE A CALL TO ENFORCE THIS WATER RIGHT AGAINST ANY WATER RIGHT UPSTREAM OF THE DOWNSTREAM POINT OF THE PROTECTABLE REACH ASSOCIATED WITH THIS WATER RIGHT, EXCEPT FOR THE FOLLOWING WATER RIGHTS: 76L 35091-00

THE EXERCISE OF THIS WATER RIGHT IS SUBJECT TO THE TERMS AND CONDITIONS OF THE WATER RIGHTS COMPACT ENTERED INTO BY THE CONFEDERATED SALISH AND KOOTENAI TRIBES, THE STATE OF MONTANA, AND THE UNITED STATES OF AMERICA.

THIS WATER RIGHT HAS NO ARTIFICIAL MEANS OF DIVERSION OR CONTROL OF WATER THAT CAN BE USED TO CONTROL, MANIPULATE OR OTHERWISE AFFECT THE QUANTITY OF WATER AVAILABLE TO SATISFY THIS RIGHT.

Category: INSTREAM - NATURAL

V1.2022_0309 APPENDIX 10

Page 1 of 2

STATE OF MONTANA DEPARTMENT OF NATURAL RESOURCES AND CONSERVATION

1424 9TH AVENUE P.O.BOX 201601 HELENA, MONTANA 59620-1601

GENERAL ABSTRACT

Water Right Number: 76L 30052720 COMPACT

Version: 1 -- ORIGINAL RIGHT

Version Status:

Owners: USA (DEPT OF INTERIOR BUREAU OF INDIAN AFF)

IN TRUST FOR CONFEDERATED SALISH & KOOTENAI

TRIBES

OF MONTANA

911 NE 11TH AVENUE PORTLAND, OR 97232-4169

ALL COMMUNICATION SHALL BE COPIED TO THE CSKT TRIBAL CHAIRMAN AS THE

BENEFICIAL OWNER AT PO BOX 278, PABLO, MT 59855-0278.

Priority Date: TIME IMMEMORIAL
Purpose (use): FISH AND WILDLIFE

Maximum Flow Rate: 6.30 CFS

THE MEASUREMENT POINT FOR THIS WATER RIGHT SHALL BE WITHIN DEEP DRAW (SWSE SEC 25 T24N R23W) (LAT 47° 48' 22.84" N LONG 114° 28' 58.96"

W).

Maximum Volume:

Source Name: DEEP DRAW

Source Type: SURFACE WATER

Point of Diversion and Means of Diversion:

<u>ID</u>	Govt Lot	Qtr Sec	<u>Sec</u>	<u>Twp</u>	<u>Rge</u>	County
1		SWSE	25	24N	23W	FLATHEAD

Period of Diversion: JANUARY 1 TO JANUARY 31	Flow Rate:	0.10 CFS
FEBRUARY 1 TO FEBRUARY 28	Flow Rate:	0.10 CFS
MARCH 1 TO MARCH 31	Flow Rate:	0.70 CFS
APRIL 1 TO APRIL 30	Flow Rate:	3.00 CFS
MAY 1 TO MAY 31	Flow Rate:	6.30 CFS
JUNE 1 TO JUNE 30	Flow Rate:	2.10 CFS
JULY 1 TO JULY 31	Flow Rate:	0.50 CFS
AUGUST 1 TO AUGUST 31	Flow Rate:	0.20 CFS
SEPTEMBER 1 TO SEPTEMBER 30	Flow Rate:	0.10 CFS
OCTOBER 1 TO OCTOBER 31	Flow Rate:	0.10 CFS
NOVEMBER 1 TO NOVEMBER 30	Flow Rate:	0.10 CFS
DECEMBER 1 TO DECEMBER 31	Flow Rate:	0.10 CFS

Diversion Means: INSTREAM **Diversion Type:** PRIMARY

THE POINT OF DIVERSION IS THE ADMINISTRATION POINT.

Period of Use: JANUARY 1 to DECEMBER 31

Place of Use:

$\underline{\mathbf{ID}}$	Acres	Govt Lot	Qtr Sec	<u>Sec</u>	<u>Twp</u>	Rge	County
1				6	23N	22W	LAKE
2				7	23N	22W	LAKE
3				18	23N	22W	LAKE
4				31	24N	22W	FLATHEAD
5				31	24N	22W	LAKE
6				25	24N	23W	FLATHEAD
7				36	24N	23W	FLATHEAD

Remarks:

Page 2 of 2

Remarks:

THIS RIGHT SHALL PERTAIN TO ALL TRIBUTARIES AND SURFACE WATER SOURCES WITHIN THE WATERSHED AREA UPSTREAM OF THE IDENTIFIED POINT OF DIVERSION FOR THIS RIGHT.

THIS IS A NONCONSUMPTIVE INSTREAM FLOW WATER RIGHT; THE PURPOSE AND INSTREAM PLACE OF USE CANNOT BE CHANGED.

THE EXERCISE OF THIS WATER RIGHT IS SUBJECT TO THE TERMS AND CONDITIONS OF THE WATER RIGHTS COMPACT ENTERED INTO BY THE CONFEDERATED SALISH AND KOOTENAI TRIBES, THE STATE OF MONTANA, AND THE UNITED STATES OF AMERICA.

SEE 30052720 MAP EXHIBIT(S) 1.

THIS WATER RIGHT HAS NO ARTIFICIAL MEANS OF DIVERSION OR CONTROL OF WATER THAT CAN BE USED TO CONTROL, MANIPULATE OR OTHERWISE AFFECT THE QUANTITY OF WATER AVAILABLE TO SATISFY THIS RIGHT.

Page 1 of 2

STATE OF MONTANA DEPARTMENT OF NATURAL RESOURCES AND CONSERVATION

1424 9TH AVENUE P.O.BOX 201601 HELENA, MONTANA 59620-1601

GENERAL ABSTRACT

Water Right Number: 76L 30052721 COMPACT

Version: 1 -- ORIGINAL RIGHT

Version Status:

Owners: USA (DEPT OF INTERIOR BUREAU OF INDIAN AFF)

IN TRUST FOR CONFEDERATED SALISH & KOOTENAI

TRIBES

OF MONTANA

911 NE 11TH AVENUE PORTLAND, OR 97232-4169

ALL COMMUNICATION SHALL BE COPIED TO THE CSKT TRIBAL CHAIRMAN AS THE

BENEFICIAL OWNER AT PO BOX 278, PABLO, MT 59855-0278.

Priority Date: TIME IMMEMORIAL
Purpose (use): FISH AND WILDLIFE

Maximum Flow Rate: 9.30 CFS

THE MEASUREMENT POINT FOR THIS WATER RIGHT SHALL BE WITHIN

CROMWELL CREEK (NWNE SEC 3 T24N R23W) (LAT 47° 52' 29.02" N LONG 114°

31' 37.29" W).

Maximum Volume:

Source Name: CROMWELL CREEK
Source Type: SURFACE WATER

Point of Diversion and Means of Diversion:

<u>ID</u>	Govt Lot	Qtr Sec	Sec	Twp	Rge	County
1		NWNE	3	24N	23W	FLATHEAD

Period of Diversion: JANUARY 1 TO JANUARY 31	Flow Rate:	0.10 CFS
FEBRUARY 1 TO FEBRUARY 28	Flow Rate:	0.10 CFS
MARCH 1 TO MARCH 31	Flow Rate:	3.10 CFS
APRIL 1 TO APRIL 30	Flow Rate:	6.60 CFS
MAY 1 TO MAY 31	Flow Rate:	9.30 CFS
JUNE 1 TO JUNE 30	Flow Rate:	7.60 CFS
JULY 1 TO JULY 31	Flow Rate:	1.20 CFS
AUGUST 1 TO AUGUST 31	Flow Rate:	0.20 CFS
SEPTEMBER 1 TO SEPTEMBER 30	Flow Rate:	0.30 CFS
OCTOBER 1 TO OCTOBER 31	Flow Rate:	0.10 CFS
NOVEMBER 1 TO NOVEMBER 30	Flow Rate:	0.10 CFS
DECEMBER 1 TO DECEMBER 31	Flow Rate:	0.10 CFS

Diversion Means: INSTREAM **Diversion Type:** PRIMARY

THE POINT OF DIVERSION IS THE ADMINISTRATION POINT.

Period of Use: JANUARY 1 to DECEMBER 31

Place of Use:

<u>ID</u>	Acres	Govt Lot	Qtr Sec	<u>Sec</u>	Twp	Rge	County
1				19	24N	22W	FLATHEAD
2				19	24N	22W	LAKE
3				1	24N	23W	FLATHEAD
4				3	24N	23W	FLATHEAD
5				12	24N	23W	FLATHEAD
6				13	24N	23W	FLATHEAD
7				24	24N	23W	FLATHEAD
8				31	25N	22W	FLATHEAD
9				31	25N	22W	LAKE
10				35	25N	23W	FLATHEAD
11				36	25N	23W	FLATHEAD

Remarks:

Page 2 of 2

Remarks:

THE MAP DATA SOURCE FOR PLACE OF USE AND POINT OF DIVERSION FOR THIS WATER RIGHT ARE CONTAINED IN A GIS DATABASE FILE ENTITLED "CSKT-MT WATER RIGHTS COMPACT." THIS FILE MAY BE DOWNLOADED FROM THE MONTANA STATE LIBRARY (NRIS.MT.GOV) OR OBTAINED IN HARDCOPY FORM FROM THE OFFICE OF THE ENGINEER OF THE FLATHEAD RESERVATION WATER MANAGEMENT BOARD.

THIS IS A NONCONSUMPTIVE INSTREAM FLOW WATER RIGHT; THE PURPOSE AND INSTREAM PLACE OF USE CANNOT BE CHANGED.

SEE 30052721 MAP EXHIBIT(S) 1.

THIS RIGHT SHALL PERTAIN TO ALL TRIBUTARIES AND SURFACE WATER SOURCES WITHIN THE WATERSHED AREA UPSTREAM OF THE IDENTIFIED POINT OF DIVERSION FOR THIS RIGHT.

THE EXERCISE OF THIS WATER RIGHT IS SUBJECT TO THE TERMS AND CONDITIONS OF THE WATER RIGHTS COMPACT ENTERED INTO BY THE CONFEDERATED SALISH AND KOOTENAI TRIBES, THE STATE OF MONTANA, AND THE UNITED STATES OF AMERICA.

THIS WATER RIGHT HAS NO ARTIFICIAL MEANS OF DIVERSION OR CONTROL OF WATER THAT CAN BE USED TO CONTROL, MANIPULATE OR OTHERWISE AFFECT THE QUANTITY OF WATER AVAILABLE TO SATISFY THIS RIGHT.

Page 1 of 1

STATE OF MONTANA DEPARTMENT OF NATURAL RESOURCES AND CONSERVATION

1424 9TH AVENUE P.O.BOX 201601 HELENA, MONTANA 59620-1601

GENERAL ABSTRACT

Water Right Number: 76L 30052722 COMPACT

Version: 1 -- ORIGINAL RIGHT

Version Status:

Owners: USA (DEPT OF INTERIOR BUREAU OF INDIAN AFF)

IN TRUST FOR CONFEDERATED SALISH & KOOTENAI

TRIBES

OF MONTANA 911 NE 11TH AVENUE

911 NE 11TH AVENUE PORTLAND, OR 97232-4169

ALL COMMUNICATION SHALL BE COPIED TO THE CSKT TRIBAL CHAIRMAN AS THE

BENEFICIAL OWNER AT PO BOX 278, PABLO, MT 59855-0278.

Priority Date: TIME IMMEMORIAL
Purpose (use): FISH AND WILDLIFE

Maximum Flow Rate: 2.00 CFS

THE MEASUREMENT POINT FOR THIS WATER RIGHT SHALL BE WITHIN SULLIVAN SPRINGS (NWSE SEC 24 T24N R24W) (LAT 47° 49' 26.33" N LONG

114° 36' 46.51" W).

Maximum Volume:

Source Name: SULLIVAN SPRINGS
Source Type: SURFACE WATER

Point of Diversion and Means of Diversion:

<u>ID</u> <u>Govt Lot</u> <u>Qtr Sec</u> <u>Sec</u> <u>Twp</u> <u>Rge</u> <u>County</u> 1 NWSE 24 24N 24W SANDERS

Period of Diversion: JANUARY 1 TO DECEMBER 31 Flow Rate: 2.00 CFS

Diversion Means: INSTREAM **Diversion Type:** PRIMARY

Period of Use: JANUARY 1 to DECEMBER 31

Place of Use:

<u>ID</u> <u>Acres Govt Lot</u> <u>Qtr Sec</u> <u>Sec</u> <u>Twp</u> <u>Rge</u> <u>County</u> 1 24 24N 24W SANDERS

Remarks:

THE MAP DATA SOURCE FOR PLACE OF USE AND POINT OF DIVERSION FOR THIS WATER RIGHT ARE CONTAINED IN A GIS DATABASE FILE ENTITLED "CSKT-MT WATER RIGHTS COMPACT." THIS FILE MAY BE DOWNLOADED FROM THE MONTANA STATE LIBRARY (NRIS.MT.GOV) OR OBTAINED IN HARDCOPY FORM FROM THE OFFICE OF THE ENGINEER OF THE FLATHEAD RESERVATION WATER MANAGEMENT BOARD.

THIS WATER RIGHT HAS NO ARTIFICIAL MEANS OF DIVERSION OR CONTROL OF WATER THAT CAN BE USED TO CONTROL, MANIPULATE OR OTHERWISE AFFECT THE QUANTITY OF WATER AVAILABLE TO SATISFY THIS RIGHT.

SEE 30052722 MAP EXHIBIT(S) 1.

THIS RIGHT SHALL PERTAIN TO ALL TRIBUTARIES AND SURFACE WATER SOURCES WITHIN THE WATERSHED AREA UPSTREAM OF THE IDENTIFIED POINT OF DIVERSION FOR THIS RIGHT.

THIS IS A NONCONSUMPTIVE INSTREAM FLOW WATER RIGHT; THE PURPOSE AND INSTREAM PLACE OF USE CANNOT BE CHANGED.

THE EXERCISE OF THIS WATER RIGHT IS SUBJECT TO THE TERMS AND CONDITIONS OF THE WATER RIGHTS COMPACT ENTERED INTO BY THE CONFEDERATED SALISH AND KOOTENAI TRIBES, THE STATE OF MONTANA. AND THE UNITED STATES OF AMERICA.

Page 1 of 2

STATE OF MONTANA DEPARTMENT OF NATURAL RESOURCES AND CONSERVATION

1424 9TH AVENUE P.O.BOX 201601 HELENA, MONTANA 59620-1601

GENERAL ABSTRACT

Water Right Number: 76L 30052723 COMPACT

Version: 1 -- ORIGINAL RIGHT

Version Status:

Owners: USA (DEPT OF INTERIOR BUREAU OF INDIAN AFF)

IN TRUST FOR CONFEDERATED SALISH & KOOTENAL

TRIBES

OF MONTANA

911 NE 11TH AVENUE PORTLAND, OR 97232-4169

ALL COMMUNICATION SHALL BE COPIED TO THE CSKT TRIBAL CHAIRMAN AS THE

BENEFICIAL OWNER AT PO BOX 278, PABLO, MT 59855-0278.

Priority Date: TIME IMMEMORIAL
Purpose (use): FISH AND WILDLIFE

Maximum Flow Rate: 86.80 CFS

THE MEASUREMENT POINT FOR THIS WATER RIGHT SHALL BE WITHIN MILL CREEK (NWNW SEC 21 T24N R24W) (LAT 47° 49' 52.48" N LONG 114° 41' 7.50"

W).

Maximum Volume:

ID

1

Source Name: MILL CREEK

Source Type: SURFACE WATER

Govt Lot

THE SOURCE IS A TRIBUTARY OF LITTLE BITTERROOT RIVER.

<u>Twp</u>

24N

Rge County

24W SANDERS

Flow Rate:

Flow Rate:

3.30 CFS

2.70 CFS

<u>Sec</u>

21

Point of Diversion and Means of Diversion:

INVVINVV	∠ I	24IN	2400	SAINDERS	
Period of Diversion: JANUARY 1 TO JANUAR	Y 31			Flow Rate:	2.40 CFS
FEBRUARY 1 TO FEBRU	JARY 28	3		Flow Rate:	3.30 CFS
MARCH 1 TO MARCH 31				Flow Rate:	15.40 CFS
APRIL 1 TO APRIL 30				Flow Rate:	49.30 CFS
MAY 1 TO MAY 31				Flow Rate:	86.80 CFS
JUNE 1 TO JUNE 30				Flow Rate:	37.70 CFS
JULY 1 TO JULY 31				Flow Rate:	12.70 CFS
AUGUST 1 TO AUGUST	31			Flow Rate:	5.60 CFS
SEPTEMBER 1 TO SEPT	EMBEF	R 30		Flow Rate:	3.30 CFS
OCTOBER 1 TO OCTOBE	ER 31			Flow Rate:	3.20 CFS

Qtr Sec

VIVIA /VIVA

Diversion Means: INSTREAM **Diversion Type:** PRIMARY

THE POINT OF DIVERSION IS THE ADMINISTRATION POINT.

Period of Use: JANUARY 1 to DECEMBER 31

Place of Use:

<u>ID</u>	Acres	Govt Lot	Qtr Sec	Sec	<u>Twp</u>	Rge	County
1				2	23N	25W	SANDERS
2				3	23N	25W	SANDERS
3				10	23N	25W	SANDERS
4				19	24N	24W	SANDERS
5				20	24N	24W	SANDERS
6				21	24N	24W	SANDERS
7				24	24N	25W	SANDERS
8				25	24N	25W	SANDERS
9				26	24N	25W	SANDERS
10				35	24N	25W	SANDERS

NOVEMBER 1 TO NOVEMBER 30

DECEMBER 1 TO DECEMBER 31

Remarks:

Page 2 of 2

Remarks:

THE MAP DATA SOURCE FOR PLACE OF USE AND POINT OF DIVERSION FOR THIS WATER RIGHT ARE CONTAINED IN A GIS DATABASE FILE ENTITLED "CSKT-MT WATER RIGHTS COMPACT." THIS FILE MAY BE DOWNLOADED FROM THE MONTANA STATE LIBRARY (NRIS.MT.GOV) OR OBTAINED IN HARDCOPY FORM FROM THE OFFICE OF THE ENGINEER OF THE FLATHEAD RESERVATION WATER MANAGEMENT BOARD.

SEE 30052723 MAP EXHIBIT(S) 1.

THIS RIGHT SHALL PERTAIN TO ALL TRIBUTARIES AND SURFACE WATER SOURCES WITHIN THE WATERSHED AREA UPSTREAM OF THE IDENTIFIED POINT OF DIVERSION FOR THIS RIGHT.

THE EXERCISE OF THIS WATER RIGHT IS SUBJECT TO THE TERMS AND CONDITIONS OF THE WATER RIGHTS COMPACT ENTERED INTO BY THE CONFEDERATED SALISH AND KOOTENAI TRIBES, THE STATE OF MONTANA, AND THE UNITED STATES OF AMERICA.

THIS IS A NONCONSUMPTIVE INSTREAM FLOW WATER RIGHT; THE PURPOSE AND INSTREAM PLACE OF USE CANNOT BE CHANGED.

THIS WATER RIGHT HAS NO ARTIFICIAL MEANS OF DIVERSION OR CONTROL OF WATER THAT CAN BE USED TO CONTROL, MANIPULATE OR OTHERWISE AFFECT THE QUANTITY OF WATER AVAILABLE TO SATISFY THIS RIGHT.

1424 9TH AVENUE P.O.BOX 201601 HELENA, MONTANA 59620-1601

GENERAL ABSTRACT

Water Right Number: 76L 30052724 COMPACT

Version: 1 -- ORIGINAL RIGHT

Version Status:

Owners: USA (DEPT OF INTERIOR BUREAU OF INDIAN AFF)

IN TRUST FOR CONFEDERATED SALISH & KOOTENAI

TRIBES

OF MONTANA

911 NE 11TH AVENUE PORTLAND, OR 97232-4169

ALL COMMUNICATION SHALL BE COPIED TO THE CSKT TRIBAL CHAIRMAN AS THE

BENEFICIAL OWNER AT PO BOX 278, PABLO, MT 59855-0278.

Priority Date: TIME IMMEMORIAL
Purpose (use): FISH AND WILDLIFE

Maximum Flow Rate: 8.30 CFS

THE MEASUREMENT POINT FOR THIS WATER RIGHT SHALL BE WITHIN MILL POCKET CREEK (NWNW SEC 34 T24N R24W) (LAT 47° 48′ 9.06″ N LONG 114° 40′

3.13" W).

Maximum Volume:

Source Name: MILL POCKET CREEK
Source Type: SURFACE WATER

Point of Diversion and Means of Diversion:

<u>ID</u>	Govt Lot	Qtr Sec	<u>Sec</u>	Twp	Rge	County
1		NWNW	34	24N	24W	SANDERS

Period of Diversion: JANUARY 1 TO JANUARY 31 0.00 CFS Flow Rate: FEBRUARY 1 TO FEBRUARY 28 Flow Rate: 0.00 CFS MARCH 1 TO MARCH 31 Flow Rate: 0.00 CFS APRIL 1 TO APRIL 30 Flow Rate: 8.30 CFS MAY 1 TO MAY 31 Flow Rate: 2.30 CFS JUNE 1 TO JUNE 30 Flow Rate: 1.10 CFS JULY 1 TO JULY 31 Flow Rate: 0.00 CFS AUGUST 1 TO AUGUST 31 Flow Rate: 0.00 CFS SEPTEMBER 1 TO SEPTEMBER 30 Flow Rate: 0.00 CFS OCTOBER 1 TO OCTOBER 31 Flow Rate: 0.00 CFS **NOVEMBER 1 TO NOVEMBER 30** Flow Rate: 0.00 CFS **DECEMBER 1 TO DECEMBER 31** Flow Rate: 0.00 CFS

Diversion Means: INSTREAM **Diversion Type:** PRIMARY

THE POINT OF DIVERSION IS THE ADMINISTRATION POINT.

Period of Use: JANUARY 1 to DECEMBER 31

Place of Use:

<u>ID</u>	Acres Govt Lot	<u>Qtr Sec</u>	<u>Sec</u>	<u>Twp</u>	<u>Rge</u>	County
1			28	24N	24W	SANDERS
2			29	24N	24W	SANDERS
3			31	24N	24W	SANDERS
4			32	24N	24W	SANDERS
5			33	24N	24W	SANDERS
6			34	24N	24W	SANDERS

Remarks:

Page 2 of 2

Remarks:

THIS RIGHT SHALL PERTAIN TO ALL TRIBUTARIES AND SURFACE WATER SOURCES WITHIN THE WATERSHED AREA UPSTREAM OF THE IDENTIFIED POINT OF DIVERSION FOR THIS RIGHT.

SEE 30052724 MAP EXHIBIT(S) 1.

THIS WATER RIGHT HAS NO ARTIFICIAL MEANS OF DIVERSION OR CONTROL OF WATER THAT CAN BE USED TO CONTROL, MANIPULATE OR OTHERWISE AFFECT THE QUANTITY OF WATER AVAILABLE TO SATISFY THIS RIGHT.

THIS IS A NONCONSUMPTIVE INSTREAM FLOW WATER RIGHT; THE PURPOSE AND INSTREAM PLACE OF USE CANNOT BE CHANGED.

THE EXERCISE OF THIS WATER RIGHT IS SUBJECT TO THE TERMS AND CONDITIONS OF THE WATER RIGHTS COMPACT ENTERED INTO BY THE CONFEDERATED SALISH AND KOOTENAI TRIBES, THE STATE OF MONTANA, AND THE UNITED STATES OF AMERICA.

Page 1 of 2

STATE OF MONTANA DEPARTMENT OF NATURAL RESOURCES AND CONSERVATION

1424 9TH AVENUE P.O.BOX 201601 HELENA, MONTANA 59620-1601

GENERAL ABSTRACT

Water Right Number: 76L 30052725 COMPACT

Version: 1 -- ORIGINAL RIGHT

Version Status:

Owners: USA (DEPT OF INTERIOR BUREAU OF INDIAN AFF)

IN TRUST FOR CONFEDERATED SALISH & KOOTENAI

TRIBES

OF MONTANA

911 NE 11TH AVENUE PORTLAND, OR 97232-4169

ALL COMMUNICATION SHALL BE COPIED TO THE CSKT TRIBAL CHAIRMAN AS THE

BENEFICIAL OWNER AT PO BOX 278, PABLO, MT 59855-0278.

Priority Date: TIME IMMEMORIAL
Purpose (use): FISH AND WILDLIFE

Maximum Flow Rate: 8.80 CFS

THE MEASUREMENT POINT FOR THIS WATER RIGHT SHALL BE WITHIN

SULLIVAN GULCH (SESW SEC 31 T24N R23W) (LAT 47° 47' 24.14" N LONG 114°

35' 43.42" W).

Maximum Volume:

Source Name: SULLIVAN GULCH
Source Type: SURFACE WATER

Point of Diversion and Means of Diversion:

<u>ID</u> <u>Govt Lot</u> <u>Qtr Sec</u> <u>Sec</u> <u>Twp</u> <u>Rge</u> <u>County</u> 1 SESW 31 24N 23W FLATHEAD

Period of Diversion: JANUARY 1 TO JANUARY 31 0.00 CFS Flow Rate: FEBRUARY 1 TO FEBRUARY 28 Flow Rate: 0.00 CFS MARCH 1 TO MARCH 31 Flow Rate: 3.00 CFS APRIL 1 TO APRIL 30 Flow Rate: 7.90 CFS MAY 1 TO MAY 31 Flow Rate: 8.80 CFS JUNE 1 TO JUNE 30 Flow Rate: 4.80 CFS JULY 1 TO JULY 31 Flow Rate: 0.00 CFS AUGUST 1 TO AUGUST 31 Flow Rate: 0.00 CFS SEPTEMBER 1 TO SEPTEMBER 30 Flow Rate: 0.00 CFS OCTOBER 1 TO OCTOBER 31 Flow Rate: 0.00 CFS **NOVEMBER 1 TO NOVEMBER 30** Flow Rate: 0.00 CFS

Diversion Means: INSTREAM **Diversion Type:** PRIMARY

THE POINT OF DIVERSION IS THE ADMINISTRATION POINT.

Flow Rate:

0.00 CFS

Period of Use: JANUARY 1 to DECEMBER 31

Place of Use:

AKE
AKE
\KE
\KE
\KE
ATHEAD
ATHEAD
ATHEAD
ATHEAD
λKE

DECEMBER 1 TO DECEMBER 31

Remarks:

1 ago 2 01 2

Remarks:

THE MAP DATA SOURCE FOR PLACE OF USE AND POINT OF DIVERSION FOR THIS WATER RIGHT ARE CONTAINED IN A GIS DATABASE FILE ENTITLED "CSKT-MT WATER RIGHTS COMPACT." THIS FILE MAY BE DOWNLOADED FROM THE MONTANA STATE LIBRARY (NRIS.MT.GOV) OR OBTAINED IN HARDCOPY FORM FROM THE OFFICE OF THE ENGINEER OF THE FLATHEAD RESERVATION WATER MANAGEMENT BOARD.

SEE 30052725 MAP EXHIBIT(S) 1.

THIS WATER RIGHT HAS NO ARTIFICIAL MEANS OF DIVERSION OR CONTROL OF WATER THAT CAN BE USED TO CONTROL, MANIPULATE OR OTHERWISE AFFECT THE QUANTITY OF WATER AVAILABLE TO SATISFY THIS RIGHT.

THIS IS A NONCONSUMPTIVE INSTREAM FLOW WATER RIGHT; THE PURPOSE AND INSTREAM PLACE OF USE CANNOT BE CHANGED.

THE EXERCISE OF THIS WATER RIGHT IS SUBJECT TO THE TERMS AND CONDITIONS OF THE WATER RIGHTS COMPACT ENTERED INTO BY THE CONFEDERATED SALISH AND KOOTENAI TRIBES, THE STATE OF MONTANA, AND THE UNITED STATES OF AMERICA.

THIS RIGHT SHALL PERTAIN TO ALL TRIBUTARIES AND SURFACE WATER SOURCES WITHIN THE WATERSHED AREA UPSTREAM OF THE IDENTIFIED POINT OF DIVERSION FOR THIS RIGHT.

Category: INSTREAM - NATURAL

V1.2022_0309 APPENDIX 10

Page 1 of 2

STATE OF MONTANA DEPARTMENT OF NATURAL RESOURCES AND CONSERVATION

1424 9TH AVENUE P.O.BOX 201601 HELENA, MONTANA 59620-1601

GENERAL ABSTRACT

Water Right Number: 76L 30052726 COMPACT

Version: 1 -- ORIGINAL RIGHT

Version Status:

Owners: USA (DEPT OF INTERIOR BUREAU OF INDIAN AFF)

IN TRUST FOR CONFEDERATED SALISH & KOOTENAI

TRIBES

OF MONTANA

911 NE 11TH AVENUE PORTLAND, OR 97232-4169

ALL COMMUNICATION SHALL BE COPIED TO THE CSKT TRIBAL CHAIRMAN AS THE

BENEFICIAL OWNER AT PO BOX 278, PABLO, MT 59855-0278.

Priority Date: TIME IMMEMORIAL
Purpose (use): FISH AND WILDLIFE

Maximum Flow Rate: 7.30 CFS

THE MEASUREMENT POINT FOR THIS WATER RIGHT SHALL BE WITHIN DRY FORK CREEK (SWNE SEC 17 T23N R24W) (LAT 47° 45' 20.09" N LONG 114° 41'

47.68" W).

Maximum Volume:

Source Name: DRY FORK CREEK
Source Type: SURFACE WATER

Point of Diversion and Means of Diversion:

IDGovt LotQtr SecSecTwpRgeCounty1SWNE1723N24WSANDERS

SEPTEMBER 1 TO SEPTEMBER 30

DECEMBER 1 TO DECEMBER 31

Period of Diversion: JANUARY 1 TO JANUARY 31 Flow Rate: 0.00 CFS FEBRUARY 1 TO FEBRUARY 28 Flow Rate: 0.00 CFS MARCH 1 TO MARCH 31 Flow Rate: 2.50 CFS APRIL 1 TO APRIL 30 6.50 CFS Flow Rate: MAY 1 TO MAY 31 7.30 CFS Flow Rate: JUNE 1 TO JUNE 30 Flow Rate: 4.00 CFS JULY 1 TO JULY 31 Flow Rate: 0.00 CFS AUGUST 1 TO AUGUST 31 Flow Rate: 0.00 CFS

OCTOBER 1 TO OCTOBER 31 Flow Rate: 0.00 CFS
NOVEMBER 1 TO NOVEMBER 30 Flow Rate: 0.00 CFS

Flow Rate:

Flow Rate:

0.00 CFS

0.00 CFS

Diversion Means: INSTREAM **Diversion Type:** PRIMARY

THE POINT OF DIVERSION IS THE ADMINISTRATION POINT.

Period of Use: JANUARY 1 to DECEMBER 31

Place of Use:

<u>ID</u>	Acres Gov	t Lot Qtr Sec	<u>Sec</u>	<u>Twp</u>	<u>Rge</u>	County
1			17	23N	24W	SANDERS
2			18	23N	24W	SANDERS
3			12	23N	25W	SANDERS
4			13	23N	25W	SANDERS

Remarks:

THE MAP DATA SOURCE FOR PLACE OF USE AND POINT OF DIVERSION FOR THIS WATER RIGHT ARE CONTAINED IN A GIS DATABASE FILE ENTITLED "CSKT-MT WATER RIGHTS COMPACT." THIS FILE MAY BE DOWNLOADED FROM THE MONTANA STATE LIBRARY (NRIS.MT.GOV) OR OBTAINED IN HARDCOPY FORM FROM THE OFFICE OF THE ENGINEER OF THE FLATHEAD RESERVATION WATER MANAGEMENT BOARD.

SEE 30052726 MAP EXHIBIT(S) 1.

Page 2 of 2

Remarks:

THE EXERCISE OF THIS WATER RIGHT IS SUBJECT TO THE TERMS AND CONDITIONS OF THE WATER RIGHTS COMPACT ENTERED INTO BY THE CONFEDERATED SALISH AND KOOTENAI TRIBES, THE STATE OF MONTANA, AND THE UNITED STATES OF AMERICA.

THIS RIGHT SHALL PERTAIN TO ALL TRIBUTARIES AND SURFACE WATER SOURCES WITHIN THE WATERSHED AREA UPSTREAM OF THE IDENTIFIED POINT OF DIVERSION FOR THIS RIGHT.

THIS WATER RIGHT HAS NO ARTIFICIAL MEANS OF DIVERSION OR CONTROL OF WATER THAT CAN BE USED TO CONTROL, MANIPULATE OR OTHERWISE AFFECT THE QUANTITY OF WATER AVAILABLE TO SATISFY THIS RIGHT.

THIS IS A NONCONSUMPTIVE INSTREAM FLOW WATER RIGHT; THE PURPOSE AND INSTREAM PLACE OF USE CANNOT BE CHANGED.

Page 1 of 2

STATE OF MONTANA DEPARTMENT OF NATURAL RESOURCES AND CONSERVATION

1424 9TH AVENUE P.O.BOX 201601 HELENA, MONTANA 59620-1601

GENERAL ABSTRACT

Water Right Number: 76L 30052727 COMPACT

Version: 1 -- ORIGINAL RIGHT

Version Status:

Owners: USA (DEPT OF INTERIOR BUREAU OF INDIAN AFF)

IN TRUST FOR CONFEDERATED SALISH & KOOTENAI

TRIBES

OF MONTANA

911 NE 11TH AVENUE PORTLAND, OR 97232-4169

ALL COMMUNICATION SHALL BE COPIED TO THE CSKT TRIBAL CHAIRMAN AS THE

BENEFICIAL OWNER AT PO BOX 278, PABLO, MT 59855-0278.

Priority Date: TIME IMMEMORIAL
Purpose (use): FISH AND WILDLIFE

Maximum Flow Rate: 7.50 CFS

THE MEASUREMENT POINT FOR THIS WATER RIGHT SHALL BE WITHIN

RATTLESNAKE GULCH (NWNW SEC 30 T23N R23W) (LAT 47° 43' 55.13" N LONG

114° 36' 14.95" W).

Maximum Volume:

Source Name: RATTLESNAKE GULCH **Source Type:** SURFACE WATER

Point of Diversion and Means of Diversion:

IDGovt LotQtr SecSecTwpRgeCounty1NWNW3023N23WSANDERS

Period of Diversion: JANUARY 1 TO JANUARY 31 0.00 CFS Flow Rate: FEBRUARY 1 TO FEBRUARY 28 Flow Rate: 0.00 CFS MARCH 1 TO MARCH 31 Flow Rate: 2.60 CFS APRIL 1 TO APRIL 30 Flow Rate: 6.70 CFS MAY 1 TO MAY 31 Flow Rate: 7.50 CFS JUNE 1 TO JUNE 30 Flow Rate: 4.10 CFS JULY 1 TO JULY 31 Flow Rate: 0.00 CFS **AUGUST 1 TO AUGUST 31** Flow Rate: 0.00 CFS SEPTEMBER 1 TO SEPTEMBER 30 Flow Rate: 0.00 CFS OCTOBER 1 TO OCTOBER 31 Flow Rate: 0.00 CFS **NOVEMBER 1 TO NOVEMBER 30** Flow Rate: 0.00 CFS

Diversion Means: INSTREAM **Diversion Type:** PRIMARY

THE POINT OF DIVERSION IS THE ADMINISTRATION POINT.

Flow Rate:

0.00 CFS

Period of Use: JANUARY 1 to DECEMBER 31

Place of Use:

<u>ID</u>	Acres Govt Lot	Qtr Sec	<u>Sec</u>	Twp	<u>Rge</u>	County
1			14	23N	23W	LAKE
2			15	23N	23W	LAKE
3			16	23N	23W	LAKE
4			17	23N	23W	LAKE
5			19	23N	23W	SANDERS
6			20	23N	23W	LAKE
7			20	23N	23W	SANDERS
8			23	23N	23W	LAKE
9			30	23N	23W	SANDERS

DECEMBER 1 TO DECEMBER 31

Remarks:

Page 2 of 2

Remarks:

THE MAP DATA SOURCE FOR PLACE OF USE AND POINT OF DIVERSION FOR THIS WATER RIGHT ARE CONTAINED IN A GIS DATABASE FILE ENTITLED "CSKT-MT WATER RIGHTS COMPACT." THIS FILE MAY BE DOWNLOADED FROM THE MONTANA STATE LIBRARY (NRIS.MT.GOV) OR OBTAINED IN HARDCOPY FORM FROM THE OFFICE OF THE ENGINEER OF THE FLATHEAD RESERVATION WATER MANAGEMENT BOARD.

THE EXERCISE OF THIS WATER RIGHT IS SUBJECT TO THE TERMS AND CONDITIONS OF THE WATER RIGHTS COMPACT ENTERED INTO BY THE CONFEDERATED SALISH AND KOOTENAI TRIBES, THE STATE OF MONTANA, AND THE UNITED STATES OF AMERICA.

THIS RIGHT SHALL PERTAIN TO ALL TRIBUTARIES AND SURFACE WATER SOURCES WITHIN THE WATERSHED AREA UPSTREAM OF THE IDENTIFIED POINT OF DIVERSION FOR THIS RIGHT.

THIS IS A NONCONSUMPTIVE INSTREAM FLOW WATER RIGHT; THE PURPOSE AND INSTREAM PLACE OF USE CANNOT BE CHANGED.

SEE 30052727 MAP EXHIBIT(S) 1.

THIS WATER RIGHT HAS NO ARTIFICIAL MEANS OF DIVERSION OR CONTROL OF WATER THAT CAN BE USED TO CONTROL, MANIPULATE OR OTHERWISE AFFECT THE QUANTITY OF WATER AVAILABLE TO SATISFY THIS RIGHT.

1424 9TH AVENUE P.O.BOX 201601 HELENA, MONTANA 59620-1601

GENERAL ABSTRACT

Water Right Number: 76L 30052728 COMPACT

Version: 1 -- ORIGINAL RIGHT

Version Status:

Owners: USA (DEPT OF INTERIOR BUREAU OF INDIAN AFF)

IN TRUST FOR CONFEDERATED SALISH & KOOTENAI

TRIBES

OF MONTANA

911 NE 11TH AVENUE PORTLAND, OR 97232-4169

ALL COMMUNICATION SHALL BE COPIED TO THE CSKT TRIBAL CHAIRMAN AS THE

BENEFICIAL OWNER AT PO BOX 278, PABLO, MT 59855-0278.

Priority Date: TIME IMMEMORIAL
Purpose (use): FISH AND WILDLIFE

Maximum Flow Rate: 6.90 CFS

THE MEASUREMENT POINT FOR THIS WATER RIGHT SHALL BE WITHIN FINLEY CREEK (SWNW SEC 28 T23N R24W) (LAT 47° 43' 37.16" N LONG 114° 41' 8.10"

W).

Maximum Volume:

ID

Source Name: FINLEY CREEK

Source Type: SURFACE WATER

Govt Lot

THE SOURCE IS A TRIBUTARY OF DRY FORK CREEK.

Sec

Point of Diversion and Means of Diversion:

1 SWNW 28 23N 24W SANDERS Period of Diversion: JANUARY 1 TO JANUARY 31 Flow Rate: 0.00 CFS FEBRUARY 1 TO FEBRUARY 28 0.00 CFS Flow Rate: MARCH 1 TO MARCH 31 Flow Rate: 0.00 CFS APRIL 1 TO APRIL 30 Flow Rate:

Qtr Sec

6.90 CFS MAY 1 TO MAY 31 Flow Rate: 1.90 CFS JUNE 1 TO JUNE 30 Flow Rate: 0.90 CFS JULY 1 TO JULY 31 Flow Rate: 0.00 CFS AUGUST 1 TO AUGUST 31 Flow Rate: 0.00 CFS SEPTEMBER 1 TO SEPTEMBER 30 Flow Rate: 0.00 CFS OCTOBER 1 TO OCTOBER 31 Flow Rate: 0.00 CFS

<u>Twp</u>

Rge County

NOVEMBER 1 TO NOVEMBER 30 Flow Rate: 0.00 CFS
DECEMBER 1 TO DECEMBER 31 Flow Rate: 0.00 CFS

Diversion Means: INSTREAM **Diversion Type:** PRIMARY

THE POINT OF DIVERSION IS THE ADMINISTRATION POINT.

Period of Use: JANUARY 1 to DECEMBER 31

Place of Use:

<u>ID</u>	Acres Govt Lot	Qtr Sec Sec	<u>Twp</u>	Rge	County
1		28	23N	24W	SANDERS
2		29	23N	24W	SANDERS
3		30	23N	24W	SANDERS

Remarks:

Page 2 of 2

Remarks:

THIS WATER RIGHT HAS NO ARTIFICIAL MEANS OF DIVERSION OR CONTROL OF WATER THAT CAN BE USED TO CONTROL, MANIPULATE OR OTHERWISE AFFECT THE QUANTITY OF WATER AVAILABLE TO SATISFY THIS RIGHT.

THIS RIGHT SHALL PERTAIN TO ALL TRIBUTARIES AND SURFACE WATER SOURCES WITHIN THE WATERSHED AREA UPSTREAM OF THE IDENTIFIED POINT OF DIVERSION FOR THIS RIGHT.

SEE 30052728 MAP EXHIBIT(S) 1.

THE EXERCISE OF THIS WATER RIGHT IS SUBJECT TO THE TERMS AND CONDITIONS OF THE WATER RIGHTS COMPACT ENTERED INTO BY THE CONFEDERATED SALISH AND KOOTENAI TRIBES, THE STATE OF MONTANA, AND THE UNITED STATES OF AMERICA.

THIS IS A NONCONSUMPTIVE INSTREAM FLOW WATER RIGHT; THE PURPOSE AND INSTREAM PLACE OF USE CANNOT BE CHANGED.

Category: INSTREAM - NATURAL

V1.2022_0309 APPENDIX 10

Page 1 of 2

STATE OF MONTANA DEPARTMENT OF NATURAL RESOURCES AND CONSERVATION

1424 9TH AVENUE P.O.BOX 201601 HELENA, MONTANA 59620-1601

GENERAL ABSTRACT

Water Right Number: 76L 30052729 COMPACT

Version: 1 -- ORIGINAL RIGHT

Version Status:

Owners: USA (DEPT OF INTERIOR BUREAU OF INDIAN AFF)

IN TRUST FOR CONFEDERATED SALISH & KOOTENAI

TRIBES

OF MONTANA

911 NE 11TH AVENUE PORTLAND, OR 97232-4169

ALL COMMUNICATION SHALL BE COPIED TO THE CSKT TRIBAL CHAIRMAN AS THE

BENEFICIAL OWNER AT PO BOX 278, PABLO, MT 59855-0278.

Priority Date: TIME IMMEMORIAL
Purpose (use): FISH AND WILDLIFE

Maximum Flow Rate: 179.53 GPM

THE MEASUREMENT POINT FOR THIS WATER RIGHT SHALL BE WITHIN LETZEN GULCH (NENW SEC 4 T22N R24W) (LAT 47° 42' 9.95" N LONG 114° 41'

5.37" W).

Maximum Volume:

Source Name: LETZEN GULCH

Source Type: SURFACE WATER

Point of Diversion and Means of Diversion:

<u>ID</u> <u>Govt Lot</u> <u>Qtr Sec</u> <u>Sec</u> <u>Twp</u> <u>Rge</u> <u>County</u> 1 NENW 4 22N 24W SANDERS

Period of Diversion: JANUARY 1 TO JANUARY 31 Flow Rate: 0.00 GPM

FEBRUARY 1 TO FEBRUARY 28 Flow Rate: 0.00 GPM MARCH 1 TO MARCH 31 Flow Rate: 44.88 GPM **APRIL 1 TO APRIL 30** 179.53 GPM Flow Rate: MAY 1 TO MAY 31 Flow Rate: 179.53 GPM JUNE 1 TO JUNE 30 Flow Rate: 89.77 GPM JULY 1 TO JULY 31 Flow Rate: 0.00 GPM **AUGUST 1 TO AUGUST 31** Flow Rate: 0.00 GPM SEPTEMBER 1 TO SEPTEMBER 30 Flow Rate: 0.00 GPM OCTOBER 1 TO OCTOBER 31 Flow Rate: 0.00 GPM **NOVEMBER 1 TO NOVEMBER 30** Flow Rate: 0.00 GPM **DECEMBER 1 TO DECEMBER 31** Flow Rate: 0.00 GPM

Diversion Means: INSTREAM **Diversion Type:** PRIMARY

THE POINT OF DIVERSION IS THE ADMINISTRATION POINT.

Period of Use: JANUARY 1 to DECEMBER 31

Place of Use:

ΙD **Qtr Sec** Acres Govt Lot Sec Twp Rge County 1 4 22N 24W **SANDERS** 2 **SANDERS** 5 22N 24W

Remarks:

THE MAP DATA SOURCE FOR PLACE OF USE AND POINT OF DIVERSION FOR THIS WATER RIGHT ARE CONTAINED IN A GIS DATABASE FILE ENTITLED "CSKT-MT WATER RIGHTS COMPACT." THIS FILE MAY BE DOWNLOADED FROM THE MONTANA STATE LIBRARY (NRIS.MT.GOV) OR OBTAINED IN HARDCOPY FORM FROM THE OFFICE OF THE ENGINEER OF THE FLATHEAD RESERVATION WATER MANAGEMENT BOARD.

THIS WATER RIGHT HAS NO ARTIFICIAL MEANS OF DIVERSION OR CONTROL OF WATER THAT CAN BE USED TO CONTROL, MANIPULATE OR OTHERWISE AFFECT THE QUANTITY OF WATER AVAILABLE TO SATISFY THIS RIGHT.

SEE 30052729 MAP EXHIBIT(S) 1.

PROPOSED.V1.2015

Page 2 of 2

Remarks:

THE EXERCISE OF THIS WATER RIGHT IS SUBJECT TO THE TERMS AND CONDITIONS OF THE WATER RIGHTS COMPACT ENTERED INTO BY THE CONFEDERATED SALISH AND KOOTENAI TRIBES, THE STATE OF MONTANA, AND THE UNITED STATES OF AMERICA.

THIS RIGHT SHALL PERTAIN TO ALL TRIBUTARIES AND SURFACE WATER SOURCES WITHIN THE WATERSHED AREA UPSTREAM OF THE IDENTIFIED POINT OF DIVERSION FOR THIS RIGHT.

THIS IS A NONCONSUMPTIVE INSTREAM FLOW WATER RIGHT; THE PURPOSE AND INSTREAM PLACE OF USE CANNOT BE CHANGED.

STATE OF MONTANA
DEPARTMENT OF NATURAL RESOURCES AND CONSERVATION

1424 9TH AVENUE P.O.BOX 201601 HELENA, MONTANA 59620-1601

GENERAL ABSTRACT

Water Right Number: 76L 30052730 COMPACT

Version: 1 -- ORIGINAL RIGHT

Version Status:

Owners: USA (DEPT OF INTERIOR BUREAU OF INDIAN AFF)

IN TRUST FOR CONFEDERATED SALISH & KOOTENAI

TRIBES

OF MONTANA

911 NE 11TH AVENUE PORTLAND, OR 97232-4169

ALL COMMUNICATION SHALL BE COPIED TO THE CSKT TRIBAL CHAIRMAN AS THE

BENEFICIAL OWNER AT PO BOX 278, PABLO, MT 59855-0278.

Priority Date: TIME IMMEMORIAL
Purpose (use): FISH AND WILDLIFE

Maximum Flow Rate: 11.50 CFS

THE MEASUREMENT POINT FOR THIS WATER RIGHT SHALL BE WITHIN GARDEN CREEK (SESW SEC 20 T22N R24W) (LAT 47° 38' 49.98" N LONG 114°

42' 14.61" W).

Maximum Volume:

Source Name: GARDEN CREEK

Source Type: SURFACE WATER

Point of Diversion and Means of Diversion:

<u>ID</u>	Govt Lot	Qtr Sec	<u>Sec</u>	Twp	Rge	County
1		SESW	20	22N	24W	SANDERS

Period of Diversion: JANUARY 1 TO JANUARY 31	Flow Rate:	0.00 CFS
FEBRUARY 1 TO FEBRUARY 28	Flow Rate:	0.00 CFS
MARCH 1 TO MARCH 31	Flow Rate:	4.00 CFS
APRIL 1 TO APRIL 30	Flow Rate:	10.20 CFS
MAY 1 TO MAY 31	Flow Rate:	11.50 CFS
JUNE 1 TO JUNE 30	Flow Rate:	6.30 CFS
JULY 1 TO JULY 31	Flow Rate:	0.00 CFS
AUGUST 1 TO AUGUST 31	Flow Rate:	0.00 CFS
SEPTEMBER 1 TO SEPTEMBER 30	Flow Rate:	0.00 CFS
OCTOBER 1 TO OCTOBER 31	Flow Rate:	0.00 CFS
NOVEMBER 1 TO NOVEMBER 30	Flow Rate:	0.00 CFS
DECEMBER 1 TO DECEMBER 31	Flow Rate:	0.00 CFS

Diversion Means: INSTREAM **Diversion Type:** PRIMARY

THE POINT OF DIVERSION IS THE ADMINISTRATION POINT.

Period of Use: JANUARY 1 to DECEMBER 31

Place of Use:

$\underline{\mathbf{ID}}$	Acres Govt Lot	Qtr Sec Sec	ec Twp	Rge	County
1		1	9 22N	24W	SANDERS
2		2	0 22N	24W	SANDERS
3		2	9 22N	24W	SANDERS
4		3	0 22N	24W	SANDERS
5		2	4 22N	25W	SANDERS

Remarks:

THE MAP DATA SOURCE FOR PLACE OF USE AND POINT OF DIVERSION FOR THIS WATER RIGHT ARE CONTAINED IN A GIS DATABASE FILE ENTITLED "CSKT-MT WATER RIGHTS COMPACT." THIS FILE MAY BE DOWNLOADED FROM THE MONTANA STATE LIBRARY (NRIS.MT.GOV) OR OBTAINED IN HARDCOPY FORM FROM THE OFFICE OF THE ENGINEER OF THE FLATHEAD RESERVATION WATER MANAGEMENT BOARD.

Page 2 of 2

Remarks:

THE EXERCISE OF THIS WATER RIGHT IS SUBJECT TO THE TERMS AND CONDITIONS OF THE WATER RIGHTS COMPACT ENTERED INTO BY THE CONFEDERATED SALISH AND KOOTENAI TRIBES, THE STATE OF MONTANA, AND THE UNITED STATES OF AMERICA.

THIS RIGHT SHALL PERTAIN TO ALL TRIBUTARIES AND SURFACE WATER SOURCES WITHIN THE WATERSHED AREA UPSTREAM OF THE IDENTIFIED POINT OF DIVERSION FOR THIS RIGHT.

THIS WATER RIGHT HAS NO ARTIFICIAL MEANS OF DIVERSION OR CONTROL OF WATER THAT CAN BE USED TO CONTROL, MANIPULATE OR OTHERWISE AFFECT THE QUANTITY OF WATER AVAILABLE TO SATISFY THIS RIGHT.

SEE 30052730 MAP EXHIBIT(S) 1.

THIS IS A NONCONSUMPTIVE INSTREAM FLOW WATER RIGHT; THE PURPOSE AND INSTREAM PLACE OF USE CANNOT BE CHANGED.

76L 30052731 Category: INSTREAM - NATURAL V1.2022_0309 APPENDIX 10

Page 1 of 2

STATE OF MONTANA DEPARTMENT OF NATURAL RESOURCES AND CONSERVATION

1424 9TH AVENUE P.O.BOX 201601 HELENA, MONTANA 59620-1601

GENERAL ABSTRACT

Water Right Number: 76L 30052731 COMPACT

Version: 1 -- ORIGINAL RIGHT

Version Status:

Owners: USA (DEPT OF INTERIOR BUREAU OF INDIAN AFF)

IN TRUST FOR CONFEDERATED SALISH & KOOTENAI

TRIBES

OF MONTANA

911 NE 11TH AVENUE PORTLAND, OR 97232-4169

ALL COMMUNICATION SHALL BE COPIED TO THE CSKT TRIBAL CHAIRMAN AS THE

BENEFICIAL OWNER AT PO BOX 278, PABLO, MT 59855-0278.

Priority Date: TIME IMMEMORIAL
Purpose (use): FISH AND WILDLIFE

Maximum Flow Rate: 9.80 CFS

THE MEASUREMENT POINT FOR THIS WATER RIGHT SHALL BE WITHIN HOT SPRINGS CREEK (SWSW SEC 5 T21N R24W) (LAT 47° 36′ 17.20″ N LONG 114°

42' 37.21" W).

Maximum Volume:

Source Name: HOT SPRINGS CREEK
Source Type: SURFACE WATER

Point of Diversion and Means of Diversion:

<u>ID</u> <u>Govt Lot</u> <u>Qtr Sec</u> <u>Sec</u> <u>Twp</u> <u>Rge</u> <u>County</u> 1 SWSW 5 21N 24W SANDERS

Period of Diversion: JANUARY 1 TO JANUARY 31 0.00 CFS Flow Rate: FEBRUARY 1 TO FEBRUARY 28 Flow Rate: 0.00 CFS MARCH 1 TO MARCH 31 Flow Rate: 3.40 CFS **APRIL 1 TO APRIL 30** Flow Rate: 8.70 CFS MAY 1 TO MAY 31 Flow Rate: 9.80 CFS JUNE 1 TO JUNE 30 Flow Rate: 5.30 CFS JULY 1 TO JULY 31 Flow Rate: 0.00 CFS **AUGUST 1 TO AUGUST 31** Flow Rate: 0.00 CFS SEPTEMBER 1 TO SEPTEMBER 30 Flow Rate: 0.00 CFS OCTOBER 1 TO OCTOBER 31 Flow Rate: 0.00 CFS **NOVEMBER 1 TO NOVEMBER 30** Flow Rate: 0.00 CFS

Diversion Means: INSTREAM **Diversion Type:** PRIMARY

THE POINT OF DIVERSION IS THE ADMINISTRATION POINT.

Flow Rate:

0.00 CFS

Period of Use: JANUARY 1 to DECEMBER 31

Place of Use:

$\underline{\mathbf{ID}}$	Acres Govt Lot	Qtr Sec Sec	<u>Twp</u>	Rge	County
1		5	21N	24W	SANDERS
2		6	21N	24W	SANDERS
3		7	21N	24W	SANDERS
4		11	21N	25W	SANDERS
5		12	21N	25W	SANDERS

DECEMBER 1 TO DECEMBER 31

Remarks:

THE MAP DATA SOURCE FOR PLACE OF USE AND POINT OF DIVERSION FOR THIS WATER RIGHT ARE CONTAINED IN A GIS DATABASE FILE ENTITLED "CSKT-MT WATER RIGHTS COMPACT." THIS FILE MAY BE DOWNLOADED FROM THE MONTANA STATE LIBRARY (NRIS.MT.GOV) OR OBTAINED IN HARDCOPY FORM FROM THE OFFICE OF THE ENGINEER OF THE FLATHEAD RESERVATION WATER MANAGEMENT BOARD.

SEE 30052731 MAP EXHIBIT(S) 1.

Remarks:

THIS IS A NONCONSUMPTIVE INSTREAM FLOW WATER RIGHT; THE PURPOSE AND INSTREAM PLACE OF USE CANNOT BE CHANGED.

THIS WATER RIGHT HAS NO ARTIFICIAL MEANS OF DIVERSION OR CONTROL OF WATER THAT CAN BE USED TO CONTROL, MANIPULATE OR OTHERWISE AFFECT THE QUANTITY OF WATER AVAILABLE TO SATISFY THIS RIGHT.

THE EXERCISE OF THIS WATER RIGHT IS SUBJECT TO THE TERMS AND CONDITIONS OF THE WATER RIGHTS COMPACT ENTERED INTO BY THE CONFEDERATED SALISH AND KOOTENAI TRIBES, THE STATE OF MONTANA, AND THE UNITED STATES OF AMERICA.

THE OWNERS OF THIS WATER RIGHT SHALL BE ENTITLED TO MAKE A CALL TO ENFORCE THIS WATER RIGHT AGAINST ANY WATER RIGHT UPSTREAM OF THE DOWNSTREAM POINT OF THE PROTECTABLE REACH ASSOCIATED WITH THIS WATER RIGHT, EXCEPT FOR THE FOLLOWING WATER RIGHTS: 76L 34353-00

THIS RIGHT SHALL PERTAIN TO ALL TRIBUTARIES AND SURFACE WATER SOURCES WITHIN THE WATERSHED AREA UPSTREAM OF THE IDENTIFIED POINT OF DIVERSION FOR THIS RIGHT.

STATE OF MONTANA DEPARTMENT OF NATURAL RESOURCES AND CONSERVATION

1424 9TH AVENUE P.O.BOX 201601 HELENA, MONTANA 59620-1601

GENERAL ABSTRACT

Water Right Number: 76L 30052732 COMPACT

Version: 1 -- ORIGINAL RIGHT

Version Status:

Owners: USA (DEPT OF INTERIOR BUREAU OF INDIAN AFF)

IN TRUST FOR CONFEDERATED SALISH & KOOTENAI

TRIBES

OF MONTANA

911 NE 11TH AVENUE PORTLAND, OR 97232-4169

ALL COMMUNICATION SHALL BE COPIED TO THE CSKT TRIBAL CHAIRMAN AS THE

BENEFICIAL OWNER AT PO BOX 278, PABLO, MT 59855-0278.

Priority Date: TIME IMMEMORIAL
Purpose (use): FISH AND WILDLIFE

Maximum Flow Rate: 2.60 CFS

THE MEASUREMENT POINT FOR THIS WATER RIGHT SHALL BE WITHIN THE NORTH FORK OF HOT SPRINGS CREEK (SENE SEC 5 T21N R24W) (LAT 47° 36'

38.74" N LONG 114° 41' 41.30" W).

Maximum Volume:

Source Name: HOT SPRINGS CREEK, NORTH FORK

Source Type: SURFACE WATER

Point of Diversion and Means of Diversion:

<u>ID</u>	Govt Lot	Qtr Sec	<u>Sec</u>	<u>Twp</u>	Rge	County
1		SENE	5	21N	24W	SANDERS

Period of Diversion: JANUARY 1 TO JANUARY 31 0.00 CFS Flow Rate: FEBRUARY 1 TO FEBRUARY 28 Flow Rate: 0.80 CFS MARCH 1 TO MARCH 31 Flow Rate: 0.70 CFS APRIL 1 TO APRIL 30 2.60 CFS Flow Rate: MAY 1 TO MAY 31 Flow Rate: 1.80 CFS JUNE 1 TO JUNE 30 Flow Rate: 1.00 CFS JULY 1 TO JULY 31 Flow Rate: 0.00 CFS **AUGUST 1 TO AUGUST 31** Flow Rate: 0.00 CFS SEPTEMBER 1 TO SEPTEMBER 30 Flow Rate: 0.00 CFS OCTOBER 1 TO OCTOBER 31 Flow Rate: 0.00 CFS **NOVEMBER 1 TO NOVEMBER 30** Flow Rate: 0.00 CFS **DECEMBER 1 TO DECEMBER 31** Flow Rate: 0.00 CFS

Diversion Means: INSTREAM **Diversion Type:** PRIMARY

THE POINT OF DIVERSION IS THE ADMINISTRATION POINT.

Period of Use: JANUARY 1 to DECEMBER 31

Place of Use:

<u>ID</u>	Acres Govt	<u>Lot</u> <u>Qtr Sec</u>	<u>Sec</u>	<u>Twp</u>	<u>Rge</u>	County
1			5	21N	24W	SANDERS
2			6	21N	24W	SANDERS
3			31	22N	24W	SANDERS
4			36	22N	25W	SANDERS

Remarks:

THE MAP DATA SOURCE FOR PLACE OF USE AND POINT OF DIVERSION FOR THIS WATER RIGHT ARE CONTAINED IN A GIS DATABASE FILE ENTITLED "CSKT-MT WATER RIGHTS COMPACT." THIS FILE MAY BE DOWNLOADED FROM THE MONTANA STATE LIBRARY (NRIS.MT.GOV) OR OBTAINED IN HARDCOPY FORM FROM THE OFFICE OF THE ENGINEER OF THE FLATHEAD RESERVATION WATER MANAGEMENT BOARD.

THIS RIGHT SHALL PERTAIN TO ALL TRIBUTARIES AND SURFACE WATER SOURCES WITHIN THE WATERSHED AREA UPSTREAM OF THE IDENTIFIED POINT OF DIVERSION FOR THIS RIGHT.

Page 2 of 2

Remarks:

SEE 30052732 MAP EXHIBIT(S) 1.

THIS WATER RIGHT HAS NO ARTIFICIAL MEANS OF DIVERSION OR CONTROL OF WATER THAT CAN BE USED TO CONTROL, MANIPULATE OR OTHERWISE AFFECT THE QUANTITY OF WATER AVAILABLE TO SATISFY THIS RIGHT.

THE OWNERS OF THIS WATER RIGHT SHALL BE ENTITLED TO MAKE A CALL TO ENFORCE THIS WATER RIGHT AGAINST ANY WATER RIGHT UPSTREAM OF THE DOWNSTREAM POINT OF THE PROTECTABLE REACH ASSOCIATED WITH THIS WATER RIGHT, EXCEPT FOR THE FOLLOWING WATER RIGHTS: 76L 23421-00

THIS IS A NONCONSUMPTIVE INSTREAM FLOW WATER RIGHT; THE PURPOSE AND INSTREAM PLACE OF USE CANNOT BE CHANGED.

THE EXERCISE OF THIS WATER RIGHT IS SUBJECT TO THE TERMS AND CONDITIONS OF THE WATER RIGHTS COMPACT ENTERED INTO BY THE CONFEDERATED SALISH AND KOOTENAI TRIBES, THE STATE OF MONTANA, AND THE UNITED STATES OF AMERICA.

Category: INSTREAM - NATURAL

V1.2022_0309 APPENDIX 10

Page 1 of 2

STATE OF MONTANA DEPARTMENT OF NATURAL RESOURCES AND CONSERVATION

1424 9TH AVENUE P.O.BOX 201601 HELENA, MONTANA 59620-1601

GENERAL ABSTRACT

Water Right Number: 76L 30052733 COMPACT

Version: 1 -- ORIGINAL RIGHT

Version Status:

Owners: USA (DEPT OF INTERIOR BUREAU OF INDIAN AFF)

IN TRUST FOR CONFEDERATED SALISH & KOOTENAI

TRIBES

OF MONTANA

911 NE 11TH AVENUE PORTLAND, OR 97232-4169

ALL COMMUNICATION SHALL BE COPIED TO THE CSKT TRIBAL CHAIRMAN AS THE

0.00 CFS

BENEFICIAL OWNER AT PO BOX 278, PABLO, MT 59855-0278.

Priority Date: TIME IMMEMORIAL
Purpose (use): FISH AND WILDLIFE

Maximum Flow Rate: 8.90 CFS

THE MEASUREMENT POINT FOR THIS WATER RIGHT SHALL BE WITHIN THE WEST FORK OF COTTONWOOD CREEK (SESW SEC 28 T21N R24W) (LAT 47°

32' 41.05" N LONG 114° 40' 49.04" W).

Maximum Volume:

Source Name: COTTONWOOD CREEK, WEST FORK

Source Type: SURFACE WATER

Point of Diversion and Means of Diversion:

<u>ID</u>	Govt Lot	Qtr Sec	<u>Sec</u>	Twp	Rge	County
1		SESW	28	21N	24W	SANDERS
Period	of Diversion: JANUARY 1 TO) JANUAR	Y 31			Flow Rate:

FEBRUARY 1 TO FEBRUARY 28	Flow Rate:	0.00 CFS
MARCH 1 TO MARCH 31	Flow Rate:	3.10 CFS
APRIL 1 TO APRIL 30	Flow Rate:	8.00 CFS
MAY 1 TO MAY 31	Flow Rate:	8.90 CFS
JUNE 1 TO JUNE 30	Flow Rate:	4.80 CFS
JULY 1 TO JULY 31	Flow Rate:	0.00 CFS
AUGUST 1 TO AUGUST 31	Flow Rate:	0.00 CFS
SEPTEMBER 1 TO SEPTEMBER 30	Flow Rate:	0.00 CFS
OCTOBER 1 TO OCTOBER 31	Flow Rate:	0.00 CFS
NOVEMBER 1 TO NOVEMBER 30	Flow Rate:	0.00 CFS
DECEMBER 1 TO DECEMBER 31	Flow Rate:	0.00 CFS

Diversion Means: INSTREAM **Diversion Type:** PRIMARY

THE POINT OF DIVERSION IS THE ADMINISTRATION POINT.

Period of Use: JANUARY 1 to DECEMBER 31

Place of Use:

<u>ID</u>	Acres Govt Lot	Qtr Sec	<u>Sec</u>	Twp	Rge	County
1			6	20N	24W	SANDERS
2			1	20N	25W	SANDERS
3			28	21N	24W	SANDERS
4			29	21N	24W	SANDERS
5			31	21N	24W	SANDERS
6			32	21N	24W	SANDERS

Remarks:

THE MAP DATA SOURCE FOR PLACE OF USE AND POINT OF DIVERSION FOR THIS WATER RIGHT ARE CONTAINED IN A GIS DATABASE FILE ENTITLED "CSKT-MT WATER RIGHTS COMPACT." THIS FILE MAY BE DOWNLOADED FROM THE MONTANA STATE LIBRARY (NRIS.MT.GOV) OR OBTAINED IN HARDCOPY FORM FROM THE OFFICE OF THE ENGINEER OF THE FLATHEAD RESERVATION WATER MANAGEMENT BOARD.

Page 2 of 2

Remarks:

THIS RIGHT SHALL PERTAIN TO ALL TRIBUTARIES AND SURFACE WATER SOURCES WITHIN THE WATERSHED AREA UPSTREAM OF THE IDENTIFIED POINT OF DIVERSION FOR THIS RIGHT.

THIS IS A NONCONSUMPTIVE INSTREAM FLOW WATER RIGHT; THE PURPOSE AND INSTREAM PLACE OF USE CANNOT BE CHANGED.

THIS WATER RIGHT HAS NO ARTIFICIAL MEANS OF DIVERSION OR CONTROL OF WATER THAT CAN BE USED TO CONTROL, MANIPULATE OR OTHERWISE AFFECT THE QUANTITY OF WATER AVAILABLE TO SATISFY THIS RIGHT.

SEE 30052733 MAP EXHIBIT(S) 1.

THE EXERCISE OF THIS WATER RIGHT IS SUBJECT TO THE TERMS AND CONDITIONS OF THE WATER RIGHTS COMPACT ENTERED INTO BY THE CONFEDERATED SALISH AND KOOTENAI TRIBES, THE STATE OF MONTANA, AND THE UNITED STATES OF AMERICA.

STATE OF MONTANA DEPARTMENT OF NATURAL RESOURCES AND CONSERVATION

1424 9TH AVENUE P.O.BOX 201601 HELENA, MONTANA 59620-1601

GENERAL ABSTRACT

Water Right Number: 76L 30052734 COMPACT

Version: 1 -- ORIGINAL RIGHT

Version Status:

Owners: USA (DEPT OF INTERIOR BUREAU OF INDIAN AFF)

IN TRUST FOR CONFEDERATED SALISH & KOOTENAI

TRIBES

OF MONTANA

911 NE 11TH AVENUE PORTLAND, OR 97232-4169

ALL COMMUNICATION SHALL BE COPIED TO THE CSKT TRIBAL CHAIRMAN AS THE

BENEFICIAL OWNER AT PO BOX 278, PABLO, MT 59855-0278.

Priority Date: TIME IMMEMORIAL
Purpose (use): FISH AND WILDLIFE

Maximum Flow Rate: 22.70 CFS

THE MEASUREMENT POINT FOR THIS WATER RIGHT SHALL BE WITHIN RAINBOW LAKE CREEK (SWSW SEC 36 T21N R25W) (LAT 47° 31' 41.11" N

LONG 114° 44' 57.98" W).

Maximum Volume:

Source Name: RAINBOW LAKE CREEK
Source Type: SURFACE WATER

Point of Diversion and Means of Diversion:

<u>ID</u>	Govt Lot	Qtr Sec	<u>Sec</u>	Twp	Rge	County
1		SWSW	36	21N	25W	SANDERS

Period of Diversion: JANUARY 1 TO JANUARY 31 0.00 CFS Flow Rate: FEBRUARY 1 TO FEBRUARY 28 Flow Rate: 0.00 CFS MARCH 1 TO MARCH 31 Flow Rate: 0.10 CFS APRIL 1 TO APRIL 30 Flow Rate: 22.70 CFS MAY 1 TO MAY 31 Flow Rate: 6.20 CFS JUNE 1 TO JUNE 30 Flow Rate: 3.00 CFS JULY 1 TO JULY 31 Flow Rate: 0.10 CFS AUGUST 1 TO AUGUST 31 Flow Rate: 0.00 CFS SEPTEMBER 1 TO SEPTEMBER 30 Flow Rate: 0.00 CFS OCTOBER 1 TO OCTOBER 31 Flow Rate: 0.00 CFS **NOVEMBER 1 TO NOVEMBER 30** Flow Rate: 0.00 CFS **DECEMBER 1 TO DECEMBER 31** Flow Rate: 0.00 CFS

Diversion Means: INSTREAM **Diversion Type:** PRIMARY

THE POINT OF DIVERSION IS THE ADMINISTRATION POINT.

Period of Use: JANUARY 1 to DECEMBER 31

Place of Use:

<u>ID</u>	Acres Govt Lot	Qtr Sec	<u>Sec</u>	<u>Twp</u>	Rge	County
1			13	21N	25W	SANDERS
2			23	21N	25W	SANDERS
3			24	21N	25W	SANDERS
4			25	21N	25W	SANDERS
5			26	21N	25W	SANDERS
6			36	21N	25W	SANDERS

Remarks:

THE MAP DATA SOURCE FOR PLACE OF USE AND POINT OF DIVERSION FOR THIS WATER RIGHT ARE CONTAINED IN A GIS DATABASE FILE ENTITLED "CSKT-MT WATER RIGHTS COMPACT." THIS FILE MAY BE DOWNLOADED FROM THE MONTANA STATE LIBRARY (NRIS.MT.GOV) OR OBTAINED IN HARDCOPY FORM FROM THE OFFICE OF THE ENGINEER OF THE FLATHEAD RESERVATION WATER MANAGEMENT BOARD.

V1.2022_0309 APPENDIX 10 Page 2 of 2

Remarks:

THIS RIGHT SHALL PERTAIN TO ALL TRIBUTARIES AND SURFACE WATER SOURCES WITHIN THE WATERSHED AREA UPSTREAM OF THE IDENTIFIED POINT OF DIVERSION FOR THIS RIGHT.

THIS IS A NONCONSUMPTIVE INSTREAM FLOW WATER RIGHT; THE PURPOSE AND INSTREAM PLACE OF USE CANNOT BE CHANGED.

THE EXERCISE OF THIS WATER RIGHT IS SUBJECT TO THE TERMS AND CONDITIONS OF THE WATER RIGHTS COMPACT ENTERED INTO BY THE CONFEDERATED SALISH AND KOOTENAI TRIBES, THE STATE OF MONTANA, AND THE UNITED STATES OF AMERICA.

SEE 30052734 MAP EXHIBIT(S) 1.

THIS WATER RIGHT HAS NO ARTIFICIAL MEANS OF DIVERSION OR CONTROL OF WATER THAT CAN BE USED TO CONTROL, MANIPULATE OR OTHERWISE AFFECT THE QUANTITY OF WATER AVAILABLE TO SATISFY THIS RIGHT.

Category: INSTREAM - NATURAL

V1.2022_0309 APPENDIX 10

Page 1 of 2

STATE OF MONTANA DEPARTMENT OF NATURAL RESOURCES AND CONSERVATION

1424 9TH AVENUE P.O.BOX 201601 HELENA, MONTANA 59620-1601

GENERAL ABSTRACT

Water Right Number: 76L 30052735 COMPACT

Version: 1 -- ORIGINAL RIGHT

Version Status:

Owners: USA (DEPT OF INTERIOR BUREAU OF INDIAN AFF)

IN TRUST FOR CONFEDERATED SALISH & KOOTENAI

TRIBES

OF MONTANA

911 NE 11TH AVENUE PORTLAND, OR 97232-4169

ALL COMMUNICATION SHALL BE COPIED TO THE CSKT TRIBAL CHAIRMAN AS THE

BENEFICIAL OWNER AT PO BOX 278, PABLO, MT 59855-0278.

Priority Date: TIME IMMEMORIAL
Purpose (use): FISH AND WILDLIFE

Maximum Flow Rate: 9.60 CFS

THE MEASUREMENT POINT FOR THIS WATER RIGHT SHALL BE WITHIN CAMAS CREEK (SESE SEC 18 T20N R24W) (LAT 47° 29' 17.65" N LONG 114° 41' 44.25"

W).

Maximum Volume:

Source Name: CAMAS CREEK

Source Type: SURFACE WATER

Point of Diversion and Means of Diversion:

<u>ID</u>	Govt Lot	Qtr Sec	<u>Sec</u>	<u>Twp</u>	Rge	County
1		SESE	18	20N	24W	SANDERS

Period of Diversion: JANUARY 1 TO JANUARY 31	Flow Rate:	2.40 CFS
FEBRUARY 1 TO FEBRUARY 28	Flow Rate:	7.90 CFS
MARCH 1 TO MARCH 31	Flow Rate:	3.60 CFS
APRIL 1 TO APRIL 30	Flow Rate:	9.60 CFS
MAY 1 TO MAY 31	Flow Rate:	4.70 CFS
JUNE 1 TO JUNE 30	Flow Rate:	3.50 CFS
JULY 1 TO JULY 31	Flow Rate:	0.50 CFS
AUGUST 1 TO AUGUST 31	Flow Rate:	0.60 CFS
SEPTEMBER 1 TO SEPTEMBER 30	Flow Rate:	0.50 CFS
OCTOBER 1 TO OCTOBER 31	Flow Rate:	0.40 CFS
NOVEMBER 1 TO NOVEMBER 30	Flow Rate:	0.40 CFS
DECEMBER 1 TO DECEMBER 31	Flow Rate:	0.30 CFS

Diversion Means: INSTREAM **Diversion Type:** PRIMARY

THE POINT OF DIVERSION IS THE ADMINISTRATION POINT.

Period of Use: JANUARY 1 to DECEMBER 31

Place of Use:

<u>ID</u>	<u>Acres</u> <u>Go</u>	ovt Lot Qtr Sec	<u>Sec</u>	<u>Twp</u>	<u>Rge</u>	County
1			6	20N	24W	SANDERS
2			7	20N	24W	SANDERS
3			18	20N	24W	SANDERS
4			12	20N	25W	SANDERS

Remarks:

THE MAP DATA SOURCE FOR PLACE OF USE AND POINT OF DIVERSION FOR THIS WATER RIGHT ARE CONTAINED IN A GIS DATABASE FILE ENTITLED "CSKT-MT WATER RIGHTS COMPACT." THIS FILE MAY BE DOWNLOADED FROM THE MONTANA STATE LIBRARY (NRIS.MT.GOV) OR OBTAINED IN HARDCOPY FORM FROM THE OFFICE OF THE ENGINEER OF THE FLATHEAD RESERVATION WATER MANAGEMENT BOARD.

THE EXERCISE OF THIS WATER RIGHT IS SUBJECT TO THE TERMS AND CONDITIONS OF THE WATER RIGHTS COMPACT ENTERED INTO BY THE CONFEDERATED SALISH AND KOOTENAI TRIBES, THE STATE OF MONTANA, AND THE UNITED STATES OF AMERICA.

PROPOSED.V1.2015

V1.2022_0309 APPENDIX 10 Page 2 of 2

Remarks:

SEE 30052735 MAP EXHIBIT(S) 1.

THIS WATER RIGHT HAS NO ARTIFICIAL MEANS OF DIVERSION OR CONTROL OF WATER THAT CAN BE USED TO CONTROL, MANIPULATE OR OTHERWISE AFFECT THE QUANTITY OF WATER AVAILABLE TO SATISFY THIS RIGHT.

THIS RIGHT SHALL PERTAIN TO ALL TRIBUTARIES AND SURFACE WATER SOURCES WITHIN THE WATERSHED AREA UPSTREAM OF THE IDENTIFIED POINT OF DIVERSION FOR THIS RIGHT.

THE OWNERS OF THIS WATER RIGHT SHALL BE ENTITLED TO MAKE A CALL TO ENFORCE THIS WATER RIGHT AGAINST ANY WATER RIGHT UPSTREAM OF THE DOWNSTREAM POINT OF THE PROTECTABLE REACH ASSOCIATED WITH THIS WATER RIGHT, EXCEPT FOR THE FOLLOWING WATER RIGHTS: 76L 46329-00, 76L 46312-00

THIS IS A NONCONSUMPTIVE INSTREAM FLOW WATER RIGHT; THE PURPOSE AND INSTREAM PLACE OF USE CANNOT BE CHANGED.

Page 1 of 2

STATE OF MONTANA DEPARTMENT OF NATURAL RESOURCES AND CONSERVATION

1424 9TH AVENUE P.O.BOX 201601 HELENA, MONTANA 59620-1601

GENERAL ABSTRACT

Water Right Number: 76L 30052736 COMPACT

Version: 1 -- ORIGINAL RIGHT

Version Status:

Owners: USA (DEPT OF INTERIOR BUREAU OF INDIAN AFF)

IN TRUST FOR CONFEDERATED SALISH & KOOTENAI

TRIBES

OF MONTANA

911 NE 11TH AVENUE PORTLAND, OR 97232-4169

ALL COMMUNICATION SHALL BE COPIED TO THE CSKT TRIBAL CHAIRMAN AS THE

BENEFICIAL OWNER AT PO BOX 278, PABLO, MT 59855-0278.

Priority Date: TIME IMMEMORIAL
Purpose (use): FISH AND WILDLIFE

Maximum Flow Rate: 2.30 CFS

THE MEASUREMENT POINT FOR THIS WATER RIGHT SHALL BE WITHIN CLEAR CREEK (NWSE SEC 19 T19N R23W) (LAT 47° 23' 25.65" N LONG 114° 34' 10.23"

W).

Maximum Volume:

ID

Source Name: CLEAR CREEK

Source Type: SURFACE WATER

Govt Lot

THE SOURCE IS A TRIBUTARY OF CAMAS CREEK.

Sec

Point of Diversion and Means of Diversion:

1 NWSE 19 19N 23W SANDERS

Period of Diversion: JANUARY 1 TO JANUARY 31 Flow Rate: 0.10 CFS

FEBRUARY 1 TO FEBRUARY 28 Flow Rate: 0.20 CFS

Qtr Sec

MARCH 1 TO MARCH 31 Flow Rate: 0.80 CFS APRIL 1 TO APRIL 30 Flow Rate: 1.30 CFS MAY 1 TO MAY 31 Flow Rate: 2.30 CFS JUNE 1 TO JUNE 30 Flow Rate: 1.90 CFS JULY 1 TO JULY 31 Flow Rate: 0.60 CFS AUGUST 1 TO AUGUST 31 Flow Rate: 0.30 CFS SEPTEMBER 1 TO SEPTEMBER 30 Flow Rate: 0.20 CFS OCTOBER 1 TO OCTOBER 31 Flow Rate: 0.30 CFS **NOVEMBER 1 TO NOVEMBER 30** Flow Rate: 0.20 CFS **DECEMBER 1 TO DECEMBER 31** Flow Rate: 0.10 CFS

<u>Twp</u>

Rge County

Diversion Means: INSTREAM **Diversion Type:** PRIMARY

THE POINT OF DIVERSION IS THE ADMINISTRATION POINT.

Period of Use: JANUARY 1 to DECEMBER 31

Place of Use:

<u>ID</u>	Acres	Govt Lot	Qtr Sec	Sec	Twp	Rge	County
1				19	19N	23W	SANDERS
2				19	19N	24W	SANDERS
3				20	19N	24W	SANDERS
4				21	19N	24W	SANDERS
5				22	19N	24W	SANDERS
6				23	19N	24W	SANDERS
7				24	19N	24W	SANDERS
8				25	19N	24W	SANDERS
9				26	19N	24W	SANDERS

Remarks:

Remarks:

THE MAP DATA SOURCE FOR PLACE OF USE AND POINT OF DIVERSION FOR THIS WATER RIGHT ARE CONTAINED IN A GIS DATABASE FILE ENTITLED "CSKT-MT WATER RIGHTS COMPACT." THIS FILE MAY BE DOWNLOADED FROM THE MONTANA STATE LIBRARY (NRIS.MT.GOV) OR OBTAINED IN HARDCOPY FORM FROM THE OFFICE OF THE ENGINEER OF THE FLATHEAD RESERVATION WATER MANAGEMENT BOARD.

THIS RIGHT SHALL PERTAIN TO ALL TRIBUTARIES AND SURFACE WATER SOURCES WITHIN THE WATERSHED AREA UPSTREAM OF THE IDENTIFIED POINT OF DIVERSION FOR THIS RIGHT.

THE OWNERS OF THIS WATER RIGHT SHALL BE ENTITLED TO MAKE A CALL TO ENFORCE THIS WATER RIGHT AGAINST ANY WATER RIGHT UPSTREAM OF THE DOWNSTREAM POINT OF THE PROTECTABLE REACH ASSOCIATED WITH THIS WATER RIGHT, EXCEPT FOR THE FOLLOWING WATER RIGHTS: 76L 45201-00

THIS IS A NONCONSUMPTIVE INSTREAM FLOW WATER RIGHT; THE PURPOSE AND INSTREAM PLACE OF USE CANNOT BE CHANGED.

THIS WATER RIGHT HAS NO ARTIFICIAL MEANS OF DIVERSION OR CONTROL OF WATER THAT CAN BE USED TO CONTROL, MANIPULATE OR OTHERWISE AFFECT THE QUANTITY OF WATER AVAILABLE TO SATISFY THIS RIGHT.

SEE 30052736 MAP EXHIBIT(S) 1.

THE EXERCISE OF THIS WATER RIGHT IS SUBJECT TO THE TERMS AND CONDITIONS OF THE WATER RIGHTS COMPACT ENTERED INTO BY THE CONFEDERATED SALISH AND KOOTENAI TRIBES, THE STATE OF MONTANA, AND THE UNITED STATES OF AMERICA.

Category: INSTREAM - NATURAL

V1.2022_0309 APPENDIX 10

Page 1 of 2

STATE OF MONTANA DEPARTMENT OF NATURAL RESOURCES AND CONSERVATION

1424 9TH AVENUE P.O.BOX 201601 HELENA, MONTANA 59620-1601

GENERAL ABSTRACT

Water Right Number: 76L 30052737 COMPACT

Version: 1 -- ORIGINAL RIGHT

Version Status:

Owners: USA (DEPT OF INTERIOR BUREAU OF INDIAN AFF)

IN TRUST FOR CONFEDERATED SALISH & KOOTENAI

TRIBES

OF MONTANA

911 NE 11TH AVENUE PORTLAND, OR 97232-4169

ALL COMMUNICATION SHALL BE COPIED TO THE CSKT TRIBAL CHAIRMAN AS THE

BENEFICIAL OWNER AT PO BOX 278, PABLO, MT 59855-0278.

Priority Date: TIME IMMEMORIAL
Purpose (use): FISH AND WILDLIFE

Maximum Flow Rate: 12.90 CFS

THE MEASUREMENT POINT FOR THIS WATER RIGHT SHALL BE WITHIN THE WEST FORK OF REVAIS CREEK (NESW SEC 4 T17N R22W) (LAT 47° 15' 39.58"

0.50 CES

N LONG 114° 24' 29.24" W).

Maximum Volume:

Source Name: REVAIS CREEK, WEST FORK

Source Type: SURFACE WATER

Point of Diversion and Means of Diversion:

<u>ID</u>	Govt Lot	Qtr Sec	<u>Sec</u>	Twp	Rge	County
1		NESW	4	17N	22W	SANDERS
Period of	Diversion: JANUARY 1 To	O JANUAR	RY 31			Flow Rate:

ou of Diversion. Of the of the of the of	riow Rate.	0.00 01 0
FEBRUARY 1 TO FEBRUARY 28	Flow Rate:	0.40 CFS
MARCH 1 TO MARCH 31	Flow Rate:	1.30 CFS
APRIL 1 TO APRIL 30	Flow Rate:	2.60 CFS
MAY 1 TO MAY 31	Flow Rate:	12.90 CFS
JUNE 1 TO JUNE 30	Flow Rate:	10.40 CFS
JULY 1 TO JULY 31	Flow Rate:	2.00 CFS
AUGUST 1 TO AUGUST 31	Flow Rate:	0.90 CFS
SEPTEMBER 1 TO SEPTEMBER 30	Flow Rate:	0.60 CFS
OCTOBER 1 TO OCTOBER 31	Flow Rate:	0.60 CFS
NOVEMBER 1 TO NOVEMBER 30	Flow Rate:	0.60 CFS
DECEMBER 1 TO DECEMBER 31	Flow Rate:	0.40 CFS

Diversion Means: INSTREAM **Diversion Type:** PRIMARY

THE POINT OF DIVERSION IS THE ADMINISTRATION POINT.

Period of Use: JANUARY 1 to DECEMBER 31

Place of Use:

Acres Govt Lot	<u>Qtr Sec</u> <u>Sec</u>	<u>Twp</u>	<u>Rge</u>	County
	4	17N	22W	SANDERS
	5	17N	22W	SANDERS
	7	17N	22W	SANDERS
	8	17N	22W	SANDERS
	12	17N	23W	SANDERS
	13	17N	23W	SANDERS
	Acres Govt Lot	4 5 7 8 12	4 17N 5 17N 7 17N 8 17N 12 17N	4 17N 22W 5 17N 22W 7 17N 22W 8 17N 22W 12 17N 23W

Remarks:

THE MAP DATA SOURCE FOR PLACE OF USE AND POINT OF DIVERSION FOR THIS WATER RIGHT ARE CONTAINED IN A GIS DATABASE FILE ENTITLED "CSKT-MT WATER RIGHTS COMPACT." THIS FILE MAY BE DOWNLOADED FROM THE MONTANA STATE LIBRARY (NRIS.MT.GOV) OR OBTAINED IN HARDCOPY FORM FROM THE OFFICE OF THE ENGINEER OF THE FLATHEAD RESERVATION WATER MANAGEMENT BOARD.

Remarks:

THIS WATER RIGHT HAS NO ARTIFICIAL MEANS OF DIVERSION OR CONTROL OF WATER THAT CAN BE USED TO CONTROL, MANIPULATE OR OTHERWISE AFFECT THE QUANTITY OF WATER AVAILABLE TO SATISFY THIS RIGHT.

THIS IS A NONCONSUMPTIVE INSTREAM FLOW WATER RIGHT; THE PURPOSE AND INSTREAM PLACE OF USE CANNOT BE CHANGED.

THIS RIGHT SHALL PERTAIN TO ALL TRIBUTARIES AND SURFACE WATER SOURCES WITHIN THE WATERSHED AREA UPSTREAM OF THE IDENTIFIED POINT OF DIVERSION FOR THIS RIGHT.

SEE 30052737 MAP EXHIBIT(S) 1.

THE EXERCISE OF THIS WATER RIGHT IS SUBJECT TO THE TERMS AND CONDITIONS OF THE WATER RIGHTS COMPACT ENTERED INTO BY THE CONFEDERATED SALISH AND KOOTENAI TRIBES, THE STATE OF MONTANA, AND THE UNITED STATES OF AMERICA.

Page 1 of 2

STATE OF MONTANA DEPARTMENT OF NATURAL RESOURCES AND CONSERVATION

1424 9TH AVENUE P.O.BOX 201601 HELENA, MONTANA 59620-1601

GENERAL ABSTRACT

Water Right Number: 76L 30052738 COMPACT

Version: 1 -- ORIGINAL RIGHT

Version Status:

Owners: USA (DEPT OF INTERIOR BUREAU OF INDIAN AFF)

IN TRUST FOR CONFEDERATED SALISH & KOOTENAI

TRIBES

OF MONTANA

911 NE 11TH AVENUE PORTLAND, OR 97232-4169

ALL COMMUNICATION SHALL BE COPIED TO THE CSKT TRIBAL CHAIRMAN AS THE

BENEFICIAL OWNER AT PO BOX 278, PABLO, MT 59855-0278.

Priority Date: TIME IMMEMORIAL
Purpose (use): FISH AND WILDLIFE

Maximum Flow Rate: 165.40 CFS

THE MEASUREMENT POINT FOR THIS WATER RIGHT SHALL BE WITHIN REVAIS CREEK (SWNE SEC 33 T18N R22W) (LAT 47° 16' 40.27" N LONG 114° 24' 14.23"

W).

Maximum Volume:

Source Name: REVAIS CREEK

Source Type: SURFACE WATER

Point of Diversion and Means of Diversion:

<u>ID</u>	Govt Lot	Qtr Sec	<u>Sec</u>	Twp	Rge	County
1		SWNE	33	18N	22W	SANDERS

Period of Diversion: JANUARY 1 TO JANUARY 31 Flow Rate: 6.00 CFS FEBRUARY 1 TO FEBRUARY 28 Flow Rate: 5.60 CFS MARCH 1 TO MARCH 31 Flow Rate: 17.30 CFS APRIL 1 TO APRIL 30 Flow Rate: 33.90 CFS MAY 1 TO MAY 31 Flow Rate: 165.40 CFS JUNE 1 TO JUNE 30 Flow Rate: 133.80 CFS JULY 1 TO JULY 31 Flow Rate: 25.50 CFS **AUGUST 1 TO AUGUST 31** Flow Rate: 11.00 CFS SEPTEMBER 1 TO SEPTEMBER 30 Flow Rate: 7.50 CFS OCTOBER 1 TO OCTOBER 31 Flow Rate: 7.10 CFS **NOVEMBER 1 TO NOVEMBER 30** Flow Rate: 8.00 CFS **DECEMBER 1 TO DECEMBER 31** Flow Rate: 5.50 CFS

Diversion Means: INSTREAM **Diversion Type:** PRIMARY

THE POINT OF DIVERSION IS THE ADMINISTRATION POINT.

Period of Use: JANUARY 1 to DECEMBER 31

Place of Use:

<u>ID</u>	Acres Govt Lot	Qtr Sec	<u>Sec</u>	<u>Twp</u>	Rge	County
1			4	17N	22W	SANDERS
2			9	17N	22W	SANDERS
3			15	17N	22W	SANDERS
4			16	17N	22W	SANDERS
5			22	17N	22W	SANDERS
6			26	17N	22W	SANDERS
7			27	17N	22W	SANDERS
8			33	18N	22W	SANDERS

Remarks:

Remarks:

THE MAP DATA SOURCE FOR PLACE OF USE AND POINT OF DIVERSION FOR THIS WATER RIGHT ARE CONTAINED IN A GIS DATABASE FILE ENTITLED "CSKT-MT WATER RIGHTS COMPACT." THIS FILE MAY BE DOWNLOADED FROM THE MONTANA STATE LIBRARY (NRIS.MT.GOV) OR OBTAINED IN HARDCOPY FORM FROM THE OFFICE OF THE ENGINEER OF THE FLATHEAD RESERVATION WATER MANAGEMENT BOARD.

SEE 30052738 MAP EXHIBIT(S) 1.

THIS IS A NONCONSUMPTIVE INSTREAM FLOW WATER RIGHT; THE PURPOSE AND INSTREAM PLACE OF USE CANNOT BE CHANGED.

THIS WATER RIGHT HAS NO ARTIFICIAL MEANS OF DIVERSION OR CONTROL OF WATER THAT CAN BE USED TO CONTROL, MANIPULATE OR OTHERWISE AFFECT THE QUANTITY OF WATER AVAILABLE TO SATISFY THIS RIGHT.

THE EXERCISE OF THIS WATER RIGHT IS SUBJECT TO THE TERMS AND CONDITIONS OF THE WATER RIGHTS COMPACT ENTERED INTO BY THE CONFEDERATED SALISH AND KOOTENAI TRIBES, THE STATE OF MONTANA, AND THE UNITED STATES OF AMERICA.

THIS RIGHT SHALL PERTAIN TO ALL TRIBUTARIES AND SURFACE WATER SOURCES WITHIN THE WATERSHED AREA UPSTREAM OF THE IDENTIFIED POINT OF DIVERSION FOR THIS RIGHT.

Page 1 of 2

STATE OF MONTANA DEPARTMENT OF NATURAL RESOURCES AND CONSERVATION

1424 9TH AVENUE P.O.BOX 201601 HELENA, MONTANA 59620-1601

GENERAL ABSTRACT

Water Right Number: 76L 30052739 COMPACT

Version: 1 -- ORIGINAL RIGHT

Version Status:

Owners: USA (DEPT OF INTERIOR BUREAU OF INDIAN AFF)

IN TRUST FOR CONFEDERATED SALISH & KOOTENAI

TRIBES

OF MONTANA

911 NE 11TH AVENUE PORTLAND, OR 97232-4169

ALL COMMUNICATION SHALL BE COPIED TO THE CSKT TRIBAL CHAIRMAN AS THE

BENEFICIAL OWNER AT PO BOX 278, PABLO, MT 59855-0278.

Priority Date: TIME IMMEMORIAL
Purpose (use): FISH AND WILDLIFE

Maximum Flow Rate: 6.20 CFS

THE MEASUREMENT POINT FOR THIS WATER RIGHT SHALL BE WITHIN GUNDERSON CREEK (NENW SEC 16 T18N R22W) (LAT 47° 19' 25.57" N LONG

114° 24' 35.26" W).

Maximum Volume:

Source Name: GUNDERSON CREEK
Source Type: SURFACE WATER

Point of Diversion and Means of Diversion:

<u>ID</u> <u>Govt Lot</u> <u>Qtr Sec</u> <u>Sec</u> <u>Twp</u> <u>Rge</u> <u>County</u> 1 NENW 16 18N 22W SANDERS

Period of Diversion: JANUARY 1 TO JANUARY 31 0.12 CFS Flow Rate: FEBRUARY 1 TO FEBRUARY 28 Flow Rate: 0.18 CFS MARCH 1 TO MARCH 31 Flow Rate: 0.05 CFS APRIL 1 TO APRIL 30 Flow Rate: 1.18 CFS MAY 1 TO MAY 31 Flow Rate: 6.20 CFS JUNE 1 TO JUNE 30 Flow Rate: 4.96 CFS JULY 1 TO JULY 31 Flow Rate: 0.83 CFS **AUGUST 1 TO AUGUST 31** Flow Rate: 0.36 CFS SEPTEMBER 1 TO SEPTEMBER 30 Flow Rate: 0.09 CFS OCTOBER 1 TO OCTOBER 31 Flow Rate: 0.08 CFS **NOVEMBER 1 TO NOVEMBER 30** Flow Rate: 0.11 CFS

Diversion Means: INSTREAM **Diversion Type:** PRIMARY

THE POINT OF DIVERSION IS THE ADMINISTRATION POINT.

Flow Rate:

0.25 CFS

Period of Use: JANUARY 1 to DECEMBER 31

Place of Use:

<u>ID</u>	Acres Govt Lot	Qtr Sec	<u>Sec</u>	<u>Twp</u>	Rge	County
1			4	17N	22W	SANDERS
2			5	17N	22W	SANDERS
3			16	18N	22W	SANDERS
4			21	18N	22W	SANDERS
5			28	18N	22W	SANDERS
6			29	18N	22W	SANDERS
7			32	18N	22W	SANDERS
8			33	18N	22W	SANDERS

DECEMBER 1 TO DECEMBER 31

Remarks:

Remarks:

THE MAP DATA SOURCE FOR PLACE OF USE AND POINT OF DIVERSION FOR THIS WATER RIGHT ARE CONTAINED IN A GIS DATABASE FILE ENTITLED "CSKT-MT WATER RIGHTS COMPACT." THIS FILE MAY BE DOWNLOADED FROM THE MONTANA STATE LIBRARY (NRIS.MT.GOV) OR OBTAINED IN HARDCOPY FORM FROM THE OFFICE OF THE ENGINEER OF THE FLATHEAD RESERVATION WATER MANAGEMENT BOARD.

THIS RIGHT SHALL PERTAIN TO ALL TRIBUTARIES AND SURFACE WATER SOURCES WITHIN THE WATERSHED AREA UPSTREAM OF THE IDENTIFIED POINT OF DIVERSION FOR THIS RIGHT.

THE OWNERS OF THIS WATER RIGHT SHALL BE ENTITLED TO MAKE A CALL TO ENFORCE THIS WATER RIGHT AGAINST ANY WATER RIGHT UPSTREAM OF THE DOWNSTREAM POINT OF THE PROTECTABLE REACH ASSOCIATED WITH THIS WATER RIGHT, EXCEPT FOR THE FOLLOWING WATER RIGHTS: 76L 8412-00

SEE 30052739 MAP EXHIBIT(S) 1.

THIS IS A NONCONSUMPTIVE INSTREAM FLOW WATER RIGHT; THE PURPOSE AND INSTREAM PLACE OF USE CANNOT BE CHANGED.

THE EXERCISE OF THIS WATER RIGHT IS SUBJECT TO THE TERMS AND CONDITIONS OF THE WATER RIGHTS COMPACT ENTERED INTO BY THE CONFEDERATED SALISH AND KOOTENAI TRIBES, THE STATE OF MONTANA, AND THE UNITED STATES OF AMERICA.

THIS WATER RIGHT HAS NO ARTIFICIAL MEANS OF DIVERSION OR CONTROL OF WATER THAT CAN BE USED TO CONTROL, MANIPULATE OR OTHERWISE AFFECT THE QUANTITY OF WATER AVAILABLE TO SATISFY THIS RIGHT.

Page 1 of 2

STATE OF MONTANA DEPARTMENT OF NATURAL RESOURCES AND CONSERVATION

1424 9TH AVENUE P.O.BOX 201601 HELENA, MONTANA 59620-1601

GENERAL ABSTRACT

Water Right Number: 76L 30052740 COMPACT

Version: 1 -- ORIGINAL RIGHT

Version Status:

Owners: USA (DEPT OF INTERIOR BUREAU OF INDIAN AFF)

IN TRUST FOR CONFEDERATED SALISH & KOOTENAI

TRIBES

OF MONTANA

911 NE 11TH AVENUE PORTLAND, OR 97232-4169

ALL COMMUNICATION SHALL BE COPIED TO THE CSKT TRIBAL CHAIRMAN AS THE

BENEFICIAL OWNER AT PO BOX 278, PABLO, MT 59855-0278.

Priority Date: TIME IMMEMORIAL
Purpose (use): FISH AND WILDLIFE

Maximum Flow Rate: 129.50 CFS

THE MEASUREMENT POINT FOR THIS WATER RIGHT SHALL BE WITHIN

MAGPIE CREEK (SWNE SEC 23 T18N R23W) (LAT 47° 18' 31.95" N LONG 114° 29'

Rge County

8.05" W).

Maximum Volume:

ID

Source Name: MAGPIE CREEK

Source Type: SURFACE WATER

Govt Lot

THE SOURCE IS A TRIBUTARY OF FLATHEAD RIVER.

Sec

Point of Diversion and Means of Diversion:

1 SWNE 23 18N 23W SANDERS

Period of Diversion: JANUARY 1 TO JANUARY 31 Flow Rate: 4.00 CFS

Qtr Sec

FEBRUARY 1 TO FEBRUARY 28 4.00 CFS Flow Rate: MARCH 1 TO MARCH 31 Flow Rate: 3.70 CFS APRIL 1 TO APRIL 30 Flow Rate: 12.10 CFS MAY 1 TO MAY 31 Flow Rate: 24.40 CFS JUNE 1 TO JUNE 30 Flow Rate: 129.50 CFS JULY 1 TO JULY 31 Flow Rate: 103.40 CFS AUGUST 1 TO AUGUST 31 Flow Rate: 17.50 CFS SEPTEMBER 1 TO SEPTEMBER 30 Flow Rate: 7.50 CFS OCTOBER 1 TO OCTOBER 31 Flow Rate: 4.90 CFS **NOVEMBER 1 TO NOVEMBER 30** Flow Rate: 4.60 CFS **DECEMBER 1 TO DECEMBER 31** Flow Rate: 5.30 CFS

<u>Twp</u>

Diversion Means: INSTREAM **Diversion Type:** PRIMARY

THE POINT OF DIVERSION IS THE ADMINISTRATION POINT.

Period of Use: JANUARY 1 to DECEMBER 31

Place of Use:

<u>ID</u>	Acres Govt Lot	Qtr Sec	Sec	Twp	Rge	County
1			2	17N	23W	SANDERS
2			3	17N	23W	SANDERS
3			4	17N	23W	SANDERS
4			5	17N	23W	SANDERS
5			8	17N	23W	SANDERS
6			23	18N	23W	SANDERS
7			25	18N	23W	SANDERS
8			26	18N	23W	SANDERS
9			35	18N	23W	SANDERS

Remarks:

Remarks:

THE MAP DATA SOURCE FOR PLACE OF USE AND POINT OF DIVERSION FOR THIS WATER RIGHT ARE CONTAINED IN A GIS DATABASE FILE ENTITLED "CSKT-MT WATER RIGHTS COMPACT." THIS FILE MAY BE DOWNLOADED FROM THE MONTANA STATE LIBRARY (NRIS.MT.GOV) OR OBTAINED IN HARDCOPY FORM FROM THE OFFICE OF THE ENGINEER OF THE FLATHEAD RESERVATION WATER MANAGEMENT BOARD.

THIS RIGHT SHALL PERTAIN TO ALL TRIBUTARIES AND SURFACE WATER SOURCES WITHIN THE WATERSHED AREA UPSTREAM OF THE IDENTIFIED POINT OF DIVERSION FOR THIS RIGHT.

SEE 30052740 MAP EXHIBIT(S) 1.

THIS WATER RIGHT HAS NO ARTIFICIAL MEANS OF DIVERSION OR CONTROL OF WATER THAT CAN BE USED TO CONTROL, MANIPULATE OR OTHERWISE AFFECT THE QUANTITY OF WATER AVAILABLE TO SATISFY THIS RIGHT.

THIS IS A NONCONSUMPTIVE INSTREAM FLOW WATER RIGHT; THE PURPOSE AND INSTREAM PLACE OF USE CANNOT BE CHANGED.

THE EXERCISE OF THIS WATER RIGHT IS SUBJECT TO THE TERMS AND CONDITIONS OF THE WATER RIGHTS COMPACT ENTERED INTO BY THE CONFEDERATED SALISH AND KOOTENAI TRIBES, THE STATE OF MONTANA, AND THE UNITED STATES OF AMERICA.

Category: INSTREAM - NATURAL

V1.2022_0309 APPENDIX 10

Page 1 of 2

STATE OF MONTANA DEPARTMENT OF NATURAL RESOURCES AND CONSERVATION

1424 9TH AVENUE P.O.BOX 201601 HELENA, MONTANA 59620-1601

GENERAL ABSTRACT

Water Right Number: 76L 30052741 COMPACT

Version: 1 -- ORIGINAL RIGHT

Version Status:

Owners: USA (DEPT OF INTERIOR BUREAU OF INDIAN AFF)

IN TRUST FOR CONFEDERATED SALISH & KOOTENAI

TRIBES

OF MONTANA

911 NE 11TH AVENUE PORTLAND, OR 97232-4169

ALL COMMUNICATION SHALL BE COPIED TO THE CSKT TRIBAL CHAIRMAN AS THE

BENEFICIAL OWNER AT PO BOX 278, PABLO, MT 59855-0278.

Priority Date: TIME IMMEMORIAL
Purpose (use): FISH AND WILDLIFE

Maximum Flow Rate: 5.10 CFS

THE MEASUREMENT POINT FOR THIS WATER RIGHT SHALL BE WITHIN WEST MAPGIE CREEK (NWSW SEC 23 T18N R23W) (LAT 47° 18' 19.38" N LONG 114°

29' 49.14" W).

Maximum Volume:

Source Name: WEST MAGPIE CREEK
Source Type: SURFACE WATER

Point of Diversion and Means of Diversion:

<u>ID</u> <u>Govt Lot</u> <u>Qtr Sec</u> <u>Sec</u> <u>Twp</u> <u>Rge</u> <u>County</u> 1 NWSW 23 18N 23W SANDERS

Period of Diversion: JANUARY 1 TO JANUARY 31 Flow Rate: 0.80 CFS FEBRUARY 1 TO FEBRUARY 28 Flow Rate: 0.80 CFS MARCH 1 TO MARCH 31 Flow Rate: 0.70 CFS **APRIL 1 TO APRIL 30** 1.40 CFS Flow Rate: MAY 1 TO MAY 31 Flow Rate: 4.60 CFS JUNE 1 TO JUNE 30 Flow Rate: 5.10 CFS JULY 1 TO JULY 31 Flow Rate: 4.00 CFS AUGUST 1 TO AUGUST 31 Flow Rate: 2.80 CFS SEPTEMBER 1 TO SEPTEMBER 30 Flow Rate: 2.40 CFS OCTOBER 1 TO OCTOBER 31 Flow Rate: 1.80 CFS **NOVEMBER 1 TO NOVEMBER 30** Flow Rate: 1.60 CFS **DECEMBER 1 TO DECEMBER 31** Flow Rate: 1.40 CFS

Diversion Means: INSTREAM **Diversion Type:** PRIMARY

THE POINT OF DIVERSION IS THE ADMINISTRATION POINT.

Period of Use: JANUARY 1 to DECEMBER 31

Place of Use:

<u>ID</u>	Acres Govt Lot	<u>Qtr Sec</u>	<u>Sec</u>	<u>Twp</u>	<u>Rge</u>	County
1			22	18N	23W	SANDERS
2			23	18N	23W	SANDERS
3			27	18N	23W	SANDERS
4			28	18N	23W	SANDERS
5			32	18N	23W	SANDERS
6			33	18N	23W	SANDERS

Remarks:

THE MAP DATA SOURCE FOR PLACE OF USE AND POINT OF DIVERSION FOR THIS WATER RIGHT ARE CONTAINED IN A GIS DATABASE FILE ENTITLED "CSKT-MT WATER RIGHTS COMPACT." THIS FILE MAY BE DOWNLOADED FROM THE MONTANA STATE LIBRARY (NRIS.MT.GOV) OR OBTAINED IN HARDCOPY FORM FROM THE OFFICE OF THE ENGINEER OF THE FLATHEAD RESERVATION WATER MANAGEMENT BOARD.

Remarks:

THIS RIGHT SHALL PERTAIN TO ALL TRIBUTARIES AND SURFACE WATER SOURCES WITHIN THE WATERSHED AREA UPSTREAM OF THE IDENTIFIED POINT OF DIVERSION FOR THIS RIGHT.

THIS WATER RIGHT HAS NO ARTIFICIAL MEANS OF DIVERSION OR CONTROL OF WATER THAT CAN BE USED TO CONTROL, MANIPULATE OR OTHERWISE AFFECT THE QUANTITY OF WATER AVAILABLE TO SATISFY THIS RIGHT.

THIS IS A NONCONSUMPTIVE INSTREAM FLOW WATER RIGHT; THE PURPOSE AND INSTREAM PLACE OF USE CANNOT BE CHANGED.

THE EXERCISE OF THIS WATER RIGHT IS SUBJECT TO THE TERMS AND CONDITIONS OF THE WATER RIGHTS COMPACT ENTERED INTO BY THE CONFEDERATED SALISH AND KOOTENAI TRIBES, THE STATE OF MONTANA, AND THE UNITED STATES OF AMERICA.

SEE 30052741 MAP EXHIBIT(S) 1.

STATE OF MONTANA DEPARTMENT OF NATURAL RESOURCES AND CONSERVATION

1424 9TH AVENUE P.O.BOX 201601 HELENA, MONTANA 59620-1601

GENERAL ABSTRACT

Water Right Number: 76L 30052742 COMPACT

Version: 1 -- ORIGINAL RIGHT

Version Status:

Owners: USA (DEPT OF INTERIOR BUREAU OF INDIAN AFF)

IN TRUST FOR CONFEDERATED SALISH & KOOTENAI

TRIBES

OF MONTANA

911 NE 11TH AVENUE PORTLAND, OR 97232-4169

ALL COMMUNICATION SHALL BE COPIED TO THE CSKT TRIBAL CHAIRMAN AS THE

BENEFICIAL OWNER AT PO BOX 278, PABLO, MT 59855-0278.

Priority Date: TIME IMMEMORIAL
Purpose (use): FISH AND WILDLIFE

Maximum Flow Rate: 24.70 CFS

THE MEASUREMENT POINT FOR THIS WATER RIGHT SHALL BE WITHIN MAGPIE SPRING CREEK (NESE SEC 10 T18N R23W) (LAT 47° 20' 2.66" N LONG

114° 30' 18.25" W).

Maximum Volume:

Source Name: MAGPIE SPRING CREEK
Source Type: SURFACE WATER

Point of Diversion and Means of Diversion:

<u>ID</u>	Govt Lot	Qtr Sec	<u>Sec</u>	Twp	Rge	County
1		NESE	10	18N	23W	SANDERS

Period of Diversion: JANUARY 1 TO JANUARY 31 0.80 CFS Flow Rate: FEBRUARY 1 TO FEBRUARY 28 Flow Rate: 0.70 CFS MARCH 1 TO MARCH 31 Flow Rate: 2.30 CFS APRIL 1 TO APRIL 30 Flow Rate: 4.70 CFS MAY 1 TO MAY 31 24.70 CFS Flow Rate: JUNE 1 TO JUNE 30 Flow Rate: 19.70 CFS JULY 1 TO JULY 31 Flow Rate: 3.30 CFS **AUGUST 1 TO AUGUST 31** Flow Rate: 1.40 CFS SEPTEMBER 1 TO SEPTEMBER 30 Flow Rate: 0.90 CFS OCTOBER 1 TO OCTOBER 31 Flow Rate: 0.90 CFS **NOVEMBER 1 TO NOVEMBER 30** Flow Rate: 1.00 CFS **DECEMBER 1 TO DECEMBER 31** Flow Rate: 0.70 CFS

Diversion Means: INSTREAM **Diversion Type:** PRIMARY

THE POINT OF DIVERSION IS THE ADMINISTRATION POINT.

Period of Use: JANUARY 1 to DECEMBER 31

Place of Use:

<u>ID</u>	Acres Govt Lot	Qtr Sec	<u>Sec</u>	<u>Twp</u>	Rge	County
1			10	18N	23W	SANDERS
2			15	18N	23W	SANDERS
3			16	18N	23W	SANDERS
4			20	18N	23W	SANDERS
5			21	18N	23W	SANDERS
6			29	18N	23W	SANDERS

Remarks:

THE MAP DATA SOURCE FOR PLACE OF USE AND POINT OF DIVERSION FOR THIS WATER RIGHT ARE CONTAINED IN A GIS DATABASE FILE ENTITLED "CSKT-MT WATER RIGHTS COMPACT." THIS FILE MAY BE DOWNLOADED FROM THE MONTANA STATE LIBRARY (NRIS.MT.GOV) OR OBTAINED IN HARDCOPY FORM FROM THE OFFICE OF THE ENGINEER OF THE FLATHEAD RESERVATION WATER MANAGEMENT BOARD.

Remarks:

THE EXERCISE OF THIS WATER RIGHT IS SUBJECT TO THE TERMS AND CONDITIONS OF THE WATER RIGHTS COMPACT ENTERED INTO BY THE CONFEDERATED SALISH AND KOOTENAI TRIBES, THE STATE OF MONTANA, AND THE UNITED STATES OF AMERICA.

SEE 30052742 MAP EXHIBIT(S) 1.

THIS RIGHT SHALL PERTAIN TO ALL TRIBUTARIES AND SURFACE WATER SOURCES WITHIN THE WATERSHED AREA UPSTREAM OF THE IDENTIFIED POINT OF DIVERSION FOR THIS RIGHT.

THIS WATER RIGHT HAS NO ARTIFICIAL MEANS OF DIVERSION OR CONTROL OF WATER THAT CAN BE USED TO CONTROL, MANIPULATE OR OTHERWISE AFFECT THE QUANTITY OF WATER AVAILABLE TO SATISFY THIS RIGHT.

THIS IS A NONCONSUMPTIVE INSTREAM FLOW WATER RIGHT; THE PURPOSE AND INSTREAM PLACE OF USE CANNOT BE CHANGED.

76L 30052743 Category: INSTREAM - NATURAL V1.2022_0309 APPENDIX 10

Page 1 of 2

STATE OF MONTANA DEPARTMENT OF NATURAL RESOURCES AND CONSERVATION

1424 9TH AVENUE P.O.BOX 201601 HELENA, MONTANA 59620-1601

GENERAL ABSTRACT

Water Right Number: 76L 30052743 COMPACT

Version: 1 -- ORIGINAL RIGHT

Version Status:

Owners: USA (DEPT OF INTERIOR BUREAU OF INDIAN AFF)

IN TRUST FOR CONFEDERATED SALISH & KOOTENAI

TRIBES

OF MONTANA

911 NE 11TH AVENUE PORTLAND, OR 97232-4169

ALL COMMUNICATION SHALL BE COPIED TO THE CSKT TRIBAL CHAIRMAN AS THE

BENEFICIAL OWNER AT PO BOX 278, PABLO, MT 59855-0278.

Priority Date: TIME IMMEMORIAL
Purpose (use): FISH AND WILDLIFE

Maximum Flow Rate: 1.00 CFS

THE MEASUREMENT POINT FOR THIS WATER RIGHT SHALL BE WITHIN VANDERBURG CREEK (NWNW SEC 9 T18N R23W) (LAT 47° 20' 25.68" N LONG

114° 32' 26.91" W).

Maximum Volume:

Source Name: VANDERBURG CREEK
Source Type: SURFACE WATER

Point of Diversion and Means of Diversion:

<u>ID</u>	Govt Lot	Qtr Sec	<u>Sec</u>	Twp	Rge	County
1		NWNW	9	18N	23W	SANDERS

Period of Diversion: JANUARY 1 TO JANUARY 31	Flow Rate:	0.20 CFS
FEBRUARY 1 TO FEBRUARY 28	Flow Rate:	0.40 CFS
MARCH 1 TO MARCH 31	Flow Rate:	0.60 CFS
APRIL 1 TO APRIL 30	Flow Rate:	0.90 CFS
MAY 1 TO MAY 31	Flow Rate:	1.00 CFS
JUNE 1 TO JUNE 30	Flow Rate:	0.50 CFS
JULY 1 TO JULY 31	Flow Rate:	0.20 CFS
AUGUST 1 TO AUGUST 31	Flow Rate:	0.20 CFS
SEPTEMBER 1 TO SEPTEMBER 30	Flow Rate:	0.20 CFS
OCTOBER 1 TO OCTOBER 31	Flow Rate:	0.20 CFS
NOVEMBER 1 TO NOVEMBER 30	Flow Rate:	0.20 CFS
DECEMBER 1 TO DECEMBER 31	Flow Rate:	0.20 CFS

Diversion Means: INSTREAM **Diversion Type:** PRIMARY

THE POINT OF DIVERSION IS THE ADMINISTRATION POINT.

Period of Use: JANUARY 1 to DECEMBER 31

Place of Use:

$\underline{\mathbf{ID}}$	Acres Govt Lot	Qtr Sec	<u>Sec</u>	<u>Twp</u>	Rge	County
1			8	18N	23W	SANDERS
2			9	18N	23W	SANDERS
3			17	18N	23W	SANDERS
4			18	18N	23W	SANDERS
5			13	18N	24W	SANDERS

Remarks:

THE MAP DATA SOURCE FOR PLACE OF USE AND POINT OF DIVERSION FOR THIS WATER RIGHT ARE CONTAINED IN A GIS DATABASE FILE ENTITLED "CSKT-MT WATER RIGHTS COMPACT." THIS FILE MAY BE DOWNLOADED FROM THE MONTANA STATE LIBRARY (NRIS.MT.GOV) OR OBTAINED IN HARDCOPY FORM FROM THE OFFICE OF THE ENGINEER OF THE FLATHEAD RESERVATION WATER MANAGEMENT BOARD.

SEE 30052743 MAP EXHIBIT(S) 1.

Page 2 of 2

Remarks:

THIS IS A NONCONSUMPTIVE INSTREAM FLOW WATER RIGHT; THE PURPOSE AND INSTREAM PLACE OF USE CANNOT BE CHANGED.

THIS RIGHT SHALL PERTAIN TO ALL TRIBUTARIES AND SURFACE WATER SOURCES WITHIN THE WATERSHED AREA UPSTREAM OF THE IDENTIFIED POINT OF DIVERSION FOR THIS RIGHT.

THE EXERCISE OF THIS WATER RIGHT IS SUBJECT TO THE TERMS AND CONDITIONS OF THE WATER RIGHTS COMPACT ENTERED INTO BY THE CONFEDERATED SALISH AND KOOTENAI TRIBES, THE STATE OF MONTANA, AND THE UNITED STATES OF AMERICA.

THIS WATER RIGHT HAS NO ARTIFICIAL MEANS OF DIVERSION OR CONTROL OF WATER THAT CAN BE USED TO CONTROL, MANIPULATE OR OTHERWISE AFFECT THE QUANTITY OF WATER AVAILABLE TO SATISFY THIS RIGHT.

Page 1 of 2

STATE OF MONTANA DEPARTMENT OF NATURAL RESOURCES AND CONSERVATION

1424 9TH AVENUE P.O.BOX 201601 HELENA, MONTANA 59620-1601

GENERAL ABSTRACT

Water Right Number: 76L 30052744 COMPACT

Version: 1 -- ORIGINAL RIGHT

Version Status:

Owners: USA (DEPT OF INTERIOR BUREAU OF INDIAN AFF)

IN TRUST FOR CONFEDERATED SALISH & KOOTENAI

TRIBES

OF MONTANA

911 NE 11TH AVENUE PORTLAND, OR 97232-4169

ALL COMMUNICATION SHALL BE COPIED TO THE CSKT TRIBAL CHAIRMAN AS THE

BENEFICIAL OWNER AT PO BOX 278, PABLO, MT 59855-0278.

Priority Date: TIME IMMEMORIAL
Purpose (use): FISH AND WILDLIFE

Maximum Flow Rate: 6.40 CFS

THE MEASUREMENT POINT FOR THIS WATER RIGHT SHALL BE WITHIN RACEHORSE GULCH (SESE SEC 32 T19N R23W) (LAT 47° 21' 33.18" N LONG

114° 32' 42.40" W).

Maximum Volume:

Source Name: RACEHORSE GULCH
Source Type: SURFACE WATER

Point of Diversion and Means of Diversion:

<u>ID</u> <u>Govt Lot</u> <u>Qtr Sec</u> <u>Sec</u> <u>Twp</u> <u>Rge</u> <u>County</u> 1 SESE 32 19N 23W SANDERS

Period of Diversion: JANUARY 1 TO JANUARY 31 0.30 CFS Flow Rate: FEBRUARY 1 TO FEBRUARY 28 Flow Rate: 0.40 CFS MARCH 1 TO MARCH 31 Flow Rate: 2.10 CFS APRIL 1 TO APRIL 30 Flow Rate: 3.50 CFS MAY 1 TO MAY 31 Flow Rate: 6.40 CFS JUNE 1 TO JUNE 30 Flow Rate: 5.30 CFS JULY 1 TO JULY 31 Flow Rate: 1.70 CFS **AUGUST 1 TO AUGUST 31** Flow Rate: 0.70 CFS SEPTEMBER 1 TO SEPTEMBER 30 Flow Rate: 0.40 CFS OCTOBER 1 TO OCTOBER 31 Flow Rate: 0.70 CFS **NOVEMBER 1 TO NOVEMBER 30** Flow Rate: 0.40 CFS **DECEMBER 1 TO DECEMBER 31** Flow Rate: 0.30 CFS

Diversion Means: INSTREAM **Diversion Type:** PRIMARY

THE POINT OF DIVERSION IS THE ADMINISTRATION POINT.

Period of Use: JANUARY 1 to DECEMBER 31

Place of Use:

<u>ID</u>	Acres	Govt Lot	Qtr Sec	<u>Sec</u>	Twp	Rge	County
1				19	19N	22W	SANDERS
2				30	19N	22W	SANDERS
3				23	19N	23W	SANDERS
4				24	19N	23W	SANDERS
5				26	19N	23W	SANDERS
6				27	19N	23W	SANDERS
7				32	19N	23W	SANDERS
8				33	19N	23W	SANDERS
9				34	19N	23W	SANDERS

Remarks:

Remarks:

THE MAP DATA SOURCE FOR PLACE OF USE AND POINT OF DIVERSION FOR THIS WATER RIGHT ARE CONTAINED IN A GIS DATABASE FILE ENTITLED "CSKT-MT WATER RIGHTS COMPACT." THIS FILE MAY BE DOWNLOADED FROM THE MONTANA STATE LIBRARY (NRIS.MT.GOV) OR OBTAINED IN HARDCOPY FORM FROM THE OFFICE OF THE ENGINEER OF THE FLATHEAD RESERVATION WATER MANAGEMENT BOARD.

SEE 30052744 MAP EXHIBIT(S) 1.

THIS IS A NONCONSUMPTIVE INSTREAM FLOW WATER RIGHT; THE PURPOSE AND INSTREAM PLACE OF USE CANNOT BE CHANGED.

THIS RIGHT SHALL PERTAIN TO ALL TRIBUTARIES AND SURFACE WATER SOURCES WITHIN THE WATERSHED AREA UPSTREAM OF THE IDENTIFIED POINT OF DIVERSION FOR THIS RIGHT.

THIS WATER RIGHT HAS NO ARTIFICIAL MEANS OF DIVERSION OR CONTROL OF WATER THAT CAN BE USED TO CONTROL, MANIPULATE OR OTHERWISE AFFECT THE QUANTITY OF WATER AVAILABLE TO SATISFY THIS RIGHT.

THE EXERCISE OF THIS WATER RIGHT IS SUBJECT TO THE TERMS AND CONDITIONS OF THE WATER RIGHTS COMPACT ENTERED INTO BY THE CONFEDERATED SALISH AND KOOTENAI TRIBES, THE STATE OF MONTANA, AND THE UNITED STATES OF AMERICA.

Page 1 of 2

STATE OF MONTANA DEPARTMENT OF NATURAL RESOURCES AND CONSERVATION

1424 9TH AVENUE P.O.BOX 201601 HELENA, MONTANA 59620-1601

GENERAL ABSTRACT

Water Right Number: 76L 30052745 COMPACT

Version: 1 -- ORIGINAL RIGHT

Version Status:

Owners: USA (DEPT OF INTERIOR BUREAU OF INDIAN AFF)

IN TRUST FOR CONFEDERATED SALISH & KOOTENAI

TRIBES

OF MONTANA

911 NE 11TH AVENUE PORTLAND, OR 97232-4169

ALL COMMUNICATION SHALL BE COPIED TO THE CSKT TRIBAL CHAIRMAN AS THE

BENEFICIAL OWNER AT PO BOX 278, PABLO, MT 59855-0278.

Priority Date: TIME IMMEMORIAL
Purpose (use): FISH AND WILDLIFE

Maximum Flow Rate: 88.20 CFS

THE MEASUREMENT POINT FOR THIS WATER RIGHT SHALL BE WITHIN SEEPAY CREEK (NENW SEC 10 T18N R24W) (LAT 47° 20' 22.92" N LONG 114°

38' 29.56" W).

Maximum Volume:

Source Name: SEEPAY CREEK

Source Type: SURFACE WATER

Point of Diversion and Means of Diversion:

<u>ID</u>	Govt Lot	Qtr Sec	<u>Sec</u>	Twp	Rge	County
1		NENW	10	18N	24W	SANDERS

Period of Diversion: JANUARY 1 TO JANUARY 31	Flow Rate:	9.90 CFS
FEBRUARY 1 TO FEBRUARY 28	Flow Rate:	12.60 CFS
MARCH 1 TO MARCH 31	Flow Rate:	30.40 CFS
APRIL 1 TO APRIL 30	Flow Rate:	62.80 CFS
MAY 1 TO MAY 31	Flow Rate:	88.20 CFS
JUNE 1 TO JUNE 30	Flow Rate:	33.70 CFS
JULY 1 TO JULY 31	Flow Rate:	16.30 CFS
AUGUST 1 TO AUGUST 31	Flow Rate:	16.50 CFS
SEPTEMBER 1 TO SEPTEMBER 30	Flow Rate:	12.10 CFS
OCTOBER 1 TO OCTOBER 31	Flow Rate:	11.70 CFS
NOVEMBER 1 TO NOVEMBER 30	Flow Rate:	12.00 CFS
DECEMBER 1 TO DECEMBER 31	Flow Rate:	10.60 CFS

Diversion Means: INSTREAM **Diversion Type:** PRIMARY

THE POINT OF DIVERSION IS THE ADMINISTRATION POINT.

Period of Use: JANUARY 1 to DECEMBER 31

Place of Use:

<u>ID</u>	Acres Go	vt Lot Qtr Sec	<u>Sec</u>	Twp	Rge	County
1			1	17N	24W	SANDERS
2			31	18N	23W	SANDERS
3			10	18N	24W	SANDERS
4			11	18N	24W	SANDERS
5			14	18N	24W	SANDERS
6			23	18N	24W	SANDERS
7			25	18N	24W	SANDERS
8			26	18N	24W	SANDERS
9			36	18N	24W	SANDERS

Remarks:

Remarks:

THE MAP DATA SOURCE FOR PLACE OF USE AND POINT OF DIVERSION FOR THIS WATER RIGHT ARE CONTAINED IN A GIS DATABASE FILE ENTITLED "CSKT-MT WATER RIGHTS COMPACT." THIS FILE MAY BE DOWNLOADED FROM THE MONTANA STATE LIBRARY (NRIS.MT.GOV) OR OBTAINED IN HARDCOPY FORM FROM THE OFFICE OF THE ENGINEER OF THE FLATHEAD RESERVATION WATER MANAGEMENT BOARD.

THIS IS A NONCONSUMPTIVE INSTREAM FLOW WATER RIGHT; THE PURPOSE AND INSTREAM PLACE OF USE CANNOT BE CHANGED.

THIS WATER RIGHT HAS NO ARTIFICIAL MEANS OF DIVERSION OR CONTROL OF WATER THAT CAN BE USED TO CONTROL, MANIPULATE OR OTHERWISE AFFECT THE QUANTITY OF WATER AVAILABLE TO SATISFY THIS RIGHT.

THIS RIGHT SHALL PERTAIN TO ALL TRIBUTARIES AND SURFACE WATER SOURCES WITHIN THE WATERSHED AREA UPSTREAM OF THE IDENTIFIED POINT OF DIVERSION FOR THIS RIGHT.

THE EXERCISE OF THIS WATER RIGHT IS SUBJECT TO THE TERMS AND CONDITIONS OF THE WATER RIGHTS COMPACT ENTERED INTO BY THE CONFEDERATED SALISH AND KOOTENAI TRIBES, THE STATE OF MONTANA, AND THE UNITED STATES OF AMERICA.

SEE 30052745 MAP EXHIBIT(S) 1.

STATE OF MONTANA DEPARTMENT OF NATURAL RESOURCES AND CONSERVATION

1424 9TH AVENUE P.O.BOX 201601 HELENA, MONTANA 59620-1601

GENERAL ABSTRACT

Water Right Number: 76L 30052746 COMPACT

Version: 1 -- ORIGINAL RIGHT

Version Status:

Owners: USA (DEPT OF INTERIOR BUREAU OF INDIAN AFF)

IN TRUST FOR CONFEDERATED SALISH & KOOTENAI

TRIBES

OF MONTANA

911 NE 11TH AVENUE PORTLAND, OR 97232-4169

ALL COMMUNICATION SHALL BE COPIED TO THE CSKT TRIBAL CHAIRMAN AS THE

BENEFICIAL OWNER AT PO BOX 278, PABLO, MT 59855-0278.

Priority Date: TIME IMMEMORIAL
Purpose (use): FISH AND WILDLIFE

Maximum Flow Rate: 5.30 CFS

THE MEASUREMENT POINT FOR THIS WATER RIGHT SHALL BE WITHIN BURGESS CREEK (NESE SEC 8 T18N R24W) (LAT 47° 20′ 4.01″ N LONG 114° 40′

18.25" W).

Maximum Volume:

Source Name: BURGESS CREEK
Source Type: SURFACE WATER

Point of Diversion and Means of Diversion:

<u>ID</u>	Govt Lot	Qtr Sec	<u>Sec</u>	Twp	Rge	County
1		NESE	8	18N	24W	SANDERS

Period of Diversion: JANUARY 1 TO JANUARY 31	Flow Rate:	0.60 CFS
FEBRUARY 1 TO FEBRUARY 28	Flow Rate:	0.80 CFS
MARCH 1 TO MARCH 31	Flow Rate:	1.90 CFS
APRIL 1 TO APRIL 30	Flow Rate:	3.30 CFS
MAY 1 TO MAY 31	Flow Rate:	5.30 CFS
JUNE 1 TO JUNE 30	Flow Rate:	2.00 CFS
JULY 1 TO JULY 31	Flow Rate:	1.00 CFS
AUGUST 1 TO AUGUST 31	Flow Rate:	1.00 CFS
SEPTEMBER 1 TO SEPTEMBER 30	Flow Rate:	0.70 CFS
OCTOBER 1 TO OCTOBER 31	Flow Rate:	0.70 CFS
NOVEMBER 1 TO NOVEMBER 30	Flow Rate:	0.70 CFS
DECEMBER 1 TO DECEMBER 31	Flow Rate:	0.70 CFS

Diversion Means: INSTREAM **Diversion Type:** PRIMARY

THE POINT OF DIVERSION IS THE ADMINISTRATION POINT.

Period of Use: JANUARY 1 to DECEMBER 31

Place of Use:

$\underline{\mathbf{ID}}$	Acres Govt Lot	Qtr Sec Sec	<u>Twp</u>	Rge	County
1		8	18N	24W	SANDERS
2		9	18N	24W	SANDERS
3		16	18N	24W	SANDERS
4		17	18N	24W	SANDERS
5		20	18N	24W	SANDERS

Remarks:

THE MAP DATA SOURCE FOR PLACE OF USE AND POINT OF DIVERSION FOR THIS WATER RIGHT ARE CONTAINED IN A GIS DATABASE FILE ENTITLED "CSKT-MT WATER RIGHTS COMPACT." THIS FILE MAY BE DOWNLOADED FROM THE MONTANA STATE LIBRARY (NRIS.MT.GOV) OR OBTAINED IN HARDCOPY FORM FROM THE OFFICE OF THE ENGINEER OF THE FLATHEAD RESERVATION WATER MANAGEMENT BOARD.

Page 2 of 2

Remarks:

THIS WATER RIGHT HAS NO ARTIFICIAL MEANS OF DIVERSION OR CONTROL OF WATER THAT CAN BE USED TO CONTROL, MANIPULATE OR OTHERWISE AFFECT THE QUANTITY OF WATER AVAILABLE TO SATISFY THIS RIGHT.

THE EXERCISE OF THIS WATER RIGHT IS SUBJECT TO THE TERMS AND CONDITIONS OF THE WATER RIGHTS COMPACT ENTERED INTO BY THE CONFEDERATED SALISH AND KOOTENAI TRIBES, THE STATE OF MONTANA, AND THE UNITED STATES OF AMERICA.

THIS IS A NONCONSUMPTIVE INSTREAM FLOW WATER RIGHT; THE PURPOSE AND INSTREAM PLACE OF USE CANNOT BE CHANGED.

SEE 30052746 MAP EXHIBIT(S) 1.

THIS RIGHT SHALL PERTAIN TO ALL TRIBUTARIES AND SURFACE WATER SOURCES WITHIN THE WATERSHED AREA UPSTREAM OF THE IDENTIFIED POINT OF DIVERSION FOR THIS RIGHT.

STATE OF MONTANA DEPARTMENT OF NATURAL RESOURCES AND CONSERVATION

1424 9TH AVENUE P.O.BOX 201601 HELENA, MONTANA 59620-1601

GENERAL ABSTRACT

Water Right Number: 76L 30052747 COMPACT

Version: 1 -- ORIGINAL RIGHT

Version Status:

Owners: USA (DEPT OF INTERIOR BUREAU OF INDIAN AFF)

IN TRUST FOR CONFEDERATED SALISH & KOOTENAL

TRIBES

OF MONTANA

911 NE 11TH AVENUE PORTLAND, OR 97232-4169

ALL COMMUNICATION SHALL BE COPIED TO THE CSKT TRIBAL CHAIRMAN AS THE

BENEFICIAL OWNER AT PO BOX 278, PABLO, MT 59855-0278.

Priority Date: TIME IMMEMORIAL
Purpose (use): FISH AND WILDLIFE

Maximum Flow Rate: 3.20 CFS

THE MEASUREMENT POINT FOR THIS WATER RIGHT SHALL BE WITHIN LITTLE MONEY CREEK (SESE SEC 5 T18N R24W) (LAT 47° 20' 38.64" N LONG 114° 40'

22.30" W).

Maximum Volume:

Source Name: LITTLE MONEY CREEK
Source Type: SURFACE WATER

Point of Diversion and Means of Diversion:

<u>ID</u>	Govt Lot	Qtr Sec	<u>Sec</u>	Twp	Rge	County
1		SESE	5	18N	24W	SANDERS

Period of Diversion: JANUARY 1 TO JANUARY 31 0.00 CFS Flow Rate: FEBRUARY 1 TO FEBRUARY 28 Flow Rate: 0.00 CFS MARCH 1 TO MARCH 31 Flow Rate: 1.10 CFS APRIL 1 TO APRIL 30 Flow Rate: 2.80 CFS MAY 1 TO MAY 31 Flow Rate: 3.20 CFS JUNE 1 TO JUNE 30 Flow Rate: 1.70 CFS JULY 1 TO JULY 31 Flow Rate: 0.00 CFS **AUGUST 1 TO AUGUST 31** Flow Rate: 0.00 CFS SEPTEMBER 1 TO SEPTEMBER 30 Flow Rate: 0.00 CFS OCTOBER 1 TO OCTOBER 31 Flow Rate: 0.00 CFS **NOVEMBER 1 TO NOVEMBER 30** Flow Rate: 0.00 CFS **DECEMBER 1 TO DECEMBER 31** Flow Rate: 0.00 CFS

Diversion Means: INSTREAM **Diversion Type:** PRIMARY

THE POINT OF DIVERSION IS THE ADMINISTRATION POINT.

Period of Use: JANUARY 1 to DECEMBER 31

Place of Use:

$\overline{\mathbf{ID}}$	Acres Govt L	ot Qtr Sec	<u>Sec</u>	<u>Twp</u>	<u>Rge</u>	County
1			4	18N	24W	SANDERS
2			5	18N	24W	SANDERS
3			33	19N	24W	SANDERS

Remarks:

THE MAP DATA SOURCE FOR PLACE OF USE AND POINT OF DIVERSION FOR THIS WATER RIGHT ARE CONTAINED IN A GIS DATABASE FILE ENTITLED "CSKT-MT WATER RIGHTS COMPACT." THIS FILE MAY BE DOWNLOADED FROM THE MONTANA STATE LIBRARY (NRIS.MT.GOV) OR OBTAINED IN HARDCOPY FORM FROM THE OFFICE OF THE ENGINEER OF THE FLATHEAD RESERVATION WATER MANAGEMENT BOARD.

THE EXERCISE OF THIS WATER RIGHT IS SUBJECT TO THE TERMS AND CONDITIONS OF THE WATER RIGHTS COMPACT ENTERED INTO BY THE CONFEDERATED SALISH AND KOOTENAI TRIBES, THE STATE OF MONTANA, AND THE UNITED STATES OF AMERICA.

Page 2 of 2

Remarks:

THIS WATER RIGHT HAS NO ARTIFICIAL MEANS OF DIVERSION OR CONTROL OF WATER THAT CAN BE USED TO CONTROL, MANIPULATE OR OTHERWISE AFFECT THE QUANTITY OF WATER AVAILABLE TO SATISFY THIS RIGHT.

SEE 30052747 MAP EXHIBIT(S) 1.

THIS RIGHT SHALL PERTAIN TO ALL TRIBUTARIES AND SURFACE WATER SOURCES WITHIN THE WATERSHED AREA UPSTREAM OF THE IDENTIFIED POINT OF DIVERSION FOR THIS RIGHT.

THIS IS A NONCONSUMPTIVE INSTREAM FLOW WATER RIGHT; THE PURPOSE AND INSTREAM PLACE OF USE CANNOT BE CHANGED.

STATE OF MONTANA DEPARTMENT OF NATURAL RESOURCES AND CONSERVATION

1424 9TH AVENUE P.O.BOX 201601 HELENA, MONTANA 59620-1601

GENERAL ABSTRACT

Water Right Number: 76L 30052748 COMPACT

Version: 1 -- ORIGINAL RIGHT

Version Status:

Owners: USA (DEPT OF INTERIOR BUREAU OF INDIAN AFF)

IN TRUST FOR CONFEDERATED SALISH & KOOTENAI

TRIBES

OF MONTANA

911 NE 11TH AVENUE PORTLAND, OR 97232-4169

ALL COMMUNICATION SHALL BE COPIED TO THE CSKT TRIBAL CHAIRMAN AS THE

BENEFICIAL OWNER AT PO BOX 278, PABLO, MT 59855-0278.

Priority Date: TIME IMMEMORIAL
Purpose (use): FISH AND WILDLIFE

Maximum Flow Rate: 9.80 CFS

THE MEASUREMENT POINT FOR THIS WATER RIGHT SHALL BE WITHIN FINLEY CREEK (SWSW SEC 30 T15N R19W) (LAT 47° 1' 26.50" N LONG 114° 3' 36.82"

Rge County

W).

Maximum Volume:

ID

Source Name: FINLEY CREEK

Source Type: SURFACE WATER

Govt Lot

THE SOURCE IS A TRIBUTARY OF JOCKO RIVER.

Sec

Point of Diversion and Means of Diversion:

1 SWSW 30 15N 19W MISSOULA
Period of Diversion: JANUARY 1 TO JANUARY 31 Flow Rate: 0.5

Qtr Sec

0.50 CFS FEBRUARY 1 TO FEBRUARY 28 0.50 CFS Flow Rate: MARCH 1 TO MARCH 31 Flow Rate: 0.60 CFS APRIL 1 TO APRIL 30 Flow Rate: 1.50 CFS MAY 1 TO MAY 31 Flow Rate: 9.80 CFS JUNE 1 TO JUNE 30 Flow Rate: 9.60 CFS Flow Rate: JULY 1 TO JULY 31 3.50 CFS AUGUST 1 TO AUGUST 31 Flow Rate: 1.50 CFS SEPTEMBER 1 TO SEPTEMBER 30 Flow Rate: 0.90 CFS OCTOBER 1 TO OCTOBER 31 Flow Rate: 0.70 CFS **NOVEMBER 1 TO NOVEMBER 30** Flow Rate: 0.60 CFS **DECEMBER 1 TO DECEMBER 31** Flow Rate: 0.40 CFS

<u>Twp</u>

Diversion Means: INSTREAM **Diversion Type:** PRIMARY

THE POINT OF DIVERSION IS THE ADMINISTRATION POINT.

Period of Use: JANUARY 1 to DECEMBER 31

Place of Use:

<u>ID</u> Acres Govt Lot Qtr Sec <u>Sec</u> Twp Rge County 1 30 19W **MISSOULA** 15N 2 31 15N 19W **MISSOULA**

Remarks:

THE MAP DATA SOURCE FOR PLACE OF USE AND POINT OF DIVERSION FOR THIS WATER RIGHT ARE CONTAINED IN A GIS DATABASE FILE ENTITLED "CSKT-MT WATER RIGHTS COMPACT." THIS FILE MAY BE DOWNLOADED FROM THE MONTANA STATE LIBRARY (NRIS.MT.GOV) OR OBTAINED IN HARDCOPY FORM FROM THE OFFICE OF THE ENGINEER OF THE FLATHEAD RESERVATION WATER MANAGEMENT BOARD.

THIS WATER RIGHT HAS NO ARTIFICIAL MEANS OF DIVERSION OR CONTROL OF WATER THAT CAN BE USED TO CONTROL, MANIPULATE OR OTHERWISE AFFECT THE QUANTITY OF WATER AVAILABLE TO SATISFY THIS RIGHT.

Page 2 of 2

Remarks:

THIS RIGHT SHALL PERTAIN TO ALL TRIBUTARIES AND SURFACE WATER SOURCES WITHIN THE WATERSHED AREA UPSTREAM OF THE IDENTIFIED POINT OF DIVERSION FOR THIS RIGHT.

SEE 30052748 MAP EXHIBIT(S) 1.

THIS IS A NONCONSUMPTIVE INSTREAM FLOW WATER RIGHT; THE PURPOSE AND INSTREAM PLACE OF USE CANNOT BE CHANGED.

THE EXERCISE OF THIS WATER RIGHT IS SUBJECT TO THE TERMS AND CONDITIONS OF THE WATER RIGHTS COMPACT ENTERED INTO BY THE CONFEDERATED SALISH AND KOOTENAI TRIBES, THE STATE OF MONTANA, AND THE UNITED STATES OF AMERICA.

STATE OF MONTANA DEPARTMENT OF NATURAL RESOURCES AND CONSERVATION

1424 9TH AVENUE P.O.BOX 201601 HELENA, MONTANA 59620-1601

GENERAL ABSTRACT

Water Right Number: 76L 30052749 COMPACT

Version: 1 -- ORIGINAL RIGHT

Version Status:

Owners: USA (DEPT OF INTERIOR BUREAU OF INDIAN AFF)

IN TRUST FOR CONFEDERATED SALISH & KOOTENAI

TRIBES

OF MONTANA

911 NE 11TH AVENUE PORTLAND, OR 97232-4169

ALL COMMUNICATION SHALL BE COPIED TO THE CSKT TRIBAL CHAIRMAN AS THE

BENEFICIAL OWNER AT PO BOX 278, PABLO, MT 59855-0278.

Priority Date: TIME IMMEMORIAL
Purpose (use): FISH AND WILDLIFE

Maximum Flow Rate: 3.00 CFS

THE MEASUREMENT POINT FOR THIS WATER RIGHT SHALL BE WITHIN FROG CREEK (SWNW SEC 24 T15N R20W) (LAT 47° 2' 43.30" N LONG 114° 4' 52.14"

W).

Maximum Volume:

Source Name: FROG CREEK

Source Type: SURFACE WATER

Point of Diversion and Means of Diversion:

<u>ID</u>	Govt Lot	Qtr Sec	<u>Sec</u>	Twp	Rge	County
1		SWNW	24	15N	20W	MISSOULA

Period of Diversion: JANUARY 1 TO JANUARY 31	Flow Rate:	0.10 CFS
FEBRUARY 1 TO FEBRUARY 28	Flow Rate:	0.10 CFS
MARCH 1 TO MARCH 31	Flow Rate:	0.20 CFS
APRIL 1 TO APRIL 30	Flow Rate:	0.50 CFS
MAY 1 TO MAY 31	Flow Rate:	3.00 CFS
JUNE 1 TO JUNE 30	Flow Rate:	2.90 CFS
JULY 1 TO JULY 31	Flow Rate:	1.10 CFS
AUGUST 1 TO AUGUST 31	Flow Rate:	0.50 CFS
SEPTEMBER 1 TO SEPTEMBER 30	Flow Rate:	0.30 CFS
OCTOBER 1 TO OCTOBER 31	Flow Rate:	0.20 CFS
NOVEMBER 1 TO NOVEMBER 30	Flow Rate:	0.20 CFS
DECEMBER 1 TO DECEMBER 31	Flow Rate:	0.10 CFS

Diversion Means: INSTREAM **Diversion Type:** PRIMARY

THE POINT OF DIVERSION IS THE ADMINISTRATION POINT.

Period of Use: JANUARY 1 to DECEMBER 31

Place of Use:

<u>ID</u>	Acres Govt Lot	Qtr Sec	<u>Sec</u>	<u>Twp</u>	Rge	County
1			9	15N	20W	MISSOULA
2			10	15N	20W	MISSOULA
3			14	15N	20W	MISSOULA
4			15	15N	20W	MISSOULA
5			23	15N	20W	MISSOULA
6			24	15N	20W	MISSOULA

Remarks:

THE MAP DATA SOURCE FOR PLACE OF USE AND POINT OF DIVERSION FOR THIS WATER RIGHT ARE CONTAINED IN A GIS DATABASE FILE ENTITLED "CSKT-MT WATER RIGHTS COMPACT." THIS FILE MAY BE DOWNLOADED FROM THE MONTANA STATE LIBRARY (NRIS.MT.GOV) OR OBTAINED IN HARDCOPY FORM FROM THE OFFICE OF THE ENGINEER OF THE FLATHEAD RESERVATION WATER MANAGEMENT BOARD.

Page 2 of 2

Remarks:

THIS IS A NONCONSUMPTIVE INSTREAM FLOW WATER RIGHT; THE PURPOSE AND INSTREAM PLACE OF USE CANNOT BE CHANGED.

THIS RIGHT SHALL PERTAIN TO ALL TRIBUTARIES AND SURFACE WATER SOURCES WITHIN THE WATERSHED AREA UPSTREAM OF THE IDENTIFIED POINT OF DIVERSION FOR THIS RIGHT.

THE EXERCISE OF THIS WATER RIGHT IS SUBJECT TO THE TERMS AND CONDITIONS OF THE WATER RIGHTS COMPACT ENTERED INTO BY THE CONFEDERATED SALISH AND KOOTENAI TRIBES, THE STATE OF MONTANA, AND THE UNITED STATES OF AMERICA.

THIS WATER RIGHT HAS NO ARTIFICIAL MEANS OF DIVERSION OR CONTROL OF WATER THAT CAN BE USED TO CONTROL, MANIPULATE OR OTHERWISE AFFECT THE QUANTITY OF WATER AVAILABLE TO SATISFY THIS RIGHT.

SEE 30052749 MAP EXHIBIT(S) 1.

STATE OF MONTANA DEPARTMENT OF NATURAL RESOURCES AND CONSERVATION

1424 9TH AVENUE P.O.BOX 201601 HELENA, MONTANA 59620-1601

GENERAL ABSTRACT

Water Right Number: 76L 30052750 COMPACT

Version: 1 -- ORIGINAL RIGHT

Version Status:

USA (DEPT OF INTERIOR BUREAU OF INDIAN AFF) **Owners:**

IN TRUST FOR CONFEDERATED SALISH & KOOTENAI

TRIBES

OF MONTANA

911 NE 11TH AVENUE PORTLAND, OR 97232-4169

ALL COMMUNICATION SHALL BE COPIED TO THE CSKT TRIBAL CHAIRMAN AS THE

BENEFICIAL OWNER AT PO BOX 278, PABLO, MT 59855-0278.

Priority Date: TIME IMMEMORIAL Purpose (use): FISH AND WILDLIFE

Maximum Flow Rate: 13.60 CFS

THE MEASUREMENT POINT FOR THIS WATER RIGHT SHALL BE WITHIN

ANTOINE CREEK (NESW SEC 19 T15N R19W) (LAT 47° 2' 35.21" N LONG 114° 3'

1.02" W).

Maximum Volume:

Source Name: ANTOINE CREEK

> **Source Type:** SURFACE WATER

Point of Diversion and Means of Diversion:

<u>ID</u>	Govt Lot	Qtr Sec	<u>Sec</u>	<u>Twp</u>	Rge	County
1		NESW	19	15N	19W	MISSOULA

Period of Diversion: JANUARY 1 TO JANUARY 31	Flow Rate:	0.70 CFS
FEBRUARY 1 TO FEBRUARY 28	Flow Rate:	0.60 CFS
MARCH 1 TO MARCH 31	Flow Rate:	0.90 CFS
APRIL 1 TO APRIL 30	Flow Rate:	2.10 CFS
MAY 1 TO MAY 31	Flow Rate:	13.60 CFS
JUNE 1 TO JUNE 30	Flow Rate:	13.30 CFS
JULY 1 TO JULY 31	Flow Rate:	4.80 CFS
AUGUST 1 TO AUGUST 31	Flow Rate:	2.10 CFS
SEPTEMBER 1 TO SEPTEMBER 30	Flow Rate:	1.30 CFS
OCTOBER 1 TO OCTOBER 31	Flow Rate:	1.00 CFS
NOVEMBER 1 TO NOVEMBER 30	Flow Rate:	0.80 CFS
DECEMBER 1 TO DECEMBER 31	Flow Rate:	0.50 CFS

Diversion Means: INSTREAM **Diversion Type: PRIMARY**

THE POINT OF DIVERSION IS THE ADMINISTRATION POINT.

Period of Use: JANUARY 1 to DECEMBER 31

Place of Use:

<u>ID</u>	Acres Govt Lot	Qtr Sec	<u>Sec</u>	Twp	Rge	County
1			15	15N	19W	MISSOULA
2			19	15N	19W	MISSOULA
3			20	15N	19W	MISSOULA
4			21	15N	19W	MISSOULA
5			22	15N	19W	MISSOULA

Remarks:

THE MAP DATA SOURCE FOR PLACE OF USE AND POINT OF DIVERSION FOR THIS WATER RIGHT ARE CONTAINED IN A GIS DATABASE FILE ENTITLED "CSKT-MT WATER RIGHTS COMPACT." THIS FILE MAY BE DOWNLOADED FROM THE MONTANA STATE LIBRARY (NRIS.MT.GOV) OR OBTAINED IN HARDCOPY FORM FROM THE OFFICE OF THE ENGINEER OF THE FLATHEAD RESERVATION WATER MANAGEMENT BOARD.

Page 2 of 2

Remarks:

THE EXERCISE OF THIS WATER RIGHT IS SUBJECT TO THE TERMS AND CONDITIONS OF THE WATER RIGHTS COMPACT ENTERED INTO BY THE CONFEDERATED SALISH AND KOOTENAI TRIBES, THE STATE OF MONTANA, AND THE UNITED STATES OF AMERICA.

THIS IS A NONCONSUMPTIVE INSTREAM FLOW WATER RIGHT; THE PURPOSE AND INSTREAM PLACE OF USE CANNOT BE CHANGED.

THIS RIGHT SHALL PERTAIN TO ALL TRIBUTARIES AND SURFACE WATER SOURCES WITHIN THE WATERSHED AREA UPSTREAM OF THE IDENTIFIED POINT OF DIVERSION FOR THIS RIGHT.

SEE 30052750 MAP EXHIBIT(S) 1.

THIS WATER RIGHT HAS NO ARTIFICIAL MEANS OF DIVERSION OR CONTROL OF WATER THAT CAN BE USED TO CONTROL, MANIPULATE OR OTHERWISE AFFECT THE QUANTITY OF WATER AVAILABLE TO SATISFY THIS RIGHT.

STATE OF MONTANA DEPARTMENT OF NATURAL RESOURCES AND CONSERVATION

1424 9TH AVENUE P.O.BOX 201601 HELENA, MONTANA 59620-1601

GENERAL ABSTRACT

Water Right Number: 76L 30052751 COMPACT

Version: 1 -- ORIGINAL RIGHT

Version Status:

Owners: USA (DEPT OF INTERIOR BUREAU OF INDIAN AFF)

IN TRUST FOR CONFEDERATED SALISH & KOOTENAI

TRIBES

OF MONTANA

911 NE 11TH AVENUE PORTLAND, OR 97232-4169

ALL COMMUNICATION SHALL BE COPIED TO THE CSKT TRIBAL CHAIRMAN AS THE

BENEFICIAL OWNER AT PO BOX 278, PABLO, MT 59855-0278.

Priority Date: TIME IMMEMORIAL
Purpose (use): FISH AND WILDLIFE

Maximum Flow Rate: 7.40 CFS

THE MEASUREMENT POINT FOR THIS WATER RIGHT SHALL BE WITHIN CHRISTINE CREEK (NWNW SEC 7 T15N R19W) (LAT 47° 4' 37.33" N LONG 114°

3' 20.78" W).

Maximum Volume:

Source Name: CHRISTINE CREEK
Source Type: SURFACE WATER

Point of Diversion and Means of Diversion:

<u>ID</u>	Govt Lot	Qtr Sec	<u>Sec</u>	Twp	Rge	County
1		NWNW	7	15N	19W	MISSOULA

Period of Diversion: JANUARY 1 TO JANUARY 31	Flow Rate:	0.40 CFS
FEBRUARY 1 TO FEBRUARY 28	Flow Rate:	0.40 CFS
MARCH 1 TO MARCH 31	Flow Rate:	0.50 CFS
APRIL 1 TO APRIL 30	Flow Rate:	1.20 CFS
MAY 1 TO MAY 31	Flow Rate:	7.40 CFS
JUNE 1 TO JUNE 30	Flow Rate:	7.30 CFS
JULY 1 TO JULY 31	Flow Rate:	2.60 CFS
AUGUST 1 TO AUGUST 31	Flow Rate:	1.20 CFS
SEPTEMBER 1 TO SEPTEMBER 30	Flow Rate:	0.70 CFS
OCTOBER 1 TO OCTOBER 31	Flow Rate:	0.50 CFS
NOVEMBER 1 TO NOVEMBER 30	Flow Rate:	0.40 CFS
DECEMBER 1 TO DECEMBER 31	Flow Rate:	0.30 CFS

Diversion Means: INSTREAM **Diversion Type:** PRIMARY

THE POINT OF DIVERSION IS THE ADMINISTRATION POINT.

Period of Use: JANUARY 1 to DECEMBER 31

Place of Use:

<u>ID</u>	Acres Govt Lot	Qtr Sec	<u>Sec</u>	<u>Twp</u>	Rge	County
1			7	15N	19W	MISSOULA
2			8	15N	19W	MISSOULA
3			15	15N	19W	MISSOULA
4			16	15N	19W	MISSOULA
5			17	15N	19W	MISSOULA
6			18	15N	19W	MISSOULA

Remarks:

THE MAP DATA SOURCE FOR PLACE OF USE AND POINT OF DIVERSION FOR THIS WATER RIGHT ARE CONTAINED IN A GIS DATABASE FILE ENTITLED "CSKT-MT WATER RIGHTS COMPACT." THIS FILE MAY BE DOWNLOADED FROM THE MONTANA STATE LIBRARY (NRIS.MT.GOV) OR OBTAINED IN HARDCOPY FORM FROM THE OFFICE OF THE ENGINEER OF THE FLATHEAD RESERVATION WATER MANAGEMENT BOARD.

Page 2 of 2

Remarks:

THIS IS A NONCONSUMPTIVE INSTREAM FLOW WATER RIGHT; THE PURPOSE AND INSTREAM PLACE OF USE CANNOT BE CHANGED.

THIS WATER RIGHT HAS NO ARTIFICIAL MEANS OF DIVERSION OR CONTROL OF WATER THAT CAN BE USED TO CONTROL, MANIPULATE OR OTHERWISE AFFECT THE QUANTITY OF WATER AVAILABLE TO SATISFY THIS RIGHT.

THE EXERCISE OF THIS WATER RIGHT IS SUBJECT TO THE TERMS AND CONDITIONS OF THE WATER RIGHTS COMPACT ENTERED INTO BY THE CONFEDERATED SALISH AND KOOTENAI TRIBES, THE STATE OF MONTANA, AND THE UNITED STATES OF AMERICA.

THIS RIGHT SHALL PERTAIN TO ALL TRIBUTARIES AND SURFACE WATER SOURCES WITHIN THE WATERSHED AREA UPSTREAM OF THE IDENTIFIED POINT OF DIVERSION FOR THIS RIGHT.

SEE 30052751 MAP EXHIBIT(S) 1.

76L 30052752 Category: INSTREAM - NATURAL V1.2022_0309 APPENDIX 10

Page 1 of 2

STATE OF MONTANA DEPARTMENT OF NATURAL RESOURCES AND CONSERVATION

1424 9TH AVENUE P.O.BOX 201601 HELENA, MONTANA 59620-1601

GENERAL ABSTRACT

Water Right Number: 76L 30052752 COMPACT

Version: 1 -- ORIGINAL RIGHT

Version Status:

Owners: USA (DEPT OF INTERIOR BUREAU OF INDIAN AFF)

IN TRUST FOR CONFEDERATED SALISH & KOOTENAI

TRIBES

OF MONTANA

911 NE 11TH AVENUE PORTLAND, OR 97232-4169

ALL COMMUNICATION SHALL BE COPIED TO THE CSKT TRIBAL CHAIRMAN AS THE

BENEFICIAL OWNER AT PO BOX 278, PABLO, MT 59855-0278.

Priority Date: TIME IMMEMORIAL
Purpose (use): FISH AND WILDLIFE

Maximum Flow Rate: 7.10 CFS

THE MEASUREMENT POINT FOR THIS WATER RIGHT SHALL BE WITHIN THE UNNAMED TRIBUTARY OF FINLEY CREEK (SWNE SEC 6 T15N R19W) (LAT 47° 5'

27.01" N LONG 114° 2' 43.62" W).

Maximum Volume:

Source Name: UNNAMED TRIBUTARY OF FINLEY CREEK

Source Type: SURFACE WATER

Point of Diversion and Means of Diversion:

<u>ID</u>	Govt Lot	Qtr Sec	<u>Sec</u>	Twp	Rge	County
1		SWNE	6	15N	19W	MISSOULA

Period of Diversion: JANUARY 1 TO JANUARY 31	Flow Rate:	0.00 CFS
FEBRUARY 1 TO FEBRUARY 28	Flow Rate:	0.00 CFS
MARCH 1 TO MARCH 31	Flow Rate:	0.00 CFS
APRIL 1 TO APRIL 30	Flow Rate:	7.10 CFS
MAY 1 TO MAY 31	Flow Rate:	2.00 CFS
JUNE 1 TO JUNE 30	Flow Rate:	0.90 CFS
JULY 1 TO JULY 31	Flow Rate:	0.00 CFS
AUGUST 1 TO AUGUST 31	Flow Rate:	0.00 CFS
SEPTEMBER 1 TO SEPTEMBER 30	Flow Rate:	0.00 CFS
OCTOBER 1 TO OCTOBER 31	Flow Rate:	0.00 CFS
NOVEMBER 1 TO NOVEMBER 30	Flow Rate:	0.00 CFS
DECEMBER 1 TO DECEMBER 31	Flow Rate:	0.00 CFS

Diversion Means: INSTREAM **Diversion Type:** PRIMARY

THE POINT OF DIVERSION IS THE ADMINISTRATION POINT.

Period of Use: JANUARY 1 to DECEMBER 31

Place of Use:

<u> 110</u>	Acres Govt L	<u>ot Qtr Sec</u> <u>Sec</u>	<u>Twp</u>	<u>Rge</u>	County
1		5	15N	19W	MISSOULA
2		6	15N	19W	MISSOULA
3		8	15N	19W	MISSOULA
4		9	15N	19W	MISSOULA

Remarks:

THE MAP DATA SOURCE FOR PLACE OF USE AND POINT OF DIVERSION FOR THIS WATER RIGHT ARE CONTAINED IN A GIS DATABASE FILE ENTITLED "CSKT-MT WATER RIGHTS COMPACT." THIS FILE MAY BE DOWNLOADED FROM THE MONTANA STATE LIBRARY (NRIS.MT.GOV) OR OBTAINED IN HARDCOPY FORM FROM THE OFFICE OF THE ENGINEER OF THE FLATHEAD RESERVATION WATER MANAGEMENT BOARD.

THE EXERCISE OF THIS WATER RIGHT IS SUBJECT TO THE TERMS AND CONDITIONS OF THE WATER RIGHTS COMPACT ENTERED INTO BY THE CONFEDERATED SALISH AND KOOTENAI TRIBES, THE STATE OF MONTANA, AND THE UNITED STATES OF AMERICA.

PROPOSED.V1.2015

Page 2 of 2

Remarks:

THIS WATER RIGHT HAS NO ARTIFICIAL MEANS OF DIVERSION OR CONTROL OF WATER THAT CAN BE USED TO CONTROL, MANIPULATE OR OTHERWISE AFFECT THE QUANTITY OF WATER AVAILABLE TO SATISFY THIS RIGHT.

SEE 30052752 MAP EXHIBIT(S) 1.

THIS RIGHT SHALL PERTAIN TO ALL TRIBUTARIES AND SURFACE WATER SOURCES WITHIN THE WATERSHED AREA UPSTREAM OF THE IDENTIFIED POINT OF DIVERSION FOR THIS RIGHT.

THIS IS A NONCONSUMPTIVE INSTREAM FLOW WATER RIGHT; THE PURPOSE AND INSTREAM PLACE OF USE CANNOT BE CHANGED.

76L 30052753 Category: INSTREAM - NATURAL

V1.2022_0309 APPENDIX 10 Page 1 of 2

STATE OF MONTANA DEPARTMENT OF NATURAL RESOURCES AND CONSERVATION

1424 9TH AVENUE P.O.BOX 201601 HELENA, MONTANA 59620-1601

GENERAL ABSTRACT

Water Right Number: 76L 30052753 COMPACT

Version: 1 -- ORIGINAL RIGHT

Version Status:

USA (DEPT OF INTERIOR BUREAU OF INDIAN AFF) **Owners:**

IN TRUST FOR CONFEDERATED SALISH & KOOTENAI

TRIBES

OF MONTANA

911 NE 11TH AVENUE PORTLAND, OR 97232-4169

ALL COMMUNICATION SHALL BE COPIED TO THE CSKT TRIBAL CHAIRMAN AS THE

BENEFICIAL OWNER AT PO BOX 278, PABLO, MT 59855-0278.

Priority Date: TIME IMMEMORIAL Purpose (use): FISH AND WILDLIFE

Maximum Flow Rate: 9.20 CFS

> THE MEASUREMENT POINT FOR THIS WATER RIGHT SHALL BE WITHIN SCHLEY CREEK (SWNE SEC 5 T15N R19W) (LAT 47° 5' 20.95" N LONG 114° 1'

41.98" W).

Maximum Volume:

Source Name: SCHLEY CREEK

> **Source Type:** SURFACE WATER

Point of Diversion and Means of Diversion:

<u>ID</u>	Govt Lot	Qtr Sec	Sec	<u>Twp</u>	Rge	County
1		SWNE	5	15N	19W	MISSOULA

Period of Diversion: JANUARY 1 TO JANUARY 31 0.40 CFS Flow Rate: FEBRUARY 1 TO FEBRUARY 28 Flow Rate: 0.40 CFS MARCH 1 TO MARCH 31 Flow Rate: 0.60 CFS APRIL 1 TO APRIL 30 Flow Rate: 1.40 CFS MAY 1 TO MAY 31 Flow Rate: 9.20 CFS JUNE 1 TO JUNE 30 Flow Rate: 9.00 CFS JULY 1 TO JULY 31 Flow Rate: 3.30 CFS **AUGUST 1 TO AUGUST 31** Flow Rate: 1.40 CFS SEPTEMBER 1 TO SEPTEMBER 30 Flow Rate: 0.90 CFS OCTOBER 1 TO OCTOBER 31 Flow Rate: 0.70 CFS **NOVEMBER 1 TO NOVEMBER 30** Flow Rate: 0.50 CFS **DECEMBER 1 TO DECEMBER 31** Flow Rate: 0.30 CFS

Diversion Means: INSTREAM Diversion Type: PRIMARY

THE POINT OF DIVERSION IS THE ADMINISTRATION POINT.

Period of Use: JANUARY 1 to DECEMBER 31

Place of Use:

$\overline{\mathbf{D}}$	Acres Govt Lot	Qtr Sec	<u>Sec</u>	<u>Twp</u>	Rge	County
1			4	15N	19W	MISSOULA
2			5	15N	19W	MISSOULA
3			9	15N	19W	MISSOULA
4			10	15N	19W	MISSOULA

Remarks:

THE MAP DATA SOURCE FOR PLACE OF USE AND POINT OF DIVERSION FOR THIS WATER RIGHT ARE CONTAINED IN A GIS DATABASE FILE ENTITLED "CSKT-MT WATER RIGHTS COMPACT." THIS FILE MAY BE DOWNLOADED FROM THE MONTANA STATE LIBRARY (NRIS.MT.GOV) OR OBTAINED IN HARDCOPY FORM FROM THE OFFICE OF THE ENGINEER OF THE FLATHEAD RESERVATION WATER MANAGEMENT BOARD.

THIS WATER RIGHT HAS NO ARTIFICIAL MEANS OF DIVERSION OR CONTROL OF WATER THAT CAN BE USED TO CONTROL, MANIPULATE OR OTHERWISE AFFECT THE QUANTITY OF WATER AVAILABLE TO SATISFY THIS RIGHT.

PROPOSED.V1.2015

V1.2022_0309 APPENDIX 10 Page 2 of 2

Remarks:

THIS RIGHT SHALL PERTAIN TO ALL TRIBUTARIES AND SURFACE WATER SOURCES WITHIN THE WATERSHED AREA UPSTREAM OF THE IDENTIFIED POINT OF DIVERSION FOR THIS RIGHT.

THIS IS A NONCONSUMPTIVE INSTREAM FLOW WATER RIGHT; THE PURPOSE AND INSTREAM PLACE OF USE CANNOT BE CHANGED.

THE EXERCISE OF THIS WATER RIGHT IS SUBJECT TO THE TERMS AND CONDITIONS OF THE WATER RIGHTS COMPACT ENTERED INTO BY THE CONFEDERATED SALISH AND KOOTENAI TRIBES, THE STATE OF MONTANA, AND THE UNITED STATES OF AMERICA.

SEE 30052753 MAP EXHIBIT(S) 1.

Page 1 of 2

STATE OF MONTANA DEPARTMENT OF NATURAL RESOURCES AND CONSERVATION

1424 9TH AVENUE P.O.BOX 201601 HELENA, MONTANA 59620-1601

GENERAL ABSTRACT

Water Right Number: 76L 30052754 COMPACT

Version: 1 -- ORIGINAL RIGHT

Version Status:

Owners: USA (DEPT OF INTERIOR BUREAU OF INDIAN AFF)

IN TRUST FOR CONFEDERATED SALISH & KOOTENAI

TRIBES

OF MONTANA

911 NE 11TH AVENUE PORTLAND, OR 97232-4169

ALL COMMUNICATION SHALL BE COPIED TO THE CSKT TRIBAL CHAIRMAN AS THE

BENEFICIAL OWNER AT PO BOX 278, PABLO, MT 59855-0278.

Priority Date: TIME IMMEMORIAL
Purpose (use): FISH AND WILDLIFE

Maximum Flow Rate: 69.80 CFS

THE MEASUREMENT POINT FOR THIS WATER RIGHT SHALL BE WITHIN THE EAST FORK OF FINLEY CREEK (SESW SEC 32 T16N R19W) (LAT 47° 5' 42.27" N

LONG 114° 1' 54.74" W).

Maximum Volume:

Source Name: FINLEY CREEK, EAST FORK

Source Type: SURFACE WATER

Point of Diversion and Means of Diversion:

 ID
 Govt Lot
 Qtr Sec
 Sec
 Twp
 Rge
 County

 1
 SESW
 32
 16N
 19W
 MISSOULA

Period of Diversion: JANUARY 1 TO JANUARY 31 3.30 CFS Flow Rate: FEBRUARY 1 TO FEBRUARY 28 Flow Rate: 3.30 CFS MARCH 1 TO MARCH 31 Flow Rate: 4.50 CFS APRIL 1 TO APRIL 30 Flow Rate: 11.00 CFS MAY 1 TO MAY 31 Flow Rate: 69.80 CFS JUNE 1 TO JUNE 30 Flow Rate: 68.50 CFS JULY 1 TO JULY 31 Flow Rate: 24.80 CFS **AUGUST 1 TO AUGUST 31** Flow Rate: 10.80 CFS SEPTEMBER 1 TO SEPTEMBER 30 Flow Rate: 6.60 CFS OCTOBER 1 TO OCTOBER 31 Flow Rate: 5.10 CFS **NOVEMBER 1 TO NOVEMBER 30** Flow Rate: 4.20 CFS **DECEMBER 1 TO DECEMBER 31** Flow Rate: 2.70 CFS

Diversion Means: INSTREAM **Diversion Type:** PRIMARY

THE POINT OF DIVERSION IS THE ADMINISTRATION POINT.

Period of Use: JANUARY 1 to DECEMBER 31

Place of Use:

<u>ID</u>	<u>Acres</u>	Govt Lot	Qtr Sec	<u>Sec</u>	Twp	Rge	County
1				2	15N	19W	MISSOULA
2				3	15N	19W	MISSOULA
3				4	15N	19W	MISSOULA
4				5	15N	19W	MISSOULA
5				11	15N	19W	MISSOULA
6				14	15N	19W	MISSOULA
7				32	16N	19W	MISSOULA
8				33	16N	19W	MISSOULA

Remarks:

Page 2 of 2

Remarks:

THE MAP DATA SOURCE FOR PLACE OF USE AND POINT OF DIVERSION FOR THIS WATER RIGHT ARE CONTAINED IN A GIS DATABASE FILE ENTITLED "CSKT-MT WATER RIGHTS COMPACT." THIS FILE MAY BE DOWNLOADED FROM THE MONTANA STATE LIBRARY (NRIS.MT.GOV) OR OBTAINED IN HARDCOPY FORM FROM THE OFFICE OF THE ENGINEER OF THE FLATHEAD RESERVATION WATER MANAGEMENT BOARD.

SEE 30052754 MAP EXHIBIT(S) 1.

THIS WATER RIGHT HAS NO ARTIFICIAL MEANS OF DIVERSION OR CONTROL OF WATER THAT CAN BE USED TO CONTROL, MANIPULATE OR OTHERWISE AFFECT THE QUANTITY OF WATER AVAILABLE TO SATISFY THIS RIGHT.

THIS RIGHT SHALL PERTAIN TO ALL TRIBUTARIES AND SURFACE WATER SOURCES WITHIN THE WATERSHED AREA UPSTREAM OF THE IDENTIFIED POINT OF DIVERSION FOR THIS RIGHT.

THIS IS A NONCONSUMPTIVE INSTREAM FLOW WATER RIGHT; THE PURPOSE AND INSTREAM PLACE OF USE CANNOT BE CHANGED.

THE EXERCISE OF THIS WATER RIGHT IS SUBJECT TO THE TERMS AND CONDITIONS OF THE WATER RIGHTS COMPACT ENTERED INTO BY THE CONFEDERATED SALISH AND KOOTENAI TRIBES, THE STATE OF MONTANA, AND THE UNITED STATES OF AMERICA.

Category: INSTREAM - NATURAL

V1.2022_0309 APPENDIX 10

Page 1 of 2

STATE OF MONTANA DEPARTMENT OF NATURAL RESOURCES AND CONSERVATION

1424 9TH AVENUE P.O.BOX 201601 HELENA, MONTANA 59620-1601

GENERAL ABSTRACT

Water Right Number: 76L 30052755 COMPACT

Version: 1 -- ORIGINAL RIGHT

Version Status:

Owners: USA (DEPT OF INTERIOR BUREAU OF INDIAN AFF)

IN TRUST FOR CONFEDERATED SALISH & KOOTENAI

TRIBES

OF MONTANA

911 NE 11TH AVENUE PORTLAND, OR 97232-4169

ALL COMMUNICATION SHALL BE COPIED TO THE CSKT TRIBAL CHAIRMAN AS THE

BENEFICIAL OWNER AT PO BOX 278, PABLO, MT 59855-0278.

Priority Date: TIME IMMEMORIAL
Purpose (use): FISH AND WILDLIFE

Maximum Flow Rate: 8.10 CFS

THE MEASUREMENT POINT FOR THIS WATER RIGHT SHALL BE WITHIN CHARITY CREEK (SENW SEC 36 T16N R20W) (LAT 47° 6' 11.04" N LONG 114° 4'

15.20" W).

Maximum Volume:

Source Name: CHARITY CREEK

Source Type: SURFACE WATER

Point of Diversion and Means of Diversion:

<u>ID</u>	Govt Lot	Qtr Sec	<u>Sec</u>	Twp	Rge	County
1		SENW	36	16N	20W	MISSOULA

Period of Diversion: JANUARY 1 TO JANUARY 31	Flow Rate:	0.40 CFS
FEBRUARY 1 TO FEBRUARY 28	Flow Rate:	0.40 CFS
MARCH 1 TO MARCH 31	Flow Rate:	0.50 CFS
APRIL 1 TO APRIL 30	Flow Rate:	1.30 CFS
MAY 1 TO MAY 31	Flow Rate:	8.10 CFS
JUNE 1 TO JUNE 30	Flow Rate:	7.90 CFS
JULY 1 TO JULY 31	Flow Rate:	2.90 CFS
AUGUST 1 TO AUGUST 31	Flow Rate:	1.30 CFS
SEPTEMBER 1 TO SEPTEMBER 30	Flow Rate:	0.80 CFS
OCTOBER 1 TO OCTOBER 31	Flow Rate:	0.60 CFS
NOVEMBER 1 TO NOVEMBER 30	Flow Rate:	0.50 CFS
DECEMBER 1 TO DECEMBER 31	Flow Rate:	0.30 CFS

Diversion Means: INSTREAM **Diversion Type:** PRIMARY

THE POINT OF DIVERSION IS THE ADMINISTRATION POINT.

Period of Use: JANUARY 1 to DECEMBER 31

Place of Use:

$\underline{\mathbf{ID}}$	Acres Govt Lot	Qtr Sec	<u>Sec</u>	Twp	Rge	County
1			3	15N	20W	MISSOULA
2			34	16N	20W	MISSOULA
3			35	16N	20W	MISSOULA
4			36	16N	20W	MISSOULA

Remarks:

THE MAP DATA SOURCE FOR PLACE OF USE AND POINT OF DIVERSION FOR THIS WATER RIGHT ARE CONTAINED IN A GIS DATABASE FILE ENTITLED "CSKT-MT WATER RIGHTS COMPACT." THIS FILE MAY BE DOWNLOADED FROM THE MONTANA STATE LIBRARY (NRIS.MT.GOV) OR OBTAINED IN HARDCOPY FORM FROM THE OFFICE OF THE ENGINEER OF THE FLATHEAD RESERVATION WATER MANAGEMENT BOARD.

THE EXERCISE OF THIS WATER RIGHT IS SUBJECT TO THE TERMS AND CONDITIONS OF THE WATER RIGHTS COMPACT ENTERED INTO BY THE CONFEDERATED SALISH AND KOOTENAI TRIBES, THE STATE OF MONTANA, AND THE UNITED STATES OF AMERICA.

PROPOSED.V1.2015

Page 2 of 2

Remarks:

THIS IS A NONCONSUMPTIVE INSTREAM FLOW WATER RIGHT; THE PURPOSE AND INSTREAM PLACE OF USE CANNOT BE CHANGED.

SEE 30052755 MAP EXHIBIT(S) 1.

THIS WATER RIGHT HAS NO ARTIFICIAL MEANS OF DIVERSION OR CONTROL OF WATER THAT CAN BE USED TO CONTROL, MANIPULATE OR OTHERWISE AFFECT THE QUANTITY OF WATER AVAILABLE TO SATISFY THIS RIGHT.

THIS RIGHT SHALL PERTAIN TO ALL TRIBUTARIES AND SURFACE WATER SOURCES WITHIN THE WATERSHED AREA UPSTREAM OF THE IDENTIFIED POINT OF DIVERSION FOR THIS RIGHT.

Category: INSTREAM - NATURAL

V1.2022_0309 APPENDIX 10 Page 1 of 2

STATE OF MONTANA

DEPARTMENT OF NATURAL RESOURCES AND CONSERVATION

1424 9TH AVENUE P.O.BOX 201601 HELENA, MONTANA 59620-1601

GENERAL ABSTRACT

Water Right Number: 76L 30052756 COMPACT

Version: 1 -- ORIGINAL RIGHT

Version Status:

Owners: USA (DEPT OF INTERIOR BUREAU OF INDIAN AFF)

IN TRUST FOR CONFEDERATED SALISH & KOOTENAI

TRIBES

OF MONTANA

911 NE 11TH AVENUE PORTLAND, OR 97232-4169

ALL COMMUNICATION SHALL BE COPIED TO THE CSKT TRIBAL CHAIRMAN AS THE

BENEFICIAL OWNER AT PO BOX 278, PABLO, MT 59855-0278.

Priority Date: TIME IMMEMORIAL
Purpose (use): FISH AND WILDLIFE

Maximum Flow Rate: 3.20 CFS

THE MEASUREMENT POINT FOR THIS WATER RIGHT SHALL BE WITHIN

MCCLURE CREEK (SWSE SEC 28 T16N R19W) (LAT 47° 6' 43.40" N LONG 114° 0'

19.17" W).

Maximum Volume:

Source Name: MCCLURE CREEK
Source Type: SURFACE WATER

Point of Diversion and Means of Diversion:

<u>ID</u> <u>Govt Lot</u> <u>Qtr Sec</u> <u>Sec</u> <u>Twp</u> <u>Rge</u> <u>County</u> 1 SWSE 28 16N 19W MISSOULA

Period of Diversion: JANUARY 1 TO JANUARY 31 Flow Rate: 0.10 CFS

FEBRUARY 1 TO FEBRUARY 28 Flow Rate: 0.20 CFS MARCH 1 TO MARCH 31 Flow Rate: 0.20 CFS APRIL 1 TO APRIL 30 0.50 CFS Flow Rate: MAY 1 TO MAY 31 3.20 CFS Flow Rate: JUNE 1 TO JUNE 30 Flow Rate: 3.20 CFS JULY 1 TO JULY 31 Flow Rate: 1.10 CFS AUGUST 1 TO AUGUST 31 Flow Rate: 0.50 CFS SEPTEMBER 1 TO SEPTEMBER 30 Flow Rate: 0.30 CFS OCTOBER 1 TO OCTOBER 31 Flow Rate: 0.20 CFS **NOVEMBER 1 TO NOVEMBER 30** Flow Rate: 0.20 CFS **DECEMBER 1 TO DECEMBER 31** Flow Rate: 0.10 CFS

Diversion Means: INSTREAM **Diversion Type:** PRIMARY

THE POINT OF DIVERSION IS THE ADMINISTRATION POINT.

Period of Use: JANUARY 1 to DECEMBER 31

Place of Use:

<u>ID</u>	<u>Acres</u>	Govt Lot	Qtr Sec	<u>Sec</u>	<u>Twp</u>	Rge	County
1				28	16N	19W	MISSOULA
2				33	16N	19W	MISSOULA
3				34	16N	19W	MISSOULA

Remarks:

THE MAP DATA SOURCE FOR PLACE OF USE AND POINT OF DIVERSION FOR THIS WATER RIGHT ARE CONTAINED IN A GIS DATABASE FILE ENTITLED "CSKT-MT WATER RIGHTS COMPACT." THIS FILE MAY BE DOWNLOADED FROM THE MONTANA STATE LIBRARY (NRIS.MT.GOV) OR OBTAINED IN HARDCOPY FORM FROM THE OFFICE OF THE ENGINEER OF THE FLATHEAD RESERVATION WATER MANAGEMENT BOARD.

SEE 30052756 MAP EXHIBIT(S) 1.

Page 2 of 2

Remarks:

THIS WATER RIGHT HAS NO ARTIFICIAL MEANS OF DIVERSION OR CONTROL OF WATER THAT CAN BE USED TO CONTROL, MANIPULATE OR OTHERWISE AFFECT THE QUANTITY OF WATER AVAILABLE TO SATISFY THIS RIGHT.

THIS RIGHT SHALL PERTAIN TO ALL TRIBUTARIES AND SURFACE WATER SOURCES WITHIN THE WATERSHED AREA UPSTREAM OF THE IDENTIFIED POINT OF DIVERSION FOR THIS RIGHT.

THE EXERCISE OF THIS WATER RIGHT IS SUBJECT TO THE TERMS AND CONDITIONS OF THE WATER RIGHTS COMPACT ENTERED INTO BY THE CONFEDERATED SALISH AND KOOTENAI TRIBES, THE STATE OF MONTANA, AND THE UNITED STATES OF AMERICA.

THIS IS A NONCONSUMPTIVE INSTREAM FLOW WATER RIGHT; THE PURPOSE AND INSTREAM PLACE OF USE CANNOT BE CHANGED.

Category: INSTREAM - NATURAL

V1.2022_0309 APPENDIX 10 Page 1 of 2

STATE OF MONTANA

DEPARTMENT OF NATURAL RESOURCES AND CONSERVATION

1424 9TH AVENUE P.O.BOX 201601 HELENA, MONTANA 59620-1601

GENERAL ABSTRACT

Water Right Number: 76L 30052757 COMPACT

Version: 1 -- ORIGINAL RIGHT

Version Status:

Owners: USA (DEPT OF INTERIOR BUREAU OF INDIAN AFF)

IN TRUST FOR CONFEDERATED SALISH & KOOTENAI

TRIBES

OF MONTANA

911 NE 11TH AVENUE PORTLAND, OR 97232-4169

ALL COMMUNICATION SHALL BE COPIED TO THE CSKT TRIBAL CHAIRMAN AS THE

BENEFICIAL OWNER AT PO BOX 278, PABLO, MT 59855-0278.

Priority Date: TIME IMMEMORIAL
Purpose (use): FISH AND WILDLIFE

Maximum Flow Rate: 73.90 CFS

THE MEASUREMENT POINT FOR THIS WATER RIGHT SHALL BE WITHIN AGENCY CREEK (SESE SEC 21 T16N R19W) (LAT 47° 7' 34.03" N LONG 113° 59'

51.36" W).

Maximum Volume:

Source Name: AGENCY CREEK

Source Type: SURFACE WATER

Point of Diversion and Means of Diversion:

<u>ID</u>	Govt Lot	Qtr Sec	<u>Sec</u>	Twp	Rge	County
1		SESE	21	16N	19W	MISSOULA

Period of Diversion: JANUARY 1 TO JANUARY 31	Flow Rate:	3.70 CFS
FEBRUARY 1 TO FEBRUARY 28	Flow Rate:	3.60 CFS
MARCH 1 TO MARCH 31	Flow Rate:	4.60 CFS
APRIL 1 TO APRIL 30	Flow Rate:	11.80 CFS
MAY 1 TO MAY 31	Flow Rate:	73.90 CFS
JUNE 1 TO JUNE 30	Flow Rate:	72.50 CFS
JULY 1 TO JULY 31	Flow Rate:	28.90 CFS
AUGUST 1 TO AUGUST 31	Flow Rate:	10.90 CFS
SEPTEMBER 1 TO SEPTEMBER 30	Flow Rate:	7.00 CFS
OCTOBER 1 TO OCTOBER 31	Flow Rate:	6.00 CFS
NOVEMBER 1 TO NOVEMBER 30	Flow Rate:	4.80 CFS
DECEMBER 1 TO DECEMBER 31	Flow Rate:	3.40 CFS

Diversion Means: INSTREAM **Diversion Type:** PRIMARY

THE POINT OF DIVERSION IS THE ADMINISTRATION POINT.

Period of Use: JANUARY 1 to DECEMBER 31

Place of Use:

<u>ID</u>	Acres	Govt Lot	Qtr Sec	<u>Sec</u>	Twp	<u>Rge</u>	County
1				30	16N	18W	MISSOULA
2				31	16N	18W	MISSOULA
3				21	16N	19W	MISSOULA
4				22	16N	19W	MISSOULA
5				25	16N	19W	MISSOULA
6				26	16N	19W	MISSOULA
7				27	16N	19W	MISSOULA

Remarks:

THE MAP DATA SOURCE FOR PLACE OF USE AND POINT OF DIVERSION FOR THIS WATER RIGHT ARE CONTAINED IN A GIS DATABASE FILE ENTITLED "CSKT-MT WATER RIGHTS COMPACT." THIS FILE MAY BE DOWNLOADED FROM THE MONTANA STATE LIBRARY (NRIS.MT.GOV) OR OBTAINED IN HARDCOPY FORM FROM THE OFFICE OF THE ENGINEER OF THE FLATHEAD RESERVATION WATER MANAGEMENT BOARD.

Page 2 of 2

Remarks:

THE EXERCISE OF THIS WATER RIGHT IS SUBJECT TO THE TERMS AND CONDITIONS OF THE WATER RIGHTS COMPACT ENTERED INTO BY THE CONFEDERATED SALISH AND KOOTENAI TRIBES, THE STATE OF MONTANA, AND THE UNITED STATES OF AMERICA.

THIS IS A NONCONSUMPTIVE INSTREAM FLOW WATER RIGHT; THE PURPOSE AND INSTREAM PLACE OF USE CANNOT BE CHANGED.

SEE 30052757 MAP EXHIBIT(S) 1.

THIS WATER RIGHT HAS NO ARTIFICIAL MEANS OF DIVERSION OR CONTROL OF WATER THAT CAN BE USED TO CONTROL, MANIPULATE OR OTHERWISE AFFECT THE QUANTITY OF WATER AVAILABLE TO SATISFY THIS RIGHT.

THIS RIGHT SHALL PERTAIN TO ALL TRIBUTARIES AND SURFACE WATER SOURCES WITHIN THE WATERSHED AREA UPSTREAM OF THE IDENTIFIED POINT OF DIVERSION FOR THIS RIGHT.

Page 1 of 2

STATE OF MONTANA DEPARTMENT OF NATURAL RESOURCES AND CONSERVATION

1424 9TH AVENUE P.O.BOX 201601 HELENA, MONTANA 59620-1601

GENERAL ABSTRACT

Water Right Number: 76L 30052758 COMPACT

Version: 1 -- ORIGINAL RIGHT

Version Status:

Owners: USA (DEPT OF INTERIOR BUREAU OF INDIAN AFF)

IN TRUST FOR CONFEDERATED SALISH & KOOTENAI

TRIBES

OF MONTANA

911 NE 11TH AVENUE PORTLAND, OR 97232-4169

ALL COMMUNICATION SHALL BE COPIED TO THE CSKT TRIBAL CHAIRMAN AS THE

BENEFICIAL OWNER AT PO BOX 278, PABLO, MT 59855-0278.

Priority Date: TIME IMMEMORIAL
Purpose (use): FISH AND WILDLIFE

Maximum Flow Rate: 5.00 CFS

THE MEASUREMENT POINT FOR THIS WATER RIGHT SHALL BE WITHIN BLODGETT CREEK (SWSE SEC 15 T16N R19W) (LAT 47° 8' 29.54" N LONG 113°

58' 58.70" W).

Maximum Volume:

Source Name: BLODGETT CREEK
Source Type: SURFACE WATER

Point of Diversion and Means of Diversion:

 ID
 Govt Lot
 Qtr Sec
 Sec
 Twp
 Rge
 County

 1
 SWSE
 15
 16N
 19W
 LAKE

Period of Diversion: JANUARY 1 TO JANUARY 31Flow Rate:0.20 CFSFEBRUARY 1 TO FEBRUARY 28Flow Rate:0.20 CFSMARCH 1 TO MARCH 31Flow Rate:0.30 CFS

APRIL 1 TO APRIL 30 Flow Rate: 0.80 CFS MAY 1 TO MAY 31 Flow Rate: 5.00 CFS JUNE 1 TO JUNE 30 Flow Rate: 4.90 CFS JULY 1 TO JULY 31 Flow Rate: 2.00 CFS **AUGUST 1 TO AUGUST 31** Flow Rate: 0.70 CFS SEPTEMBER 1 TO SEPTEMBER 30 Flow Rate: 0.50 CFS OCTOBER 1 TO OCTOBER 31 Flow Rate: 0.40 CFS **NOVEMBER 1 TO NOVEMBER 30** Flow Rate: 0.30 CFS

Flow Rate:

0.20 CFS

Diversion Means: INSTREAM **Diversion Type:** PRIMARY

THE POINT OF DIVERSION IS THE ADMINISTRATION POINT.

Period of Use: JANUARY 1 to DECEMBER 31

Place of Use:

ΙD **Qtr Sec County** Acres Govt Lot <u>Sec</u> Twp Rge 1 13 16N 19W **LAKE** 2 13 19W **MISSOULA** 16N 3 14 16N 19W **LAKE** 4 14 16N 19W **MISSOULA** 5 15 16N 19W LAKE 6 16N 19W **MISSOULA** 15 7 23 16N 19W **MISSOULA** 8 24 19W **MISSOULA** 16N

DECEMBER 1 TO DECEMBER 31

Remarks:

Page 2 of 2

Remarks:

THE MAP DATA SOURCE FOR PLACE OF USE AND POINT OF DIVERSION FOR THIS WATER RIGHT ARE CONTAINED IN A GIS DATABASE FILE ENTITLED "CSKT-MT WATER RIGHTS COMPACT." THIS FILE MAY BE DOWNLOADED FROM THE MONTANA STATE LIBRARY (NRIS.MT.GOV) OR OBTAINED IN HARDCOPY FORM FROM THE OFFICE OF THE ENGINEER OF THE FLATHEAD RESERVATION WATER MANAGEMENT BOARD.

THIS WATER RIGHT HAS NO ARTIFICIAL MEANS OF DIVERSION OR CONTROL OF WATER THAT CAN BE USED TO CONTROL, MANIPULATE OR OTHERWISE AFFECT THE QUANTITY OF WATER AVAILABLE TO SATISFY THIS RIGHT.

THIS RIGHT SHALL PERTAIN TO ALL TRIBUTARIES AND SURFACE WATER SOURCES WITHIN THE WATERSHED AREA UPSTREAM OF THE IDENTIFIED POINT OF DIVERSION FOR THIS RIGHT.

THIS IS A NONCONSUMPTIVE INSTREAM FLOW WATER RIGHT; THE PURPOSE AND INSTREAM PLACE OF USE CANNOT BE CHANGED.

THE EXERCISE OF THIS WATER RIGHT IS SUBJECT TO THE TERMS AND CONDITIONS OF THE WATER RIGHTS COMPACT ENTERED INTO BY THE CONFEDERATED SALISH AND KOOTENAI TRIBES, THE STATE OF MONTANA, AND THE UNITED STATES OF AMERICA.

SEE 30052758 MAP EXHIBIT(S) 1.

Page 1 of 2

STATE OF MONTANA DEPARTMENT OF NATURAL RESOURCES AND CONSERVATION

1424 9TH AVENUE P.O.BOX 201601 HELENA, MONTANA 59620-1601

GENERAL ABSTRACT

Water Right Number: 76L 30052759 COMPACT

Version: 1 -- ORIGINAL RIGHT

Version Status:

Owners: USA (DEPT OF INTERIOR BUREAU OF INDIAN AFF)

IN TRUST FOR CONFEDERATED SALISH & KOOTENAI

TRIBES

OF MONTANA

911 NE 11TH AVENUE PORTLAND, OR 97232-4169

ALL COMMUNICATION SHALL BE COPIED TO THE CSKT TRIBAL CHAIRMAN AS THE

BENEFICIAL OWNER AT PO BOX 278, PABLO, MT 59855-0278.

Priority Date: TIME IMMEMORIAL
Purpose (use): FISH AND WILDLIFE

Maximum Flow Rate: 48.40 CFS

THE MEASUREMENT POINT FOR THIS WATER RIGHT SHALL BE WITHIN BIG KNIFE CREEK (SWNW SEC 14 T16N R19W) (LAT 47° 8′ 54.19″ N LONG 113° 58′

28.95" W).

Maximum Volume:

Source Name: BIG KNIFE CREEK
Source Type: SURFACE WATER

Point of Diversion and Means of Diversion:

<u>ID</u> <u>Govt Lot</u> <u>Qtr Sec</u> <u>Sec</u> <u>Twp</u> <u>Rge</u> <u>County</u> 1 SWNW 14 16N 19W LAKE

Period of Diversion: JANUARY 1 TO JANUARY 31 5.30 CFS Flow Rate: FEBRUARY 1 TO FEBRUARY 28 Flow Rate: 4.70 CFS MARCH 1 TO MARCH 31 Flow Rate: 5.30 CFS APRIL 1 TO APRIL 30 Flow Rate: 7.00 CFS MAY 1 TO MAY 31 Flow Rate: 28.00 CFS JUNE 1 TO JUNE 30 Flow Rate: 48.40 CFS JULY 1 TO JULY 31 Flow Rate: 28.20 CFS **AUGUST 1 TO AUGUST 31** Flow Rate: 15.90 CFS SEPTEMBER 1 TO SEPTEMBER 30 Flow Rate: 11.60 CFS OCTOBER 1 TO OCTOBER 31 Flow Rate: 9.10 CFS **NOVEMBER 1 TO NOVEMBER 30** Flow Rate: 7.50 CFS

Diversion Means: INSTREAM **Diversion Type:** PRIMARY

THE POINT OF DIVERSION IS THE ADMINISTRATION POINT.

Flow Rate:

6.90 CFS

Period of Use: JANUARY 1 to DECEMBER 31

Place of Use:

<u>ID</u>	Acres Govt Lot	Qtr Sec	<u>Sec</u>	Twp	Rge	County
1			18	16N	18W	MISSOULA
2			19	16N	18W	MISSOULA
3			20	16N	18W	MISSOULA
4			29	16N	18W	MISSOULA
5			30	16N	18W	MISSOULA
6			13	16N	19W	LAKE
7			13	16N	19W	MISSOULA
8			14	16N	19W	LAKE

DECEMBER 1 TO DECEMBER 31

Remarks:

Page 2 of 2

Remarks:

THE MAP DATA SOURCE FOR PLACE OF USE AND POINT OF DIVERSION FOR THIS WATER RIGHT ARE CONTAINED IN A GIS DATABASE FILE ENTITLED "CSKT-MT WATER RIGHTS COMPACT." THIS FILE MAY BE DOWNLOADED FROM THE MONTANA STATE LIBRARY (NRIS.MT.GOV) OR OBTAINED IN HARDCOPY FORM FROM THE OFFICE OF THE ENGINEER OF THE FLATHEAD RESERVATION WATER MANAGEMENT BOARD.

THIS WATER RIGHT HAS NO ARTIFICIAL MEANS OF DIVERSION OR CONTROL OF WATER THAT CAN BE USED TO CONTROL, MANIPULATE OR OTHERWISE AFFECT THE QUANTITY OF WATER AVAILABLE TO SATISFY THIS RIGHT.

THE EXERCISE OF THIS WATER RIGHT IS SUBJECT TO THE TERMS AND CONDITIONS OF THE WATER RIGHTS COMPACT ENTERED INTO BY THE CONFEDERATED SALISH AND KOOTENAI TRIBES, THE STATE OF MONTANA, AND THE UNITED STATES OF AMERICA.

THIS RIGHT SHALL PERTAIN TO ALL TRIBUTARIES AND SURFACE WATER SOURCES WITHIN THE WATERSHED AREA UPSTREAM OF THE IDENTIFIED POINT OF DIVERSION FOR THIS RIGHT.

THIS IS A NONCONSUMPTIVE INSTREAM FLOW WATER RIGHT; THE PURPOSE AND INSTREAM PLACE OF USE CANNOT BE CHANGED.

SEE 30052759 MAP EXHIBIT(S) 1.

STATE OF MONTANA DEPARTMENT OF NATURAL RESOURCES AND CONSERVATION

1424 9TH AVENUE P.O.BOX 201601 HELENA, MONTANA 59620-1601

GENERAL ABSTRACT

Water Right Number: 76L 30052760 COMPACT

Version: 1 -- ORIGINAL RIGHT

Version Status:

Owners: USA (DEPT OF INTERIOR BUREAU OF INDIAN AFF)

IN TRUST FOR CONFEDERATED SALISH & KOOTENAI

TRIBES

OF MONTANA

911 NE 11TH AVENUE PORTLAND, OR 97232-4169

ALL COMMUNICATION SHALL BE COPIED TO THE CSKT TRIBAL CHAIRMAN AS THE

BENEFICIAL OWNER AT PO BOX 278, PABLO, MT 59855-0278.

Priority Date: TIME IMMEMORIAL
Purpose (use): FISH AND WILDLIFE

Maximum Flow Rate: 15.20 CFS

THE MEASUREMENT POINT FOR THIS WATER RIGHT SHALL BE WITHIN GOLD CREEK (NESW SEC 1 T16N R19W) (LAT 47° 10' 27.65" N LONG 113° 56' 54.54"

W).

Maximum Volume:

Source Name: GOLD CREEK

Source Type: SURFACE WATER

Point of Diversion and Means of Diversion:

<u>ID</u>	Govt Lot	Qtr Sec	<u>Sec</u>	<u>Twp</u>	Rge	County
1		NESW	1	16N	19W	LAKE

Period of Diversion: JANUARY 1 TO JANUARY 31	Flow Rate:	0.80 CFS
FEBRUARY 1 TO FEBRUARY 28	Flow Rate:	0.60 CFS
MARCH 1 TO MARCH 31	Flow Rate:	0.90 CFS
APRIL 1 TO APRIL 30	Flow Rate:	1.40 CFS
MAY 1 TO MAY 31	Flow Rate:	7.90 CFS
JUNE 1 TO JUNE 30	Flow Rate:	15.20 CFS
JULY 1 TO JULY 31	Flow Rate:	11.00 CFS
AUGUST 1 TO AUGUST 31	Flow Rate:	5.10 CFS
SEPTEMBER 1 TO SEPTEMBER 30	Flow Rate:	2.60 CFS
OCTOBER 1 TO OCTOBER 31	Flow Rate:	2.00 CFS
NOVEMBER 1 TO NOVEMBER 30	Flow Rate:	1.40 CFS
DECEMBER 1 TO DECEMBER 31	Flow Rate:	0.90 CFS

Diversion Means: INSTREAM **Diversion Type:** PRIMARY

THE POINT OF DIVERSION IS THE ADMINISTRATION POINT.

Period of Use: JANUARY 1 to DECEMBER 31

Place of Use:

<u>ID</u>	Acres Govt Lot	Qtr Sec	<u>Sec</u>	Twp	Rge	County
1			6	16N	18W	MISSOULA
2			7	16N	18W	MISSOULA
3			8	16N	18W	MISSOULA
4			1	16N	19W	LAKE
5			1	16N	19W	MISSOULA

Remarks:

THE MAP DATA SOURCE FOR PLACE OF USE AND POINT OF DIVERSION FOR THIS WATER RIGHT ARE CONTAINED IN A GIS DATABASE FILE ENTITLED "CSKT-MT WATER RIGHTS COMPACT." THIS FILE MAY BE DOWNLOADED FROM THE MONTANA STATE LIBRARY (NRIS.MT.GOV) OR OBTAINED IN HARDCOPY FORM FROM THE OFFICE OF THE ENGINEER OF THE FLATHEAD RESERVATION WATER MANAGEMENT BOARD.

Page 2 of 2

Remarks:

THIS IS A NONCONSUMPTIVE INSTREAM FLOW WATER RIGHT; THE PURPOSE AND INSTREAM PLACE OF USE CANNOT BE CHANGED.

SEE 30052760 MAP EXHIBIT(S) 1.

THIS RIGHT SHALL PERTAIN TO ALL TRIBUTARIES AND SURFACE WATER SOURCES WITHIN THE WATERSHED AREA UPSTREAM OF THE IDENTIFIED POINT OF DIVERSION FOR THIS RIGHT.

THIS WATER RIGHT HAS NO ARTIFICIAL MEANS OF DIVERSION OR CONTROL OF WATER THAT CAN BE USED TO CONTROL, MANIPULATE OR OTHERWISE AFFECT THE QUANTITY OF WATER AVAILABLE TO SATISFY THIS RIGHT.

THE EXERCISE OF THIS WATER RIGHT IS SUBJECT TO THE TERMS AND CONDITIONS OF THE WATER RIGHTS COMPACT ENTERED INTO BY THE CONFEDERATED SALISH AND KOOTENAI TRIBES, THE STATE OF MONTANA, AND THE UNITED STATES OF AMERICA.

Category: INSTREAM - NATURAL

V1.2022_0309 APPENDIX 10

Page 1 of 2

STATE OF MONTANA DEPARTMENT OF NATURAL RESOURCES AND CONSERVATION

1424 9TH AVENUE P.O.BOX 201601 HELENA, MONTANA 59620-1601

GENERAL ABSTRACT

Water Right Number: 76L 30052761 COMPACT

Version: 1 -- ORIGINAL RIGHT

Version Status:

Owners: USA (DEPT OF INTERIOR BUREAU OF INDIAN AFF)

IN TRUST FOR CONFEDERATED SALISH & KOOTENAI

TRIBES

OF MONTANA

911 NE 11TH AVENUE PORTLAND, OR 97232-4169

ALL COMMUNICATION SHALL BE COPIED TO THE CSKT TRIBAL CHAIRMAN AS THE

BENEFICIAL OWNER AT PO BOX 278, PABLO, MT 59855-0278.

Priority Date: TIME IMMEMORIAL
Purpose (use): FISH AND WILDLIFE

Maximum Flow Rate: 12.50 CFS

THE MEASUREMENT POINT FOR THIS WATER RIGHT SHALL BE WITHIN COLD CREEK (SENE SEC 31 T17N R18W) (LAT 47° 11' 23.76" N LONG 113° 55' 47.83"

W).

Maximum Volume:

Source Name: COLD CREEK

Source Type: SURFACE WATER

THE SOURCE IS A TRIBUTARY OF JOCKO RIVER.

Point of Diversion and Means of Diversion:

<u>ID</u>	Govt Lot	<u>Qtr Sec</u>	<u>Sec</u>	Twp	<u>Rge</u>	<u>County</u>	
1		SENE	31	17N	18W	LAKE	

Period of Diversion: JANUARY 1 TO JANUARY 31	Flow Rate:	0.70 CFS
FEBRUARY 1 TO FEBRUARY 28	Flow Rate:	0.50 CFS
MARCH 1 TO MARCH 31	Flow Rate:	0.70 CFS
APRIL 1 TO APRIL 30	Flow Rate:	1.10 CFS
MAY 1 TO MAY 31	Flow Rate:	6.50 CFS
JUNE 1 TO JUNE 30	Flow Rate:	12.50 CFS
JULY 1 TO JULY 31	Flow Rate:	9.00 CFS
AUGUST 1 TO AUGUST 31	Flow Rate:	4.20 CFS
SEPTEMBER 1 TO SEPTEMBER 30	Flow Rate:	2.20 CFS
OCTOBER 1 TO OCTOBER 31	Flow Rate:	1.60 CFS
NOVEMBER 1 TO NOVEMBER 30	Flow Rate:	1.10 CFS
DECEMBER 1 TO DECEMBER 31	Flow Rate:	0.70 CFS

Diversion Means: INSTREAM **Diversion Type:** PRIMARY

THE POINT OF DIVERSION IS THE ADMINISTRATION POINT.

Period of Use: JANUARY 1 to DECEMBER 31

Place of Use:

$\underline{\mathbf{ID}}$	Acres Govt Lot	Qtr Sec	<u>Sec</u>	<u>Twp</u>	Rge	County
1			4	16N	18W	MISSOULA
2			5	16N	18W	MISSOULA
3			9	16N	18W	MISSOULA
4			31	17N	18W	LAKE
5			32	17N	18W	LAKE
6			32	17N	18W	MISSOULA

Remarks:

THE MAP DATA SOURCE FOR PLACE OF USE AND POINT OF DIVERSION FOR THIS WATER RIGHT ARE CONTAINED IN A GIS DATABASE FILE ENTITLED "CSKT-MT WATER RIGHTS COMPACT." THIS FILE MAY BE DOWNLOADED FROM THE MONTANA STATE LIBRARY (NRIS.MT.GOV) OR OBTAINED IN HARDCOPY FORM FROM THE OFFICE OF THE ENGINEER OF THE FLATHEAD RESERVATION WATER MANAGEMENT BOARD.

Page 2 of 2

Remarks:

THE EXERCISE OF THIS WATER RIGHT IS SUBJECT TO THE TERMS AND CONDITIONS OF THE WATER RIGHTS COMPACT ENTERED INTO BY THE CONFEDERATED SALISH AND KOOTENAI TRIBES, THE STATE OF MONTANA, AND THE UNITED STATES OF AMERICA.

THIS WATER RIGHT HAS NO ARTIFICIAL MEANS OF DIVERSION OR CONTROL OF WATER THAT CAN BE USED TO CONTROL, MANIPULATE OR OTHERWISE AFFECT THE QUANTITY OF WATER AVAILABLE TO SATISFY THIS RIGHT.

THIS IS A NONCONSUMPTIVE INSTREAM FLOW WATER RIGHT; THE PURPOSE AND INSTREAM PLACE OF USE CANNOT BE CHANGED.

THIS RIGHT SHALL PERTAIN TO ALL TRIBUTARIES AND SURFACE WATER SOURCES WITHIN THE WATERSHED AREA UPSTREAM OF THE IDENTIFIED POINT OF DIVERSION FOR THIS RIGHT.

SEE 30052761 MAP EXHIBIT(S) 1.

V1.2022_0309 Category: INSTREAM - NATURAL **APPENDIX 10**

Page 1 of 2

STATE OF MONTANA DEPARTMENT OF NATURAL RESOURCES AND CONSERVATION

1424 9TH AVENUE P.O.BOX 201601 HELENA, MONTANA 59620-1601

GENERAL ABSTRACT

Water Right Number: 76L 30052762 COMPACT

Version: 1 -- ORIGINAL RIGHT

Version Status:

USA (DEPT OF INTERIOR BUREAU OF INDIAN AFF) **Owners:**

IN TRUST FOR CONFEDERATED SALISH & KOOTENAI

TRIBES

OF MONTANA

911 NE 11TH AVENUE PORTLAND, OR 97232-4169

ALL COMMUNICATION SHALL BE COPIED TO THE CSKT TRIBAL CHAIRMAN AS THE

BENEFICIAL OWNER AT PO BOX 278, PABLO, MT 59855-0278.

Priority Date: TIME IMMEMORIAL Purpose (use): FISH AND WILDLIFE

Maximum Flow Rate: 13.00 CFS

> THE MEASUREMENT POINT FOR THIS WATER RIGHT SHALL BE WITHIN PISTOL CREEK (SWNE SEC 31 T17N R18W) (LAT 47° 11' 33.00" N LONG 113° 56' 16.36"

W).

Maximum Volume:

Source Name: PISTOL CREEK

> **Source Type:** SURFACE WATER

> > THE SOURCE IS A TRIBUTARY OF JOCKO RIVER.

Point of Diversion and Means of Diversion:

ID Govt Lot Qtr Sec Sec <u>Twp</u> Rge County 1 **SWNE** 31 17N 18W LAKE

Period of Diversion: JANUARY 1 TO JANUARY 31 Flow Rate: 0.70 CFS FEBRUARY 1 TO FEBRUARY 28 0.50 CFS Flow Rate: MARCH 1 TO MARCH 31 Flow Rate: 0.70 CFS APRIL 1 TO APRIL 30 Flow Rate: 1.20 CFS MAY 1 TO MAY 31 Flow Rate: 6.80 CFS JUNE 1 TO JUNE 30 Flow Rate: 13.00 CFS JULY 1 TO JULY 31 Flow Rate: 9.40 CFS AUGUST 1 TO AUGUST 31 Flow Rate: 4.40 CFS SEPTEMBER 1 TO SEPTEMBER 30 Flow Rate: 2.30 CFS OCTOBER 1 TO OCTOBER 31 Flow Rate: 1.70 CFS **NOVEMBER 1 TO NOVEMBER 30** Flow Rate: 1.20 CFS **DECEMBER 1 TO DECEMBER 31** Flow Rate: 0.80 CFS

Diversion Means: INSTREAM **Diversion Type: PRIMARY**

THE POINT OF DIVERSION IS THE ADMINISTRATION POINT.

Period of Use: JANUARY 1 to DECEMBER 31

Place of Use:

<u>ID</u>	Acres (Govt Lot	Qtr Sec	Sec	Twp	Rge	County
1				30	17N	18W	LAKE
2				31	17N	18W	LAKE
3				15	17N	19W	LAKE
4				16	17N	19W	LAKE
5				22	17N	19W	LAKE
6				23	17N	19W	LAKE
7				25	17N	19W	LAKE
8				26	17N	19W	LAKE

Remarks:

Remarks:

THE MAP DATA SOURCE FOR PLACE OF USE AND POINT OF DIVERSION FOR THIS WATER RIGHT ARE CONTAINED IN A GIS DATABASE FILE ENTITLED "CSKT-MT WATER RIGHTS COMPACT." THIS FILE MAY BE DOWNLOADED FROM THE MONTANA STATE LIBRARY (NRIS.MT.GOV) OR OBTAINED IN HARDCOPY FORM FROM THE OFFICE OF THE ENGINEER OF THE FLATHEAD RESERVATION WATER MANAGEMENT BOARD.

THIS WATER RIGHT HAS NO ARTIFICIAL MEANS OF DIVERSION OR CONTROL OF WATER THAT CAN BE USED TO CONTROL, MANIPULATE OR OTHERWISE AFFECT THE QUANTITY OF WATER AVAILABLE TO SATISFY THIS RIGHT.

THIS IS A NONCONSUMPTIVE INSTREAM FLOW WATER RIGHT; THE PURPOSE AND INSTREAM PLACE OF USE CANNOT BE CHANGED.

SEE 30052762 MAP EXHIBIT(S) 1.

THIS RIGHT SHALL PERTAIN TO ALL TRIBUTARIES AND SURFACE WATER SOURCES WITHIN THE WATERSHED AREA UPSTREAM OF THE IDENTIFIED POINT OF DIVERSION FOR THIS RIGHT.

THE EXERCISE OF THIS WATER RIGHT IS SUBJECT TO THE TERMS AND CONDITIONS OF THE WATER RIGHTS COMPACT ENTERED INTO BY THE CONFEDERATED SALISH AND KOOTENAI TRIBES, THE STATE OF MONTANA, AND THE UNITED STATES OF AMERICA.

Page 1 of 2

STATE OF MONTANA DEPARTMENT OF NATURAL RESOURCES AND CONSERVATION

1424 9TH AVENUE P.O.BOX 201601 HELENA, MONTANA 59620-1601

GENERAL ABSTRACT

Water Right Number: 76L 30052763 COMPACT

Version: 1 -- ORIGINAL RIGHT

Version Status:

Owners: USA (DEPT OF INTERIOR BUREAU OF INDIAN AFF)

IN TRUST FOR CONFEDERATED SALISH & KOOTENAI

TRIBES

OF MONTANA

911 NE 11TH AVENUE PORTLAND, OR 97232-4169

ALL COMMUNICATION SHALL BE COPIED TO THE CSKT TRIBAL CHAIRMAN AS THE

BENEFICIAL OWNER AT PO BOX 278, PABLO, MT 59855-0278.

Priority Date: TIME IMMEMORIAL
Purpose (use): FISH AND WILDLIFE

Maximum Flow Rate: 459.20 CFS

THE MEASUREMENT POINT FOR THIS WATER RIGHT SHALL BE WITHIN THE SOUTH FORK OF JOCKO RIVER (NWNE SEC 35 T17N R18W) (LAT 47° 11' 41.37"

N LONG 113° 51' 10.73" W).

Maximum Volume:

Source Name: JOCKO RIVER, SOUTH FORK

Source Type: SURFACE WATER

Point of Diversion and Means of Diversion:

<u>ID</u>	Govt Lot	Qtr Sec	<u>Sec</u>	Twp	Rge	County
1		NWNE	35	17N	18W	LAKE

Period of Diversion: JANUARY 1 TO JANUARY 31	Flow Rate:	13.80 CFS
FEBRUARY 1 TO FEBRUARY 28	Flow Rate:	13.70 CFS
MARCH 1 TO MARCH 31	Flow Rate:	19.40 CFS
APRIL 1 TO APRIL 30	Flow Rate:	54.50 CFS
MAY 1 TO MAY 31	Flow Rate:	459.20 CFS
JUNE 1 TO JUNE 30	Flow Rate:	446.50 CFS
JULY 1 TO JULY 31	Flow Rate:	139.60 CFS
AUGUST 1 TO AUGUST 31	Flow Rate:	53.50 CFS
SEPTEMBER 1 TO SEPTEMBER 30	Flow Rate:	30.40 CFS
OCTOBER 1 TO OCTOBER 31	Flow Rate:	22.70 CFS
NOVEMBER 1 TO NOVEMBER 30	Flow Rate:	17.50 CFS
DECEMBER 1 TO DECEMBER 31	Flow Rate:	10.60 CFS

Diversion Means: INSTREAM **Diversion Type:** PRIMARY

THE POINT OF DIVERSION IS THE ADMINISTRATION POINT.

Period of Use: JANUARY 1 to DECEMBER 31

Place of Use:

$\overline{\mathbf{ID}}$	<u>Acres</u>	Govt Lot	Qtr Sec	<u>Sec</u>	<u>Twp</u>	<u>Rge</u>	County
1				6	16N	17W	MISSOULA
2				7	16N	17W	MISSOULA
3				8	16N	17W	MISSOULA
4				17	16N	17W	MISSOULA
5				20	16N	17W	MISSOULA
6				21	16N	17W	MISSOULA
7				28	16N	17W	MISSOULA
8				29	16N	17W	MISSOULA
9				31	16N	17W	MISSOULA
10				32	16N	17W	MISSOULA
11				15	16N	18W	MISSOULA
12				22	16N	18W	MISSOULA
13				23	16N	18W	MISSOULA
14				25	16N	18W	MISSOULA
15				26	16N	18W	MISSOULA
16				36	16N	18W	MISSOULA
PROPOSED.V1.2	015						

V1.2022_0309 APPENDIX 10 Page 2 of 2

Place of Use:

_					
17		31	17N	17W	MISSOULA
18		32	17N	17W	MISSOULA
19		35	17N	18W	LAKE
20		36	17N	18W	LAKE
21		36	17N	18W	MISSOULA

Otr Sec Sec

Remarks:

THE MAP DATA SOURCE FOR PLACE OF USE AND POINT OF DIVERSION FOR THIS WATER RIGHT ARE CONTAINED IN A GIS DATABASE FILE ENTITLED "CSKT-MT WATER RIGHTS COMPACT." THIS FILE MAY BE DOWNLOADED FROM THE MONTANA STATE LIBRARY (NRIS.MT.GOV) OR OBTAINED IN HARDCOPY FORM FROM THE OFFICE OF THE ENGINEER OF THE FLATHEAD RESERVATION WATER MANAGEMENT BOARD.

Twp

Rge County

THIS WATER RIGHT HAS NO ARTIFICIAL MEANS OF DIVERSION OR CONTROL OF WATER THAT CAN BE USED TO CONTROL, MANIPULATE OR OTHERWISE AFFECT THE QUANTITY OF WATER AVAILABLE TO SATISFY THIS RIGHT.

THE EXERCISE OF THIS WATER RIGHT IS SUBJECT TO THE TERMS AND CONDITIONS OF THE WATER RIGHTS COMPACT ENTERED INTO BY THE CONFEDERATED SALISH AND KOOTENAI TRIBES, THE STATE OF MONTANA, AND THE UNITED STATES OF AMERICA.

SEE 30052763 MAP EXHIBIT(S) 1 THROUGH 8.

Acres Govt Lot

THIS IS A NONCONSUMPTIVE INSTREAM FLOW WATER RIGHT; THE PURPOSE AND INSTREAM PLACE OF USE CANNOT BE CHANGED.

THIS RIGHT SHALL PERTAIN TO ALL TRIBUTARIES AND SURFACE WATER SOURCES WITHIN THE WATERSHED AREA UPSTREAM OF THE IDENTIFIED POINT OF DIVERSION FOR THIS RIGHT.

Page 1 of 2

STATE OF MONTANA DEPARTMENT OF NATURAL RESOURCES AND CONSERVATION

1424 9TH AVENUE P.O.BOX 201601 HELENA, MONTANA 59620-1601

GENERAL ABSTRACT

Water Right Number: 76L 30052764 COMPACT

Version: 1 -- ORIGINAL RIGHT

Version Status:

Owners: USA (DEPT OF INTERIOR BUREAU OF INDIAN AFF)

IN TRUST FOR CONFEDERATED SALISH & KOOTENAI

TRIBES

OF MONTANA

911 NE 11TH AVENUE PORTLAND, OR 97232-4169

ALL COMMUNICATION SHALL BE COPIED TO THE CSKT TRIBAL CHAIRMAN AS THE

BENEFICIAL OWNER AT PO BOX 278, PABLO, MT 59855-0278.

Priority Date: TIME IMMEMORIAL
Purpose (use): FISH AND WILDLIFE

Maximum Flow Rate: 389.40 CFS

THE MEASUREMENT POINT FOR THIS WATER RIGHT SHALL BE WITHIN THE NORTH FORK OF JOCKO RIVER (NWNE SEC 24 T17N R18W) (LAT 47° 13' 19.85"

N LONG 113° 49' 41.78" W).

Maximum Volume:

Source Name: JOCKO RIVER, NORTH FORK

Source Type: SURFACE WATER

Point of Diversion and Means of Diversion:

<u>ID</u>	Govt Lot	Qtr Sec	<u>Sec</u>	<u>Twp</u>	Rge	County
1		NWNE	24	17N	18W	LAKE

Period of Diversion: JANUARY 1 TO JANUARY 31 11.60 CFS Flow Rate: FEBRUARY 1 TO FEBRUARY 28 Flow Rate: 7.30 CFS MARCH 1 TO MARCH 31 Flow Rate: 5.70 CFS APRIL 1 TO APRIL 30 Flow Rate: 46.40 CFS MAY 1 TO MAY 31 Flow Rate: 310.50 CFS JUNE 1 TO JUNE 30 Flow Rate: 389.40 CFS JULY 1 TO JULY 31 Flow Rate: 110.70 CFS AUGUST 1 TO AUGUST 31 Flow Rate: 16.80 CFS SEPTEMBER 1 TO SEPTEMBER 30 Flow Rate: 9.30 CFS OCTOBER 1 TO OCTOBER 31 Flow Rate: 14.70 CFS **NOVEMBER 1 TO NOVEMBER 30** Flow Rate: 16.00 CFS

Diversion Means: INSTREAM **Diversion Type:** PRIMARY

THE POINT OF DIVERSION IS THE ADMINISTRATION POINT.

Flow Rate:

4.20 CFS

Period of Use: JANUARY 1 to DECEMBER 31

Place of Use:

<u>ID</u>	Acres	Govt Lot	Qtr Sec	<u>Sec</u>	<u>Twp</u>	Rge	County
1				3	17N	17W	MISSOULA
2				4	17N	17W	MISSOULA
3				8	17N	17W	MISSOULA
4				9	17N	17W	MISSOULA
5				17	17N	17W	MISSOULA
6				18	17N	17W	MISSOULA
7				24	17N	18W	LAKE
8				24	17N	18W	MISSOULA
9				28	18N	17W	MISSOULA
10				33	18N	17W	MISSOULA
11				34	18N	17W	MISSOULA

DECEMBER 1 TO DECEMBER 31

Remarks:

Page 2 of 2

Remarks:

THE MAP DATA SOURCE FOR PLACE OF USE AND POINT OF DIVERSION FOR THIS WATER RIGHT ARE CONTAINED IN A GIS DATABASE FILE ENTITLED "CSKT-MT WATER RIGHTS COMPACT." THIS FILE MAY BE DOWNLOADED FROM THE MONTANA STATE LIBRARY (NRIS.MT.GOV) OR OBTAINED IN HARDCOPY FORM FROM THE OFFICE OF THE ENGINEER OF THE FLATHEAD RESERVATION WATER MANAGEMENT BOARD.

THIS RIGHT SHALL PERTAIN TO ALL TRIBUTARIES AND SURFACE WATER SOURCES WITHIN THE WATERSHED AREA UPSTREAM OF THE IDENTIFIED POINT OF DIVERSION FOR THIS RIGHT.

THIS IS A NONCONSUMPTIVE INSTREAM FLOW WATER RIGHT; THE PURPOSE AND INSTREAM PLACE OF USE CANNOT BE CHANGED.

THIS WATER RIGHT HAS NO ARTIFICIAL MEANS OF DIVERSION OR CONTROL OF WATER THAT CAN BE USED TO CONTROL, MANIPULATE OR OTHERWISE AFFECT THE QUANTITY OF WATER AVAILABLE TO SATISFY THIS RIGHT.

SEE 30052764 MAP EXHIBIT(S) 1.

THE EXERCISE OF THIS WATER RIGHT IS SUBJECT TO THE TERMS AND CONDITIONS OF THE WATER RIGHTS COMPACT ENTERED INTO BY THE CONFEDERATED SALISH AND KOOTENAI TRIBES, THE STATE OF MONTANA, AND THE UNITED STATES OF AMERICA.

STATE OF MONTANA DEPARTMENT OF NATURAL RESOURCES AND CONSERVATION

1424 9TH AVENUE P.O.BOX 201601 HELENA, MONTANA 59620-1601

GENERAL ABSTRACT

Water Right Number: 76L 30052765 COMPACT

Version: 1 -- ORIGINAL RIGHT

Version Status:

Owners: USA (DEPT OF INTERIOR BUREAU OF INDIAN AFF)

IN TRUST FOR CONFEDERATED SALISH & KOOTENAI

TRIBES

OF MONTANA

911 NE 11TH AVENUE PORTLAND, OR 97232-4169

ALL COMMUNICATION SHALL BE COPIED TO THE CSKT TRIBAL CHAIRMAN AS THE

BENEFICIAL OWNER AT PO BOX 278, PABLO, MT 59855-0278.

Priority Date: TIME IMMEMORIAL
Purpose (use): FISH AND WILDLIFE

Maximum Flow Rate: 28.10 CFS

THE MEASUREMENT POINT FOR THIS WATER RIGHT SHALL BE WITHIN FALLS CREEK (SESE SEC 15 T17N R18W) (LAT 47° 13' 33.29" N LONG 113° 52' 1.22" W).

Maximum Volume:

Source Name: FALLS CREEK

Source Type: SURFACE WATER

Point of Diversion and Means of Diversion:

<u>ID</u>	Govt Lot	Qtr Sec	<u>Sec</u>	Twp	Rge	County
1		SESE	15	17N	18W	LAKE

Period of Diversion: JANUARY 1 TO JANUARY 31	Flow Rate:	1.50 CFS
FEBRUARY 1 TO FEBRUARY 28	Flow Rate:	1.10 CFS
MARCH 1 TO MARCH 31	Flow Rate:	1.60 CFS
APRIL 1 TO APRIL 30	Flow Rate:	2.60 CFS
MAY 1 TO MAY 31	Flow Rate:	14.60 CFS
JUNE 1 TO JUNE 30	Flow Rate:	28.10 CFS
JULY 1 TO JULY 31	Flow Rate:	20.40 CFS
AUGUST 1 TO AUGUST 31	Flow Rate:	9.50 CFS
SEPTEMBER 1 TO SEPTEMBER 30	Flow Rate:	4.90 CFS
OCTOBER 1 TO OCTOBER 31	Flow Rate:	3.60 CFS
NOVEMBER 1 TO NOVEMBER 30	Flow Rate:	2.50 CFS
DECEMBER 1 TO DECEMBER 31	Flow Rate:	1.70 CFS

Diversion Means: INSTREAM **Diversion Type:** PRIMARY

THE POINT OF DIVERSION IS THE ADMINISTRATION POINT.

Period of Use: JANUARY 1 to DECEMBER 31

Place of Use:

<u>ID</u>	Acres Govt Lot	Qtr Sec	<u>Sec</u>	<u>Twp</u>	Rge	County
1			2	17N	18W	LAKE
2			11	17N	18W	LAKE
3			14	17N	18W	LAKE
4			15	17N	18W	LAKE
5			35	18N	18W	LAKE

Remarks:

THE MAP DATA SOURCE FOR PLACE OF USE AND POINT OF DIVERSION FOR THIS WATER RIGHT ARE CONTAINED IN A GIS DATABASE FILE ENTITLED "CSKT-MT WATER RIGHTS COMPACT." THIS FILE MAY BE DOWNLOADED FROM THE MONTANA STATE LIBRARY (NRIS.MT.GOV) OR OBTAINED IN HARDCOPY FORM FROM THE OFFICE OF THE ENGINEER OF THE FLATHEAD RESERVATION WATER MANAGEMENT BOARD.

THIS IS A NONCONSUMPTIVE INSTREAM FLOW WATER RIGHT; THE PURPOSE AND INSTREAM PLACE OF USE CANNOT BE CHANGED.

Page 2 of 2

Remarks:

SEE 30052765 MAP EXHIBIT(S) 1.

THIS RIGHT SHALL PERTAIN TO ALL TRIBUTARIES AND SURFACE WATER SOURCES WITHIN THE WATERSHED AREA UPSTREAM OF THE IDENTIFIED POINT OF DIVERSION FOR THIS RIGHT.

THIS WATER RIGHT HAS NO ARTIFICIAL MEANS OF DIVERSION OR CONTROL OF WATER THAT CAN BE USED TO CONTROL, MANIPULATE OR OTHERWISE AFFECT THE QUANTITY OF WATER AVAILABLE TO SATISFY THIS RIGHT.

THE EXERCISE OF THIS WATER RIGHT IS SUBJECT TO THE TERMS AND CONDITIONS OF THE WATER RIGHTS COMPACT ENTERED INTO BY THE CONFEDERATED SALISH AND KOOTENAI TRIBES, THE STATE OF MONTANA, AND THE UNITED STATES OF AMERICA.

STATE OF MONTANA DEPARTMENT OF NATURAL RESOURCES AND CONSERVATION

1424 9TH AVENUE P.O.BOX 201601 HELENA, MONTANA 59620-1601

GENERAL ABSTRACT

Water Right Number: 76L 30052766 COMPACT

Version: 1 -- ORIGINAL RIGHT

Version Status:

Owners: USA (DEPT OF INTERIOR BUREAU OF INDIAN AFF)

IN TRUST FOR CONFEDERATED SALISH & KOOTENAI

TRIBES

OF MONTANA

911 NE 11TH AVENUE PORTLAND, OR 97232-4169

ALL COMMUNICATION SHALL BE COPIED TO THE CSKT TRIBAL CHAIRMAN AS THE

BENEFICIAL OWNER AT PO BOX 278, PABLO, MT 59855-0278.

Priority Date: TIME IMMEMORIAL
Purpose (use): FISH AND WILDLIFE

Maximum Flow Rate: 4.60 CFS

THE MEASUREMENT POINT FOR THIS WATER RIGHT SHALL BE WITHIN S-14 CREEK (SWSW SEC 15 T17N R18W) (LAT 47° 13' 37.79" N LONG 113° 52' 56.13"

W).

Maximum Volume:

Source Name: S-14 CREEK

Source Type: SURFACE WATER

Point of Diversion and Means of Diversion:

<u>ID</u>	Govt Lot	Qtr Sec	<u>Sec</u>	Twp	Rge	County
1		SWSW	15	17N	18W	LAKE

Period of Diversion: JANUARY 1 TO JANUARY 31 0.20 CFS Flow Rate: FEBRUARY 1 TO FEBRUARY 28 Flow Rate: 0.20 CFS MARCH 1 TO MARCH 31 Flow Rate: 0.30 CFS APRIL 1 TO APRIL 30 Flow Rate: 0.40 CFS MAY 1 TO MAY 31 Flow Rate: 2.40 CFS JUNE 1 TO JUNE 30 Flow Rate: 4.60 CFS JULY 1 TO JULY 31 Flow Rate: 3.30 CFS **AUGUST 1 TO AUGUST 31** Flow Rate: 1.50 CFS SEPTEMBER 1 TO SEPTEMBER 30 Flow Rate: 0.80 CFS OCTOBER 1 TO OCTOBER 31 Flow Rate: 0.60 CFS **NOVEMBER 1 TO NOVEMBER 30** Flow Rate: 0.40 CFS

Diversion Means: INSTREAM **Diversion Type:** PRIMARY

THE POINT OF DIVERSION IS THE ADMINISTRATION POINT.

Flow Rate:

0.30 CFS

Period of Use: JANUARY 1 to DECEMBER 31

Place of Use:

<u>ID</u>	Acres Govt Lot	Qtr Sec Sec	<u>Twp</u>	Rge	County
1		3	17N	18W	LAKE
2		10	17N	18W	LAKE
3		15	17N	18W	LAKE

DECEMBER 1 TO DECEMBER 31

Remarks:

THE MAP DATA SOURCE FOR PLACE OF USE AND POINT OF DIVERSION FOR THIS WATER RIGHT ARE CONTAINED IN A GIS DATABASE FILE ENTITLED "CSKT-MT WATER RIGHTS COMPACT." THIS FILE MAY BE DOWNLOADED FROM THE MONTANA STATE LIBRARY (NRIS.MT.GOV) OR OBTAINED IN HARDCOPY FORM FROM THE OFFICE OF THE ENGINEER OF THE FLATHEAD RESERVATION WATER MANAGEMENT BOARD.

THIS WATER RIGHT HAS NO ARTIFICIAL MEANS OF DIVERSION OR CONTROL OF WATER THAT CAN BE USED TO CONTROL, MANIPULATE OR OTHERWISE AFFECT THE QUANTITY OF WATER AVAILABLE TO SATISFY THIS RIGHT.

V1.2022_0309 APPENDIX 10 Page 2 of 2

Remarks:

THIS IS A NONCONSUMPTIVE INSTREAM FLOW WATER RIGHT; THE PURPOSE AND INSTREAM PLACE OF USE CANNOT BE CHANGED.

THIS RIGHT SHALL PERTAIN TO ALL TRIBUTARIES AND SURFACE WATER SOURCES WITHIN THE WATERSHED AREA UPSTREAM OF THE IDENTIFIED POINT OF DIVERSION FOR THIS RIGHT.

SEE 30052766 MAP EXHIBIT(S) 1.

THE EXERCISE OF THIS WATER RIGHT IS SUBJECT TO THE TERMS AND CONDITIONS OF THE WATER RIGHTS COMPACT ENTERED INTO BY THE CONFEDERATED SALISH AND KOOTENAI TRIBES, THE STATE OF MONTANA, AND THE UNITED STATES OF AMERICA.

Page 1 of 2

STATE OF MONTANA DEPARTMENT OF NATURAL RESOURCES AND CONSERVATION

1424 9TH AVENUE P.O.BOX 201601 HELENA, MONTANA 59620-1601

GENERAL ABSTRACT

Water Right Number: 76L 30052767 COMPACT

Version: 1 -- ORIGINAL RIGHT

Version Status:

Owners: USA (DEPT OF INTERIOR BUREAU OF INDIAN AFF)

IN TRUST FOR CONFEDERATED SALISH & KOOTENAI

TRIBES

OF MONTANA

911 NE 11TH AVENUE PORTLAND, OR 97232-4169

ALL COMMUNICATION SHALL BE COPIED TO THE CSKT TRIBAL CHAIRMAN AS THE

BENEFICIAL OWNER AT PO BOX 278, PABLO, MT 59855-0278.

Priority Date: TIME IMMEMORIAL
Purpose (use): FISH AND WILDLIFE

Maximum Flow Rate: 6.50 CFS

THE MEASUREMENT POINT FOR THIS WATER RIGHT SHALL BE WITHIN GRIZZLY CREEK (NWNW SEC 16 T17N R18W) (LAT 47° 14' 21.58" N LONG 113°

54' 18.88" W).

Maximum Volume:

Source Name: GRIZZLY CREEK

Source Type: SURFACE WATER

Point of Diversion and Means of Diversion:

<u>ID</u>	Govt Lot	Qtr Sec	<u>Sec</u>	<u>Twp</u>	Rge	County
1		NWNW	16	17N	18W	LAKE

Period of Diversion: JANUARY 1 TO JANUARY 31	Flow Rate:	0.40 CFS
FEBRUARY 1 TO FEBRUARY 28	Flow Rate:	0.30 CFS
MARCH 1 TO MARCH 31	Flow Rate:	0.40 CFS
APRIL 1 TO APRIL 30	Flow Rate:	0.60 CFS
MAY 1 TO MAY 31	Flow Rate:	3.40 CFS
JUNE 1 TO JUNE 30	Flow Rate:	6.50 CFS
JULY 1 TO JULY 31	Flow Rate:	4.70 CFS
AUGUST 1 TO AUGUST 31	Flow Rate:	2.20 CFS
SEPTEMBER 1 TO SEPTEMBER 30	Flow Rate:	1.10 CFS
OCTOBER 1 TO OCTOBER 31	Flow Rate:	0.80 CFS
NOVEMBER 1 TO NOVEMBER 30	Flow Rate:	0.60 CFS
DECEMBER 1 TO DECEMBER 31	Flow Rate:	0.40 CFS

Diversion Means: INSTREAM **Diversion Type:** PRIMARY

THE POINT OF DIVERSION IS THE ADMINISTRATION POINT.

Period of Use: JANUARY 1 to DECEMBER 31

Place of Use:

<u>ID</u>	Acres Go	vt Lot	Qtr Sec	<u>Sec</u>	<u>Twp</u>	Rge	County
1				3	17N	18W	LAKE
2				4	17N	18W	LAKE
3				9	17N	18W	LAKE
4				16	17N	18W	LAKE
5				34	18N	18W	LAKE

Remarks:

THE MAP DATA SOURCE FOR PLACE OF USE AND POINT OF DIVERSION FOR THIS WATER RIGHT ARE CONTAINED IN A GIS DATABASE FILE ENTITLED "CSKT-MT WATER RIGHTS COMPACT." THIS FILE MAY BE DOWNLOADED FROM THE MONTANA STATE LIBRARY (NRIS.MT.GOV) OR OBTAINED IN HARDCOPY FORM FROM THE OFFICE OF THE ENGINEER OF THE FLATHEAD RESERVATION WATER MANAGEMENT BOARD.

Page 2 of 2

Remarks:

THIS WATER RIGHT HAS NO ARTIFICIAL MEANS OF DIVERSION OR CONTROL OF WATER THAT CAN BE USED TO CONTROL, MANIPULATE OR OTHERWISE AFFECT THE QUANTITY OF WATER AVAILABLE TO SATISFY THIS RIGHT.

THIS RIGHT SHALL PERTAIN TO ALL TRIBUTARIES AND SURFACE WATER SOURCES WITHIN THE WATERSHED AREA UPSTREAM OF THE IDENTIFIED POINT OF DIVERSION FOR THIS RIGHT.

SEE 30052767 MAP EXHIBIT(S) 1.

THE EXERCISE OF THIS WATER RIGHT IS SUBJECT TO THE TERMS AND CONDITIONS OF THE WATER RIGHTS COMPACT ENTERED INTO BY THE CONFEDERATED SALISH AND KOOTENAI TRIBES, THE STATE OF MONTANA, AND THE UNITED STATES OF AMERICA.

THIS IS A NONCONSUMPTIVE INSTREAM FLOW WATER RIGHT; THE PURPOSE AND INSTREAM PLACE OF USE CANNOT BE CHANGED.

STATE OF MONTANA DEPARTMENT OF NATURAL RESOURCES AND CONSERVATION

1424 9TH AVENUE P.O.BOX 201601 HELENA, MONTANA 59620-1601

GENERAL ABSTRACT

Water Right Number: 76L 30052768 COMPACT

Version: 1 -- ORIGINAL RIGHT

Version Status:

Owners: USA (DEPT OF INTERIOR BUREAU OF INDIAN AFF)

IN TRUST FOR CONFEDERATED SALISH & KOOTENAI

TRIBES

OF MONTANA

911 NE 11TH AVENUE PORTLAND, OR 97232-4169

ALL COMMUNICATION SHALL BE COPIED TO THE CSKT TRIBAL CHAIRMAN AS THE

BENEFICIAL OWNER AT PO BOX 278, PABLO, MT 59855-0278.

Priority Date: TIME IMMEMORIAL
Purpose (use): FISH AND WILDLIFE

Maximum Flow Rate: 15.00 CFS

THE MEASUREMENT POINT FOR THIS WATER RIGHT SHALL BE WITHIN

KELLYS CREEK (SENW SEC 29 T17N R18W) (LAT 47° 12' 13.12" N LONG 113° 55'

18.59" W).

Maximum Volume:

Source Name: KELLYS CREEK

Source Type: SURFACE WATER

Point of Diversion and Means of Diversion:

<u>ID</u>	Govt Lot	Qtr Sec	<u>Sec</u>	Twp	Rge	County
1		SENW	29	17N	18W	LAKE

Period of Diversion: JANUARY 1 TO JANUARY 31	Flow Rate:	0.80 CFS
FEBRUARY 1 TO FEBRUARY 28	Flow Rate:	0.60 CFS
MARCH 1 TO MARCH 31	Flow Rate:	0.90 CFS
APRIL 1 TO APRIL 30	Flow Rate:	1.40 CFS
MAY 1 TO MAY 31	Flow Rate:	7.80 CFS
JUNE 1 TO JUNE 30	Flow Rate:	15.00 CFS
JULY 1 TO JULY 31	Flow Rate:	10.90 CFS
AUGUST 1 TO AUGUST 31	Flow Rate:	5.00 CFS
SEPTEMBER 1 TO SEPTEMBER 30	Flow Rate:	2.60 CFS
OCTOBER 1 TO OCTOBER 31	Flow Rate:	1.90 CFS
NOVEMBER 1 TO NOVEMBER 30	Flow Rate:	1.30 CFS
DECEMBER 1 TO DECEMBER 31	Flow Rate:	0.90 CFS

Diversion Means: INSTREAM **Diversion Type:** PRIMARY

THE POINT OF DIVERSION IS THE ADMINISTRATION POINT.

Period of Use: JANUARY 1 to DECEMBER 31

Place of Use:

<u>ID</u>	Acres Go	vt Lot Qt	r Sec Sec	<u>Twp</u>	Rge	County
1			7	17N	18W	LAKE
2			17	17N	18W	LAKE
3			18	17N	18W	LAKE
4			20	17N	18W	LAKE
5			29	17N	18W	LAKE

Remarks:

THE MAP DATA SOURCE FOR PLACE OF USE AND POINT OF DIVERSION FOR THIS WATER RIGHT ARE CONTAINED IN A GIS DATABASE FILE ENTITLED "CSKT-MT WATER RIGHTS COMPACT." THIS FILE MAY BE DOWNLOADED FROM THE MONTANA STATE LIBRARY (NRIS.MT.GOV) OR OBTAINED IN HARDCOPY FORM FROM THE OFFICE OF THE ENGINEER OF THE FLATHEAD RESERVATION WATER MANAGEMENT BOARD.

Page 2 of 2

Remarks:

THIS WATER RIGHT HAS NO ARTIFICIAL MEANS OF DIVERSION OR CONTROL OF WATER THAT CAN BE USED TO CONTROL, MANIPULATE OR OTHERWISE AFFECT THE QUANTITY OF WATER AVAILABLE TO SATISFY THIS RIGHT.

SEE 30052768 MAP EXHIBIT(S) 1.

THIS IS A NONCONSUMPTIVE INSTREAM FLOW WATER RIGHT; THE PURPOSE AND INSTREAM PLACE OF USE CANNOT BE CHANGED.

THIS RIGHT SHALL PERTAIN TO ALL TRIBUTARIES AND SURFACE WATER SOURCES WITHIN THE WATERSHED AREA UPSTREAM OF THE IDENTIFIED POINT OF DIVERSION FOR THIS RIGHT.

THE EXERCISE OF THIS WATER RIGHT IS SUBJECT TO THE TERMS AND CONDITIONS OF THE WATER RIGHTS COMPACT ENTERED INTO BY THE CONFEDERATED SALISH AND KOOTENAI TRIBES, THE STATE OF MONTANA, AND THE UNITED STATES OF AMERICA.

STATE OF MONTANA DEPARTMENT OF NATURAL RESOURCES AND CONSERVATION

1424 9TH AVENUE P.O.BOX 201601 HELENA, MONTANA 59620-1601

GENERAL ABSTRACT

Water Right Number: 76L 30052769 COMPACT

Version: 1 -- ORIGINAL RIGHT

Version Status:

Owners: USA (DEPT OF INTERIOR BUREAU OF INDIAN AFF)

IN TRUST FOR CONFEDERATED SALISH & KOOTENAI

TRIBES

OF MONTANA

911 NE 11TH AVENUE PORTLAND, OR 97232-4169

ALL COMMUNICATION SHALL BE COPIED TO THE CSKT TRIBAL CHAIRMAN AS THE

BENEFICIAL OWNER AT PO BOX 278, PABLO, MT 59855-0278.

Priority Date: TIME IMMEMORIAL
Purpose (use): FISH AND WILDLIFE

Maximum Flow Rate: 25.90 CFS

THE MEASUREMENT POINT FOR THIS WATER RIGHT SHALL BE WITHIN THE UNNAMED TRIBUTARY OF FINLEY CREEK (SENE SEC 14 T16N R20W) (LAT 47°

8' 54.94" N LONG 114° 4' 56.65" W).

Maximum Volume:

Source Name: UNNAMED TRIBUTARY OF FINLEY CREEK

Source Type: SURFACE WATER

Point of Diversion and Means of Diversion:

<u>ID</u>	Govt Lot	Qtr Sec	<u>Sec</u>	Twp	Rge	County
1		SENE	14	16N	20W	LAKE

Period of Diversion: JANUARY 1 TO JANUARY 31 1.40 CFS Flow Rate: FEBRUARY 1 TO FEBRUARY 28 Flow Rate: 0.70 CFS MARCH 1 TO MARCH 31 Flow Rate: 0.70 CFS APRIL 1 TO APRIL 30 Flow Rate: 25.90 CFS MAY 1 TO MAY 31 Flow Rate: 7.50 CFS JUNE 1 TO JUNE 30 Flow Rate: 5.20 CFS JULY 1 TO JULY 31 Flow Rate: 0.90 CFS **AUGUST 1 TO AUGUST 31** Flow Rate: 0.80 CFS SEPTEMBER 1 TO SEPTEMBER 30 Flow Rate: 1.30 CFS OCTOBER 1 TO OCTOBER 31 Flow Rate: 1.90 CFS **NOVEMBER 1 TO NOVEMBER 30** Flow Rate: 1.30 CFS

Diversion Means: INSTREAM **Diversion Type:** PRIMARY

THE POINT OF DIVERSION IS THE ADMINISTRATION POINT.

Flow Rate:

1.30 CFS

Period of Use: JANUARY 1 to DECEMBER 31

Place of Use:

$\overline{\mathbf{D}}$	Acres Govt Lo	<u>Qtr Sec</u>	<u>Sec</u>	<u>Twp</u>	<u>Rge</u>	County
1			10	16N	20W	LAKE
2			14	16N	20W	LAKE
3			15	16N	20W	LAKE

DECEMBER 1 TO DECEMBER 31

Remarks:

THE MAP DATA SOURCE FOR PLACE OF USE AND POINT OF DIVERSION FOR THIS WATER RIGHT ARE CONTAINED IN A GIS DATABASE FILE ENTITLED "CSKT-MT WATER RIGHTS COMPACT." THIS FILE MAY BE DOWNLOADED FROM THE MONTANA STATE LIBRARY (NRIS.MT.GOV) OR OBTAINED IN HARDCOPY FORM FROM THE OFFICE OF THE ENGINEER OF THE FLATHEAD RESERVATION WATER MANAGEMENT BOARD.

SEE 30052769 MAP EXHIBIT(S) 1.

Page 2 of 2

Remarks:

THE EXERCISE OF THIS WATER RIGHT IS SUBJECT TO THE TERMS AND CONDITIONS OF THE WATER RIGHTS COMPACT ENTERED INTO BY THE CONFEDERATED SALISH AND KOOTENAI TRIBES, THE STATE OF MONTANA, AND THE UNITED STATES OF AMERICA.

THIS RIGHT SHALL PERTAIN TO ALL TRIBUTARIES AND SURFACE WATER SOURCES WITHIN THE WATERSHED AREA UPSTREAM OF THE IDENTIFIED POINT OF DIVERSION FOR THIS RIGHT.

THIS IS A NONCONSUMPTIVE INSTREAM FLOW WATER RIGHT; THE PURPOSE AND INSTREAM PLACE OF USE CANNOT BE CHANGED.

THIS WATER RIGHT HAS NO ARTIFICIAL MEANS OF DIVERSION OR CONTROL OF WATER THAT CAN BE USED TO CONTROL, MANIPULATE OR OTHERWISE AFFECT THE QUANTITY OF WATER AVAILABLE TO SATISFY THIS RIGHT.

Category: INSTREAM - NATURAL

V1.2022_0309 APPENDIX 10

Page 1 of 2

STATE OF MONTANA DEPARTMENT OF NATURAL RESOURCES AND CONSERVATION

1424 9TH AVENUE P.O.BOX 201601 HELENA, MONTANA 59620-1601

GENERAL ABSTRACT

Water Right Number: 76L 30052770 COMPACT

Version: 1 -- ORIGINAL RIGHT

Version Status:

Owners: USA (DEPT OF INTERIOR BUREAU OF INDIAN AFF)

IN TRUST FOR CONFEDERATED SALISH & KOOTENAI

TRIBES

OF MONTANA

911 NE 11TH AVENUE PORTLAND, OR 97232-4169

ALL COMMUNICATION SHALL BE COPIED TO THE CSKT TRIBAL CHAIRMAN AS THE

BENEFICIAL OWNER AT PO BOX 278, PABLO, MT 59855-0278.

Priority Date: TIME IMMEMORIAL
Purpose (use): FISH AND WILDLIFE

Maximum Flow Rate: 403.95 GPM

THE MEASUREMENT POINT FOR THIS WATER RIGHT SHALL BE WITHIN

PELLEW CREEK (NWSW SEC 32 T17N R19W) (LAT 47° 11' 14.60" N LONG 114° 3'

0.83" W).

Maximum Volume:

Source Name: PELLEW CREEK

Source Type: SURFACE WATER

Point of Diversion and Means of Diversion:

 ID
 Govt Lot
 Qtr Sec
 Sec
 Twp
 Rge
 County

 1
 NWSW
 32
 17N
 19W
 LAKE

Period of Diversion: JANUARY 1 TO JANUARY 31 Flow Rate: 44.88 GPM

FEBRUARY 1 TO FEBRUARY 28 Flow Rate: 44.88 GPM MARCH 1 TO MARCH 31 Flow Rate: 44.88 GPM APRIL 1 TO APRIL 30 134.65 GPM Flow Rate: MAY 1 TO MAY 31 359.06 GPM Flow Rate: JUNE 1 TO JUNE 30 Flow Rate: 403.95 GPM JULY 1 TO JULY 31 Flow Rate: 314.18 GPM **AUGUST 1 TO AUGUST 31** Flow Rate: 224.42 GPM SEPTEMBER 1 TO SEPTEMBER 30 Flow Rate: 179.53 GPM OCTOBER 1 TO OCTOBER 31 Flow Rate: 134.65 GPM **NOVEMBER 1 TO NOVEMBER 30** Flow Rate: 134.65 GPM **DECEMBER 1 TO DECEMBER 31** Flow Rate: 89.77 GPM

Diversion Means: INSTREAM **Diversion Type:** PRIMARY

THE POINT OF DIVERSION IS THE ADMINISTRATION POINT.

Period of Use: JANUARY 1 to DECEMBER 31

Place of Use:

$\overline{\mathbf{ID}}$	Acres Gov	vt Lot Qtr Sec	<u>Sec</u>	<u>Twp</u>	Rge	County
1			28	17N	19W	LAKE
2			29	17N	19W	LAKE
3			32	17N	19W	LAKE

Remarks:

THE MAP DATA SOURCE FOR PLACE OF USE AND POINT OF DIVERSION FOR THIS WATER RIGHT ARE CONTAINED IN A GIS DATABASE FILE ENTITLED "CSKT-MT WATER RIGHTS COMPACT." THIS FILE MAY BE DOWNLOADED FROM THE MONTANA STATE LIBRARY (NRIS.MT.GOV) OR OBTAINED IN HARDCOPY FORM FROM THE OFFICE OF THE ENGINEER OF THE FLATHEAD RESERVATION WATER MANAGEMENT BOARD.

THIS IS A NONCONSUMPTIVE INSTREAM FLOW WATER RIGHT; THE PURPOSE AND INSTREAM PLACE OF USE CANNOT BE CHANGED.

Page 2 of 2

Remarks:

THIS RIGHT SHALL PERTAIN TO ALL TRIBUTARIES AND SURFACE WATER SOURCES WITHIN THE WATERSHED AREA UPSTREAM OF THE IDENTIFIED POINT OF DIVERSION FOR THIS RIGHT.

THE EXERCISE OF THIS WATER RIGHT IS SUBJECT TO THE TERMS AND CONDITIONS OF THE WATER RIGHTS COMPACT ENTERED INTO BY THE CONFEDERATED SALISH AND KOOTENAI TRIBES, THE STATE OF MONTANA, AND THE UNITED STATES OF AMERICA.

SEE 30052770 MAP EXHIBIT(S) 1.

THIS WATER RIGHT HAS NO ARTIFICIAL MEANS OF DIVERSION OR CONTROL OF WATER THAT CAN BE USED TO CONTROL, MANIPULATE OR OTHERWISE AFFECT THE QUANTITY OF WATER AVAILABLE TO SATISFY THIS RIGHT.

STATE OF MONTANA DEPARTMENT OF NATURAL RESOURCES AND CONSERVATION

1424 9TH AVENUE P.O.BOX 201601 HELENA, MONTANA 59620-1601

GENERAL ABSTRACT

Water Right Number: 76L 30052771 COMPACT

Version: 1 -- ORIGINAL RIGHT

Version Status:

Owners: USA (DEPT OF INTERIOR BUREAU OF INDIAN AFF)

IN TRUST FOR CONFEDERATED SALISH & KOOTENAI

TRIBES

OF MONTANA

911 NE 11TH AVENUE PORTLAND, OR 97232-4169

ALL COMMUNICATION SHALL BE COPIED TO THE CSKT TRIBAL CHAIRMAN AS THE

BENEFICIAL OWNER AT PO BOX 278, PABLO, MT 59855-0278.

Priority Date: TIME IMMEMORIAL
Purpose (use): FISH AND WILDLIFE

Maximum Flow Rate: 2.40 CFS

THE MEASUREMENT POINT FOR THIS WATER RIGHT SHALL BE WITHIN

LAMOOSE CREEK (NWNW SEC 24 T17N R20W) (LAT 47° 13' 28.81" N LONG 114°

5' 41.77" W).

Maximum Volume:

Source Name: LAMOOSE CREEK
Source Type: SURFACE WATER

Point of Diversion and Means of Diversion:

<u>ID</u>	Govt Lot	Qtr Sec	<u>Sec</u>	Twp	Rge	County
1		NWNW	24	17N	20W	LAKE

Period of Diversion: JANUARY 1 TO JANUARY 31 0.40 CFS Flow Rate: FEBRUARY 1 TO FEBRUARY 28 Flow Rate: 0.30 CFS MARCH 1 TO MARCH 31 Flow Rate: 0.30 CFS APRIL 1 TO APRIL 30 Flow Rate: 0.70 CFS MAY 1 TO MAY 31 Flow Rate: 2.10 CFS JUNE 1 TO JUNE 30 Flow Rate: 2.40 CFS JULY 1 TO JULY 31 Flow Rate: 1.90 CFS **AUGUST 1 TO AUGUST 31** Flow Rate: 1.30 CFS SEPTEMBER 1 TO SEPTEMBER 30 Flow Rate: 1.10 CFS OCTOBER 1 TO OCTOBER 31 Flow Rate: 0.80 CFS **NOVEMBER 1 TO NOVEMBER 30** Flow Rate: 0.80 CFS **DECEMBER 1 TO DECEMBER 31** Flow Rate: 0.70 CFS

Diversion Means: INSTREAM **Diversion Type:** PRIMARY

THE POINT OF DIVERSION IS THE ADMINISTRATION POINT.

Period of Use: JANUARY 1 to DECEMBER 31

Place of Use:

<u>ID</u>	<u>Acres</u>	Govt Lot	<u>Qtr Sec</u>	<u>Sec</u>	<u>Twp</u>	<u>Rge</u>	County
1				17	17N	19W	LAKE
2				18	17N	19W	LAKE
3				13	17N	20W	LAKE
4				24	17N	20W	LAKE
•							_,

Remarks:

THE MAP DATA SOURCE FOR PLACE OF USE AND POINT OF DIVERSION FOR THIS WATER RIGHT ARE CONTAINED IN A GIS DATABASE FILE ENTITLED "CSKT-MT WATER RIGHTS COMPACT." THIS FILE MAY BE DOWNLOADED FROM THE MONTANA STATE LIBRARY (NRIS.MT.GOV) OR OBTAINED IN HARDCOPY FORM FROM THE OFFICE OF THE ENGINEER OF THE FLATHEAD RESERVATION WATER MANAGEMENT BOARD.

THE EXERCISE OF THIS WATER RIGHT IS SUBJECT TO THE TERMS AND CONDITIONS OF THE WATER RIGHTS COMPACT ENTERED INTO BY THE CONFEDERATED SALISH AND KOOTENAI TRIBES, THE STATE OF MONTANA, AND THE UNITED STATES OF AMERICA.

PROPOSED.V1.2015

Page 2 of 2

Remarks:

SEE 30052771 MAP EXHIBIT(S) 1.

THIS IS A NONCONSUMPTIVE INSTREAM FLOW WATER RIGHT; THE PURPOSE AND INSTREAM PLACE OF USE CANNOT BE CHANGED.

THIS WATER RIGHT HAS NO ARTIFICIAL MEANS OF DIVERSION OR CONTROL OF WATER THAT CAN BE USED TO CONTROL, MANIPULATE OR OTHERWISE AFFECT THE QUANTITY OF WATER AVAILABLE TO SATISFY THIS RIGHT.

THIS RIGHT SHALL PERTAIN TO ALL TRIBUTARIES AND SURFACE WATER SOURCES WITHIN THE WATERSHED AREA UPSTREAM OF THE IDENTIFIED POINT OF DIVERSION FOR THIS RIGHT.

V1.2022_0309 Category: INSTREAM - NATURAL **APPENDIX 10**

Page 1 of 2

STATE OF MONTANA DEPARTMENT OF NATURAL RESOURCES AND CONSERVATION

1424 9TH AVENUE P.O.BOX 201601 HELENA, MONTANA 59620-1601

GENERAL ABSTRACT

Water Right Number: 76L 30052772 COMPACT

Version: 1 -- ORIGINAL RIGHT

Version Status:

USA (DEPT OF INTERIOR BUREAU OF INDIAN AFF) **Owners:**

IN TRUST FOR CONFEDERATED SALISH & KOOTENAI

TRIBES

OF MONTANA

911 NE 11TH AVENUE PORTLAND, OR 97232-4169

ALL COMMUNICATION SHALL BE COPIED TO THE CSKT TRIBAL CHAIRMAN AS THE

BENEFICIAL OWNER AT PO BOX 278, PABLO, MT 59855-0278.

Priority Date: TIME IMMEMORIAL Purpose (use): FISH AND WILDLIFE

Maximum Flow Rate: 101.80 CFS

> THE MEASUREMENT POINT FOR THIS WATER RIGHT SHALL BE WITHIN VALLEY CREEK (SWSW SEC 24 T17N R21W) (LAT 47° 12' 46.70" N LONG 114°

13' 20.10" W).

Maximum Volume:

Source Name: VALLEY CREEK

> **Source Type:** SURFACE WATER

Point of Diversion and Means of Diversion:

<u>ID</u> **Govt Lot** Qtr Sec Sec Twp Rge County 1 SWSW 17N 21W **SANDERS** 24

NOVEMBER 1 TO NOVEMBER 30

DECEMBER 1 TO DECEMBER 31

Period of Diversion: JANUARY 1 TO JANUARY 31 9.00 CFS Flow Rate: FEBRUARY 1 TO FEBRUARY 28 Flow Rate: 8.70 CFS MARCH 1 TO MARCH 31 Flow Rate: 10.20 CFS APRIL 1 TO APRIL 30 Flow Rate: 38.70 CFS MAY 1 TO MAY 31 Flow Rate: 101.80 CFS JUNE 1 TO JUNE 30 Flow Rate: 97.60 CFS JULY 1 TO JULY 31 Flow Rate: 44.30 CFS **AUGUST 1 TO AUGUST 31** Flow Rate: 26.20 CFS SEPTEMBER 1 TO SEPTEMBER 30 Flow Rate: 18.00 CFS OCTOBER 1 TO OCTOBER 31 Flow Rate: 15.50 CFS

Diversion Means: INSTREAM Diversion Type: PRIMARY

THE POINT OF DIVERSION IS THE ADMINISTRATION POINT.

Flow Rate:

Flow Rate:

14.00 CFS

7.00 CFS

Period of Use: JANUARY 1 to DECEMBER 31

Place of Use:

<u>ID</u>	<u>Acres</u>	Govt Lot	<u>Qtr Sec</u>	<u>Sec</u>	<u>Twp</u>	<u>Rge</u>	County
1				2	16N	21W	SANDERS
2				3	16N	21W	SANDERS
3				7	16N	21W	SANDERS
4				9	16N	21W	SANDERS
5				10	16N	21W	SANDERS
6				16	16N	21W	SANDERS
7				17	16N	21W	SANDERS
8				18	16N	21W	SANDERS
9				11	16N	22W	SANDERS
10				12	16N	22W	SANDERS
11				24	17N	21W	SANDERS
12				25	17N	21W	SANDERS
13				36	17N	21W	SANDERS

Page 2 of 2

Remarks:

THE MAP DATA SOURCE FOR PLACE OF USE AND POINT OF DIVERSION FOR THIS WATER RIGHT ARE CONTAINED IN A GIS DATABASE FILE ENTITLED "CSKT-MT WATER RIGHTS COMPACT." THIS FILE MAY BE DOWNLOADED FROM THE MONTANA STATE LIBRARY (NRIS.MT.GOV) OR OBTAINED IN HARDCOPY FORM FROM THE OFFICE OF THE ENGINEER OF THE FLATHEAD RESERVATION WATER MANAGEMENT BOARD.

THE EXERCISE OF THIS WATER RIGHT IS SUBJECT TO THE TERMS AND CONDITIONS OF THE WATER RIGHTS COMPACT ENTERED INTO BY THE CONFEDERATED SALISH AND KOOTENAI TRIBES, THE STATE OF MONTANA, AND THE UNITED STATES OF AMERICA.

THIS IS A NONCONSUMPTIVE INSTREAM FLOW WATER RIGHT; THE PURPOSE AND INSTREAM PLACE OF USE CANNOT BE CHANGED.

THIS RIGHT SHALL PERTAIN TO ALL TRIBUTARIES AND SURFACE WATER SOURCES WITHIN THE WATERSHED AREA UPSTREAM OF THE IDENTIFIED POINT OF DIVERSION FOR THIS RIGHT.

SEE 30052772 MAP EXHIBIT(S) 1.

THIS WATER RIGHT HAS NO ARTIFICIAL MEANS OF DIVERSION OR CONTROL OF WATER THAT CAN BE USED TO CONTROL, MANIPULATE OR OTHERWISE AFFECT THE QUANTITY OF WATER AVAILABLE TO SATISFY THIS RIGHT.

V1.2022_0309 Category: INSTREAM - NATURAL **APPENDIX 10** Page 1 of 2

> STATE OF MONTANA DEPARTMENT OF NATURAL RESOURCES AND CONSERVATION

> > 1424 9TH AVENUE P.O.BOX 201601 HELENA, MONTANA 59620-1601

GENERAL ABSTRACT

Water Right Number: 76L 30052773 COMPACT

Version: 1 -- ORIGINAL RIGHT

Version Status:

USA (DEPT OF INTERIOR BUREAU OF INDIAN AFF) **Owners:**

IN TRUST FOR CONFEDERATED SALISH & KOOTENAI

TRIBES

OF MONTANA

911 NE 11TH AVENUE PORTLAND, OR 97232-4169

ALL COMMUNICATION SHALL BE COPIED TO THE CSKT TRIBAL CHAIRMAN AS THE

BENEFICIAL OWNER AT PO BOX 278, PABLO, MT 59855-0278.

Priority Date: TIME IMMEMORIAL Purpose (use): FISH AND WILDLIFE

Maximum Flow Rate: 27.80 CFS

> THE MEASUREMENT POINT FOR THIS WATER RIGHT SHALL BE WITHIN THE NORTH FORK OF VALLEY CREEK (SWNW SEC 15 T17N R21W) (LAT 47° 13'

59.43" N LONG 114° 15' 44.69" W).

Maximum Volume:

Source Name: VALLEY CREEK, NORTH FORK

> **Source Type:** SURFACE WATER

Point of Diversion and Means of Diversion:

<u>ID</u>	Govt Lot	Qtr Sec	<u>Sec</u>	Twp	Rge	County
1		SWNW	15	17N	21W	SANDERS

Period of Diversion: JANUARY 1 TO JANUARY 31	Flow Rate:	3.40 CFS
FEBRUARY 1 TO FEBRUARY 28	Flow Rate:	3.40 CFS
MARCH 1 TO MARCH 31	Flow Rate:	6.70 CFS
APRIL 1 TO APRIL 30	Flow Rate:	16.50 CFS
MAY 1 TO MAY 31	Flow Rate:	27.80 CFS
JUNE 1 TO JUNE 30	Flow Rate:	24.60 CFS
JULY 1 TO JULY 31	Flow Rate:	8.50 CFS
AUGUST 1 TO AUGUST 31	Flow Rate:	13.30 CFS
SEPTEMBER 1 TO SEPTEMBER 30	Flow Rate:	8.50 CFS
OCTOBER 1 TO OCTOBER 31	Flow Rate:	7.20 CFS
NOVEMBER 1 TO NOVEMBER 30	Flow Rate:	6.60 CFS
DECEMBER 1 TO DECEMBER 31	Flow Rate:	3.20 CFS

Diversion Means: INSTREAM **Diversion Type: PRIMARY**

THE POINT OF DIVERSION IS THE ADMINISTRATION POINT.

Period of Use: JANUARY 1 to DECEMBER 31

Place of Use:

$\underline{\mathbf{ID}}$	Acres Govt Lot	Qtr Sec	<u>Sec</u>	Twp	Rge	County
1			15	17N	21W	SANDERS
2			16	17N	21W	SANDERS
3			17	17N	21W	SANDERS
4			19	17N	21W	SANDERS
5			20	17N	21W	SANDERS
6			30	17N	21W	SANDERS
7			24	17N	22W	SANDERS
8			25	17N	22W	SANDERS

Remarks:

Page 2 of 2

Remarks:

THE MAP DATA SOURCE FOR PLACE OF USE AND POINT OF DIVERSION FOR THIS WATER RIGHT ARE CONTAINED IN A GIS DATABASE FILE ENTITLED "CSKT-MT WATER RIGHTS COMPACT." THIS FILE MAY BE DOWNLOADED FROM THE MONTANA STATE LIBRARY (NRIS.MT.GOV) OR OBTAINED IN HARDCOPY FORM FROM THE OFFICE OF THE ENGINEER OF THE FLATHEAD RESERVATION WATER MANAGEMENT BOARD.

THE OWNERS OF THIS WATER RIGHT SHALL BE ENTITLED TO MAKE A CALL TO ENFORCE THIS WATER RIGHT AGAINST ANY WATER RIGHT UPSTREAM OF THE DOWNSTREAM POINT OF THE PROTECTABLE REACH ASSOCIATED WITH THIS WATER RIGHT, EXCEPT FOR THE FOLLOWING WATER RIGHTS: 215336-00, 215365-00

THIS RIGHT SHALL PERTAIN TO ALL TRIBUTARIES AND SURFACE WATER SOURCES WITHIN THE WATERSHED AREA UPSTREAM OF THE IDENTIFIED POINT OF DIVERSION FOR THIS RIGHT.

THIS WATER RIGHT HAS NO ARTIFICIAL MEANS OF DIVERSION OR CONTROL OF WATER THAT CAN BE USED TO CONTROL, MANIPULATE OR OTHERWISE AFFECT THE QUANTITY OF WATER AVAILABLE TO SATISFY THIS RIGHT.

SEE 30052773 MAP EXHIBIT(S) 1.

THIS IS A NONCONSUMPTIVE INSTREAM FLOW WATER RIGHT; THE PURPOSE AND INSTREAM PLACE OF USE CANNOT BE CHANGED.

THE EXERCISE OF THIS WATER RIGHT IS SUBJECT TO THE TERMS AND CONDITIONS OF THE WATER RIGHTS COMPACT ENTERED INTO BY THE CONFEDERATED SALISH AND KOOTENAI TRIBES, THE STATE OF MONTANA, AND THE UNITED STATES OF AMERICA.

STATE OF MONTANA DEPARTMENT OF NATURAL RESOURCES AND CONSERVATION

1424 9TH AVENUE P.O.BOX 201601 HELENA, MONTANA 59620-1601

GENERAL ABSTRACT

Water Right Number: 76L 30052774 COMPACT

Version: 1 -- ORIGINAL RIGHT

Version Status:

Owners: USA (DEPT OF INTERIOR BUREAU OF INDIAN AFF)

IN TRUST FOR CONFEDERATED SALISH & KOOTENAI

TRIBES

OF MONTANA

911 NE 11TH AVENUE PORTLAND, OR 97232-4169

ALL COMMUNICATION SHALL BE COPIED TO THE CSKT TRIBAL CHAIRMAN AS THE

BENEFICIAL OWNER AT PO BOX 278, PABLO, MT 59855-0278.

Priority Date: TIME IMMEMORIAL
Purpose (use): FISH AND WILDLIFE

Maximum Flow Rate: 26.80 CFS

THE MEASUREMENT POINT FOR THIS WATER RIGHT SHALL BE WITHIN SELOW CREEK (SESE SEC 30 T18N R21W) (LAT 47° 17' 12.00" N LONG 114° 18' 41.61"

W).

Maximum Volume:

Source Name: SELOW CREEK

Source Type: SURFACE WATER

Point of Diversion and Means of Diversion:

<u>ID</u>	Govt Lot	Qtr Sec	<u>Sec</u>	<u>Twp</u>	Rge	County
1		SESE	30	18N	21W	SANDERS
Period of I	Diversion: IANIIARY 1 T	O IANIIAR	V 31			Flow Rate

Period of Diversion: JANUARY 1 TO JANUARY 31	Flow Rate:	0.00 CFS
FEBRUARY 1 TO FEBRUARY 28	Flow Rate:	0.00 CFS
MARCH 1 TO MARCH 31	Flow Rate:	0.16 CFS
APRIL 1 TO APRIL 30	Flow Rate:	26.80 CFS
MAY 1 TO MAY 31	Flow Rate:	7.40 CFS
JUNE 1 TO JUNE 30	Flow Rate:	3.50 CFS
JULY 1 TO JULY 31	Flow Rate:	0.08 CFS
AUGUST 1 TO AUGUST 31	Flow Rate:	0.00 CFS
SEPTEMBER 1 TO SEPTEMBER 30	Flow Rate:	0.00 CFS
OCTOBER 1 TO OCTOBER 31	Flow Rate:	0.00 CFS
NOVEMBER 1 TO NOVEMBER 30	Flow Rate:	0.00 CFS
DECEMBER 1 TO DECEMBER 31	Flow Rate:	0.00 CFS

Diversion Means: INSTREAM **Diversion Type:** PRIMARY

THE POINT OF DIVERSION IS THE ADMINISTRATION POINT.

Period of Use: JANUARY 1 to DECEMBER 31

Place of Use:

<u>ID</u>	Acres Govt Lot	Qtr Sec	<u>Sec</u>	Twp	Rge	County
1			1	17N	22W	SANDERS
2			30	18N	21W	SANDERS
3			31	18N	21W	SANDERS
4			36	18N	22W	SANDERS

Remarks:

THE MAP DATA SOURCE FOR PLACE OF USE AND POINT OF DIVERSION FOR THIS WATER RIGHT ARE CONTAINED IN A GIS DATABASE FILE ENTITLED "CSKT-MT WATER RIGHTS COMPACT." THIS FILE MAY BE DOWNLOADED FROM THE MONTANA STATE LIBRARY (NRIS.MT.GOV) OR OBTAINED IN HARDCOPY FORM FROM THE OFFICE OF THE ENGINEER OF THE FLATHEAD RESERVATION WATER MANAGEMENT BOARD.

THIS IS A NONCONSUMPTIVE INSTREAM FLOW WATER RIGHT; THE PURPOSE AND INSTREAM PLACE OF USE CANNOT BE CHANGED.

Page 2 of 2

Remarks:

THIS RIGHT SHALL PERTAIN TO ALL TRIBUTARIES AND SURFACE WATER SOURCES WITHIN THE WATERSHED AREA UPSTREAM OF THE IDENTIFIED POINT OF DIVERSION FOR THIS RIGHT.

THIS WATER RIGHT HAS NO ARTIFICIAL MEANS OF DIVERSION OR CONTROL OF WATER THAT CAN BE USED TO CONTROL, MANIPULATE OR OTHERWISE AFFECT THE QUANTITY OF WATER AVAILABLE TO SATISFY THIS RIGHT.

SEE 30052774 MAP EXHIBIT(S) 1.

THE EXERCISE OF THIS WATER RIGHT IS SUBJECT TO THE TERMS AND CONDITIONS OF THE WATER RIGHTS COMPACT ENTERED INTO BY THE CONFEDERATED SALISH AND KOOTENAI TRIBES, THE STATE OF MONTANA, AND THE UNITED STATES OF AMERICA.

V1.2022_0309 APPENDIX 10 Page 1 of 2

STATE OF MONTANA

DEPARTMENT OF NATURAL RESOURCES AND CONSERVATION

1424 9TH AVENUE P.O.BOX 201601 HELENA, MONTANA 59620-1601

GENERAL ABSTRACT

Water Right Number: 76L 30052775 COMPACT

Version: 1 -- ORIGINAL RIGHT

Version Status:

Owners: USA (DEPT OF INTERIOR BUREAU OF INDIAN AFF)

IN TRUST FOR CONFEDERATED SALISH & KOOTENAI

TRIBES

OF MONTANA

911 NE 11TH AVENUE PORTLAND, OR 97232-4169

ALL COMMUNICATION SHALL BE COPIED TO THE CSKT TRIBAL CHAIRMAN AS THE

BENEFICIAL OWNER AT PO BOX 278, PABLO, MT 59855-0278.

Priority Date: TIME IMMEMORIAL
Purpose (use): FISH AND WILDLIFE

Maximum Flow Rate: 22.10 CFS

THE MEASUREMENT POINT FOR THIS WATER RIGHT SHALL BE WITHIN RONAN SPRING CREEK (SWSW SEC 31 T21N R19W) (LAT 47° 32' 39.74" N LONG 114° 5'

Flow Rate:

18.20 CFS

20.76" W).

Maximum Volume:

Source Name: SPRING CREEK

Source Type: SURFACE WATER

ALSO KNOWN AS RONAN SPRING CREEK

THE SOURCE IS A TRIBUTARY OF CROW CREEK.

Point of Diversion and Means of Diversion:

 ID
 Govt Lot
 Qtr Sec
 Sec
 Twp
 Rge
 County

 1
 SWSW
 31
 21N
 19W
 LAKE

FEBRUARY 1 TO FEBRUARY 28

Period of Diversion: JANUARY 1 TO JANUARY 31 Flow Rate: 17.80 CFS

MARCH 1 TO MARCH 31 Flow Rate: 18.00 CFS APRIL 1 TO APRIL 30 Flow Rate: 18.00 CFS MAY 1 TO MAY 31 17.90 CFS Flow Rate: JUNE 1 TO JUNE 30 Flow Rate: 18.20 CFS JULY 1 TO JULY 31 Flow Rate: 17.80 CFS **AUGUST 1 TO AUGUST 31** Flow Rate: 19.90 CFS SEPTEMBER 1 TO SEPTEMBER 30 Flow Rate: 21.20 CFS OCTOBER 1 TO OCTOBER 31 Flow Rate: 22.10 CFS **NOVEMBER 1 TO NOVEMBER 30** Flow Rate: 21.40 CFS **DECEMBER 1 TO DECEMBER 31** Flow Rate: 19.50 CFS

Diversion Means: INSTREAM
Diversion Type: PRIMARY

Period of Use: JANUARY 1 to DECEMBER 31

Place of Use:

<u>ID</u> <u>Acres Govt Lot</u> <u>Qtr Sec</u> <u>Sec</u> <u>Twp</u> <u>Rge</u> <u>County</u> 1 21N 19W LAKE

Remarks:

THE MAP DATA SOURCE FOR PLACE OF USE AND POINT OF DIVERSION FOR THIS WATER RIGHT ARE CONTAINED IN A GIS DATABASE FILE ENTITLED "CSKT-MT WATER RIGHTS COMPACT." THIS FILE MAY BE DOWNLOADED FROM THE MONTANA STATE LIBRARY (NRIS.MT.GOV) OR OBTAINED IN HARDCOPY FORM FROM THE OFFICE OF THE ENGINEER OF THE FLATHEAD RESERVATION WATER MANAGEMENT BOARD.

THIS WATER RIGHT HAS NO ARTIFICIAL MEANS OF DIVERSION OR CONTROL OF WATER THAT CAN BE USED TO CONTROL, MANIPULATE OR OTHERWISE AFFECT THE QUANTITY OF WATER AVAILABLE TO SATISFY THIS RIGHT.

Page 2 of 2

Remarks:

THE EXERCISE OF THIS WATER RIGHT IS SUBJECT TO THE TERMS AND CONDITIONS OF THE WATER RIGHTS COMPACT ENTERED INTO BY THE CONFEDERATED SALISH AND KOOTENAI TRIBES, THE STATE OF MONTANA, AND THE UNITED STATES OF AMERICA.

THIS RIGHT SHALL PERTAIN TO ALL TRIBUTARIES AND SURFACE WATER SOURCES WITHIN THE WATERSHED AREA UPSTREAM OF THE IDENTIFIED POINT OF DIVERSION FOR THIS RIGHT.

SEE 30052775 MAP EXHIBIT(S) 1.

THIS IS A NONCONSUMPTIVE INSTREAM FLOW WATER RIGHT; THE PURPOSE AND INSTREAM PLACE OF USE CANNOT BE CHANGED.

Compact Appendix 11: Instream Flow-FIIP Sites Abstracts

Page 1 of 2

STATE OF MONTANA DEPARTMENT OF NATURAL RESOURCES AND CONSERVATION

1424 9TH AVENUE P.O.BOX 201601 HELENA, MONTANA 59620-1601

GENERAL ABSTRACT

Water Right Number: 76L 30052776 COMPACT

Version: 1 -- ORIGINAL RIGHT

Version Status:

Owners: USA (DEPT OF INTERIOR BUREAU OF INDIAN AFF)

IN TRUST FOR CONFEDERATED SALISH & KOOTENAI

TRIBES

OF MONTANA

911 NE 11TH AVENUE PORTLAND, OR 97232-4169

ALL COMMUNICATION SHALL BE COPIED TO THE CSKT TRIBAL CHAIRMAN AS THE

BENEFICIAL OWNER AT PO BOX 278, PABLO, MT 59855-0278.

Priority Date: TIME IMMEMORIAL
Purpose (use): FISH AND WILDLIFE

Maximum Flow Rate: 96.00 CFS

THE MEASUREMENT POINT FOR THIS WATER RIGHT SHALL BE WITHIN THE MIDDLE FORK OF JOCKO RIVER, BELOW THE TABOR FEEDER CANAL FIIP DIVERSION (SWSW SEC 20 T17N R17W) (LAT 47° 12' 36.84" N LONG 113° 48'

10.58" W).

Maximum Volume:

Source Name: JOCKO RIVER, MIDDLE FORK

Source Type: SURFACE WATER

Point of Diversion and Means of Diversion:

<u>ID</u>	Govt Lot	Qtr Sec	<u>Sec</u>	Twp	Rge	County
1		SWSW	20	17N	17W	MISSOULA

Period of Diversion: JANUARY 1 TO JANUARY 31	Flow Rate:	11.00 CFS
FEBRUARY 1 TO FEBRUARY 28	Flow Rate:	11.00 CFS
MARCH 1 TO MARCH 31	Flow Rate:	12.00 CFS
APRIL 1 TO APRIL 30	Flow Rate:	21.00 CFS
MAY 1 TO MAY 31	Flow Rate:	52.00 CFS
JUNE 1 TO JUNE 30	Flow Rate:	96.00 CFS
JULY 1 TO JULY 31	Flow Rate:	93.00 CFS
AUGUST 1 TO AUGUST 31	Flow Rate:	72.00 CFS
SEPTEMBER 1 TO SEPTEMBER 30	Flow Rate:	59.00 CFS
OCTOBER 1 TO OCTOBER 31	Flow Rate:	38.00 CFS
NOVEMBER 1 TO NOVEMBER 30	Flow Rate:	14.00 CFS
DECEMBER 1 TO DECEMBER 31	Flow Rate:	10.00 CFS

Diversion Means: INSTREAM **Diversion Type:** PRIMARY

THE POINT OF DIVERSION IS THE ADMINISTRATION POINT.

Period of Use: JANUARY 1 to DECEMBER 31

Place of Use:

<u>ID</u>	Acres Govt 1	Lot Qtr Sec	<u>Sec</u>	Twp	Rge	County
1			19	17N	17W	MISSOULA
2			20	17N	17W	MISSOULA
3			27	17N	17W	MISSOULA
4			28	17N	17W	MISSOULA
5			29	17N	17W	MISSOULA
6			30	17N	17W	MISSOULA
7			25	17N	18W	LAKE
8			25	17N	18W	MISSOULA
9			26	17N	18W	LAKE
10			35	17N	18W	LAKE

Remarks:

Page 2 of 2

Remarks:

THIS WATER RIGHT SHALL BE ADMINISTERED IN ACCORDANCE WITH ARTICLE IV.C THROUGH F OF THE WATER RIGHTS COMPACT AMONG THE CONFEDERATED SALISH AND KOOTENAI TRIBES, THE STATE OF MONTANA, AND THE UNITED STATES OF AMERICA,

THE MAP DATA SOURCE FOR PLACE OF USE AND POINT OF DIVERSION FOR THIS WATER RIGHT ARE CONTAINED IN A GIS DATABASE FILE ENTITLED "CSKT-MT WATER RIGHTS COMPACT." THIS FILE MAY BE DOWNLOADED FROM THE MONTANA STATE LIBRARY (NRIS.MT.GOV) OR OBTAINED IN HARDCOPY FORM FROM THE OFFICE OF THE ENGINEER OF THE FLATHEAD RESERVATION WATER MANAGEMENT BOARD.

THIS WATER RIGHT HAS NO ARTIFICIAL MEANS OF DIVERSION OR CONTROL OF WATER THAT CAN BE USED TO CONTROL, MANIPULATE OR OTHERWISE AFFECT THE QUANTITY OF WATER AVAILABLE TO SATISFY THIS RIGHT; HOWEVER, IMPLEMENTATION OF THIS WATER RIGHT PURSUANT TO ARTICLE IV.C THROUGH F OF COMPACT MAY REQUIRE ARTIFICIAL MEANS OF DIVERSION OR CONTROL.

SEE 30052776 MAP EXHIBIT(S) 1.

THIS IS A NONCONSUMPTIVE INSTREAM FLOW WATER RIGHT; THE PURPOSE AND INSTREAM PLACE OF USE CANNOT BE CHANGED.

Category: INSTREAM - FIIP SITES

V1.2022_0309 APPENDIX 11 Page 1 of 2

STATE OF MONTANA
DEPARTMENT OF NATURAL RESOURCES AND CONSERVATION

1424 9TH AVENUE P.O.BOX 201601 HELENA, MONTANA 59620-1601

GENERAL ABSTRACT

Water Right Number: 76L 30052777 COMPACT

Version: 1 -- ORIGINAL RIGHT

Version Status:

Owners: USA (DEPT OF INTERIOR BUREAU OF INDIAN AFF)

IN TRUST FOR CONFEDERATED SALISH & KOOTENAI

TRIBES

OF MONTANA

911 NE 11TH AVENUE PORTLAND, OR 97232-4169

ALL COMMUNICATION SHALL BE COPIED TO THE CSKT TRIBAL CHAIRMAN AS THE

BENEFICIAL OWNER AT PO BOX 278, PABLO, MT 59855-0278.

Priority Date: TIME IMMEMORIAL
Purpose (use): FISH AND WILDLIFE

Maximum Flow Rate: 210.00 CFS

THE MEASUREMENT POINT FOR THIS WATER RIGHT SHALL BE WITHIN THE NORTH FORK OF JOCKO RIVER, BELOW THE TABOR FEEDER CANAL FIIP DIVERSION (NWNE SEC 24 T17N R18W) (LAT 47° 13' 20.27" N LONG 113° 49'

53.97" W).

Maximum Volume:

Source Name: JOCKO RIVER, NORTH FORK

Source Type: SURFACE WATER

Point of Diversion and Means of Diversion:

<u>ID</u>	Govt Lot	Qtr Sec	<u>Sec</u>	<u>Twp</u>	Rge	County
1		NWNE	24	17N	18W	LAKE

Period of Diversion: JANUARY 1 TO JANUARY 31	Flow Rate:	11.00 CFS
FEBRUARY 1 TO FEBRUARY 28	Flow Rate:	8.00 CFS
MARCH 1 TO MARCH 31	Flow Rate:	14.00 CFS
APRIL 1 TO APRIL 30	Flow Rate:	30.00 CFS
MAY 1 TO MAY 31	Flow Rate:	110.00 CFS
JUNE 1 TO JUNE 30	Flow Rate:	210.00 CFS
JULY 1 TO JULY 31	Flow Rate:	60.00 CFS
AUGUST 1 TO AUGUST 31	Flow Rate:	14.00 CFS
SEPTEMBER 1 TO SEPTEMBER 30	Flow Rate:	10.00 CFS
OCTOBER 1 TO OCTOBER 31	Flow Rate:	10.00 CFS
NOVEMBER 1 TO NOVEMBER 30	Flow Rate:	13.00 CFS
DECEMBER 1 TO DECEMBER 31	Flow Rate:	8.00 CFS

Diversion Means: INSTREAM **Diversion Type:** PRIMARY

THE POINT OF DIVERSION IS THE ADMINISTRATION POINT.

Period of Use: JANUARY 1 to DECEMBER 31

Place of Use:

<u>ID</u>	Acres G	ovt Lot	Qtr Sec	Sec	Twp	Rge	County
1				21	17N	18W	LAKE
2				22	17N	18W	LAKE
3				23	17N	18W	LAKE
4				24	17N	18W	LAKE
5				28	17N	18W	LAKE
6				29	17N	18W	LAKE

Remarks:

THIS WATER RIGHT SHALL BE ADMINISTERED IN ACCORDANCE WITH ARTICLE IV.C THROUGH F OF THE WATER RIGHTS COMPACT AMONG THE CONFEDERATED SALISH AND KOOTENAI TRIBES, THE STATE OF MONTANA, AND THE UNITED STATES OF AMERICA,

Page 2 of 2

Remarks:

THE MAP DATA SOURCE FOR PLACE OF USE AND POINT OF DIVERSION FOR THIS WATER RIGHT ARE CONTAINED IN A GIS DATABASE FILE ENTITLED "CSKT-MT WATER RIGHTS COMPACT." THIS FILE MAY BE DOWNLOADED FROM THE MONTANA STATE LIBRARY (NRIS.MT.GOV) OR OBTAINED IN HARDCOPY FORM FROM THE OFFICE OF THE ENGINEER OF THE FLATHEAD RESERVATION WATER MANAGEMENT BOARD.

SEE 30052777 MAP EXHIBIT(S) 1.

THIS IS A NONCONSUMPTIVE INSTREAM FLOW WATER RIGHT; THE PURPOSE AND INSTREAM PLACE OF USE CANNOT BE CHANGED.

THIS WATER RIGHT HAS NO ARTIFICIAL MEANS OF DIVERSION OR CONTROL OF WATER THAT CAN BE USED TO CONTROL, MANIPULATE OR OTHERWISE AFFECT THE QUANTITY OF WATER AVAILABLE TO SATISFY THIS RIGHT; HOWEVER, IMPLEMENTATION OF THIS WATER RIGHT PURSUANT TO ARTICLE IV.C THROUGH F OF COMPACT MAY REQUIRE ARTIFICIAL MEANS OF DIVERSION OR CONTROL.

Category: INSTREAM - FIIP SITES

V1.2022_0309 APPENDIX 11 Page 1 of 2

STATE OF MONTANA
DEPARTMENT OF NATURAL RESOURCES AND CONSERVATION

1424 9TH AVENUE P.O.BOX 201601 HELENA, MONTANA 59620-1601

GENERAL ABSTRACT

Water Right Number: 76L 30052778 COMPACT

Version: 1 -- ORIGINAL RIGHT

Version Status:

Owners: USA (DEPT OF INTERIOR BUREAU OF INDIAN AFF)

IN TRUST FOR CONFEDERATED SALISH & KOOTENAI

TRIBES

OF MONTANA

911 NE 11TH AVENUE PORTLAND, OR 97232-4169

ALL COMMUNICATION SHALL BE COPIED TO THE CSKT TRIBAL CHAIRMAN AS THE

BENEFICIAL OWNER AT PO BOX 278, PABLO, MT 59855-0278.

Priority Date: TIME IMMEMORIAL
Purpose (use): FISH AND WILDLIFE

Maximum Flow Rate: 6.00 CFS

THE MEASUREMENT POINT FOR THIS WATER RIGHT SHALL BE WITHIN FALLS CREEK, BELOW THE TABOR FEEDER CANAL FIIP DIVERSION (SESE SEC 15

T17N R18W) (LAT 47° 13' 32.24" N LONG 113° 52' 0.83" W).

Maximum Volume:

Source Name: FALLS CREEK

Source Type: SURFACE WATER

Point of Diversion and Means of Diversion:

 ID
 Govt Lot
 Qtr Sec
 Sec
 Twp
 Rge
 County

 1
 SESE
 15
 17N
 18W
 LAKE

Period of Diversion: JANUARY 1 TO JANUARY 31 Flow Rate: 1.00 CFS

FEBRUARY 1 TO FEBRUARY 28 Flow Rate: 1.00 CFS MARCH 1 TO MARCH 31 Flow Rate: 1.00 CFS APRIL 1 TO APRIL 30 2.00 CFS Flow Rate: MAY 1 TO MAY 31 Flow Rate: 4.00 CFS JUNE 1 TO JUNE 30 Flow Rate: 5.00 CFS JULY 1 TO JULY 31 Flow Rate: 5.00 CFS **AUGUST 1 TO AUGUST 31** Flow Rate: 6.00 CFS SEPTEMBER 1 TO SEPTEMBER 30 Flow Rate: 3.00 CFS OCTOBER 1 TO OCTOBER 31 Flow Rate: 3.00 CFS **NOVEMBER 1 TO NOVEMBER 30** Flow Rate: 2.00 CFS **DECEMBER 1 TO DECEMBER 31** Flow Rate: 2.00 CFS

Diversion Means: INSTREAM **Diversion Type:** PRIMARY

THE POINT OF DIVERSION IS THE ADMINISTRATION POINT.

Period of Use: JANUARY 1 to DECEMBER 31

Place of Use:

ΙD **Qtr Sec County** Acres Govt Lot Sec Twp Rge 1 15 17N 18W **LAKE** 2 22 18W I AKF 17N

Remarks:

THIS WATER RIGHT SHALL BE ADMINISTERED IN ACCORDANCE WITH ARTICLE IV.C THROUGH F OF THE WATER RIGHTS COMPACT AMONG THE CONFEDERATED SALISH AND KOOTENAI TRIBES, THE STATE OF MONTANA, AND THE UNITED STATES OF AMERICA,

THE MAP DATA SOURCE FOR PLACE OF USE AND POINT OF DIVERSION FOR THIS WATER RIGHT ARE CONTAINED IN A GIS DATABASE FILE ENTITLED "CSKT-MT WATER RIGHTS COMPACT." THIS FILE MAY BE DOWNLOADED FROM THE MONTANA STATE LIBRARY (NRIS.MT.GOV) OR OBTAINED IN HARDCOPY FORM FROM THE OFFICE OF THE ENGINEER OF THE FLATHEAD RESERVATION WATER MANAGEMENT BOARD.

SEE 30052778 MAP EXHIBIT(S) 1.

PROPOSED.V1.2015

Page 2 of 2

Remarks:

THIS WATER RIGHT HAS NO ARTIFICIAL MEANS OF DIVERSION OR CONTROL OF WATER THAT CAN BE USED TO CONTROL, MANIPULATE OR OTHERWISE AFFECT THE QUANTITY OF WATER AVAILABLE TO SATISFY THIS RIGHT; HOWEVER, IMPLEMENTATION OF THIS WATER RIGHT PURSUANT TO ARTICLE IV.C THROUGH F OF COMPACT MAY REQUIRE ARTIFICIAL MEANS OF DIVERSION OR CONTROL.

THIS IS A NONCONSUMPTIVE INSTREAM FLOW WATER RIGHT; THE PURPOSE AND INSTREAM PLACE OF USE CANNOT BE CHANGED.

STATE OF MONTANA

1424 9TH AVENUE P.O.BOX 201601 HELENA, MONTANA 59620-1601

DEPARTMENT OF NATURAL RESOURCES AND CONSERVATION

GENERAL ABSTRACT

Water Right Number: 76L 30052779 COMPACT

Version: 1 -- ORIGINAL RIGHT

Version Status:

Owners: USA (DEPT OF INTERIOR BUREAU OF INDIAN AFF)

IN TRUST FOR CONFEDERATED SALISH & KOOTENAI

TRIBES

OF MONTANA

911 NE 11TH AVENUE PORTLAND, OR 97232-4169

ALL COMMUNICATION SHALL BE COPIED TO THE CSKT TRIBAL CHAIRMAN AS THE

BENEFICIAL OWNER AT PO BOX 278, PABLO, MT 59855-0278.

Priority Date: TIME IMMEMORIAL
Purpose (use): FISH AND WILDLIFE

Maximum Flow Rate: 314.18 GPM

THE MEASUREMENT POINT FOR THIS WATER RIGHT SHALL BE WITHIN S-14 CREEK, BELOW THE TABOR FEEDER CANAL FIIP DIVERSION (SWSW SEC 15

T17N R18W) (LAT 47° 13' 36.57" N LONG 113° 52' 56.44" W).

Maximum Volume:

Source Name: S-14 CREEK

Source Type: SURFACE WATER

Point of Diversion and Means of Diversion:

 ID
 Govt Lot
 Qtr Sec
 Sec
 Twp
 Rge
 County

 1
 SWSW
 15
 17N
 18W
 LAKE

Period of Diversion: JANUARY 1 TO JANUARY 31 Flow Rate: 89.77 GPM

FEBRUARY 1 TO FEBRUARY 28 Flow Rate: 89.77 GPM MARCH 1 TO MARCH 31 Flow Rate: 89.77 GPM APRIL 1 TO APRIL 30 134.65 GPM Flow Rate: MAY 1 TO MAY 31 Flow Rate: 179.53 GPM JUNE 1 TO JUNE 30 Flow Rate: 314.18 GPM JULY 1 TO JULY 31 Flow Rate: 179.53 GPM **AUGUST 1 TO AUGUST 31** Flow Rate: 134.65 GPM SEPTEMBER 1 TO SEPTEMBER 30 Flow Rate: 89.77 GPM OCTOBER 1 TO OCTOBER 31 Flow Rate: 89.77 GPM **NOVEMBER 1 TO NOVEMBER 30** Flow Rate: 134.65 GPM **DECEMBER 1 TO DECEMBER 31** Flow Rate: 89.77 GPM

Diversion Means: INSTREAM **Diversion Type:** PRIMARY

THE POINT OF DIVERSION IS THE ADMINISTRATION POINT.

Period of Use: JANUARY 1 to DECEMBER 31

Place of Use:

<u>ID</u>	Acres Govt Lot	Qtr Sec Sec	<u>Twp</u>	Rge	County
1		15	17N	18W	LAKE
2		21	17N	18W	LAKE
3		22	17N	18W	LAKE

Remarks:

THIS WATER RIGHT SHALL BE ADMINISTERED IN ACCORDANCE WITH ARTICLE IV.C THROUGH F OF THE WATER RIGHTS COMPACT AMONG THE CONFEDERATED SALISH AND KOOTENAI TRIBES, THE STATE OF MONTANA, AND THE UNITED STATES OF AMERICA,

THE MAP DATA SOURCE FOR PLACE OF USE AND POINT OF DIVERSION FOR THIS WATER RIGHT ARE CONTAINED IN A GIS DATABASE FILE ENTITLED "CSKT-MT WATER RIGHTS COMPACT." THIS FILE MAY BE DOWNLOADED FROM THE MONTANA STATE LIBRARY (NRIS.MT.GOV) OR OBTAINED IN HARDCOPY FORM FROM THE OFFICE OF THE ENGINEER OF THE FLATHEAD RESERVATION WATER MANAGEMENT BOARD.

Page 2 of 2

Remarks:

THIS WATER RIGHT HAS NO ARTIFICIAL MEANS OF DIVERSION OR CONTROL OF WATER THAT CAN BE USED TO CONTROL, MANIPULATE OR OTHERWISE AFFECT THE QUANTITY OF WATER AVAILABLE TO SATISFY THIS RIGHT; HOWEVER, IMPLEMENTATION OF THIS WATER RIGHT PURSUANT TO ARTICLE IV.C THROUGH F OF COMPACT MAY REQUIRE ARTIFICIAL MEANS OF DIVERSION OR CONTROL.

THIS IS A NONCONSUMPTIVE INSTREAM FLOW WATER RIGHT; THE PURPOSE AND INSTREAM PLACE OF USE CANNOT BE CHANGED.

SEE 30052779 MAP EXHIBIT(S) 1.

V1.2022_0309 APPENDIX 11 Page 1 of 2

STATE OF MONTANA
DEPARTMENT OF NATURAL RESOURCES AND CONSERVATION

1424 9TH AVENUE P.O.BOX 201601 HELENA, MONTANA 59620-1601

GENERAL ABSTRACT

Water Right Number: 76L 30052780 COMPACT

Version: 1 -- ORIGINAL RIGHT

Version Status:

Owners: USA (DEPT OF INTERIOR BUREAU OF INDIAN AFF)

IN TRUST FOR CONFEDERATED SALISH & KOOTENAI

TRIBES

OF MONTANA

911 NE 11TH AVENUE PORTLAND, OR 97232-4169

ALL COMMUNICATION SHALL BE COPIED TO THE CSKT TRIBAL CHAIRMAN AS THE

BENEFICIAL OWNER AT PO BOX 278, PABLO, MT 59855-0278.

Priority Date: TIME IMMEMORIAL
Purpose (use): FISH AND WILDLIFE

Maximum Flow Rate: 446.00 CFS

THE MEASUREMENT POINT FOR THIS WATER RIGHT SHALL BE WITHIN JOCKO RIVER, BELOW THE UPPER JOCKO S CANAL FIIP DIVERSION (NESE SEC 29

T17N R18W) (LAT 47° 12' 7.63" N LONG 113° 54' 36.53" W).

Maximum Volume:

Source Name: JOCKO RIVER

Source Type: SURFACE WATER

Point of Diversion and Means of Diversion:

<u>ID</u>	Govt Lot	Qtr Sec	<u>Sec</u>	Twp	Rge	County
1		NESE	29	17N	18W	LAKE

Period of Diversion: JANUARY 1 TO JANUARY 31 29.00 CFS Flow Rate: FEBRUARY 1 TO FEBRUARY 28 Flow Rate: 24.00 CFS MARCH 1 TO MARCH 31 Flow Rate: 29.00 CFS APRIL 1 TO APRIL 30 Flow Rate: 101.00 CFS MAY 1 TO MAY 31 Flow Rate: 334.00 CFS JUNE 1 TO JUNE 30 Flow Rate: 446.00 CFS JULY 1 TO JULY 31 Flow Rate: 213.00 CFS AUGUST 1 TO AUGUST 31 Flow Rate: 92.00 CFS SEPTEMBER 1 TO SEPTEMBER 30 Flow Rate: 82.00 CFS OCTOBER 1 TO OCTOBER 31 Flow Rate: 63.00 CFS **NOVEMBER 1 TO NOVEMBER 30** Flow Rate: 32.00 CFS **DECEMBER 1 TO DECEMBER 31** Flow Rate: 23.00 CFS

Diversion Means: INSTREAM **Diversion Type:** PRIMARY

THE POINT OF DIVERSION IS THE ADMINISTRATION POINT.

Period of Use: JANUARY 1 to DECEMBER 31

Place of Use:

<u>ID</u>	Acres Govt Lot	Qtr Sec	<u>Sec</u>	<u>Twp</u>	Rge	County
1			26	17N	18W	LAKE
2			27	17N	18W	LAKE
3			28	17N	18W	LAKE
4			29	17N	18W	LAKE
5			34	17N	18W	LAKE
6			35	17N	18W	LAKE

Remarks:

THIS WATER RIGHT SHALL BE ADMINISTERED IN ACCORDANCE WITH ARTICLE IV.C THROUGH F OF THE WATER RIGHTS COMPACT AMONG THE CONFEDERATED SALISH AND KOOTENAI TRIBES, THE STATE OF MONTANA, AND THE UNITED STATES OF AMERICA,

Page 2 of 2

Remarks:

THE MAP DATA SOURCE FOR PLACE OF USE AND POINT OF DIVERSION FOR THIS WATER RIGHT ARE CONTAINED IN A GIS DATABASE FILE ENTITLED "CSKT-MT WATER RIGHTS COMPACT." THIS FILE MAY BE DOWNLOADED FROM THE MONTANA STATE LIBRARY (NRIS.MT.GOV) OR OBTAINED IN HARDCOPY FORM FROM THE OFFICE OF THE ENGINEER OF THE FLATHEAD RESERVATION WATER MANAGEMENT BOARD.

SEE 30052780 MAP EXHIBIT(S) 1.

THIS WATER RIGHT HAS NO ARTIFICIAL MEANS OF DIVERSION OR CONTROL OF WATER THAT CAN BE USED TO CONTROL, MANIPULATE OR OTHERWISE AFFECT THE QUANTITY OF WATER AVAILABLE TO SATISFY THIS RIGHT; HOWEVER, IMPLEMENTATION OF THIS WATER RIGHT PURSUANT TO ARTICLE IV.C THROUGH F OF COMPACT MAY REQUIRE ARTIFICIAL MEANS OF DIVERSION OR CONTROL.

THIS IS A NONCONSUMPTIVE INSTREAM FLOW WATER RIGHT; THE PURPOSE AND INSTREAM PLACE OF USE CANNOT BE CHANGED.

STATE OF MONTANA DEPARTMENT OF NATURAL RESOURCES AND CONSERVATION

1424 9TH AVENUE P.O.BOX 201601 HELENA, MONTANA 59620-1601

GENERAL ABSTRACT

Water Right Number: 76L 30052781 COMPACT

Version: 1 -- ORIGINAL RIGHT

Version Status:

Owners: USA (DEPT OF INTERIOR BUREAU OF INDIAN AFF)

IN TRUST FOR CONFEDERATED SALISH & KOOTENAI

TRIBES

OF MONTANA

911 NE 11TH AVENUE PORTLAND, OR 97232-4169

ALL COMMUNICATION SHALL BE COPIED TO THE CSKT TRIBAL CHAIRMAN AS THE

BENEFICIAL OWNER AT PO BOX 278, PABLO, MT 59855-0278.

Priority Date: TIME IMMEMORIAL
Purpose (use): FISH AND WILDLIFE

Maximum Flow Rate: 11.00 CFS

THE MEASUREMENT POINT FOR THIS WATER RIGHT SHALL BE WITHIN COLD CREEK, BELOW THE UPPER JOCKO S CANAL FIIP DIVERSION (SENW SEC 29

T17N R18W) (LAT 47° 11' 21.96" N LONG 113° 56' 17.54" W).

Maximum Volume:

Source Name: COLD CREEK

Source Type: SURFACE WATER

THE SOURCE IS A TRIBUTARY OF JOCKO RIVER.

Point of Diversion and Means of Diversion:

 ID
 Govt Lot
 Qtr Sec
 Sec
 Twp
 Rge
 County

 1
 SENW
 31
 17N
 18W
 LAKE

Period of Diversion: JANUARY 1 TO JANUARY 31 Flow Rate: 1.00 CFS

FEBRUARY 1 TO FEBRUARY 28 Flow Rate: 1.00 CFS MARCH 1 TO MARCH 31 Flow Rate: 1.00 CFS APRIL 1 TO APRIL 30 Flow Rate: 2.00 CFS MAY 1 TO MAY 31 Flow Rate: 6.00 CFS JUNE 1 TO JUNE 30 Flow Rate: 11.00 CFS JULY 1 TO JULY 31 Flow Rate: 8.00 CFS AUGUST 1 TO AUGUST 31 Flow Rate: 3.00 CFS SEPTEMBER 1 TO SEPTEMBER 30 Flow Rate: 2.00 CFS OCTOBER 1 TO OCTOBER 31 Flow Rate: 2.00 CFS **NOVEMBER 1 TO NOVEMBER 30** Flow Rate: 1.00 CFS **DECEMBER 1 TO DECEMBER 31** Flow Rate: 1.00 CFS

Diversion Means: INSTREAM **Diversion Type:** PRIMARY

THE POINT OF DIVERSION IS THE ADMINISTRATION POINT.

Period of Use: JANUARY 1 to DECEMBER 31

Place of Use:

<u>ID</u> <u>Acres Govt Lot</u> <u>Qtr Sec</u> <u>Sec</u> <u>Twp</u> <u>Rge</u> <u>County</u> 31 17N 18W LAKE

Remarks:

THIS WATER RIGHT SHALL BE ADMINISTERED IN ACCORDANCE WITH ARTICLE IV.C THROUGH F OF THE WATER RIGHTS COMPACT AMONG THE CONFEDERATED SALISH AND KOOTENAI TRIBES, THE STATE OF MONTANA, AND THE UNITED STATES OF AMERICA,

THE MAP DATA SOURCE FOR PLACE OF USE AND POINT OF DIVERSION FOR THIS WATER RIGHT ARE CONTAINED IN A GIS DATABASE FILE ENTITLED "CSKT-MT WATER RIGHTS COMPACT." THIS FILE MAY BE DOWNLOADED FROM THE MONTANA STATE LIBRARY (NRIS.MT.GOV) OR OBTAINED IN HARDCOPY FORM FROM THE OFFICE OF THE ENGINEER OF THE FLATHEAD RESERVATION WATER MANAGEMENT BOARD.

Page 2 of 2

Remarks:

THIS WATER RIGHT HAS NO ARTIFICIAL MEANS OF DIVERSION OR CONTROL OF WATER THAT CAN BE USED TO CONTROL, MANIPULATE OR OTHERWISE AFFECT THE QUANTITY OF WATER AVAILABLE TO SATISFY THIS RIGHT; HOWEVER, IMPLEMENTATION OF THIS WATER RIGHT PURSUANT TO ARTICLE IV.C THROUGH F OF COMPACT MAY REQUIRE ARTIFICIAL MEANS OF DIVERSION OR CONTROL.

SEE 30052781 MAP EXHIBIT(S) 1.

THIS IS A NONCONSUMPTIVE INSTREAM FLOW WATER RIGHT; THE PURPOSE AND INSTREAM PLACE OF USE CANNOT BE CHANGED.

STATE OF MONTANA
DEPARTMENT OF NATURAL RESOURCES AND CONSERVATION

1424 9TH AVENUE P.O.BOX 201601 HELENA, MONTANA 59620-1601

GENERAL ABSTRACT

Water Right Number: 76L 30052782 COMPACT

Version: 1 -- ORIGINAL RIGHT

Version Status:

Owners: USA (DEPT OF INTERIOR BUREAU OF INDIAN AFF)

IN TRUST FOR CONFEDERATED SALISH & KOOTENAI

TRIBES

OF MONTANA

911 NE 11TH AVENUE PORTLAND, OR 97232-4169

ALL COMMUNICATION SHALL BE COPIED TO THE CSKT TRIBAL CHAIRMAN AS THE

BENEFICIAL OWNER AT PO BOX 278, PABLO, MT 59855-0278.

Priority Date: TIME IMMEMORIAL
Purpose (use): FISH AND WILDLIFE

Maximum Flow Rate: 14.00 CFS

THE MEASUREMENT POINT FOR THIS WATER RIGHT SHALL BE WITHIN GOLD CREEK, BELOW THE UPPER JOCKO S CANAL FIIP DIVERSION (SENE SEC 2

T16N R19W) (LAT 47° 10' 37.82" N LONG 113° 57' 22.70" W).

Maximum Volume:

Source Name: GOLD CREEK

Source Type: SURFACE WATER

Point of Diversion and Means of Diversion:

IDGovt LotQtr SecSecTwpRgeCounty1SENE216N19WLAKE

Period of Diversion: JANUARY 1 TO JANUARY 31 Flow Rate: 1.00 CFS

FEBRUARY 1 TO FEBRUARY 28 Flow Rate: 1.00 CFS MARCH 1 TO MARCH 31 Flow Rate: 1.00 CFS APRIL 1 TO APRIL 30 2.00 CFS Flow Rate: MAY 1 TO MAY 31 7.00 CFS Flow Rate: JUNE 1 TO JUNE 30 Flow Rate: 14.00 CFS JULY 1 TO JULY 31 Flow Rate: 9.00 CFS **AUGUST 1 TO AUGUST 31** Flow Rate: 4.00 CFS SEPTEMBER 1 TO SEPTEMBER 30 Flow Rate: 2.00 CFS OCTOBER 1 TO OCTOBER 31 Flow Rate: 2.00 CFS **NOVEMBER 1 TO NOVEMBER 30** Flow Rate: 1.00 CFS **DECEMBER 1 TO DECEMBER 31** Flow Rate: 1.00 CFS

Diversion Means: INSTREAM **Diversion Type:** PRIMARY

THE POINT OF DIVERSION IS THE ADMINISTRATION POINT.

Period of Use: JANUARY 1 to DECEMBER 31

Place of Use:

ΙD Acres Govt Lot **Otr Sec** <u>Sec</u> Rge Twp County 1 16N 19W **LAKE** 1 2 19W I AKF 2 16N

Remarks:

THIS WATER RIGHT SHALL BE ADMINISTERED IN ACCORDANCE WITH ARTICLE IV.C THROUGH F OF THE WATER RIGHTS COMPACT AMONG THE CONFEDERATED SALISH AND KOOTENAI TRIBES, THE STATE OF MONTANA, AND THE UNITED STATES OF AMERICA,

THE MAP DATA SOURCE FOR PLACE OF USE AND POINT OF DIVERSION FOR THIS WATER RIGHT ARE CONTAINED IN A GIS DATABASE FILE ENTITLED "CSKT-MT WATER RIGHTS COMPACT." THIS FILE MAY BE DOWNLOADED FROM THE MONTANA STATE LIBRARY (NRIS.MT.GOV) OR OBTAINED IN HARDCOPY FORM FROM THE OFFICE OF THE ENGINEER OF THE FLATHEAD RESERVATION WATER MANAGEMENT BOARD.

Page 2 of 2

Remarks:

THIS WATER RIGHT HAS NO ARTIFICIAL MEANS OF DIVERSION OR CONTROL OF WATER THAT CAN BE USED TO CONTROL, MANIPULATE OR OTHERWISE AFFECT THE QUANTITY OF WATER AVAILABLE TO SATISFY THIS RIGHT; HOWEVER, IMPLEMENTATION OF THIS WATER RIGHT PURSUANT TO ARTICLE IV.C THROUGH F OF COMPACT MAY REQUIRE ARTIFICIAL MEANS OF DIVERSION OR CONTROL.

SEE 30052782 MAP EXHIBIT(S) 1.

THIS IS A NONCONSUMPTIVE INSTREAM FLOW WATER RIGHT; THE PURPOSE AND INSTREAM PLACE OF USE CANNOT BE CHANGED.

STATE OF MONTANA
DEPARTMENT OF NATURAL RESOURCES AND CONSERVATION

1424 9TH AVENUE P.O.BOX 201601 HELENA, MONTANA 59620-1601

GENERAL ABSTRACT

Water Right Number: 76L 30052783 COMPACT

Version: 1 -- ORIGINAL RIGHT

Version Status:

Owners: USA (DEPT OF INTERIOR BUREAU OF INDIAN AFF)

IN TRUST FOR CONFEDERATED SALISH & KOOTENAI

TRIBES

OF MONTANA

911 NE 11TH AVENUE PORTLAND, OR 97232-4169

ALL COMMUNICATION SHALL BE COPIED TO THE CSKT TRIBAL CHAIRMAN AS THE

BENEFICIAL OWNER AT PO BOX 278, PABLO, MT 59855-0278.

Priority Date: TIME IMMEMORIAL
Purpose (use): FISH AND WILDLIFE

Maximum Flow Rate: 33.00 CFS

THE MEASUREMENT POINT FOR THIS WATER RIGHT SHALL BE WITHIN BIG KNIFE CREEK, BELOW THE UPPER JOCKO'S CANAL FIIP DIVERSION (SWNW

SEC 14 T16N R19W) (LAT 47° 8' 55.51" N LONG 113° 58' 29.50" W).

Maximum Volume:

Source Name: BIG KNIFE CREEK
Source Type: SURFACE WATER

Point of Diversion and Means of Diversion:

IDGovt LotQtr SecSecTwpRgeCounty1SWNW1416N19WLAKE

Period of Diversion: JANUARY 1 TO JANUARY 31 Flow Rate: 5.00 CFS

FEBRUARY 1 TO FEBRUARY 28 Flow Rate: 5.00 CFS MARCH 1 TO MARCH 31 Flow Rate: 5.00 CFS APRIL 1 TO APRIL 30 7.00 CFS Flow Rate: MAY 1 TO MAY 31 Flow Rate: 17.00 CFS JUNE 1 TO JUNE 30 Flow Rate: 33.00 CFS JULY 1 TO JULY 31 Flow Rate: 9.00 CFS **AUGUST 1 TO AUGUST 31** Flow Rate: 5.00 CFS SEPTEMBER 1 TO SEPTEMBER 30 Flow Rate: 4.00 CFS OCTOBER 1 TO OCTOBER 31 Flow Rate: 8.00 CFS **NOVEMBER 1 TO NOVEMBER 30** Flow Rate: 7.00 CFS **DECEMBER 1 TO DECEMBER 31** Flow Rate: 6.00 CFS

Diversion Means: INSTREAM **Diversion Type:** PRIMARY

THE POINT OF DIVERSION IS THE ADMINISTRATION POINT.

Period of Use: JANUARY 1 to DECEMBER 31

Place of Use:

<u>ID</u>	<u>Acres</u> <u>Go</u>	vt Lot Qtr	Sec Sec	<u>Twp</u>	Rge	County
1			10	16N	19W	LAKE
2			14	16N	19W	LAKE
3			15	16N	19W	LAKE

Remarks:

THIS WATER RIGHT SHALL BE ADMINISTERED IN ACCORDANCE WITH ARTICLE IV.C THROUGH F OF THE WATER RIGHTS COMPACT AMONG THE CONFEDERATED SALISH AND KOOTENAI TRIBES, THE STATE OF MONTANA, AND THE UNITED STATES OF AMERICA,

THE MAP DATA SOURCE FOR PLACE OF USE AND POINT OF DIVERSION FOR THIS WATER RIGHT ARE CONTAINED IN A GIS DATABASE FILE ENTITLED "CSKT-MT WATER RIGHTS COMPACT." THIS FILE MAY BE DOWNLOADED FROM THE MONTANA STATE LIBRARY (NRIS.MT.GOV) OR OBTAINED IN HARDCOPY FORM FROM THE OFFICE OF THE ENGINEER OF THE FLATHEAD RESERVATION WATER MANAGEMENT BOARD.

Page 2 of 2

Remarks:

THIS WATER RIGHT HAS NO ARTIFICIAL MEANS OF DIVERSION OR CONTROL OF WATER THAT CAN BE USED TO CONTROL, MANIPULATE OR OTHERWISE AFFECT THE QUANTITY OF WATER AVAILABLE TO SATISFY THIS RIGHT; HOWEVER, IMPLEMENTATION OF THIS WATER RIGHT PURSUANT TO ARTICLE IV.C THROUGH F OF COMPACT MAY REQUIRE ARTIFICIAL MEANS OF DIVERSION OR CONTROL.

THIS IS A NONCONSUMPTIVE INSTREAM FLOW WATER RIGHT; THE PURPOSE AND INSTREAM PLACE OF USE CANNOT BE CHANGED.

SEE 30052783 MAP EXHIBIT(S) 1.

Category: INSTREAM - FIIP SITES

V1.2022_0309 **APPENDIX 11** Page 1 of 2

STATE OF MONTANA

DEPARTMENT OF NATURAL RESOURCES AND CONSERVATION

1424 9TH AVENUE P.O.BOX 201601 HELENA, MONTANA 59620-1601

GENERAL ABSTRACT

Water Right Number: 76L 30052784 COMPACT

Version: 1 -- ORIGINAL RIGHT

Version Status:

USA (DEPT OF INTERIOR BUREAU OF INDIAN AFF) **Owners:**

IN TRUST FOR CONFEDERATED SALISH & KOOTENAI

TRIBES

OF MONTANA

911 NE 11TH AVENUE PORTLAND, OR 97232-4169

ALL COMMUNICATION SHALL BE COPIED TO THE CSKT TRIBAL CHAIRMAN AS THE

BENEFICIAL OWNER AT PO BOX 278, PABLO, MT 59855-0278.

Priority Date: TIME IMMEMORIAL Purpose (use): FISH AND WILDLIFE

Maximum Flow Rate: 758.00 CFS

> THE MEASUREMENT POINT FOR THIS WATER RIGHT SHALL BE WITHIN JOCKO RIVER, BELOW THE JOCKO K CANAL FIIP DIVERSION (NESW SEC 10 T16N

> > 68.00 CFS

R19W) (LAT 47° 9' 33.31" N LONG 113° 59' 10.45" W).

Maximum Volume:

Source Name: JOCKO RIVER

> **Source Type:** SURFACE WATER

Point of Diversion and Means of Diversion:

<u>ID</u> **Govt Lot** Qtr Sec Sec Twp Rge County 1 **NESW** 16N 19W 10 LAKE

Period of Diversion: JANUARY 1 TO JANUARY 31 Flow Rate: FEBRUARY 1 TO FEBRUARY 28 Flow Rate: 64.00 CFS MARCH 1 TO MARCH 31 Flow Rate: 79.00 CFS APRIL 1 TO APRIL 30 Flow Rate: 176.00 CFS MAY 1 TO MAY 31 Flow Rate: 516.00 CFS JUNE 1 TO JUNE 30 Flow Rate: 758.00 CFS

JULY 1 TO JULY 31 Flow Rate: 222.00 CFS AUGUST 1 TO AUGUST 31 Flow Rate: 77.00 CFS SEPTEMBER 1 TO SEPTEMBER 30 Flow Rate: 96.00 CFS OCTOBER 1 TO OCTOBER 31 Flow Rate: 111.00 CFS **NOVEMBER 1 TO NOVEMBER 30** Flow Rate: 85.00 CFS

DECEMBER 1 TO DECEMBER 31 Flow Rate: 64.00 CFS **Diversion Means: INSTREAM**

Diversion Type: PRIMARY

THE POINT OF DIVERSION IS THE ADMINISTRATION POINT.

Period of Use: JANUARY 1 to DECEMBER 31

Place of Use:

<u>ID</u>	Acres Govt Lot	Qtr Sec	<u>Sec</u>	<u>Twp</u>	<u>Rge</u>	County
1			1	16N	19W	LAKE
2			2	16N	19W	LAKE
3			7	16N	19W	LAKE
4			8	16N	19W	LAKE
5			9	16N	19W	LAKE
6			10	16N	19W	LAKE
7			11	16N	19W	LAKE
8			1	16N	20W	LAKE
9			2	16N	20W	LAKE
10			12	16N	20W	LAKE
11			29	17N	18W	LAKE
12			30	17N	18W	LAKE
13			31	17N	18W	LAKE
14			36	17N	19W	LAKE

Page 2 of 2

Remarks:

THIS WATER RIGHT SHALL BE ADMINISTERED IN ACCORDANCE WITH ARTICLE IV.C THROUGH F OF THE WATER RIGHTS COMPACT AMONG THE CONFEDERATED SALISH AND KOOTENAI TRIBES, THE STATE OF MONTANA, AND THE UNITED STATES OF AMERICA,

THE MAP DATA SOURCE FOR PLACE OF USE AND POINT OF DIVERSION FOR THIS WATER RIGHT ARE CONTAINED IN A GIS DATABASE FILE ENTITLED "CSKT-MT WATER RIGHTS COMPACT." THIS FILE MAY BE DOWNLOADED FROM THE MONTANA STATE LIBRARY (NRIS.MT.GOV) OR OBTAINED IN HARDCOPY FORM FROM THE OFFICE OF THE ENGINEER OF THE FLATHEAD RESERVATION WATER MANAGEMENT BOARD.

THIS IS A NONCONSUMPTIVE INSTREAM FLOW WATER RIGHT; THE PURPOSE AND INSTREAM PLACE OF USE CANNOT BE CHANGED.

SEE 30052784 MAP EXHIBIT(S) 1.

THIS WATER RIGHT HAS NO ARTIFICIAL MEANS OF DIVERSION OR CONTROL OF WATER THAT CAN BE USED TO CONTROL, MANIPULATE OR OTHERWISE AFFECT THE QUANTITY OF WATER AVAILABLE TO SATISFY THIS RIGHT; HOWEVER, IMPLEMENTATION OF THIS WATER RIGHT PURSUANT TO ARTICLE IV.C THROUGH F OF COMPACT MAY REQUIRE ARTIFICIAL MEANS OF DIVERSION OR CONTROL.

Page 1 of 2

STATE OF MONTANA DEPARTMENT OF NATURAL RESOURCES AND CONSERVATION

1424 9TH AVENUE P.O.BOX 201601 HELENA, MONTANA 59620-1601

GENERAL ABSTRACT

Water Right Number: 76L 30052785 COMPACT

Version: 1 -- ORIGINAL RIGHT

Version Status:

Owners: USA (DEPT OF INTERIOR BUREAU OF INDIAN AFF)

IN TRUST FOR CONFEDERATED SALISH & KOOTENAI

TRIBES

OF MONTANA

911 NE 11TH AVENUE PORTLAND, OR 97232-4169

ALL COMMUNICATION SHALL BE COPIED TO THE CSKT TRIBAL CHAIRMAN AS THE

BENEFICIAL OWNER AT PO BOX 278, PABLO, MT 59855-0278.

Priority Date: TIME IMMEMORIAL
Purpose (use): FISH AND WILDLIFE

Maximum Flow Rate: 47.00 CFS

THE MEASUREMENT POINT FOR THIS WATER RIGHT SHALL BE WITHIN AGENCY CREEK, BELOW THE UPPER JOCKO J CANAL FIIP DIVERSION (NESE

SEC 21 T16N R19W) (LAT 47° 7' 47.39" N LONG 113° 59' 59.96" W).

Maximum Volume:

Source Name: AGENCY CREEK

Source Type: SURFACE WATER

Point of Diversion and Means of Diversion:

<u>ID</u>	Govt Lot	Qtr Sec	<u>Sec</u>	Twp	Rge	County
1		NESE	21	16N	19W	MISSOULA

Period of Diversion: JANUARY 1 TO JANUARY 31 5.00 CFS Flow Rate: FEBRUARY 1 TO FEBRUARY 28 Flow Rate: 3.00 CFS MARCH 1 TO MARCH 31 Flow Rate: 4.00 CFS APRIL 1 TO APRIL 30 Flow Rate: 14.00 CFS MAY 1 TO MAY 31 Flow Rate: 41.00 CFS JUNE 1 TO JUNE 30 Flow Rate: 47.00 CFS JULY 1 TO JULY 31 Flow Rate: 10.00 CFS **AUGUST 1 TO AUGUST 31** Flow Rate: 6.00 CFS SEPTEMBER 1 TO SEPTEMBER 30 Flow Rate: 6.00 CFS OCTOBER 1 TO OCTOBER 31 Flow Rate: 8.00 CFS **NOVEMBER 1 TO NOVEMBER 30** Flow Rate: 7.00 CFS **DECEMBER 1 TO DECEMBER 31** Flow Rate: 5.00 CFS

Diversion Means: INSTREAM **Diversion Type:** PRIMARY

THE POINT OF DIVERSION IS THE ADMINISTRATION POINT.

Period of Use: JANUARY 1 to DECEMBER 31

Place of Use:

<u>ID</u>	<u>Acres</u>	Govt Lot	<u>Qtr Sec</u>	<u>Sec</u>	<u>Twp</u>	Rge	County
1				16	16N	19W	LAKE
2				16	16N	19W	MISSOULA
3				21	16N	19W	MISSOULA

Remarks:

THIS WATER RIGHT SHALL BE ADMINISTERED IN ACCORDANCE WITH ARTICLE IV.C THROUGH F OF THE WATER RIGHTS COMPACT AMONG THE CONFEDERATED SALISH AND KOOTENAI TRIBES, THE STATE OF MONTANA, AND THE UNITED STATES OF AMERICA,

THE MAP DATA SOURCE FOR PLACE OF USE AND POINT OF DIVERSION FOR THIS WATER RIGHT ARE CONTAINED IN A GIS DATABASE FILE ENTITLED "CSKT-MT WATER RIGHTS COMPACT." THIS FILE MAY BE DOWNLOADED FROM THE MONTANA STATE LIBRARY (NRIS.MT.GOV) OR OBTAINED IN HARDCOPY FORM FROM THE OFFICE OF THE ENGINEER OF THE FLATHEAD RESERVATION WATER MANAGEMENT BOARD.

Page 2 of 2

Remarks:

THIS WATER RIGHT HAS NO ARTIFICIAL MEANS OF DIVERSION OR CONTROL OF WATER THAT CAN BE USED TO CONTROL, MANIPULATE OR OTHERWISE AFFECT THE QUANTITY OF WATER AVAILABLE TO SATISFY THIS RIGHT; HOWEVER, IMPLEMENTATION OF THIS WATER RIGHT PURSUANT TO ARTICLE IV.C THROUGH F OF COMPACT MAY REQUIRE ARTIFICIAL MEANS OF DIVERSION OR CONTROL.

SEE 30052785 MAP EXHIBIT(S) 1.

THIS IS A NONCONSUMPTIVE INSTREAM FLOW WATER RIGHT; THE PURPOSE AND INSTREAM PLACE OF USE CANNOT BE CHANGED.

Page 1 of 2

STATE OF MONTANA DEPARTMENT OF NATURAL RESOURCES AND CONSERVATION

1424 9TH AVENUE P.O.BOX 201601 HELENA, MONTANA 59620-1601

GENERAL ABSTRACT

Water Right Number: 76L 30052786 COMPACT

Version: 1 -- ORIGINAL RIGHT

Version Status:

Owners: USA (DEPT OF INTERIOR BUREAU OF INDIAN AFF)

IN TRUST FOR CONFEDERATED SALISH & KOOTENAL

TRIBES

OF MONTANA

911 NE 11TH AVENUE PORTLAND, OR 97232-4169

ALL COMMUNICATION SHALL BE COPIED TO THE CSKT TRIBAL CHAIRMAN AS THE

BENEFICIAL OWNER AT PO BOX 278, PABLO, MT 59855-0278.

Priority Date: TIME IMMEMORIAL
Purpose (use): FISH AND WILDLIFE

Maximum Flow Rate: 48.00 CFS

THE MEASUREMENT POINT FOR THIS WATER RIGHT SHALL BE WITHIN THE EAST FORK OF FINLEY CREEK, BELOW THE JOCKO N CANAL FIIP DIVERSION (SESW SEC 32 T16N R19W) (LAT 47° 5' 42.60" N LONG 114° 1' 57.02" W).

Maximum Volume:

Source Name: FINLEY CREEK, EAST FORK

Source Type: SURFACE WATER

Point of Diversion and Means of Diversion:

IDGovt LotQtr SecSecTwpRgeCounty1SESW3216N19WMISSOULA

Period of Diversion: JANUARY 1 TO JANUARY 31 Flow Rate: 4.00 CFS

FEBRUARY 1 TO FEBRUARY 28 Flow Rate: 3.00 CFS MARCH 1 TO MARCH 31 Flow Rate: 4.00 CFS APRIL 1 TO APRIL 30 13.00 CFS Flow Rate: MAY 1 TO MAY 31 Flow Rate: 39.00 CFS JUNE 1 TO JUNE 30 Flow Rate: 48.00 CFS JULY 1 TO JULY 31 Flow Rate: 14.00 CFS **AUGUST 1 TO AUGUST 31** Flow Rate: 5.00 CFS SEPTEMBER 1 TO SEPTEMBER 30 Flow Rate: 4.00 CFS OCTOBER 1 TO OCTOBER 31 Flow Rate: 5.00 CFS **NOVEMBER 1 TO NOVEMBER 30** Flow Rate: 4.00 CFS **DECEMBER 1 TO DECEMBER 31** Flow Rate: 3.00 CFS

Diversion Means: INSTREAM **Diversion Type:** PRIMARY

THE POINT OF DIVERSION IS THE ADMINISTRATION POINT.

Period of Use: JANUARY 1 to DECEMBER 31

Place of Use:

ΙD Acres Govt Lot **Otr Sec** Twp Rge County <u>Sec</u> 1 31 16N 19W **MISSOULA** 2 19W **MISSOULA** 32 16N

Remarks:

THIS WATER RIGHT SHALL BE ADMINISTERED IN ACCORDANCE WITH ARTICLE IV.C THROUGH F OF THE WATER RIGHTS COMPACT AMONG THE CONFEDERATED SALISH AND KOOTENAI TRIBES, THE STATE OF MONTANA, AND THE UNITED STATES OF AMERICA,

THE MAP DATA SOURCE FOR PLACE OF USE AND POINT OF DIVERSION FOR THIS WATER RIGHT ARE CONTAINED IN A GIS DATABASE FILE ENTITLED "CSKT-MT WATER RIGHTS COMPACT." THIS FILE MAY BE DOWNLOADED FROM THE MONTANA STATE LIBRARY (NRIS.MT.GOV) OR OBTAINED IN HARDCOPY FORM FROM THE OFFICE OF THE ENGINEER OF THE FLATHEAD RESERVATION WATER MANAGEMENT BOARD.

Page 2 of 2

Remarks:

THIS WATER RIGHT HAS NO ARTIFICIAL MEANS OF DIVERSION OR CONTROL OF WATER THAT CAN BE USED TO CONTROL, MANIPULATE OR OTHERWISE AFFECT THE QUANTITY OF WATER AVAILABLE TO SATISFY THIS RIGHT; HOWEVER, IMPLEMENTATION OF THIS WATER RIGHT PURSUANT TO ARTICLE IV.C THROUGH F OF COMPACT MAY REQUIRE ARTIFICIAL MEANS OF DIVERSION OR CONTROL.

THIS IS A NONCONSUMPTIVE INSTREAM FLOW WATER RIGHT; THE PURPOSE AND INSTREAM PLACE OF USE CANNOT BE CHANGED.

SEE 30052786 MAP EXHIBIT(S) 1.

V1.2022_0309 APPENDIX 11 Page 1 of 2

STATE OF MONTANA
DEPARTMENT OF NATURAL RESOURCES AND CONSERVATION

1424 9TH AVENUE P.O.BOX 201601 HELENA, MONTANA 59620-1601

GENERAL ABSTRACT

Water Right Number: 76L 30052787 COMPACT

Version: 1 -- ORIGINAL RIGHT

Version Status:

Owners: USA (DEPT OF INTERIOR BUREAU OF INDIAN AFF)

IN TRUST FOR CONFEDERATED SALISH & KOOTENAI

TRIBES

OF MONTANA

911 NE 11TH AVENUE PORTLAND, OR 97232-4169

ALL COMMUNICATION SHALL BE COPIED TO THE CSKT TRIBAL CHAIRMAN AS THE

BENEFICIAL OWNER AT PO BOX 278, PABLO, MT 59855-0278.

Priority Date: TIME IMMEMORIAL
Purpose (use): FISH AND WILDLIFE

Maximum Flow Rate: 6.70 CFS

THE MEASUREMENT POINT FOR THIS WATER RIGHT SHALL BE WITHIN SCHLEY CREEK, BELOW THE DONEY DITCH FIIP DIVERSION (NENE SEC 6

T15N R19W) (LAT 47° 5' 35.57" N LONG 114° 2' 32.66" W).

Maximum Volume:

Source Name: SCHLEY CREEK

Source Type: SURFACE WATER

Point of Diversion and Means of Diversion:

<u>ID</u> <u>Govt Lot</u> <u>Qtr Sec</u> <u>Sec</u> <u>Twp</u> <u>Rge</u> <u>County</u> 1 NENE 6 15N 19W MISSOULA

Period of Diversion: JANUARY 1 TO JANUARY 31 Flow Rate: 0.50 CFS

FEBRUARY 1 TO FEBRUARY 28 Flow Rate: 0.40 CFS MARCH 1 TO MARCH 31 Flow Rate: 0.50 CFS APRIL 1 TO APRIL 30 1.70 CFS Flow Rate: MAY 1 TO MAY 31 Flow Rate: 5.20 CFS JUNE 1 TO JUNE 30 Flow Rate: 6.70 CFS JULY 1 TO JULY 31 Flow Rate: 2.50 CFS **AUGUST 1 TO AUGUST 31** Flow Rate: 1.10 CFS SEPTEMBER 1 TO SEPTEMBER 30 Flow Rate: 0.70 CFS OCTOBER 1 TO OCTOBER 31 Flow Rate: 0.70 CFS **NOVEMBER 1 TO NOVEMBER 30** Flow Rate: 0.60 CFS **DECEMBER 1 TO DECEMBER 31** Flow Rate: 0.40 CFS

Diversion Means: INSTREAM **Diversion Type:** PRIMARY

THE POINT OF DIVERSION IS THE ADMINISTRATION POINT.

Period of Use: JANUARY 1 to DECEMBER 31

Place of Use:

ΙD Acres Govt Lot **Otr Sec** <u>Sec</u> Rge County Twp 1 5 15N 19W **MISSOULA** 2 15N 19W **MISSOULA** 6

Remarks:

THIS WATER RIGHT SHALL BE ADMINISTERED IN ACCORDANCE WITH ARTICLE IV.C THROUGH F OF THE WATER RIGHTS COMPACT AMONG THE CONFEDERATED SALISH AND KOOTENAI TRIBES, THE STATE OF MONTANA, AND THE UNITED STATES OF AMERICA,

THE MAP DATA SOURCE FOR PLACE OF USE AND POINT OF DIVERSION FOR THIS WATER RIGHT ARE CONTAINED IN A GIS DATABASE FILE ENTITLED "CSKT-MT WATER RIGHTS COMPACT." THIS FILE MAY BE DOWNLOADED FROM THE MONTANA STATE LIBRARY (NRIS.MT.GOV) OR OBTAINED IN HARDCOPY FORM FROM THE OFFICE OF THE ENGINEER OF THE FLATHEAD RESERVATION WATER MANAGEMENT BOARD.

Page 2 of 2

Remarks:

THIS IS A NONCONSUMPTIVE INSTREAM FLOW WATER RIGHT; THE PURPOSE AND INSTREAM PLACE OF USE CANNOT BE CHANGED.

THIS WATER RIGHT HAS NO ARTIFICIAL MEANS OF DIVERSION OR CONTROL OF WATER THAT CAN BE USED TO CONTROL, MANIPULATE OR OTHERWISE AFFECT THE QUANTITY OF WATER AVAILABLE TO SATISFY THIS RIGHT; HOWEVER, IMPLEMENTATION OF THIS WATER RIGHT PURSUANT TO ARTICLE IV.C THROUGH F OF COMPACT MAY REQUIRE ARTIFICIAL MEANS OF DIVERSION OR CONTROL.

SEE 30052787 MAP EXHIBIT(S) 1.

76L 30052788 Category: INSTREAM - FIIP SITES

V1.2022_0309 **APPENDIX 11** Page 1 of 2

STATE OF MONTANA DEPARTMENT OF NATURAL RESOURCES AND CONSERVATION

1424 9TH AVENUE P.O.BOX 201601 HELENA, MONTANA 59620-1601

GENERAL ABSTRACT

Water Right Number: 76L 30052788 COMPACT

Version: 1 -- ORIGINAL RIGHT

Version Status:

USA (DEPT OF INTERIOR BUREAU OF INDIAN AFF) **Owners:**

IN TRUST FOR CONFEDERATED SALISH & KOOTENAI

TRIBES

OF MONTANA

911 NE 11TH AVENUE PORTLAND, OR 97232-4169

ALL COMMUNICATION SHALL BE COPIED TO THE CSKT TRIBAL CHAIRMAN AS THE

BENEFICIAL OWNER AT PO BOX 278, PABLO, MT 59855-0278.

Priority Date: TIME IMMEMORIAL Purpose (use): FISH AND WILDLIFE

Maximum Flow Rate: 156.00 CFS

> THE MEASUREMENT POINT FOR THIS WATER RIGHT SHALL BE WITHIN FINLEY CREEK, BELOW THE JOCKO E CANAL FIIP DIVERSION (NWNW SEC 2 T16N

R20W) (LAT 47° 10' 43.77" N LONG 114° 6' 3.82" W).

Maximum Volume:

Source Name: FINLEY CREEK

> **Source Type:** SURFACE WATER

> > THE SOURCE IS A TRIBUTARY OF JOCKO RIVER.

Point of Diversion and Means of Diversion:

ID **Govt Lot** Qtr Sec Sec <u>Twp</u> Rge County 1 **NWNW** 16N 20W LAKE

Period of Diversion: JANUARY 1 TO JANUARY 31 Flow Rate: 15.00 CFS FEBRUARY 1 TO FEBRUARY 28 15.00 CFS Flow Rate: MARCH 1 TO MARCH 31 Flow Rate: 16.00 CFS APRIL 1 TO APRIL 30 Flow Rate: 60.00 CFS MAY 1 TO MAY 31 Flow Rate: 128.00 CFS JUNE 1 TO JUNE 30 Flow Rate: 156.00 CFS JULY 1 TO JULY 31 Flow Rate: 37.00 CFS AUGUST 1 TO AUGUST 31 Flow Rate: 18.00 CFS SEPTEMBER 1 TO SEPTEMBER 30 Flow Rate: 22.00 CFS OCTOBER 1 TO OCTOBER 31 Flow Rate: 24.00 CFS **NOVEMBER 1 TO NOVEMBER 30** Flow Rate: 21.00 CFS **DECEMBER 1 TO DECEMBER 31** Flow Rate: 16.00 CFS

Diversion Means: INSTREAM **Diversion Type: PRIMARY**

THE POINT OF DIVERSION IS THE ADMINISTRATION POINT.

Period of Use: JANUARY 1 to DECEMBER 31

Place of Use:

<u>ID</u>	Acres Govt Lo	t Qtr Sec	<u>Sec</u>	<u>Twp</u>	<u>Rge</u>	County
1			19	16N	19W	MISSOULA
2			30	16N	19W	MISSOULA
3			31	16N	19W	MISSOULA
4			2	16N	20W	LAKE
5			11	16N	20W	LAKE
6			13	16N	20W	LAKE
7			14	16N	20W	LAKE
8			24	16N	20W	LAKE
9			24	16N	20W	MISSOULA

Remarks:

Page 2 of 2

Remarks:

THIS WATER RIGHT SHALL BE ADMINISTERED IN ACCORDANCE WITH ARTICLE IV.C THROUGH F OF THE WATER RIGHTS COMPACT AMONG THE CONFEDERATED SALISH AND KOOTENAI TRIBES, THE STATE OF MONTANA, AND THE UNITED STATES OF AMERICA,

THE MAP DATA SOURCE FOR PLACE OF USE AND POINT OF DIVERSION FOR THIS WATER RIGHT ARE CONTAINED IN A GIS DATABASE FILE ENTITLED "CSKT-MT WATER RIGHTS COMPACT." THIS FILE MAY BE DOWNLOADED FROM THE MONTANA STATE LIBRARY (NRIS.MT.GOV) OR OBTAINED IN HARDCOPY FORM FROM THE OFFICE OF THE ENGINEER OF THE FLATHEAD RESERVATION WATER MANAGEMENT BOARD.

THIS IS A NONCONSUMPTIVE INSTREAM FLOW WATER RIGHT; THE PURPOSE AND INSTREAM PLACE OF USE CANNOT BE CHANGED.

SEE 30052788 MAP EXHIBIT(S) 1.

THIS WATER RIGHT HAS NO ARTIFICIAL MEANS OF DIVERSION OR CONTROL OF WATER THAT CAN BE USED TO CONTROL, MANIPULATE OR OTHERWISE AFFECT THE QUANTITY OF WATER AVAILABLE TO SATISFY THIS RIGHT; HOWEVER, IMPLEMENTATION OF THIS WATER RIGHT PURSUANT TO ARTICLE IV.C THROUGH F OF COMPACT MAY REQUIRE ARTIFICIAL MEANS OF DIVERSION OR CONTROL.

Category: INSTREAM - FIIP SITES

V1.2022_0309 APPENDIX 11 Page 1 of 2

STATE OF MONTANA DEPARTMENT OF NATURAL RESOURCES AND CONSERVATION

1424 9TH AVENUE P.O.BOX 201601 HELENA, MONTANA 59620-1601

GENERAL ABSTRACT

Water Right Number: 76L 30052789 COMPACT

Version: 1 -- ORIGINAL RIGHT

Version Status:

Owners: USA (DEPT OF INTERIOR BUREAU OF INDIAN AFF)

IN TRUST FOR CONFEDERATED SALISH & KOOTENAI

TRIBES

OF MONTANA

911 NE 11TH AVENUE PORTLAND, OR 97232-4169

ALL COMMUNICATION SHALL BE COPIED TO THE CSKT TRIBAL CHAIRMAN AS THE

BENEFICIAL OWNER AT PO BOX 278, PABLO, MT 59855-0278.

Priority Date: TIME IMMEMORIAL
Purpose (use): FISH AND WILDLIFE

Maximum Flow Rate: 983.00 CFS

THE MEASUREMENT POINT FOR THIS WATER RIGHT SHALL BE WITHIN JOCKO RIVER, BELOW THE LOWER JOCKO S CANAL FIIP DIVERSION (NENE SEC 2

T16N R20W) (LAT 47° 10' 53.26" N LONG 114° 6' 9.96" W).

Maximum Volume:

Source Name: JOCKO RIVER

Source Type: SURFACE WATER

Point of Diversion and Means of Diversion:

<u>ID</u>	Govt Lot	Qtr Sec	<u>Sec</u>	<u>Twp</u>	Rge	County
1		NENE	2	16N	20W	LAKE

Period of Diversion: JANUARY 1 TO JANUARY 31 98.00 CFS Flow Rate: FEBRUARY 1 TO FEBRUARY 28 Flow Rate: 92.00 CFS MARCH 1 TO MARCH 31 Flow Rate: 108.00 CFS APRIL 1 TO APRIL 30 Flow Rate: 253.00 CFS MAY 1 TO MAY 31 Flow Rate: 686.00 CFS JUNE 1 TO JUNE 30 Flow Rate: 983.00 CFS JULY 1 TO JULY 31 Flow Rate: 324.00 CFS **AUGUST 1 TO AUGUST 31** Flow Rate: 134.00 CFS SEPTEMBER 1 TO SEPTEMBER 30 Flow Rate: 165.00 CFS OCTOBER 1 TO OCTOBER 31 Flow Rate: 176.00 CFS **NOVEMBER 1 TO NOVEMBER 30** Flow Rate: 141.00 CFS **DECEMBER 1 TO DECEMBER 31** Flow Rate: 98.00 CFS

Diversion Means: INSTREAM **Diversion Type:** PRIMARY

THE POINT OF DIVERSION IS THE ADMINISTRATION POINT.

Period of Use: JANUARY 1 to DECEMBER 31

Place of Use:

$\underline{\mathbf{ID}}$	Acres	Govt Lot	Qtr Sec	<u>Sec</u>	<u>Twp</u>	<u>Rge</u>	County
1				2	16N	20W	LAKE
2				8	17N	20W	LAKE
3				16	17N	20W	LAKE
4				17	17N	20W	LAKE
5				21	17N	20W	LAKE
6				22	17N	20W	LAKE
7				27	17N	20W	LAKE
8				34	17N	20W	LAKE
9				35	17N	20W	LAKE

Remarks

THIS WATER RIGHT SHALL BE ADMINISTERED IN ACCORDANCE WITH ARTICLE IV.C THROUGH F OF THE WATER RIGHTS COMPACT AMONG THE CONFEDERATED SALISH AND KOOTENAI TRIBES, THE STATE OF MONTANA, AND THE UNITED STATES OF AMERICA,

Page 2 of 2

Remarks:

THE MAP DATA SOURCE FOR PLACE OF USE AND POINT OF DIVERSION FOR THIS WATER RIGHT ARE CONTAINED IN A GIS DATABASE FILE ENTITLED "CSKT-MT WATER RIGHTS COMPACT." THIS FILE MAY BE DOWNLOADED FROM THE MONTANA STATE LIBRARY (NRIS.MT.GOV) OR OBTAINED IN HARDCOPY FORM FROM THE OFFICE OF THE ENGINEER OF THE FLATHEAD RESERVATION WATER MANAGEMENT BOARD.

SEE 30052789 MAP EXHIBIT(S) 1.

THIS WATER RIGHT HAS NO ARTIFICIAL MEANS OF DIVERSION OR CONTROL OF WATER THAT CAN BE USED TO CONTROL, MANIPULATE OR OTHERWISE AFFECT THE QUANTITY OF WATER AVAILABLE TO SATISFY THIS RIGHT; HOWEVER, IMPLEMENTATION OF THIS WATER RIGHT PURSUANT TO ARTICLE IV.C THROUGH F OF COMPACT MAY REQUIRE ARTIFICIAL MEANS OF DIVERSION OR CONTROL.

THIS IS A NONCONSUMPTIVE INSTREAM FLOW WATER RIGHT; THE PURPOSE AND INSTREAM PLACE OF USE CANNOT BE CHANGED.

V1.2022_0309 Category: INSTREAM - FIIP SITES **APPENDIX 11** Page 1 of 2

> STATE OF MONTANA DEPARTMENT OF NATURAL RESOURCES AND CONSERVATION

> > 1424 9TH AVENUE P.O.BOX 201601 HELENA, MONTANA 59620-1601

GENERAL ABSTRACT

Water Right Number: 76L 30052790 COMPACT

Version: 1 -- ORIGINAL RIGHT

Version Status:

USA (DEPT OF INTERIOR BUREAU OF INDIAN AFF) **Owners:**

IN TRUST FOR CONFEDERATED SALISH & KOOTENAI

TRIBES

OF MONTANA

911 NE 11TH AVENUE PORTLAND, OR 97232-4169

ALL COMMUNICATION SHALL BE COPIED TO THE CSKT TRIBAL CHAIRMAN AS THE

BENEFICIAL OWNER AT PO BOX 278, PABLO, MT 59855-0278.

Priority Date: TIME IMMEMORIAL Purpose (use): FISH AND WILDLIFE

Maximum Flow Rate: 1,075.00 CFS

> THE MEASUREMENT POINT FOR THIS WATER RIGHT SHALL BE WITHIN JOCKO RIVER, BELOW THE LOWER JOCKO J CANAL FIIP DIVERSION (SENW SEC 31

T18N R20W) (LAT 47° 16' 45.01" N LONG 114° 11' 35.74" W).

Maximum Volume:

Source Name: JOCKO RIVER

> **Source Type:** SURFACE WATER

Point of Diversion and Means of Diversion:

<u>ID</u> **Govt Lot** Qtr Sec Sec Twp Rge County 1 SENW 18N 20W 31 LAKE

Period of Diversion: JANUARY 1 TO JANUARY 31 133.00 CFS Flow Rate: FEBRUARY 1 TO FEBRUARY 28 Flow Rate: 127.00 CFS MARCH 1 TO MARCH 31 Flow Rate: 141.00 CFS APRIL 1 TO APRIL 30 Flow Rate: 321.00 CFS

MAY 1 TO MAY 31 Flow Rate: 778.00 CFS JUNE 1 TO JUNE 30 Flow Rate: 1,075.00 CFS JULY 1 TO JULY 31 Flow Rate: 395.00 CFS **AUGUST 1 TO AUGUST 31** Flow Rate: 190.00 CFS 232.00 CFS SEPTEMBER 1 TO SEPTEMBER 30 Flow Rate: OCTOBER 1 TO OCTOBER 31 Flow Rate: 241.00 CFS **NOVEMBER 1 TO NOVEMBER 30** Flow Rate: 191.00 CFS

DECEMBER 1 TO DECEMBER 31 Flow Rate: 136.00 CFS **Diversion Means: INSTREAM**

THE POINT OF DIVERSION IS THE ADMINISTRATION POINT.

Period of Use: JANUARY 1 to DECEMBER 31

PRIMARY

Place of Use:

Diversion Type:

<u>ID</u>	<u>Acres</u>	Govt Lot	<u>Qtr Sec</u>	<u>Sec</u>	<u>Twp</u>	<u>Rge</u>	County
1				5	17N	20W	LAKE
2				8	17N	20W	LAKE
3				31	18N	20W	LAKE
4				31	18N	20W	SANDERS
5				32	18N	20W	LAKE
6				17	18N	21W	SANDERS
7				20	18N	21W	SANDERS
8				21	18N	21W	SANDERS
9				22	18N	21W	SANDERS
10				25	18N	21W	SANDERS
11				26	18N	21W	SANDERS
12				27	18N	21W	SANDERS
13				36	18N	21W	SANDERS

Page 2 of 2

Remarks:

THIS WATER RIGHT SHALL BE ADMINISTERED IN ACCORDANCE WITH ARTICLE IV.C THROUGH F OF THE WATER RIGHTS COMPACT AMONG THE CONFEDERATED SALISH AND KOOTENAI TRIBES, THE STATE OF MONTANA, AND THE UNITED STATES OF AMERICA,

THE MAP DATA SOURCE FOR PLACE OF USE AND POINT OF DIVERSION FOR THIS WATER RIGHT ARE CONTAINED IN A GIS DATABASE FILE ENTITLED "CSKT-MT WATER RIGHTS COMPACT." THIS FILE MAY BE DOWNLOADED FROM THE MONTANA STATE LIBRARY (NRIS.MT.GOV) OR OBTAINED IN HARDCOPY FORM FROM THE OFFICE OF THE ENGINEER OF THE FLATHEAD RESERVATION WATER MANAGEMENT BOARD.

THIS WATER RIGHT HAS NO ARTIFICIAL MEANS OF DIVERSION OR CONTROL OF WATER THAT CAN BE USED TO CONTROL, MANIPULATE OR OTHERWISE AFFECT THE QUANTITY OF WATER AVAILABLE TO SATISFY THIS RIGHT; HOWEVER, IMPLEMENTATION OF THIS WATER RIGHT PURSUANT TO ARTICLE IV.C THROUGH F OF COMPACT MAY REQUIRE ARTIFICIAL MEANS OF DIVERSION OR CONTROL.

THIS IS A NONCONSUMPTIVE INSTREAM FLOW WATER RIGHT; THE PURPOSE AND INSTREAM PLACE OF USE CANNOT BE CHANGED.

SEE 30052790 MAP EXHIBIT(S) 1.

STATE OF MONTANA DEPARTMENT OF NATURAL RESOURCES AND CONSERVATION

1424 9TH AVENUE P.O.BOX 201601 HELENA, MONTANA 59620-1601

GENERAL ABSTRACT

Water Right Number: 76L 30052791 COMPACT

Version: 1 -- ORIGINAL RIGHT

Version Status:

Owners: USA (DEPT OF INTERIOR BUREAU OF INDIAN AFF)

IN TRUST FOR CONFEDERATED SALISH & KOOTENAI

TRIBES

OF MONTANA

911 NE 11TH AVENUE PORTLAND, OR 97232-4169

ALL COMMUNICATION SHALL BE COPIED TO THE CSKT TRIBAL CHAIRMAN AS THE

BENEFICIAL OWNER AT PO BOX 278, PABLO, MT 59855-0278.

Priority Date: TIME IMMEMORIAL
Purpose (use): FISH AND WILDLIFE

Maximum Flow Rate: 106.00 CFS

THE MEASUREMENT POINT FOR THIS WATER RIGHT SHALL BE WITHIN REVAIS CREEK, BELOW THE REVAIS R CANAL FIIP DIVERSION (SESW SEC 15 T18N

R22W) (LAT 47° 18' 45.97" N LONG 114° 23' 2.42" W).

Maximum Volume:

Source Name: REVAIS CREEK

Source Type: SURFACE WATER

Point of Diversion and Means of Diversion:

<u>ID</u>	Govt Lot	Qtr Sec	<u>Sec</u>	Twp	Rge	County
1		SESW	15	18N	22W	SANDERS

Period of Diversion: JANUARY 1 TO JANUARY 31 8.00 CFS Flow Rate: FEBRUARY 1 TO FEBRUARY 28 Flow Rate: 10.00 CFS MARCH 1 TO MARCH 31 Flow Rate: 12.00 CFS APRIL 1 TO APRIL 30 Flow Rate: 38.00 CFS MAY 1 TO MAY 31 Flow Rate: 97.00 CFS JUNE 1 TO JUNE 30 Flow Rate: 106.00 CFS JULY 1 TO JULY 31 Flow Rate: 12.00 CFS **AUGUST 1 TO AUGUST 31** Flow Rate: 3.00 CFS SEPTEMBER 1 TO SEPTEMBER 30 Flow Rate: 3.00 CFS OCTOBER 1 TO OCTOBER 31 Flow Rate: 6.00 CFS **NOVEMBER 1 TO NOVEMBER 30** Flow Rate: 6.00 CFS **DECEMBER 1 TO DECEMBER 31** Flow Rate: 5.00 CFS

Diversion Means: INSTREAM **Diversion Type:** PRIMARY

THE POINT OF DIVERSION IS THE ADMINISTRATION POINT.

Period of Use: JANUARY 1 to DECEMBER 31

Place of Use:

$\overline{\mathbf{D}}$	Acres Govt Lo	<u>t Qtr Sec Sec</u>	<u>Twp</u>	<u>Rge</u>	County
1		10	18N	22W	SANDERS
2		15	18N	22W	SANDERS
3		22	18N	22W	SANDERS

Remarks:

THIS WATER RIGHT SHALL BE ADMINISTERED IN ACCORDANCE WITH ARTICLE IV.C THROUGH F OF THE WATER RIGHTS COMPACT AMONG THE CONFEDERATED SALISH AND KOOTENAI TRIBES, THE STATE OF MONTANA, AND THE UNITED STATES OF AMERICA,

THE MAP DATA SOURCE FOR PLACE OF USE AND POINT OF DIVERSION FOR THIS WATER RIGHT ARE CONTAINED IN A GIS DATABASE FILE ENTITLED "CSKT-MT WATER RIGHTS COMPACT." THIS FILE MAY BE DOWNLOADED FROM THE MONTANA STATE LIBRARY (NRIS.MT.GOV) OR OBTAINED IN HARDCOPY FORM FROM THE OFFICE OF THE ENGINEER OF THE FLATHEAD RESERVATION WATER MANAGEMENT BOARD.

Page 2 of 2

Remarks:

THIS IS A NONCONSUMPTIVE INSTREAM FLOW WATER RIGHT; THE PURPOSE AND INSTREAM PLACE OF USE CANNOT BE CHANGED.

SEE 30052791 MAP EXHIBIT(S) 1.

THIS WATER RIGHT HAS NO ARTIFICIAL MEANS OF DIVERSION OR CONTROL OF WATER THAT CAN BE USED TO CONTROL, MANIPULATE OR OTHERWISE AFFECT THE QUANTITY OF WATER AVAILABLE TO SATISFY THIS RIGHT; HOWEVER, IMPLEMENTATION OF THIS WATER RIGHT PURSUANT TO ARTICLE IV.C THROUGH F OF COMPACT MAY REQUIRE ARTIFICIAL MEANS OF DIVERSION OR CONTROL.

Category: INSTREAM - FIIP SITES

V1.2022_0309 APPENDIX 11 Page 1 of 2

STATE OF MONTANA

DEPARTMENT OF NATURAL RESOURCES AND CONSERVATION

1424 9TH AVENUE P.O.BOX 201601 HELENA, MONTANA 59620-1601

GENERAL ABSTRACT

Water Right Number: 76L 30052792 COMPACT

Version: 1 -- ORIGINAL RIGHT

Version Status:

Owners: USA (DEPT OF INTERIOR BUREAU OF INDIAN AFF)

IN TRUST FOR CONFEDERATED SALISH & KOOTENAI

TRIBES

OF MONTANA

911 NE 11TH AVENUE PORTLAND, OR 97232-4169

ALL COMMUNICATION SHALL BE COPIED TO THE CSKT TRIBAL CHAIRMAN AS THE

BENEFICIAL OWNER AT PO BOX 278, PABLO, MT 59855-0278.

Priority Date: TIME IMMEMORIAL
Purpose (use): FISH AND WILDLIFE

Maximum Flow Rate: 200.00 CFS

THE MEASUREMENT POINT FOR THIS WATER RIGHT SHALL BE WITHIN MISSION CREEK, BELOW THE PABLO FEEDER CANAL FIIP DIVERSION (SWSE

SEC 16 T18N R19W) (LAT 47° 18' 45.90" N LONG 114° 1' 17.60" W).

Maximum Volume:

Source Name: MISSION CREEK

Source Type: SURFACE WATER

Point of Diversion and Means of Diversion:

IDGovt LotQtr SecSecTwpRgeCounty1SWSE1618N19WLAKE

Period of Diversion: JANUARY 1 TO JANUARY 31 Flow Rate: 24.00 CFS
FEBRUARY 1 TO FEBRUARY 28 Flow Rate: 15.00 CFS

MARCH 1 TO MARCH 31 Flow Rate: 15.00 CFS APRIL 1 TO APRIL 30 Flow Rate: 22.00 CFS MAY 1 TO MAY 31 Flow Rate: 101.00 CFS JUNE 1 TO JUNE 30 Flow Rate: 200.00 CFS JULY 1 TO JULY 31 Flow Rate: 191.00 CFS **AUGUST 1 TO AUGUST 31** Flow Rate: 136.00 CFS SEPTEMBER 1 TO SEPTEMBER 30 Flow Rate: 138.00 CFS OCTOBER 1 TO OCTOBER 31 Flow Rate: 119.00 CFS **NOVEMBER 1 TO NOVEMBER 30** Flow Rate: 48.00 CFS

DECEMBER 1 TO DECEMBER 31 Flow Rate: 24.00 CFS

Diversion Means: INSTREAM

Diversion Type: PRIMARY

THE POINT OF DIVERSION IS THE ADMINISTRATION POINT.

Period of Use: JANUARY 1 to DECEMBER 31

Place of Use:

<u>ID</u>	Acres	Govt Lot	Qtr Sec	<u>Sec</u>	<u>Twp</u>	Rge	County
1				16	18N	19W	LAKE
2				19	18N	19W	LAKE
3				20	18N	19W	LAKE
4				21	18N	19W	LAKE
5				24	18N	20W	LAKE

Remarks:

THIS WATER RIGHT SHALL BE ADMINISTERED IN ACCORDANCE WITH ARTICLE IV.C THROUGH F OF THE WATER RIGHTS COMPACT AMONG THE CONFEDERATED SALISH AND KOOTENAI TRIBES, THE STATE OF MONTANA, AND THE UNITED STATES OF AMERICA,

Page 2 of 2

Remarks:

THE MAP DATA SOURCE FOR PLACE OF USE AND POINT OF DIVERSION FOR THIS WATER RIGHT ARE CONTAINED IN A GIS DATABASE FILE ENTITLED "CSKT-MT WATER RIGHTS COMPACT." THIS FILE MAY BE DOWNLOADED FROM THE MONTANA STATE LIBRARY (NRIS.MT.GOV) OR OBTAINED IN HARDCOPY FORM FROM THE OFFICE OF THE ENGINEER OF THE FLATHEAD RESERVATION WATER MANAGEMENT BOARD.

SEE 30052792 MAP EXHIBIT(S) 1.

THIS IS A NONCONSUMPTIVE INSTREAM FLOW WATER RIGHT; THE PURPOSE AND INSTREAM PLACE OF USE CANNOT BE CHANGED.

THIS WATER RIGHT HAS NO ARTIFICIAL MEANS OF DIVERSION OR CONTROL OF WATER THAT CAN BE USED TO CONTROL, MANIPULATE OR OTHERWISE AFFECT THE QUANTITY OF WATER AVAILABLE TO SATISFY THIS RIGHT; HOWEVER, IMPLEMENTATION OF THIS WATER RIGHT PURSUANT TO ARTICLE IV.C THROUGH F OF COMPACT MAY REQUIRE ARTIFICIAL MEANS OF DIVERSION OR CONTROL.

STATE OF MONTANA
DEPARTMENT OF NATURAL RESOURCES AND CONSERVATION

1424 9TH AVENUE P.O.BOX 201601 HELENA, MONTANA 59620-1601

GENERAL ABSTRACT

Water Right Number: 76L 30052793 COMPACT

Version: 1 -- ORIGINAL RIGHT

Version Status:

Owners: USA (DEPT OF INTERIOR BUREAU OF INDIAN AFF)

IN TRUST FOR CONFEDERATED SALISH & KOOTENAI

TRIBES

OF MONTANA

911 NE 11TH AVENUE PORTLAND, OR 97232-4169

ALL COMMUNICATION SHALL BE COPIED TO THE CSKT TRIBAL CHAIRMAN AS THE

BENEFICIAL OWNER AT PO BOX 278, PABLO, MT 59855-0278.

Priority Date: TIME IMMEMORIAL
Purpose (use): FISH AND WILDLIFE

Maximum Flow Rate: 269.00 CFS

THE MEASUREMENT POINT FOR THIS WATER RIGHT SHALL BE WITHIN POST CREEK, BELOW THE PABLO FEEDER CANAL FIIP DIVERSION (SENE SEC 4

T19N R19W) (LAT 47° 26' 7.38" N LONG 114° 0' 53.08" W).

Maximum Volume:

Source Name: POST CREEK

Source Type: SURFACE WATER

Point of Diversion and Means of Diversion:

IDGovt LotQtr SecSecTwpRgeCounty1SENE419N19WLAKE

Period of Diversion: JANUARY 1 TO JANUARY 31 Flow Rate: 35.00 CFS

FEBRUARY 1 TO FEBRUARY 28 Flow Rate: 23.00 CFS MARCH 1 TO MARCH 31 Flow Rate: 33.00 CFS APRIL 1 TO APRIL 30 48.00 CFS Flow Rate: MAY 1 TO MAY 31 Flow Rate: 96.00 CFS JUNE 1 TO JUNE 30 Flow Rate: 160.00 CFS JULY 1 TO JULY 31 Flow Rate: 269.00 CFS **AUGUST 1 TO AUGUST 31** Flow Rate: 155.00 CFS SEPTEMBER 1 TO SEPTEMBER 30 Flow Rate: 106.00 CFS OCTOBER 1 TO OCTOBER 31 Flow Rate: 46.00 CFS **NOVEMBER 1 TO NOVEMBER 30** Flow Rate: 38.00 CFS **DECEMBER 1 TO DECEMBER 31** Flow Rate: 28.00 CFS

Diversion Means: INSTREAM **Diversion Type:** PRIMARY

THE POINT OF DIVERSION IS THE ADMINISTRATION POINT.

Period of Use: JANUARY 1 to DECEMBER 31

Place of Use:

<u>ID</u>	Acres Govt I	Lot Qtr Sec	<u>Sec</u>	<u>Twp</u>	Rge	County
1			3	19N	19W	LAKE
2			4	19N	19W	LAKE
3			10	19N	19W	LAKE

Remarks:

THIS WATER RIGHT SHALL BE ADMINISTERED IN ACCORDANCE WITH ARTICLE IV.C THROUGH F OF THE WATER RIGHTS COMPACT AMONG THE CONFEDERATED SALISH AND KOOTENAI TRIBES, THE STATE OF MONTANA, AND THE UNITED STATES OF AMERICA,

THE MAP DATA SOURCE FOR PLACE OF USE AND POINT OF DIVERSION FOR THIS WATER RIGHT ARE CONTAINED IN A GIS DATABASE FILE ENTITLED "CSKT-MT WATER RIGHTS COMPACT." THIS FILE MAY BE DOWNLOADED FROM THE MONTANA STATE LIBRARY (NRIS.MT.GOV) OR OBTAINED IN HARDCOPY FORM FROM THE OFFICE OF THE ENGINEER OF THE FLATHEAD RESERVATION WATER MANAGEMENT BOARD.

Page 2 of 2

Remarks:

THIS WATER RIGHT HAS NO ARTIFICIAL MEANS OF DIVERSION OR CONTROL OF WATER THAT CAN BE USED TO CONTROL, MANIPULATE OR OTHERWISE AFFECT THE QUANTITY OF WATER AVAILABLE TO SATISFY THIS RIGHT; HOWEVER, IMPLEMENTATION OF THIS WATER RIGHT PURSUANT TO ARTICLE IV.C THROUGH F OF COMPACT MAY REQUIRE ARTIFICIAL MEANS OF DIVERSION OR CONTROL.

SEE 30052793 MAP EXHIBIT(S) 1.

THIS IS A NONCONSUMPTIVE INSTREAM FLOW WATER RIGHT; THE PURPOSE AND INSTREAM PLACE OF USE CANNOT BE CHANGED.

V1.2022_0309 APPENDIX 11 Page 1 of 2

STATE OF MONTANA
DEPARTMENT OF NATURAL RESOURCES AND CONSERVATION

1424 9TH AVENUE P.O.BOX 201601 HELENA, MONTANA 59620-1601

GENERAL ABSTRACT

Water Right Number: 76L 30052794 COMPACT

Version: 1 -- ORIGINAL RIGHT

Version Status:

Owners: USA (DEPT OF INTERIOR BUREAU OF INDIAN AFF)

IN TRUST FOR CONFEDERATED SALISH & KOOTENAI

TRIBES

OF MONTANA

911 NE 11TH AVENUE PORTLAND, OR 97232-4169

ALL COMMUNICATION SHALL BE COPIED TO THE CSKT TRIBAL CHAIRMAN AS THE

BENEFICIAL OWNER AT PO BOX 278, PABLO, MT 59855-0278.

Priority Date: TIME IMMEMORIAL
Purpose (use): FISH AND WILDLIFE

Maximum Flow Rate: 24.00 CFS

THE MEASUREMENT POINT FOR THIS WATER RIGHT SHALL BE WITHIN MIDDLE CROW CREEK, BELOW THE PABLO FEEDER CANAL FIIP DIVERSION (NENW SEC 33 T21N R19W) (LAT 47° 32' 32.73" N LONG 114° 2' 23.75" W).

Maximum Volume:

Source Name: MIDDLE CROW CREEK
Source Type: SURFACE WATER

Point of Diversion and Means of Diversion:

<u>ID</u> <u>Govt Lot</u> <u>Qtr Sec</u> <u>Sec</u> <u>Twp</u> <u>Rge</u> <u>County</u> 1 NENW 33 21N 19W LAKE

Period of Diversion: JANUARY 1 TO JANUARY 31 Flow Rate: 3.00 CFS FEBRUARY 1 TO FEBRUARY 28 Flow Rate: 2.00 CFS MARCH 1 TO MARCH 31 Flow Rate: 3.00 CFS APRIL 1 TO APRIL 30 Flow Rate: 4.00 CFS MAY 1 TO MAY 31 Flow Rate: 13.00 CFS JUNE 1 TO JUNE 30 Flow Rate: 24.00 CFS JULY 1 TO JULY 31 Flow Rate: 15.00 CFS AUGUST 1 TO AUGUST 31 Flow Rate: 2.00 CFS SEPTEMBER 1 TO SEPTEMBER 30 Flow Rate: 2.00 CFS OCTOBER 1 TO OCTOBER 31 Flow Rate: 2.00 CFS **NOVEMBER 1 TO NOVEMBER 30** Flow Rate: 3.00 CFS

Diversion Means: INSTREAM **Diversion Type:** PRIMARY

THE POINT OF DIVERSION IS THE ADMINISTRATION POINT.

Flow Rate:

3.00 CFS

Period of Use: JANUARY 1 to DECEMBER 31

Place of Use:

<u>ID</u>	<u>Acres</u> <u>G</u>	<u> Fovt Lot</u>	<u>Qtr Sec</u>	<u>Sec</u>	<u>Twp</u>	<u>Rge</u>	County
1				5	20N	19W	LAKE
2				6	20N	19W	LAKE
3				7	20N	19W	LAKE
4				27	21N	19W	LAKE
5				28	21N	19W	LAKE
6				33	21N	19W	LAKE

DECEMBER 1 TO DECEMBER 31

Remarks:

THIS WATER RIGHT SHALL BE ADMINISTERED IN ACCORDANCE WITH ARTICLE IV.C THROUGH F OF THE WATER RIGHTS COMPACT AMONG THE CONFEDERATED SALISH AND KOOTENAI TRIBES, THE STATE OF MONTANA, AND THE UNITED STATES OF AMERICA,

Page 2 of 2

Remarks:

THE MAP DATA SOURCE FOR PLACE OF USE AND POINT OF DIVERSION FOR THIS WATER RIGHT ARE CONTAINED IN A GIS DATABASE FILE ENTITLED "CSKT-MT WATER RIGHTS COMPACT." THIS FILE MAY BE DOWNLOADED FROM THE MONTANA STATE LIBRARY (NRIS.MT.GOV) OR OBTAINED IN HARDCOPY FORM FROM THE OFFICE OF THE ENGINEER OF THE FLATHEAD RESERVATION WATER MANAGEMENT BOARD.

SEE 30052794 MAP EXHIBIT(S) 1.

THIS IS A NONCONSUMPTIVE INSTREAM FLOW WATER RIGHT; THE PURPOSE AND INSTREAM PLACE OF USE CANNOT BE CHANGED.

THIS WATER RIGHT HAS NO ARTIFICIAL MEANS OF DIVERSION OR CONTROL OF WATER THAT CAN BE USED TO CONTROL, MANIPULATE OR OTHERWISE AFFECT THE QUANTITY OF WATER AVAILABLE TO SATISFY THIS RIGHT; HOWEVER, IMPLEMENTATION OF THIS WATER RIGHT PURSUANT TO ARTICLE IV.C THROUGH F OF COMPACT MAY REQUIRE ARTIFICIAL MEANS OF DIVERSION OR CONTROL.

Category: INSTREAM - FIIP SITES

V1.2022_0309 APPENDIX 11 Page 1 of 2

STATE OF MONTANA
DEPARTMENT OF NATURAL RESOURCES AND CONSERVATION

1424 9TH AVENUE P.O.BOX 201601 HELENA, MONTANA 59620-1601

GENERAL ABSTRACT

Water Right Number: 76L 30052795 COMPACT

Version: 1 -- ORIGINAL RIGHT

Version Status:

Owners: USA (DEPT OF INTERIOR BUREAU OF INDIAN AFF)

IN TRUST FOR CONFEDERATED SALISH & KOOTENAI

TRIBES

OF MONTANA

911 NE 11TH AVENUE PORTLAND, OR 97232-4169

ALL COMMUNICATION SHALL BE COPIED TO THE CSKT TRIBAL CHAIRMAN AS THE

BENEFICIAL OWNER AT PO BOX 278, PABLO, MT 59855-0278.

Priority Date: TIME IMMEMORIAL
Purpose (use): FISH AND WILDLIFE

Maximum Flow Rate: 125.00 CFS

THE MEASUREMENT POINT FOR THIS WATER RIGHT SHALL BE WITHIN NORTH CROW CREEK, BELOW THE PABLO FEEDER CANAL FIIP DIVERSION (NWNW

SEC 28 T21N R19W) (LAT 47° 33' 29.07" N LONG 114° 2' 50.14" W).

Maximum Volume:

Source Name: NORTH CROW CREEK
Source Type: SURFACE WATER

Point of Diversion and Means of Diversion:

IDGovt LotQtr SecSecTwpRgeCounty1NWNW2821N19WLAKE

Period of Diversion: JANUARY 1 TO JANUARY 31 Flow Rate: 17.00 CFS
FEBRUARY 1 TO FEBRUARY 28 Flow Rate: 14.00 CFS

MARCH 1 TO MARCH 31 Flow Rate: 16.00 CFS APRIL 1 TO APRIL 30 Flow Rate: 23.00 CFS MAY 1 TO MAY 31 Flow Rate: 67.00 CFS JUNE 1 TO JUNE 30 Flow Rate: 125.00 CFS JULY 1 TO JULY 31 Flow Rate: 78.00 CFS **AUGUST 1 TO AUGUST 31** Flow Rate: 20.00 CFS SEPTEMBER 1 TO SEPTEMBER 30 Flow Rate: 15.00 CFS OCTOBER 1 TO OCTOBER 31 Flow Rate: 10.00 CFS **NOVEMBER 1 TO NOVEMBER 30** Flow Rate: 20.00 CFS **DECEMBER 1 TO DECEMBER 31** Flow Rate: 16.00 CFS

Diversion Means: INSTREAM **Diversion Type:** PRIMARY

THE POINT OF DIVERSION IS THE ADMINISTRATION POINT.

Period of Use: JANUARY 1 to DECEMBER 31

Place of Use:

<u>ID</u>	Acres Govt Lot	Qtr Sec	<u>Sec</u>	<u>Twp</u>	Rge	County
1			6	20N	19W	LAKE
2			7	20N	19W	LAKE
3			18	20N	19W	LAKE
4			21	21N	19W	LAKE
5			28	21N	19W	LAKE
6			29	21N	19W	LAKE
7			32	21N	19W	LAKE

Remarks:

THIS WATER RIGHT SHALL BE ADMINISTERED IN ACCORDANCE WITH ARTICLE IV.C THROUGH F OF THE WATER RIGHTS COMPACT AMONG THE CONFEDERATED SALISH AND KOOTENAI TRIBES, THE STATE OF MONTANA, AND THE UNITED STATES OF AMERICA,

Page 2 of 2

Remarks

THE MAP DATA SOURCE FOR PLACE OF USE AND POINT OF DIVERSION FOR THIS WATER RIGHT ARE CONTAINED IN A GIS DATABASE FILE ENTITLED "CSKT-MT WATER RIGHTS COMPACT." THIS FILE MAY BE DOWNLOADED FROM THE MONTANA STATE LIBRARY (NRIS.MT.GOV) OR OBTAINED IN HARDCOPY FORM FROM THE OFFICE OF THE ENGINEER OF THE FLATHEAD RESERVATION WATER MANAGEMENT BOARD.

THIS IS A NONCONSUMPTIVE INSTREAM FLOW WATER RIGHT; THE PURPOSE AND INSTREAM PLACE OF USE CANNOT BE CHANGED.

THIS WATER RIGHT HAS NO ARTIFICIAL MEANS OF DIVERSION OR CONTROL OF WATER THAT CAN BE USED TO CONTROL, MANIPULATE OR OTHERWISE AFFECT THE QUANTITY OF WATER AVAILABLE TO SATISFY THIS RIGHT; HOWEVER, IMPLEMENTATION OF THIS WATER RIGHT PURSUANT TO ARTICLE IV.C THROUGH F OF COMPACT MAY REQUIRE ARTIFICIAL MEANS OF DIVERSION OR CONTROL.

SEE 30052795 MAP EXHIBIT(S) 1.

V1.2022_0309 Category: INSTREAM - FIIP SITES **APPENDIX 11**

Page 1 of 2

STATE OF MONTANA DEPARTMENT OF NATURAL RESOURCES AND CONSERVATION

1424 9TH AVENUE P.O.BOX 201601 HELENA, MONTANA 59620-1601

GENERAL ABSTRACT

Water Right Number: 76L 30052796 COMPACT

Version: 1 -- ORIGINAL RIGHT

Version Status:

USA (DEPT OF INTERIOR BUREAU OF INDIAN AFF) **Owners:**

IN TRUST FOR CONFEDERATED SALISH & KOOTENAI

TRIBES

OF MONTANA

911 NE 11TH AVENUE PORTLAND, OR 97232-4169

ALL COMMUNICATION SHALL BE COPIED TO THE CSKT TRIBAL CHAIRMAN AS THE

BENEFICIAL OWNER AT PO BOX 278, PABLO, MT 59855-0278.

Priority Date: TIME IMMEMORIAL Purpose (use): FISH AND WILDLIFE

Maximum Flow Rate: 174.00 CFS

> THE MEASUREMENT POINT FOR THIS WATER RIGHT SHALL BE WITHIN MISSION CREEK, BELOW THE MISSION 6C CANAL FIIP DIVERSION (SESE SEC

4 T18N R20W) (LAT 47° 20' 33.36" N LONG 114° 8' 39.18" W).

Maximum Volume:

Source Name: MISSION CREEK

> **Source Type:** SURFACE WATER

Point of Diversion and Means of Diversion:

<u>ID</u> **Govt Lot** Qtr Sec Twp Rge County Sec 1 18N 20W SESE LAKE

NOVEMBER 1 TO NOVEMBER 30

DECEMBER 1 TO DECEMBER 31

Period of Diversion: JANUARY 1 TO JANUARY 31 22.00 CFS Flow Rate: FEBRUARY 1 TO FEBRUARY 28 Flow Rate: 18.00 CFS MARCH 1 TO MARCH 31 Flow Rate: 22.00 CFS APRIL 1 TO APRIL 30 Flow Rate: 24.00 CFS MAY 1 TO MAY 31 Flow Rate: 85.00 CFS JUNE 1 TO JUNE 30 Flow Rate: 174.00 CFS JULY 1 TO JULY 31 Flow Rate: 130.00 CFS AUGUST 1 TO AUGUST 31 Flow Rate: 70.00 CFS SEPTEMBER 1 TO SEPTEMBER 30 Flow Rate: 119.00 CFS OCTOBER 1 TO OCTOBER 31 Flow Rate: 92.00 CFS

Diversion Means: INSTREAM Diversion Type: PRIMARY

THE POINT OF DIVERSION IS THE ADMINISTRATION POINT.

Flow Rate:

Flow Rate:

55.00 CFS

26.00 CFS

Period of Use: JANUARY 1 to DECEMBER 31

Place of Use:

<u>ID</u>	Acres	Govt Lot	Qtr Sec	<u>Sec</u>	<u>Twp</u>	Rge	County
1				4	18N	20W	LAKE
2				5	18N	20W	LAKE
3				9	18N	20W	LAKE
4				10	18N	20W	LAKE
5				13	18N	20W	LAKE
6				14	18N	20W	LAKE
7				15	18N	20W	LAKE
8				24	18N	20W	LAKE
9				32	19N	20W	LAKE
10				33	19N	20W	LAKE

Remarks:

Page 2 of 2

Remarks:

THIS WATER RIGHT SHALL BE ADMINISTERED IN ACCORDANCE WITH ARTICLE IV.C THROUGH F OF THE WATER RIGHTS COMPACT AMONG THE CONFEDERATED SALISH AND KOOTENAI TRIBES, THE STATE OF MONTANA, AND THE UNITED STATES OF AMERICA,

THE MAP DATA SOURCE FOR PLACE OF USE AND POINT OF DIVERSION FOR THIS WATER RIGHT ARE CONTAINED IN A GIS DATABASE FILE ENTITLED "CSKT-MT WATER RIGHTS COMPACT." THIS FILE MAY BE DOWNLOADED FROM THE MONTANA STATE LIBRARY (NRIS.MT.GOV) OR OBTAINED IN HARDCOPY FORM FROM THE OFFICE OF THE ENGINEER OF THE FLATHEAD RESERVATION WATER MANAGEMENT BOARD.

THIS IS A NONCONSUMPTIVE INSTREAM FLOW WATER RIGHT; THE PURPOSE AND INSTREAM PLACE OF USE CANNOT BE CHANGED.

THIS WATER RIGHT HAS NO ARTIFICIAL MEANS OF DIVERSION OR CONTROL OF WATER THAT CAN BE USED TO CONTROL, MANIPULATE OR OTHERWISE AFFECT THE QUANTITY OF WATER AVAILABLE TO SATISFY THIS RIGHT; HOWEVER, IMPLEMENTATION OF THIS WATER RIGHT PURSUANT TO ARTICLE IV.C THROUGH F OF COMPACT MAY REQUIRE ARTIFICIAL MEANS OF DIVERSION OR CONTROL.

SEE 30052796 MAP EXHIBIT(S) 1.

V1.2022_0309 APPENDIX 11 Page 1 of 2

STATE OF MONTANA
DEPARTMENT OF NATURAL RESOURCES AND CONSERVATION

1424 9TH AVENUE P.O.BOX 201601 HELENA, MONTANA 59620-1601

GENERAL ABSTRACT

Water Right Number: 76L 30052797 COMPACT

Version: 1 -- ORIGINAL RIGHT

Version Status:

Owners: USA (DEPT OF INTERIOR BUREAU OF INDIAN AFF)

IN TRUST FOR CONFEDERATED SALISH & KOOTENAI

TRIBES

OF MONTANA

911 NE 11TH AVENUE PORTLAND, OR 97232-4169

ALL COMMUNICATION SHALL BE COPIED TO THE CSKT TRIBAL CHAIRMAN AS THE

BENEFICIAL OWNER AT PO BOX 278, PABLO, MT 59855-0278.

Priority Date: TIME IMMEMORIAL
Purpose (use): FISH AND WILDLIFE

Maximum Flow Rate: 178.00 CFS

THE MEASUREMENT POINT FOR THIS WATER RIGHT SHALL BE WITHIN POST CREEK, BELOW THE POST F CANAL FIIP DIVERSION (SWSW SEC 18 T19N

R19W) (LAT 47° 24' 49.89" N LONG 114° 4' 31.55" W).

Maximum Volume:

Source Name: POST CREEK

Source Type: SURFACE WATER

Point of Diversion and Means of Diversion:

IDGovt LotQtr SecSecTwpRgeCounty1SWSW1819N19WLAKE

Period of Diversion: JANUARY 1 TO JANUARY 31 38.00 CFS Flow Rate: FEBRUARY 1 TO FEBRUARY 28 Flow Rate: 26.00 CFS MARCH 1 TO MARCH 31 Flow Rate: 22.00 CFS APRIL 1 TO APRIL 30 30.00 CFS Flow Rate: MAY 1 TO MAY 31 88.00 CFS Flow Rate: JUNE 1 TO JUNE 30 Flow Rate: 178.00 CFS

JULY 1 TO JULY 31

Flow Rate: 178.00 CFS
AUGUST 1 TO AUGUST 31

Flow Rate: 75.00 CFS
SEPTEMBER 1 TO SEPTEMBER 30

Flow Rate: 70.00 CFS
OCTOBER 1 TO OCTOBER 31

Flow Rate: 53.00 CFS
NOVEMBER 1 TO NOVEMBER 30

Flow Rate: 43.00 CFS

Flow Rate:

30.00 CFS

Diversion Means: INSTREAM
Diversion Type: PRIMARY

THE POINT OF DIVERSION IS THE ADMINISTRATION POINT.

Period of Use: JANUARY 1 to DECEMBER 31

Place of Use:

<u>ID</u>	Acres Govt Lot	Qtr Sec	<u>Sec</u>	Twp	Rge	County
1			4	19N	19W	LAKE
2			5	19N	19W	LAKE
3			6	19N	19W	LAKE
4			7	19N	19W	LAKE
5			18	19N	19W	LAKE
6			13	19N	20W	LAKE
7			24	19N	20W	LAKE

DECEMBER 1 TO DECEMBER 31

Remarks:

THIS WATER RIGHT SHALL BE ADMINISTERED IN ACCORDANCE WITH ARTICLE IV.C THROUGH F OF THE WATER RIGHTS COMPACT AMONG THE CONFEDERATED SALISH AND KOOTENAI TRIBES, THE STATE OF MONTANA, AND THE UNITED STATES OF AMERICA,

Page 2 of 2

Remarks:

THE MAP DATA SOURCE FOR PLACE OF USE AND POINT OF DIVERSION FOR THIS WATER RIGHT ARE CONTAINED IN A GIS DATABASE FILE ENTITLED "CSKT-MT WATER RIGHTS COMPACT." THIS FILE MAY BE DOWNLOADED FROM THE MONTANA STATE LIBRARY (NRIS.MT.GOV) OR OBTAINED IN HARDCOPY FORM FROM THE OFFICE OF THE ENGINEER OF THE FLATHEAD RESERVATION WATER MANAGEMENT BOARD.

THIS WATER RIGHT HAS NO ARTIFICIAL MEANS OF DIVERSION OR CONTROL OF WATER THAT CAN BE USED TO CONTROL, MANIPULATE OR OTHERWISE AFFECT THE QUANTITY OF WATER AVAILABLE TO SATISFY THIS RIGHT; HOWEVER, IMPLEMENTATION OF THIS WATER RIGHT PURSUANT TO ARTICLE IV.C THROUGH F OF COMPACT MAY REQUIRE ARTIFICIAL MEANS OF DIVERSION OR CONTROL.

THIS IS A NONCONSUMPTIVE INSTREAM FLOW WATER RIGHT; THE PURPOSE AND INSTREAM PLACE OF USE CANNOT BE CHANGED.

SEE 30052797 MAP EXHIBIT(S) 1.

STATE OF MONTANA
DEPARTMENT OF NATURAL RESOURCES AND CONSERVATION

1424 9TH AVENUE P.O.BOX 201601 HELENA, MONTANA 59620-1601

GENERAL ABSTRACT

Water Right Number: 76L 30052798 COMPACT

Version: 1 -- ORIGINAL RIGHT

Version Status:

Owners: USA (DEPT OF INTERIOR BUREAU OF INDIAN AFF)

IN TRUST FOR CONFEDERATED SALISH & KOOTENAI

TRIBES

OF MONTANA

911 NE 11TH AVENUE PORTLAND, OR 97232-4169

ALL COMMUNICATION SHALL BE COPIED TO THE CSKT TRIBAL CHAIRMAN AS THE

BENEFICIAL OWNER AT PO BOX 278, PABLO, MT 59855-0278.

Priority Date: TIME IMMEMORIAL
Purpose (use): FISH AND WILDLIFE

Maximum Flow Rate: 6.00 CFS

THE MEASUREMENT POINT FOR THIS WATER RIGHT SHALL BE WITHIN MARSH CREEK, BELOW THE KICKING HORSE FEEDER CANAL FIIP DIVERSION (NWSW

SEC 7 T19N R19W) (LAT 47° 25' 6.96" N LONG 114° 4' 14.19" W).

Maximum Volume:

Source Name: MARSH CREEK

Source Type: SURFACE WATER

Point of Diversion and Means of Diversion:

<u>ID</u>	Govt Lot	Qtr Sec	<u>Sec</u>	<u>Twp</u>	Rge	County
1		NWSW	7	19N	19W	LAKE

	_,	
Period of Diversion: JANUARY 1 TO JANUARY 31	Flow Rate:	2.00 CFS
FEBRUARY 1 TO FEBRUARY 28	Flow Rate:	2.00 CFS
MARCH 1 TO MARCH 31	Flow Rate:	2.00 CFS
APRIL 1 TO APRIL 30	Flow Rate:	2.00 CFS
MAY 1 TO MAY 31	Flow Rate:	6.00 CFS
JUNE 1 TO JUNE 30	Flow Rate:	4.00 CFS
JULY 1 TO JULY 31	Flow Rate:	4.00 CFS
AUGUST 1 TO AUGUST 31	Flow Rate:	3.00 CFS
SEPTEMBER 1 TO SEPTEMBER 30	Flow Rate:	2.00 CFS
OCTOBER 1 TO OCTOBER 31	Flow Rate:	2.00 CFS
NOVEMBER 1 TO NOVEMBER 30	Flow Rate:	2.00 CFS
DECEMBER 1 TO DECEMBER 31	Flow Rate:	2.00 CFS

Diversion Means: INSTREAM **Diversion Type:** PRIMARY

THE POINT OF DIVERSION IS THE ADMINISTRATION POINT.

Period of Use: JANUARY 1 to DECEMBER 31

Place of Use:

<u>ID</u>	Acres Govt Lot	Qtr Sec	<u>Sec</u>	<u>Twp</u>	<u>Rge</u>	County
1			6	19N	19W	LAKE
2			7	19N	19W	LAKE
3			28	20N	19W	LAKE
4			29	20N	19W	LAKE
5			31	20N	19W	LAKE
6			32	20N	19W	LAKE

Remarks:

THIS WATER RIGHT SHALL BE ADMINISTERED IN ACCORDANCE WITH ARTICLE IV.C THROUGH F OF THE WATER RIGHTS COMPACT AMONG THE CONFEDERATED SALISH AND KOOTENAI TRIBES, THE STATE OF MONTANA, AND THE UNITED STATES OF AMERICA,

Page 2 of 2

Remarks:

THE MAP DATA SOURCE FOR PLACE OF USE AND POINT OF DIVERSION FOR THIS WATER RIGHT ARE CONTAINED IN A GIS DATABASE FILE ENTITLED "CSKT-MT WATER RIGHTS COMPACT." THIS FILE MAY BE DOWNLOADED FROM THE MONTANA STATE LIBRARY (NRIS.MT.GOV) OR OBTAINED IN HARDCOPY FORM FROM THE OFFICE OF THE ENGINEER OF THE FLATHEAD RESERVATION WATER MANAGEMENT BOARD.

SEE 30052798 MAP EXHIBIT(S) 1.

THIS IS A NONCONSUMPTIVE INSTREAM FLOW WATER RIGHT; THE PURPOSE AND INSTREAM PLACE OF USE CANNOT BE CHANGED.

THIS WATER RIGHT HAS NO ARTIFICIAL MEANS OF DIVERSION OR CONTROL OF WATER THAT CAN BE USED TO CONTROL, MANIPULATE OR OTHERWISE AFFECT THE QUANTITY OF WATER AVAILABLE TO SATISFY THIS RIGHT; HOWEVER, IMPLEMENTATION OF THIS WATER RIGHT PURSUANT TO ARTICLE IV.C THROUGH F OF COMPACT MAY REQUIRE ARTIFICIAL MEANS OF DIVERSION OR CONTROL.

STATE OF MONTANA
DEPARTMENT OF NATURAL RESOURCES AND CONSERVATION

1424 9TH AVENUE P.O.BOX 201601 HELENA, MONTANA 59620-1601

GENERAL ABSTRACT

Water Right Number: 76L 30052799 COMPACT

Version: 1 -- ORIGINAL RIGHT

Version Status:

Owners: USA (DEPT OF INTERIOR BUREAU OF INDIAN AFF)

IN TRUST FOR CONFEDERATED SALISH & KOOTENAI

TRIBES

OF MONTANA

911 NE 11TH AVENUE PORTLAND, OR 97232-4169

ALL COMMUNICATION SHALL BE COPIED TO THE CSKT TRIBAL CHAIRMAN AS THE

BENEFICIAL OWNER AT PO BOX 278, PABLO, MT 59855-0278.

Priority Date: TIME IMMEMORIAL
Purpose (use): FISH AND WILDLIFE

Maximum Flow Rate: 94.00 CFS

THE MEASUREMENT POINT FOR THIS WATER RIGHT SHALL BE WITHIN SOUTH CROW CREEK, BELOW THE SOUTH CROW FEEDER CANAL FIIP DIVERSION (NENE SEC 19 T20N R19W) (LAT 47° 29' 6.26" N LONG 114° 3' 27.91" W).

Maximum Volume:

Source Name: SOUTH CROW CREEK
Source Type: SURFACE WATER

Point of Diversion and Means of Diversion:

IDGovt LotQtr SecSecTwpRgeCounty1NENE1920N19WLAKE

Period of Diversion: JANUARY 1 TO JANUARY 31 10.00 CFS Flow Rate: FEBRUARY 1 TO FEBRUARY 28 Flow Rate: 8.00 CFS MARCH 1 TO MARCH 31 Flow Rate: 9.00 CFS APRIL 1 TO APRIL 30 Flow Rate: 24.00 CFS MAY 1 TO MAY 31 Flow Rate: 48.00 CFS JUNE 1 TO JUNE 30 Flow Rate: 94.00 CFS JULY 1 TO JULY 31 Flow Rate: 60.00 CFS **AUGUST 1 TO AUGUST 31** Flow Rate: 16.00 CFS SEPTEMBER 1 TO SEPTEMBER 30 Flow Rate: 12.00 CFS

OCTOBER 1 TO OCTOBER 31 Flow Rate: 10.00 CFS

NOVEMBER 1 TO NOVEMBER 30 Flow Rate: 12.00 CFS

DECEMBER 1 TO DECEMBER 31 Flow Rate: 8.00 CFS

Diversion Means: INSTREAM

Diversion Type:

THE POINT OF DIVERSION IS THE ADMINISTRATION POINT.

Period of Use: JANUARY 1 to DECEMBER 31

PRIMARY

Place of Use:

<u>ID</u>	Acres	Govt Lot	Qtr Sec	<u>Sec</u>	Twp	Rge	County
1				16	20N	19W	LAKE
2				17	20N	19W	LAKE
3				18	20N	19W	LAKE
4				19	20N	19W	LAKE
5				20	20N	19W	LAKE

Remarks:

THIS WATER RIGHT SHALL BE ADMINISTERED IN ACCORDANCE WITH ARTICLE IV.C THROUGH F OF THE WATER RIGHTS COMPACT AMONG THE CONFEDERATED SALISH AND KOOTENAI TRIBES, THE STATE OF MONTANA, AND THE UNITED STATES OF AMERICA,

Page 2 of 2

Remarks:

THE MAP DATA SOURCE FOR PLACE OF USE AND POINT OF DIVERSION FOR THIS WATER RIGHT ARE CONTAINED IN A GIS DATABASE FILE ENTITLED "CSKT-MT WATER RIGHTS COMPACT." THIS FILE MAY BE DOWNLOADED FROM THE MONTANA STATE LIBRARY (NRIS.MT.GOV) OR OBTAINED IN HARDCOPY FORM FROM THE OFFICE OF THE ENGINEER OF THE FLATHEAD RESERVATION WATER MANAGEMENT BOARD.

THIS IS A NONCONSUMPTIVE INSTREAM FLOW WATER RIGHT; THE PURPOSE AND INSTREAM PLACE OF USE CANNOT BE CHANGED.

SEE 30052799 MAP EXHIBIT(S) 1.

THIS WATER RIGHT HAS NO ARTIFICIAL MEANS OF DIVERSION OR CONTROL OF WATER THAT CAN BE USED TO CONTROL, MANIPULATE OR OTHERWISE AFFECT THE QUANTITY OF WATER AVAILABLE TO SATISFY THIS RIGHT; HOWEVER, IMPLEMENTATION OF THIS WATER RIGHT PURSUANT TO ARTICLE IV.C THROUGH F OF COMPACT MAY REQUIRE ARTIFICIAL MEANS OF DIVERSION OR CONTROL.

V1.2022_0309 Category: INSTREAM - FIIP SITES **APPENDIX 11**

> STATE OF MONTANA DEPARTMENT OF NATURAL RESOURCES AND CONSERVATION

> > 1424 9TH AVENUE P.O.BOX 201601 HELENA, MONTANA 59620-1601

GENERAL ABSTRACT

Water Right Number: 76L 30052800 COMPACT

Version: 1 -- ORIGINAL RIGHT

Version Status:

USA (DEPT OF INTERIOR BUREAU OF INDIAN AFF) **Owners:**

IN TRUST FOR CONFEDERATED SALISH & KOOTENAI

TRIBES

OF MONTANA

911 NE 11TH AVENUE PORTLAND, OR 97232-4169

ALL COMMUNICATION SHALL BE COPIED TO THE CSKT TRIBAL CHAIRMAN AS THE

Page 1 of 2

BENEFICIAL OWNER AT PO BOX 278, PABLO, MT 59855-0278.

Priority Date: TIME IMMEMORIAL Purpose (use): FISH AND WILDLIFE

Maximum Flow Rate: 157.00 CFS

> THE MEASUREMENT POINT FOR THIS WATER RIGHT SHALL BE WITHIN CROW CREEK, BELOW THE CROW PUMP CANAL FIIP DIVERSION (NESE SEC 16 T20N

R20W) (LAT 47° 29' 30.09" N LONG 114° 8' 27.90" W).

Maximum Volume:

Source Name: CROW CREEK

> **Source Type:** SURFACE WATER

Point of Diversion and Means of Diversion:

<u>ID</u> **Govt Lot** Qtr Sec Sec Twp Rge County 1 **NESE** 20N 20W 16 LAKE

DECEMBER 1 TO DECEMBER 31

Period of Diversion: JANUARY 1 TO JANUARY 31 43.00 CFS Flow Rate: FEBRUARY 1 TO FEBRUARY 28 Flow Rate: 38.00 CFS MARCH 1 TO MARCH 31 Flow Rate: 40.00 CFS APRIL 1 TO APRIL 30 Flow Rate: 41.00 CFS MAY 1 TO MAY 31 Flow Rate: 90.00 CFS JUNE 1 TO JUNE 30 Flow Rate: 157.00 CFS JULY 1 TO JULY 31 Flow Rate: 111.00 CFS AUGUST 1 TO AUGUST 31 Flow Rate: 40.00 CFS SEPTEMBER 1 TO SEPTEMBER 30 Flow Rate: 40.00 CFS OCTOBER 1 TO OCTOBER 31 Flow Rate: 40.00 CFS **NOVEMBER 1 TO NOVEMBER 30** Flow Rate: 49.00 CFS

Diversion Means: INSTREAM Diversion Type: PRIMARY

THE POINT OF DIVERSION IS THE ADMINISTRATION POINT.

Flow Rate:

44.00 CFS

Period of Use: JANUARY 1 to DECEMBER 31

Place of Use:

<u>ID</u>	Acres Govt Lot	Qtr Sec	<u>Sec</u>	<u>Twp</u>	Rge	County
1			18	20N	19W	LAKE
2			8	20N	20W	LAKE
3			13	20N	20W	LAKE
4			14	20N	20W	LAKE
5			15	20N	20W	LAKE
6			16	20N	20W	LAKE
7			17	20N	20W	LAKE
8			18	20N	20W	LAKE
9			22	20N	20W	LAKE
10			23	20N	20W	LAKE
11			24	20N	20W	LAKE

Remarks:

Page 2 of 2

Remarks:

THIS WATER RIGHT SHALL BE ADMINISTERED IN ACCORDANCE WITH ARTICLE IV.C THROUGH F OF THE WATER RIGHTS COMPACT AMONG THE CONFEDERATED SALISH AND KOOTENAI TRIBES, THE STATE OF MONTANA, AND THE UNITED STATES OF AMERICA,

THE MAP DATA SOURCE FOR PLACE OF USE AND POINT OF DIVERSION FOR THIS WATER RIGHT ARE CONTAINED IN A GIS DATABASE FILE ENTITLED "CSKT-MT WATER RIGHTS COMPACT." THIS FILE MAY BE DOWNLOADED FROM THE MONTANA STATE LIBRARY (NRIS.MT.GOV) OR OBTAINED IN HARDCOPY FORM FROM THE OFFICE OF THE ENGINEER OF THE FLATHEAD RESERVATION WATER MANAGEMENT BOARD.

SEE 30052800 MAP EXHIBIT(S) 1.

THIS IS A NONCONSUMPTIVE INSTREAM FLOW WATER RIGHT; THE PURPOSE AND INSTREAM PLACE OF USE CANNOT BE CHANGED.

THIS WATER RIGHT HAS NO ARTIFICIAL MEANS OF DIVERSION OR CONTROL OF WATER THAT CAN BE USED TO CONTROL, MANIPULATE OR OTHERWISE AFFECT THE QUANTITY OF WATER AVAILABLE TO SATISFY THIS RIGHT; HOWEVER, IMPLEMENTATION OF THIS WATER RIGHT PURSUANT TO ARTICLE IV.C THROUGH F OF COMPACT MAY REQUIRE ARTIFICIAL MEANS OF DIVERSION OR CONTROL.

V1.2022_0309 APPENDIX 11 Page 1 of 2

STATE OF MONTANA DEPARTMENT OF NATURAL RESOURCES AND CONSERVATION

1424 9TH AVENUE P.O.BOX 201601 HELENA, MONTANA 59620-1601

GENERAL ABSTRACT

Water Right Number: 76L 30052801 COMPACT

Version: 1 -- ORIGINAL RIGHT

Version Status:

Owners: USA (DEPT OF INTERIOR BUREAU OF INDIAN AFF)

IN TRUST FOR CONFEDERATED SALISH & KOOTENAI

TRIBES

OF MONTANA

911 NE 11TH AVENUE PORTLAND, OR 97232-4169

ALL COMMUNICATION SHALL BE COPIED TO THE CSKT TRIBAL CHAIRMAN AS THE

BENEFICIAL OWNER AT PO BOX 278, PABLO, MT 59855-0278.

Priority Date: TIME IMMEMORIAL
Purpose (use): FISH AND WILDLIFE

Maximum Flow Rate: 50.00 CFS

THE MEASUREMENT POINT FOR THIS WATER RIGHT SHALL BE WITHIN MUD CREEK, BELOW THE RONAN B CANAL FIIP DIVERSION (SWNW SEC 5 T21N

R19W) (LAT 47° 36' 42.24" N LONG 114° 3' 55.26" W).

Maximum Volume:

Source Name: MUD CREEK

Source Type: SURFACE WATER

Point of Diversion and Means of Diversion:

<u>ID</u>	Govt Lot	Qtr Sec	<u>Sec</u>	<u>Twp</u>	Rge	County
1		SWNW	5	21N	19W	LAKE

Period of Diversion: JANUARY 1 TO JANUARY 31	Flow Rate:	5.00 CFS
FEBRUARY 1 TO FEBRUARY 28	Flow Rate:	4.00 CFS
MARCH 1 TO MARCH 31	Flow Rate:	5.00 CFS
APRIL 1 TO APRIL 30	Flow Rate:	7.00 CFS
MAY 1 TO MAY 31	Flow Rate:	25.00 CFS
JUNE 1 TO JUNE 30	Flow Rate:	50.00 CFS
JULY 1 TO JULY 31	Flow Rate:	35.00 CFS
AUGUST 1 TO AUGUST 31	Flow Rate:	4.00 CFS
SEPTEMBER 1 TO SEPTEMBER 30	Flow Rate:	3.00 CFS
OCTOBER 1 TO OCTOBER 31	Flow Rate:	3.00 CFS
NOVEMBER 1 TO NOVEMBER 30	Flow Rate:	4.00 CFS
DECEMBER 1 TO DECEMBER 31	Flow Rate:	4.00 CFS

Diversion Means: INSTREAM **Diversion Type:** PRIMARY

THE POINT OF DIVERSION IS THE ADMINISTRATION POINT.

Period of Use: JANUARY 1 to DECEMBER 31

Place of Use:

$\overline{\mathbf{ID}}$	Acres Gov	<u>rt Lot</u> <u>Qtr S</u>	Sec Sec	Twp	<u>Rge</u>	County
1			5	21N	19W	LAKE
2			6	21N	19W	LAKE
3			7	21N	19W	LAKE
4			8	21N	19W	LAKE
5			12	21N	20W	LAKE
6			32	22N	19W	LAKE
7			33	22N	19W	LAKE

Remarks:

THIS WATER RIGHT SHALL BE ADMINISTERED IN ACCORDANCE WITH ARTICLE IV.C THROUGH F OF THE WATER RIGHTS COMPACT AMONG THE CONFEDERATED SALISH AND KOOTENAI TRIBES, THE STATE OF MONTANA, AND THE UNITED STATES OF AMERICA,

Page 2 of 2

Remarks:

THE MAP DATA SOURCE FOR PLACE OF USE AND POINT OF DIVERSION FOR THIS WATER RIGHT ARE CONTAINED IN A GIS DATABASE FILE ENTITLED "CSKT-MT WATER RIGHTS COMPACT." THIS FILE MAY BE DOWNLOADED FROM THE MONTANA STATE LIBRARY (NRIS.MT.GOV) OR OBTAINED IN HARDCOPY FORM FROM THE OFFICE OF THE ENGINEER OF THE FLATHEAD RESERVATION WATER MANAGEMENT BOARD.

SEE 30052801 MAP EXHIBIT(S) 1.

THIS WATER RIGHT HAS NO ARTIFICIAL MEANS OF DIVERSION OR CONTROL OF WATER THAT CAN BE USED TO CONTROL, MANIPULATE OR OTHERWISE AFFECT THE QUANTITY OF WATER AVAILABLE TO SATISFY THIS RIGHT; HOWEVER, IMPLEMENTATION OF THIS WATER RIGHT PURSUANT TO ARTICLE IV.C THROUGH F OF COMPACT MAY REQUIRE ARTIFICIAL MEANS OF DIVERSION OR CONTROL.

THIS IS A NONCONSUMPTIVE INSTREAM FLOW WATER RIGHT; THE PURPOSE AND INSTREAM PLACE OF USE CANNOT BE CHANGED.

Page 1 of 2

STATE OF MONTANA DEPARTMENT OF NATURAL RESOURCES AND CONSERVATION

1424 9TH AVENUE P.O.BOX 201601 HELENA, MONTANA 59620-1601

GENERAL ABSTRACT

Water Right Number: 76L 30052802 COMPACT

Version: 1 -- ORIGINAL RIGHT

Version Status:

Owners: USA (DEPT OF INTERIOR BUREAU OF INDIAN AFF)

IN TRUST FOR CONFEDERATED SALISH & KOOTENAI

TRIBES

OF MONTANA

911 NE 11TH AVENUE PORTLAND, OR 97232-4169

ALL COMMUNICATION SHALL BE COPIED TO THE CSKT TRIBAL CHAIRMAN AS THE

BENEFICIAL OWNER AT PO BOX 278, PABLO, MT 59855-0278.

Priority Date: TIME IMMEMORIAL
Purpose (use): FISH AND WILDLIFE

Maximum Flow Rate: 191.00 CFS

THE MEASUREMENT POINT FOR THIS WATER RIGHT SHALL BE WITHIN CROW CREEK, BELOW THE MOIESE A CANAL FIIP DIVERSION (NWNW SEC 14 T20N

R21W) (LAT 47° 29' 50.68" N LONG 114° 14' 30.96" W).

Maximum Volume:

Source Name: CROW CREEK

Source Type: SURFACE WATER

Point of Diversion and Means of Diversion:

<u>ID</u>	Govt Lot	Qtr Sec	<u>Sec</u>	Twp	Rge	County
1		NWNW	14	20N	21W	LAKE

Period of Diversion: JANUARY 1 TO JANUARY 31 56.00 CFS Flow Rate: FEBRUARY 1 TO FEBRUARY 28 Flow Rate: 50.00 CFS MARCH 1 TO MARCH 31 Flow Rate: 50.00 CFS APRIL 1 TO APRIL 30 Flow Rate: 70.00 CFS MAY 1 TO MAY 31 Flow Rate: 100.00 CFS JUNE 1 TO JUNE 30 Flow Rate: 191.00 CFS JULY 1 TO JULY 31 Flow Rate: 116.00 CFS **AUGUST 1 TO AUGUST 31** Flow Rate: 40.00 CFS SEPTEMBER 1 TO SEPTEMBER 30 Flow Rate: 40.00 CFS OCTOBER 1 TO OCTOBER 31 Flow Rate: 66.00 CFS **NOVEMBER 1 TO NOVEMBER 30** Flow Rate: 80.00 CFS **DECEMBER 1 TO DECEMBER 31** Flow Rate: 70.00 CFS

Diversion Means: INSTREAM **Diversion Type:** PRIMARY

THE POINT OF DIVERSION IS THE ADMINISTRATION POINT.

Period of Use: JANUARY 1 to DECEMBER 31

Place of Use:

$\overline{\mathbf{ID}}$	Acres	Govt Lot	Qtr Sec	<u>Sec</u>	<u>Twp</u>	Rge	County
1				14	20N	21W	LAKE
2				15	20N	21W	LAKE
3				21	20N	21W	LAKE
4				22	20N	21W	LAKE
5				28	20N	21W	LAKE

Remarks:

THIS WATER RIGHT SHALL BE ADMINISTERED IN ACCORDANCE WITH ARTICLE IV.C THROUGH F OF THE WATER RIGHTS COMPACT AMONG THE CONFEDERATED SALISH AND KOOTENAI TRIBES, THE STATE OF MONTANA, AND THE UNITED STATES OF AMERICA,

Page 2 of 2

Remarks:

THE MAP DATA SOURCE FOR PLACE OF USE AND POINT OF DIVERSION FOR THIS WATER RIGHT ARE CONTAINED IN A GIS DATABASE FILE ENTITLED "CSKT-MT WATER RIGHTS COMPACT." THIS FILE MAY BE DOWNLOADED FROM THE MONTANA STATE LIBRARY (NRIS.MT.GOV) OR OBTAINED IN HARDCOPY FORM FROM THE OFFICE OF THE ENGINEER OF THE FLATHEAD RESERVATION WATER MANAGEMENT BOARD.

SEE 30052802 MAP EXHIBIT(S) 1.

THIS WATER RIGHT HAS NO ARTIFICIAL MEANS OF DIVERSION OR CONTROL OF WATER THAT CAN BE USED TO CONTROL, MANIPULATE OR OTHERWISE AFFECT THE QUANTITY OF WATER AVAILABLE TO SATISFY THIS RIGHT; HOWEVER, IMPLEMENTATION OF THIS WATER RIGHT PURSUANT TO ARTICLE IV.C THROUGH F OF COMPACT MAY REQUIRE ARTIFICIAL MEANS OF DIVERSION OR CONTROL.

THIS IS A NONCONSUMPTIVE INSTREAM FLOW WATER RIGHT; THE PURPOSE AND INSTREAM PLACE OF USE CANNOT BE CHANGED.

STATE OF MONTANA DEPARTMENT OF NATURAL RESOURCES AND CONSERVATION

1424 9TH AVENUE P.O.BOX 201601 HELENA, MONTANA 59620-1601

GENERAL ABSTRACT

Water Right Number: 76LJ 30052803 COMPACT

Version: 1 -- ORIGINAL RIGHT

Version Status:

Owners: USA (DEPT OF INTERIOR BUREAU OF INDIAN AFF)

IN TRUST FOR CONFEDERATED SALISH & KOOTENAI

TRIBES

OF MONTANA

911 NE 11TH AVENUE PORTLAND, OR 97232-4169

ALL COMMUNICATION SHALL BE COPIED TO THE CSKT TRIBAL CHAIRMAN AS THE

BENEFICIAL OWNER AT PO BOX 278, PABLO, MT 59855-0278.

Priority Date: TIME IMMEMORIAL
Purpose (use): FISH AND WILDLIFE

Maximum Flow Rate: 30.00 CFS

THE MEASUREMENT POINT FOR THIS WATER RIGHT SHALL BE WITHIN HELLROARING CREEK, BELOW THE TWIN FEEDER CANAL FIIP DIVERSION (SESE SEC 32 T23N R19W) (LAT 47° 42′ 16.31″ N LONG 114° 3′ 13.11″ W).

Maximum Volume:

Source Name: HELLROARING CREEK
Source Type: SURFACE WATER

Point of Diversion and Means of Diversion:

 ID
 Govt Lot
 Qtr Sec
 Sec
 Twp
 Rge
 County

 1
 SESE
 32
 23N
 19W
 LAKE

Period of Diversion: JANUARY 1 TO JANUARY 31 Flow Rate: 8.00 CFS FEBRUARY 1 TO FEBRUARY 28 Flow Rate: 7.00 CFS MARCH 1 TO MARCH 31 Flow Rate: 8.00 CFS APRIL 1 TO APRIL 30 Flow Rate: 14.00 CFS MAY 1 TO MAY 31 Flow Rate: 25.00 CFS JUNE 1 TO JUNE 30 Flow Rate: 30.00 CFS

JULY 1 TO JULY 31 Flow Rate: 10.00 CFS **AUGUST 1 TO AUGUST 31** Flow Rate: 9.00 CFS SEPTEMBER 1 TO SEPTEMBER 30 Flow Rate: 10.00 CFS OCTOBER 1 TO OCTOBER 31 Flow Rate: 8.00 CFS **NOVEMBER 1 TO NOVEMBER 30** Flow Rate: 9.00 CFS **DECEMBER 1 TO DECEMBER 31** Flow Rate: 7.00 CFS

Diversion Means: INSTREAM **Diversion Type:** PRIMARY

THE POINT OF DIVERSION IS THE ADMINISTRATION POINT.

Period of Use: JANUARY 1 to DECEMBER 31

Place of Use:

<u>ID</u>	Acres Govt Lot	<u>Qtr Sec</u>	<u>Sec</u>	<u>Twp</u>	<u>Rge</u>	County
1			4	22N	19W	LAKE
2			32	23N	19W	LAKE
3			33	23N	19W	LAKE
4			34	23N	19W	LAKE

Remarks:

THIS WATER RIGHT SHALL BE ADMINISTERED IN ACCORDANCE WITH ARTICLE IV.C THROUGH F OF THE WATER RIGHTS COMPACT AMONG THE CONFEDERATED SALISH AND KOOTENAI TRIBES, THE STATE OF MONTANA, AND THE UNITED STATES OF AMERICA.

THE MAP DATA SOURCE FOR PLACE OF USE AND POINT OF DIVERSION FOR THIS WATER RIGHT ARE CONTAINED IN A GIS DATABASE FILE ENTITLED "CSKT-MT WATER RIGHTS COMPACT." THIS FILE MAY BE DOWNLOADED FROM THE MONTANA STATE LIBRARY (NRIS.MT.GOV) OR OBTAINED IN HARDCOPY FORM FROM THE OFFICE OF THE ENGINEER OF THE FLATHEAD RESERVATION WATER MANAGEMENT BOARD.

PROPOSED.V1.2015

Page 2 of 2

Remarks:

SEE 30052803 MAP EXHIBIT(S) 1.

THIS WATER RIGHT HAS NO ARTIFICIAL MEANS OF DIVERSION OR CONTROL OF WATER THAT CAN BE USED TO CONTROL, MANIPULATE OR OTHERWISE AFFECT THE QUANTITY OF WATER AVAILABLE TO SATISFY THIS RIGHT; HOWEVER, IMPLEMENTATION OF THIS WATER RIGHT PURSUANT TO ARTICLE IV.C THROUGH F OF COMPACT MAY REQUIRE ARTIFICIAL MEANS OF DIVERSION OR CONTROL.

THIS IS A NONCONSUMPTIVE INSTREAM FLOW WATER RIGHT; THE PURPOSE AND INSTREAM PLACE OF USE CANNOT BE CHANGED.

V1.2022_0309 APPENDIX 11 Page 1 of 2

STATE OF MONTANA
DEPARTMENT OF NATURAL RESOURCES AND CONSERVATION

1424 9TH AVENUE P.O.BOX 201601 HELENA, MONTANA 59620-1601

GENERAL ABSTRACT

Water Right Number: 76L 30052804 COMPACT

Version: 1 -- ORIGINAL RIGHT

Version Status:

Owners: USA (DEPT OF INTERIOR BUREAU OF INDIAN AFF)

IN TRUST FOR CONFEDERATED SALISH & KOOTENAI

TRIBES

OF MONTANA

911 NE 11TH AVENUE PORTLAND, OR 97232-4169

ALL COMMUNICATION SHALL BE COPIED TO THE CSKT TRIBAL CHAIRMAN AS THE

BENEFICIAL OWNER AT PO BOX 278, PABLO, MT 59855-0278.

Priority Date: TIME IMMEMORIAL
Purpose (use): FISH AND WILDLIFE

Maximum Flow Rate: 114.00 CFS

THE MEASUREMENT POINT FOR THIS WATER RIGHT SHALL BE WITHIN LITTLE BITTERROOT RIVER, BELOW THE HUBBART RESERVOIR FIIP DAM (SWNW SEC

34 T25N R24W) (LAT 47° 52' 59.67" N LONG 114° 40' 47.86" W).

Maximum Volume:

Source Name: LITTLE BITTERROOT RIVER
Source Type: SURFACE WATER

Point of Diversion and Means of Diversion:

IDGovt LotQtr SecSecTwpRgeCounty1SWNW3425N24WFLATHEAD

Period of Diversion: JANUARY 1 TO JANUARY 31 Flow Rate: 8.00 CFS

FEBRUARY 1 TO FEBRUARY 28 Flow Rate: 10.00 CFS MARCH 1 TO MARCH 31 Flow Rate: 5.00 CFS APRIL 1 TO APRIL 30 101.00 CFS Flow Rate: MAY 1 TO MAY 31 114.00 CFS Flow Rate: JUNE 1 TO JUNE 30 Flow Rate: 81.00 CFS JULY 1 TO JULY 31 Flow Rate: 41.00 CFS AUGUST 1 TO AUGUST 31 Flow Rate: 60.00 CFS SEPTEMBER 1 TO SEPTEMBER 30 Flow Rate: 42.00 CFS OCTOBER 1 TO OCTOBER 31 Flow Rate: 14.00 CFS **NOVEMBER 1 TO NOVEMBER 30** Flow Rate: 20.00 CFS **DECEMBER 1 TO DECEMBER 31** Flow Rate: 13.00 CFS

Diversion Means: INSTREAM **Diversion Type:** PRIMARY

THE POINT OF DIVERSION IS THE ADMINISTRATION POINT.

Period of Use: JANUARY 1 to DECEMBER 31

Place of Use:

<u>ID</u> <u>Acres Govt Lot</u> <u>Qtr Sec Sec Twp Rge County</u>

1 34 25N 24W FLATHEAD

Remarks:

THIS WATER RIGHT SHALL BE ADMINISTERED IN ACCORDANCE WITH ARTICLE IV.C THROUGH F OF THE WATER RIGHTS COMPACT AMONG THE CONFEDERATED SALISH AND KOOTENAI TRIBES, THE STATE OF MONTANA, AND THE UNITED STATES OF AMERICA,

THE MAP DATA SOURCE FOR PLACE OF USE AND POINT OF DIVERSION FOR THIS WATER RIGHT ARE CONTAINED IN A GIS DATABASE FILE ENTITLED "CSKT-MT WATER RIGHTS COMPACT." THIS FILE MAY BE DOWNLOADED FROM THE MONTANA STATE LIBRARY (NRIS.MT.GOV) OR OBTAINED IN HARDCOPY FORM FROM THE OFFICE OF THE ENGINEER OF THE FLATHEAD RESERVATION WATER MANAGEMENT BOARD.

Page 2 of 2

Remarks:

THIS WATER RIGHT HAS NO ARTIFICIAL MEANS OF DIVERSION OR CONTROL OF WATER THAT CAN BE USED TO CONTROL, MANIPULATE OR OTHERWISE AFFECT THE QUANTITY OF WATER AVAILABLE TO SATISFY THIS RIGHT; HOWEVER, IMPLEMENTATION OF THIS WATER RIGHT PURSUANT TO ARTICLE IV.C THROUGH F OF COMPACT MAY REQUIRE ARTIFICIAL MEANS OF DIVERSION OR CONTROL.

SEE 30052804 MAP EXHIBIT(S) 1.

THIS IS A NONCONSUMPTIVE INSTREAM FLOW WATER RIGHT; THE PURPOSE AND INSTREAM PLACE OF USE CANNOT BE CHANGED.

Category: INSTREAM - FIIP SITES

V1.2022_0309 APPENDIX 11

Page 1 of 2

STATE OF MONTANA DEPARTMENT OF NATURAL RESOURCES AND CONSERVATION

1424 9TH AVENUE P.O.BOX 201601 HELENA, MONTANA 59620-1601

GENERAL ABSTRACT

Water Right Number: 76L 30052805 COMPACT

Version: 1 -- ORIGINAL RIGHT

Version Status:

Owners: USA (DEPT OF INTERIOR BUREAU OF INDIAN AFF)

IN TRUST FOR CONFEDERATED SALISH & KOOTENAI

TRIBES

OF MONTANA

911 NE 11TH AVENUE PORTLAND, OR 97232-4169

ALL COMMUNICATION SHALL BE COPIED TO THE CSKT TRIBAL CHAIRMAN AS THE

BENEFICIAL OWNER AT PO BOX 278, PABLO, MT 59855-0278.

Priority Date: TIME IMMEMORIAL
Purpose (use): FISH AND WILDLIFE

Maximum Flow Rate: 103.00 CFS

THE MEASUREMENT POINT FOR THIS WATER RIGHT SHALL BE WITHIN LITTLE BITTERROOT RIVER, BELOW THE CAMAS A CANAL FIIP DIVERSION (NWSE

SEC 16 T24N R24W) (LAT 47° 50' 16.16" N LONG 114° 40' 36.23" W).

Maximum Volume:

Source Name: LITTLE BITTERROOT RIVER
Source Type: SURFACE WATER

Point of Diversion and Means of Diversion:

<u>ID</u>	Govt Lot	Qtr Sec	<u>Sec</u>	<u>Twp</u>	Rge	County
1		NWSE	16	24N	24W	SANDERS

Period of Diversion: JANUARY 1 TO JANUARY 31	Flow Rate:	15.00 CFS
FEBRUARY 1 TO FEBRUARY 28	Flow Rate:	18.00 CFS
MARCH 1 TO MARCH 31	Flow Rate:	6.00 CFS
APRIL 1 TO APRIL 30	Flow Rate:	95.00 CFS
MAY 1 TO MAY 31	Flow Rate:	103.00 CFS
JUNE 1 TO JUNE 30	Flow Rate:	71.00 CFS
JULY 1 TO JULY 31	Flow Rate:	9.00 CFS
AUGUST 1 TO AUGUST 31	Flow Rate:	23.00 CFS
SEPTEMBER 1 TO SEPTEMBER 30	Flow Rate:	10.00 CFS
OCTOBER 1 TO OCTOBER 31	Flow Rate:	9.00 CFS
NOVEMBER 1 TO NOVEMBER 30	Flow Rate:	20.00 CFS
DECEMBER 1 TO DECEMBER 31	Flow Rate:	15.00 CFS

Diversion Means: INSTREAM **Diversion Type:** PRIMARY

THE POINT OF DIVERSION IS THE ADMINISTRATION POINT.

Period of Use: JANUARY 1 to DECEMBER 31

Place of Use:

<u>ID</u>	Acres	Govt Lot	Qtr Sec	<u>Sec</u>	Twp	Rge	County
1				4	24N	24W	FLATHEAD
2				4	24N	24W	SANDERS
3				9	24N	24W	SANDERS
4				16	24N	24W	SANDERS
5				21	24N	24W	SANDERS
6				22	24N	24W	SANDERS
7				34	25N	24W	FLATHEAD

Remarks:

THIS WATER RIGHT SHALL BE ADMINISTERED IN ACCORDANCE WITH ARTICLE IV.C THROUGH F OF THE WATER RIGHTS COMPACT AMONG THE CONFEDERATED SALISH AND KOOTENAI TRIBES, THE STATE OF MONTANA, AND THE UNITED STATES OF AMERICA,

Page 2 of 2

Remarks:

THE MAP DATA SOURCE FOR PLACE OF USE AND POINT OF DIVERSION FOR THIS WATER RIGHT ARE CONTAINED IN A GIS DATABASE FILE ENTITLED "CSKT-MT WATER RIGHTS COMPACT." THIS FILE MAY BE DOWNLOADED FROM THE MONTANA STATE LIBRARY (NRIS.MT.GOV) OR OBTAINED IN HARDCOPY FORM FROM THE OFFICE OF THE ENGINEER OF THE FLATHEAD RESERVATION WATER MANAGEMENT BOARD.

THIS IS A NONCONSUMPTIVE INSTREAM FLOW WATER RIGHT; THE PURPOSE AND INSTREAM PLACE OF USE CANNOT BE CHANGED.

SEE 30052805 MAP EXHIBIT(S) 1.

THIS WATER RIGHT HAS NO ARTIFICIAL MEANS OF DIVERSION OR CONTROL OF WATER THAT CAN BE USED TO CONTROL, MANIPULATE OR OTHERWISE AFFECT THE QUANTITY OF WATER AVAILABLE TO SATISFY THIS RIGHT; HOWEVER, IMPLEMENTATION OF THIS WATER RIGHT PURSUANT TO ARTICLE IV.C THROUGH F OF COMPACT MAY REQUIRE ARTIFICIAL MEANS OF DIVERSION OR CONTROL.

V1.2022_0309 APPENDIX 11 Page 1 of 2

STATE OF MONTANA
DEPARTMENT OF NATURAL RESOURCES AND CONSERVATION

1424 9TH AVENUE P.O.BOX 201601 HELENA, MONTANA 59620-1601

GENERAL ABSTRACT

Water Right Number: 76L 30052806 COMPACT

Version: 1 -- ORIGINAL RIGHT

Version Status:

Owners: USA (DEPT OF INTERIOR BUREAU OF INDIAN AFF)

IN TRUST FOR CONFEDERATED SALISH & KOOTENAI

TRIBES

OF MONTANA

911 NE 11TH AVENUE PORTLAND, OR 97232-4169

ALL COMMUNICATION SHALL BE COPIED TO THE CSKT TRIBAL CHAIRMAN AS THE

BENEFICIAL OWNER AT PO BOX 278, PABLO, MT 59855-0278.

Priority Date: TIME IMMEMORIAL
Purpose (use): FISH AND WILDLIFE

Maximum Flow Rate: 51.00 CFS

THE MEASUREMENT POINT FOR THIS WATER RIGHT SHALL BE WITHIN MILL CREEK, BELOW THE CAMAS A CANAL FIIP DIVERSION (SWNE SEC 21 T24N

R24W) (LAT 47° 49' 45.26" N LONG 114° 40' 46.84" W).

Maximum Volume:

Source Name: MILL CREEK

Source Type: SURFACE WATER

THE SOURCE IS A TRIBUTARY OF LITTLE BITTERROOT RIVER.

Point of Diversion and Means of Diversion:

IDGovt LotQtr SecSecTwpRgeCounty1SWNE2124N24WSANDERS

Period of Diversion: JANUARY 1 TO JANUARY 31 Flow Rate: 7.00 CFS
FEBRUARY 1 TO FEBRUARY 28 Flow Rate: 8.00 CFS

FEBRUARY 1 TO FEBRUARY 28 Flow Rate: MARCH 1 TO MARCH 31 Flow Rate: 13.00 CFS APRIL 1 TO APRIL 30 Flow Rate: 46.00 CFS MAY 1 TO MAY 31 Flow Rate: 51.00 CFS JUNE 1 TO JUNE 30 Flow Rate: 31.00 CFS JULY 1 TO JULY 31 Flow Rate: 11.00 CFS AUGUST 1 TO AUGUST 31 Flow Rate: 5.00 CFS SEPTEMBER 1 TO SEPTEMBER 30 Flow Rate: 4.00 CFS OCTOBER 1 TO OCTOBER 31 Flow Rate: 3.00 CFS **NOVEMBER 1 TO NOVEMBER 30** Flow Rate: 4.00 CFS **DECEMBER 1 TO DECEMBER 31** Flow Rate: 3.00 CFS

Diversion Means: INSTREAM **Diversion Type:** PRIMARY

THE POINT OF DIVERSION IS THE ADMINISTRATION POINT.

Period of Use: JANUARY 1 to DECEMBER 31

Place of Use:

<u>ID</u> <u>Acres Govt Lot</u> <u>Qtr Sec</u> <u>Sec</u> <u>Twp</u> <u>Rge</u> <u>County</u> 1 24N 24W SANDERS

Remarks:

THIS WATER RIGHT SHALL BE ADMINISTERED IN ACCORDANCE WITH ARTICLE IV.C THROUGH F OF THE WATER RIGHTS COMPACT AMONG THE CONFEDERATED SALISH AND KOOTENAI TRIBES, THE STATE OF MONTANA, AND THE UNITED STATES OF AMERICA,

THE MAP DATA SOURCE FOR PLACE OF USE AND POINT OF DIVERSION FOR THIS WATER RIGHT ARE CONTAINED IN A GIS DATABASE FILE ENTITLED "CSKT-MT WATER RIGHTS COMPACT." THIS FILE MAY BE DOWNLOADED FROM THE MONTANA STATE LIBRARY (NRIS.MT.GOV) OR OBTAINED IN HARDCOPY FORM FROM THE OFFICE OF THE ENGINEER OF THE FLATHEAD RESERVATION WATER MANAGEMENT BOARD.

Page 2 of 2

Remarks:

THIS IS A NONCONSUMPTIVE INSTREAM FLOW WATER RIGHT; THE PURPOSE AND INSTREAM PLACE OF USE CANNOT BE CHANGED.

SEE 30052806 MAP EXHIBIT(S) 1.

THIS WATER RIGHT HAS NO ARTIFICIAL MEANS OF DIVERSION OR CONTROL OF WATER THAT CAN BE USED TO CONTROL, MANIPULATE OR OTHERWISE AFFECT THE QUANTITY OF WATER AVAILABLE TO SATISFY THIS RIGHT; HOWEVER, IMPLEMENTATION OF THIS WATER RIGHT PURSUANT TO ARTICLE IV.C THROUGH F OF COMPACT MAY REQUIRE ARTIFICIAL MEANS OF DIVERSION OR CONTROL.

STATE OF MONTANA DEPARTMENT OF NATURAL RESOURCES AND CONSERVATION

1424 9TH AVENUE P.O.BOX 201601 HELENA, MONTANA 59620-1601

GENERAL ABSTRACT

Water Right Number: 76L 30052807 COMPACT

Version: 1 -- ORIGINAL RIGHT

Version Status:

Owners: USA (DEPT OF INTERIOR BUREAU OF INDIAN AFF)

IN TRUST FOR CONFEDERATED SALISH & KOOTENAI

TRIBES

OF MONTANA

911 NE 11TH AVENUE PORTLAND, OR 97232-4169

ALL COMMUNICATION SHALL BE COPIED TO THE CSKT TRIBAL CHAIRMAN AS THE

BENEFICIAL OWNER AT PO BOX 278, PABLO, MT 59855-0278.

Priority Date: TIME IMMEMORIAL
Purpose (use): FISH AND WILDLIFE

Maximum Flow Rate: 12.00 CFS

THE MEASUREMENT POINT FOR THIS WATER RIGHT SHALL BE WITHIN HOT SPRINGS CREEK, BELOW THE CAMAS C CANAL FIIP DIVERSION (SWNE SEC 4

T21N R23W) (LAT 47° 36' 38.25" N LONG 114° 33' 6.07" W).

Maximum Volume:

Source Name: HOT SPRINGS CREEK
Source Type: SURFACE WATER

Point of Diversion and Means of Diversion:

IDGovt LotQtr SecSecTwpRgeCounty1SWNE421N23WLAKE

Period of Diversion: JANUARY 1 TO JANUARY 31 1.00 CFS Flow Rate: FEBRUARY 1 TO FEBRUARY 28 Flow Rate: 3.00 CFS MARCH 1 TO MARCH 31 Flow Rate: 2.00 CFS APRIL 1 TO APRIL 30 Flow Rate: 11.00 CFS MAY 1 TO MAY 31 Flow Rate: 12.00 CFS JUNE 1 TO JUNE 30 Flow Rate: 1.00 CFS JULY 1 TO JULY 31 Flow Rate: 1.00 CFS **AUGUST 1 TO AUGUST 31** Flow Rate: 1.00 CFS SEPTEMBER 1 TO SEPTEMBER 30 Flow Rate: 1.00 CFS OCTOBER 1 TO OCTOBER 31 Flow Rate: 1.00 CFS **NOVEMBER 1 TO NOVEMBER 30** Flow Rate: 1.00 CFS **DECEMBER 1 TO DECEMBER 31** Flow Rate: 1.00 CFS

Diversion Means: INSTREAM **Diversion Type:** PRIMARY

THE POINT OF DIVERSION IS THE ADMINISTRATION POINT.

Period of Use: JANUARY 1 to DECEMBER 31

Place of Use:

$\overline{\mathbf{ID}}$	Acres	Govt Lot	Qtr Sec	<u>Sec</u>	<u>Twp</u>	Rge	County
1				4	21N	23W	LAKE
2				5	21N	23W	LAKE
3				6	21N	23W	SANDERS
4				2	21N	24W	SANDERS
5				3	21N	24W	SANDERS
6				4	21N	24W	SANDERS
7				5	21N	24W	SANDERS
8				31	22N	23W	SANDERS
9				32	22N	23W	LAKE
10				32	22N	23W	SANDERS
11				35	22N	24W	SANDERS
12				36	22N	24W	SANDERS

Remarks:

Page 2 of 2

Remarks:

THIS WATER RIGHT SHALL BE ADMINISTERED IN ACCORDANCE WITH ARTICLE IV.C THROUGH F OF THE WATER RIGHTS COMPACT AMONG THE CONFEDERATED SALISH AND KOOTENAI TRIBES, THE STATE OF MONTANA, AND THE UNITED STATES OF AMERICA,

THE MAP DATA SOURCE FOR PLACE OF USE AND POINT OF DIVERSION FOR THIS WATER RIGHT ARE CONTAINED IN A GIS DATABASE FILE ENTITLED "CSKT-MT WATER RIGHTS COMPACT." THIS FILE MAY BE DOWNLOADED FROM THE MONTANA STATE LIBRARY (NRIS.MT.GOV) OR OBTAINED IN HARDCOPY FORM FROM THE OFFICE OF THE ENGINEER OF THE FLATHEAD RESERVATION WATER MANAGEMENT BOARD.

THIS IS A NONCONSUMPTIVE INSTREAM FLOW WATER RIGHT; THE PURPOSE AND INSTREAM PLACE OF USE CANNOT BE CHANGED.

THIS WATER RIGHT HAS NO ARTIFICIAL MEANS OF DIVERSION OR CONTROL OF WATER THAT CAN BE USED TO CONTROL, MANIPULATE OR OTHERWISE AFFECT THE QUANTITY OF WATER AVAILABLE TO SATISFY THIS RIGHT; HOWEVER, IMPLEMENTATION OF THIS WATER RIGHT PURSUANT TO ARTICLE IV.C THROUGH F OF COMPACT MAY REQUIRE ARTIFICIAL MEANS OF DIVERSION OR CONTROL.

SEE 30052807 MAP EXHIBIT(S) 1.

Page 1 of 2

STATE OF MONTANA DEPARTMENT OF NATURAL RESOURCES AND CONSERVATION

1424 9TH AVENUE P.O.BOX 201601 HELENA, MONTANA 59620-1601

GENERAL ABSTRACT

Water Right Number: 76L 30052808 COMPACT

Version: 1 -- ORIGINAL RIGHT

Version Status:

Owners: USA (DEPT OF INTERIOR BUREAU OF INDIAN AFF)

IN TRUST FOR CONFEDERATED SALISH & KOOTENAI

TRIBES

OF MONTANA

911 NE 11TH AVENUE PORTLAND, OR 97232-4169

ALL COMMUNICATION SHALL BE COPIED TO THE CSKT TRIBAL CHAIRMAN AS THE

BENEFICIAL OWNER AT PO BOX 278, PABLO, MT 59855-0278.

Priority Date: TIME IMMEMORIAL
Purpose (use): FISH AND WILDLIFE

Maximum Flow Rate: 198.00 CFS

THE MEASUREMENT POINT FOR THIS WATER RIGHT SHALL BE WITHIN LITTLE BITTERROOT RIVER, BELOW HOT SPRINGS CREEK (SWNE SEC 4 T21N R23W)

(LAT 47° 36' 36.54" N LONG 114° 33' 4.03" W).

Maximum Volume:

Source Name: LITTLE BITTERROOT RIVER
Source Type: SURFACE WATER

Point of Diversion and Means of Diversion:

Period of Diversion: JANUARY 1 TO JANUARY 31 75.00 CFS Flow Rate: FEBRUARY 1 TO FEBRUARY 28 Flow Rate: 106.00 CFS MARCH 1 TO MARCH 31 Flow Rate: 116.00 CFS APRIL 1 TO APRIL 30 Flow Rate: 198.00 CFS MAY 1 TO MAY 31 Flow Rate: 176.00 CFS JUNE 1 TO JUNE 30 Flow Rate: 108.00 CFS JULY 1 TO JULY 31 Flow Rate: 28.00 CFS **AUGUST 1 TO AUGUST 31** Flow Rate: 47.00 CFS SEPTEMBER 1 TO SEPTEMBER 30 Flow Rate: 35.00 CFS OCTOBER 1 TO OCTOBER 31 Flow Rate: 32.00 CFS **NOVEMBER 1 TO NOVEMBER 30** Flow Rate: 37.00 CFS **DECEMBER 1 TO DECEMBER 31** Flow Rate: 26.00 CFS

Diversion Means: INSTREAM **Diversion Type:** PRIMARY

THE POINT OF DIVERSION IS THE ADMINISTRATION POINT.

Period of Use: JANUARY 1 to DECEMBER 31

Place of Use:

<u>ID</u>	Acres	Govt Lot	Qtr Sec	<u>Sec</u>	Twp	Rge	County
1				4	21N	23W	LAKE
2				6	22N	23W	SANDERS
3				7	22N	23W	SANDERS
4				17	22N	23W	LAKE
5				17	22N	23W	SANDERS
6				18	22N	23W	SANDERS
7				20	22N	23W	LAKE
8				29	22N	23W	LAKE
9				32	22N	23W	LAKE
10				33	22N	23W	LAKE
11				1	22N	24W	SANDERS
12				3	23N	24W	SANDERS
13				10	23N	24W	SANDERS
14				15	23N	24W	SANDERS
15				21	23N	24W	SANDERS
16				22	23N	24W	SANDERS

PROPOSED.V1.2015

Place of Use:

<u>ID</u>	Acres Govt Lot	<u>Qtr Sec</u>	<u>Sec</u>	<u>Twp</u>	<u>Rge</u>	County
17			25	23N	24W	SANDERS
18			26	23N	24W	SANDERS
19			27	23N	24W	SANDERS
20			36	23N	24W	SANDERS
21			22	24N	24W	SANDERS
22			27	24N	24W	SANDERS
23			34	24N	24W	SANDERS

Remarks:

THIS WATER RIGHT SHALL BE ADMINISTERED IN ACCORDANCE WITH ARTICLE IV.C THROUGH F OF THE WATER RIGHTS COMPACT AMONG THE CONFEDERATED SALISH AND KOOTENAI TRIBES, THE STATE OF MONTANA, AND THE UNITED STATES OF AMERICA,

THE MAP DATA SOURCE FOR PLACE OF USE AND POINT OF DIVERSION FOR THIS WATER RIGHT ARE CONTAINED IN A GIS DATABASE FILE ENTITLED "CSKT-MT WATER RIGHTS COMPACT." THIS FILE MAY BE DOWNLOADED FROM THE MONTANA STATE LIBRARY (NRIS.MT.GOV) OR OBTAINED IN HARDCOPY FORM FROM THE OFFICE OF THE ENGINEER OF THE FLATHEAD RESERVATION WATER MANAGEMENT BOARD.

THIS IS A NONCONSUMPTIVE INSTREAM FLOW WATER RIGHT; THE PURPOSE AND INSTREAM PLACE OF USE CANNOT BE CHANGED.

THIS WATER RIGHT HAS NO ARTIFICIAL MEANS OF DIVERSION OR CONTROL OF WATER THAT CAN BE USED TO CONTROL, MANIPULATE OR OTHERWISE AFFECT THE QUANTITY OF WATER AVAILABLE TO SATISFY THIS RIGHT; HOWEVER, IMPLEMENTATION OF THIS WATER RIGHT PURSUANT TO ARTICLE IV.C THROUGH F OF COMPACT MAY REQUIRE ARTIFICIAL MEANS OF DIVERSION OR CONTROL.

SEE 30052808 MAP EXHIBIT(S) 1.

Compact Appendix 12: Instream Flow-Other Sites Abstracts

76LJ 30052818 Category: INSTREAM - OTHER

V1.2022_0309 **APPENDIX 12** Page 1 of 2

STATE OF MONTANA DEPARTMENT OF NATURAL RESOURCES AND CONSERVATION

1424 9TH AVENUE P.O.BOX 201601 HELENA, MONTANA 59620-1601

GENERAL ABSTRACT

Water Right Number: 76LJ 30052818 COMPACT

Version: 1 -- ORIGINAL RIGHT

Version Status:

USA (DEPT OF INTERIOR BUREAU OF INDIAN AFF) **Owners:**

IN TRUST FOR CONFEDERATED SALISH & KOOTENAI

TRIBES

OF MONTANA

911 NE 11TH AVENUE PORTLAND, OR 97232-4169

ALL COMMUNICATION SHALL BE COPIED TO THE CSKT TRIBAL CHAIRMAN AS THE

BENEFICIAL OWNER AT PO BOX 278, PABLO, MT 59855-0278.

Priority Date: TIME IMMEMORIAL Purpose (use): FISH AND WILDLIFE

Maximum Flow Rate: 403.95 GPM

> THE MEASUREMENT POINT FOR THIS WATER RIGHT SHALL BE WITHIN LOLO CREEK (SESE SEC 32 T25N R19W) (LAT 47° 52' 45.46" N LONG 114° 1' 59.16" W). THE ENFORCEABLE SCHEDULE COMPLIANCE POINT SHALL BE ADDED TO THIS WATER RIGHT UPON COMPLETION OF THE PROCESS SET FORTH IN

ARTICLE 111.C.1.D.III OF THE WATER RIGHTS COMPACT.

Maximum Volume:

Source Name: LOLO CREEK

> **Source Type:** SURFACE WATER

Point of Diversion and Means of Diversion:

Govt Lot Qtr Sec Twp ΙD <u>Sec</u> Rge County 1 SESE 32 25N 19W LAKE

Period of Diversion: JANUARY 1 TO JANUARY 31 Flow Rate: 134.65 GPM

> FEBRUARY 1 TO FEBRUARY 28 Flow Rate: 134.65 GPM MARCH 1 TO MARCH 31 134.65 GPM Flow Rate: APRIL 1 TO APRIL 30 Flow Rate: 134.65 GPM MAY 1 TO MAY 31 Flow Rate: 269.30 GPM JUNE 1 TO JUNE 30 Flow Rate: 403.95 GPM JULY 1 TO JULY 31 Flow Rate: 269.30 GPM **AUGUST 1 TO AUGUST 31** Flow Rate: 134 65 GPM SEPTEMBER 1 TO SEPTEMBER 30 Flow Rate: 134.65 GPM OCTOBER 1 TO OCTOBER 31 Flow Rate: 134.65 GPM **NOVEMBER 1 TO NOVEMBER 30** Flow Rate: 134.65 GPM **DECEMBER 1 TO DECEMBER 31** Flow Rate: 134.65 GPM

Diversion Means: INSTREAM Diversion Type: PRIMARY

> THE POINT OF DIVERSION IS THE ENFORCEABLE SCHEDULE COMPLIANCE POINT AS SET FORTH IN THE LAW OF ADMINISTRATION CHAPTER II. PART 1.

SECTION 2-1-115 AND MCA 85-20-1902.

JANUARY 1 to DECEMBER 31 Period of Use:

Place of Use:

ID Acres Govt Lot Otr Sec **Twp** Rge **County** Sec 1 32 25N 19W LAKE 2 33 25N 19W LAKE

Remarks:

THE MAP DATA SOURCE FOR PLACE OF USE AND POINT OF DIVERSION FOR THIS WATER RIGHT ARE CONTAINED IN A GIS DATABASE FILE ENTITLED "CSKT-MT WATER RIGHTS COMPACT." THIS FILE MAY BE DOWNLOADED FROM THE MONTANA STATE LIBRARY (NRIS.MT.GOV) OR OBTAINED IN HARDCOPY FORM FROM THE OFFICE OF THE ENGINEER OF THE FLATHEAD RESERVATION WATER MANAGEMENT BOARD.

SEE 30052818 MAP EXHIBIT(S) 1.

PROPOSED.V1.2015

Page 2 of 2

Remarks:

THE EXERCISE OF THIS WATER RIGHT IS SUBJECT TO THE TERMS AND CONDITIONS OF THE WATER RIGHTS COMPACT ENTERED INTO BY THE CONFEDERATED SALISH AND KOOTENAI TRIBES, THE STATE OF MONTANA, AND THE UNITED STATES OF AMERICA.

THE ENFORCEABLE LEVEL OF THIS WATER RIGHT SHALL BE AS DETERMINED BY THE PROCESS SET FORTH IN THE LAW OF ADMINISTRATION, THAT BODY OF LAWS ENACTED BY BOTH THE STATE AND THE TRIBES TO PROVIDE FOR THE ADMINISTRATION OF SURFACE AND GROUNDWATER WITHIN THE RESERVATION AS WELL AS THOSE WATERS THAT APPERTAIN TO THE OPERATION AND MAINTENANCE OF THE FIIP THAT HAVE BEEN DIVERTED OR TRANSPORTED ONTO THE RESERVATION FOR FIIP PURPOSES.

THIS IS A NONCONSUMPTIVE INSTREAM FLOW WATER RIGHT; THE PURPOSE AND INSTREAM PLACE OF USE CANNOT BE CHANGED.

PURSUANT TO ARTICLE III.C.1.D.III OF THE WATER RIGHTS COMPACT ENTERED INTO BY THE CONFEDERATED SALISH AND KOOTENAI TRIBES, THE STATE OF MONTANA, AND THE UNITED STATES OF AMERICA, THE TRIBES HAVE AN INSTREAM FLOW RIGHT FOR THE STREAM REACH IDENTIFIED IN THIS ABSTRACT. THE TRIBES SHALL DEFER THE ENFORCEMENT OF THIS RIGHT UNTIL AN ENFORCEABLE FLOW SCHEDULE FOR THAT RIGHT HAS BEEN ESTABLISHED PURSUANT TO THE PROCESS SET FORTH IN THE LAW OF ADMINISTRATION FOR THE DEVELOPMENT OF SUCH ENFORCEABLE SCHEDULE, WHICH CANNOT OCCUR UNTIL AFTER THE WATER COURT HAS ISSUED ITS FINAL DECREE FOR THE BASIN IN WHICH THIS WATER RIGHT IS LOCATED.

Category: INSTREAM - OTHER

V1.2022_0309 APPENDIX 12

Page 1 of 2

STATE OF MONTANA DEPARTMENT OF NATURAL RESOURCES AND CONSERVATION

1424 9TH AVENUE P.O.BOX 201601 HELENA, MONTANA 59620-1601

GENERAL ABSTRACT

Water Right Number: 76LJ 30052819 COMPACT

Version: 1 -- ORIGINAL RIGHT

Version Status:

Owners: USA (DEPT OF INTERIOR BUREAU OF INDIAN AFF)

IN TRUST FOR CONFEDERATED SALISH & KOOTENAI

TRIBES

OF MONTANA

911 NE 11TH AVENUE PORTLAND, OR 97232-4169

ALL COMMUNICATION SHALL BE COPIED TO THE CSKT TRIBAL CHAIRMAN AS THE

BENEFICIAL OWNER AT PO BOX 278, PABLO, MT 59855-0278.

Priority Date: TIME IMMEMORIAL
Purpose (use): FISH AND WILDLIFE

Maximum Flow Rate: 5.20 CFS

THE MEASUREMENT POINT FOR THIS WATER RIGHT SHALL BE WITHIN YELLOW BAY CREEK (NENE SEC 4 T24N R19W) (LAT 47° 52' 31.10" N LONG 114° 1' 39.98" W). THE ENFORCEABLE SCHEDULE COMPLIANCE POINT SHALL BE ADDED TO THIS WATER RIGHT UPON COMPLETION OF THE PROCESS SET

FORTH IN ARTICLE 111.C.1.D.III OF THE WATER RIGHTS COMPACT.

Maximum Volume:

Source Name: YELLOW BAY CREEK
Source Type: SURFACE WATER

Point of Diversion and Means of Diversion:

<u>ID</u>	Govt Lot	<u>Qtr Sec</u>	<u>Sec</u>	Twp	<u>Rge</u>	County	
1		NENE	4	24N	19W	LAKE	

Period of Diversion: JANUARY 1 TO JANUARY 31	Flow Rate:	1.60 CFS
FEBRUARY 1 TO FEBRUARY 28	Flow Rate:	1.50 CFS
MARCH 1 TO MARCH 31	Flow Rate:	1.60 CFS
APRIL 1 TO APRIL 30	Flow Rate:	1.70 CFS
MAY 1 TO MAY 31	Flow Rate:	3.30 CFS
JUNE 1 TO JUNE 30	Flow Rate:	5.20 CFS
JULY 1 TO JULY 31	Flow Rate:	3.10 CFS
AUGUST 1 TO AUGUST 31	Flow Rate:	1.70 CFS
SEPTEMBER 1 TO SEPTEMBER 30	Flow Rate:	1.70 CFS
OCTOBER 1 TO OCTOBER 31	Flow Rate:	1.70 CFS
NOVEMBER 1 TO NOVEMBER 30	Flow Rate:	1.70 CFS
DECEMBER 1 TO DECEMBER 31	Flow Rate:	1.50 CFS

Diversion Means: INSTREAM **Diversion Type:** PRIMARY

THE POINT OF DIVERSION IS THE ENFORCEABLE SCHEDULE COMPLIANCE POINT AS SET FORTH IN THE LAW OF ADMINISTRATION CHAPTER II. PART 1.

SECTION 2-1-115 AND MCA 85-20-1902.

Period of Use: JANUARY 1 to DECEMBER 31

Place of Use:

<u>ID</u>	Acres Govt Lot	Qtr Sec	<u>Sec</u>	<u>Twp</u>	Rge	County
1			2	24N	19W	LAKE
2			3	24N	19W	LAKE
3			4	24N	19W	LAKE
4			33	25N	19W	LAKE

Remarks:

Page 2 of 2

Remarks:

THE MAP DATA SOURCE FOR PLACE OF USE AND POINT OF DIVERSION FOR THIS WATER RIGHT ARE CONTAINED IN A GIS DATABASE FILE ENTITLED "CSKT-MT WATER RIGHTS COMPACT." THIS FILE MAY BE DOWNLOADED FROM THE MONTANA STATE LIBRARY (NRIS.MT.GOV) OR OBTAINED IN HARDCOPY FORM FROM THE OFFICE OF THE ENGINEER OF THE FLATHEAD RESERVATION WATER MANAGEMENT BOARD.

PURSUANT TO ARTICLE III.C.1.D.III OF THE WATER RIGHTS COMPACT ENTERED INTO BY THE CONFEDERATED SALISH AND KOOTENAI TRIBES, THE STATE OF MONTANA, AND THE UNITED STATES OF AMERICA, THE TRIBES HAVE AN INSTREAM FLOW RIGHT FOR THE STREAM REACH IDENTIFIED IN THIS ABSTRACT. THE TRIBES SHALL DEFER THE ENFORCEMENT OF THIS RIGHT UNTIL AN ENFORCEABLE FLOW SCHEDULE FOR THAT RIGHT HAS BEEN ESTABLISHED PURSUANT TO THE PROCESS SET FORTH IN THE LAW OF ADMINISTRATION FOR THE DEVELOPMENT OF SUCH ENFORCEABLE SCHEDULE, WHICH CANNOT OCCUR UNTIL AFTER THE WATER COURT HAS ISSUED ITS FINAL DECREE FOR THE BASIN IN WHICH THIS WATER RIGHT IS LOCATED.

SEE 30052819 MAP EXHIBIT(S) 1.

THE EXERCISE OF THIS WATER RIGHT IS SUBJECT TO THE TERMS AND CONDITIONS OF THE WATER RIGHTS COMPACT ENTERED INTO BY THE CONFEDERATED SALISH AND KOOTENAI TRIBES, THE STATE OF MONTANA, AND THE UNITED STATES OF AMERICA.

THE ENFORCEABLE LEVEL OF THIS WATER RIGHT SHALL BE AS DETERMINED BY THE PROCESS SET FORTH IN THE LAW OF ADMINISTRATION, THAT BODY OF LAWS ENACTED BY BOTH THE STATE AND THE TRIBES TO PROVIDE FOR THE ADMINISTRATION OF SURFACE AND GROUNDWATER WITHIN THE RESERVATION AS WELL AS THOSE WATERS THAT APPERTAIN TO THE OPERATION AND MAINTENANCE OF THE FIIP THAT HAVE BEEN DIVERTED OR TRANSPORTED ONTO THE RESERVATION FOR FIIP PURPOSES.

THIS IS A NONCONSUMPTIVE INSTREAM FLOW WATER RIGHT; THE PURPOSE AND INSTREAM PLACE OF USE CANNOT BE CHANGED.

Category: INSTREAM - OTHER

V1.2022_0309 **APPENDIX 12** Page 1 of 2

STATE OF MONTANA DEPARTMENT OF NATURAL RESOURCES AND CONSERVATION

1424 9TH AVENUE P.O.BOX 201601 HELENA, MONTANA 59620-1601

GENERAL ABSTRACT

Water Right Number: 76LJ 30052820 COMPACT

Version: 1 -- ORIGINAL RIGHT

Version Status:

USA (DEPT OF INTERIOR BUREAU OF INDIAN AFF) **Owners:**

IN TRUST FOR CONFEDERATED SALISH & KOOTENAI

TRIBES

OF MONTANA

911 NE 11TH AVENUE PORTLAND, OR 97232-4169

ALL COMMUNICATION SHALL BE COPIED TO THE CSKT TRIBAL CHAIRMAN AS THE

BENEFICIAL OWNER AT PO BOX 278, PABLO, MT 59855-0278.

Priority Date: TIME IMMEMORIAL Purpose (use): FISH AND WILDLIFE

Maximum Flow Rate: 4.60 CFS

> THE MEASUREMENT POINT FOR THIS WATER RIGHT SHALL BE WITHIN BLUE BAY CREEK (NESE SEC 21 T24N R19W) (LAT 47° 49' 40.45" N LONG 114° 1' 39.75" W). THE ENFORCEABLE SCHEDULE COMPLIANCE POINT SHALL BE ADDED TO THIS WATER RIGHT UPON COMPLETION OF THE PROCESS SET

FORTH IN ARTICLE 111.C.1.D.III OF THE WATER RIGHTS COMPACT.

Maximum Volume:

Source Name: BLUE BAY CREEK Source Type: SURFACE WATER

Point of Diversion and Means of Diversion:

Govt Lot Qtr Sec <u>Twp</u> ΙD <u>Sec</u> Rge County 1 **NESE** 21 24N 19W LAKE

Period of Diversion: JANUARY 1 TO JANUARY 31 Flow Rate: 1.40 CFS

> FEBRUARY 1 TO FEBRUARY 28 Flow Rate: 1.30 CFS MARCH 1 TO MARCH 31 1.40 CFS Flow Rate: **APRIL 1 TO APRIL 30** Flow Rate: 1.50 CFS Flow Rate: MAY 1 TO MAY 31 2.90 CFS JUNE 1 TO JUNE 30 Flow Rate: 4.60 CFS JULY 1 TO JULY 31 Flow Rate: 2.70 CFS **AUGUST 1 TO AUGUST 31** Flow Rate: 1.50 CFS SEPTEMBER 1 TO SEPTEMBER 30 Flow Rate: 1.50 CFS OCTOBER 1 TO OCTOBER 31 Flow Rate: 1.50 CFS **NOVEMBER 1 TO NOVEMBER 30** Flow Rate: 1.50 CFS **DECEMBER 1 TO DECEMBER 31** Flow Rate: 1.30 CFS

Diversion Means: INSTREAM Diversion Type: PRIMARY

> THE POINT OF DIVERSION IS THE ENFORCEABLE SCHEDULE COMPLIANCE POINT AS SET FORTH IN THE LAW OF ADMINISTRATION CHAPTER II. PART 1.

SECTION 2-1-115 AND MCA 85-20-1902.

Period of Use: JANUARY 1 to DECEMBER 31

Place of Use:

<u>ID</u>	Acres Govt Lot	Qtr Sec	<u>Sec</u>	<u>Twp</u>	Rge	County
1			15	24N	19W	LAKE
2			21	24N	19W	LAKE
3			22	24N	19W	LAKE

Remarks:

THE MAP DATA SOURCE FOR PLACE OF USE AND POINT OF DIVERSION FOR THIS WATER RIGHT ARE CONTAINED IN A GIS DATABASE FILE ENTITLED "CSKT-MT WATER RIGHTS COMPACT." THIS FILE MAY BE DOWNLOADED FROM THE MONTANA STATE LIBRARY (NRIS.MT.GOV) OR OBTAINED IN HARDCOPY FORM FROM THE OFFICE OF THE ENGINEER OF THE FLATHEAD RESERVATION WATER MANAGEMENT BOARD.

Page 2 of 2

Remarks:

THE ENFORCEABLE LEVEL OF THIS WATER RIGHT SHALL BE AS DETERMINED BY THE PROCESS SET FORTH IN THE LAW OF ADMINISTRATION, THAT BODY OF LAWS ENACTED BY BOTH THE STATE AND THE TRIBES TO PROVIDE FOR THE ADMINISTRATION OF SURFACE AND GROUNDWATER WITHIN THE RESERVATION AS WELL AS THOSE WATERS THAT APPERTAIN TO THE OPERATION AND MAINTENANCE OF THE FIIP THAT HAVE BEEN DIVERTED OR TRANSPORTED ONTO THE RESERVATION FOR FIIP PURPOSES.

THE EXERCISE OF THIS WATER RIGHT IS SUBJECT TO THE TERMS AND CONDITIONS OF THE WATER RIGHTS COMPACT ENTERED INTO BY THE CONFEDERATED SALISH AND KOOTENAI TRIBES, THE STATE OF MONTANA, AND THE UNITED STATES OF AMERICA.

PURSUANT TO ARTICLE III.C.1.D.III OF THE WATER RIGHTS COMPACT ENTERED INTO BY THE CONFEDERATED SALISH AND KOOTENAI TRIBES, THE STATE OF MONTANA, AND THE UNITED STATES OF AMERICA, THE TRIBES HAVE AN INSTREAM FLOW RIGHT FOR THE STREAM REACH IDENTIFIED IN THIS ABSTRACT. THE TRIBES SHALL DEFER THE ENFORCEMENT OF THIS RIGHT UNTIL AN ENFORCEABLE FLOW SCHEDULE FOR THAT RIGHT HAS BEEN ESTABLISHED PURSUANT TO THE PROCESS SET FORTH IN THE LAW OF ADMINISTRATION FOR THE DEVELOPMENT OF SUCH ENFORCEABLE SCHEDULE, WHICH CANNOT OCCUR UNTIL AFTER THE WATER COURT HAS ISSUED ITS FINAL DECREE FOR THE BASIN IN WHICH THIS WATER RIGHT IS LOCATED.

THIS IS A NONCONSUMPTIVE INSTREAM FLOW WATER RIGHT; THE PURPOSE AND INSTREAM PLACE OF USE CANNOT BE CHANGED.

SEE 30052820 MAP EXHIBIT(S) 1.

Category: INSTREAM - OTHER

V1.2022_0309 **APPENDIX 12** Page 1 of 2

STATE OF MONTANA

DEPARTMENT OF NATURAL RESOURCES AND CONSERVATION

1424 9TH AVENUE P.O.BOX 201601 HELENA, MONTANA 59620-1601

GENERAL ABSTRACT

Water Right Number: 76LJ 30052821 COMPACT

Version: 1 -- ORIGINAL RIGHT

Version Status:

USA (DEPT OF INTERIOR BUREAU OF INDIAN AFF) **Owners:**

IN TRUST FOR CONFEDERATED SALISH & KOOTENAI

TRIBES

OF MONTANA

911 NE 11TH AVENUE PORTLAND, OR 97232-4169

ALL COMMUNICATION SHALL BE COPIED TO THE CSKT TRIBAL CHAIRMAN AS THE

BENEFICIAL OWNER AT PO BOX 278, PABLO, MT 59855-0278.

Priority Date: TIME IMMEMORIAL Purpose (use): FISH AND WILDLIFE

Maximum Flow Rate: 1.80 CFS

> THE MEASUREMENT POINT FOR THIS WATER RIGHT SHALL BE WITHIN STATION CREEK (SESW SEC 10 T23N R19W) (LAT 47° 45' 44.10" N LONG 114° 1' 8.90" W). THE ENFORCEABLE SCHEDULE COMPLIANCE POINT SHALL BE ADDED TO THIS WATER RIGHT UPON COMPLETION OF THE PROCESS SET

FORTH IN ARTICLE 111.C.1.D.III OF THE WATER RIGHTS COMPACT.

Maximum Volume:

Source Name: STATION CREEK

> **Source Type:** SURFACE WATER

Point of Diversion and Means of Diversion:

<u>m</u>	Govt Lot	<u>Qtr Sec</u>	<u>Sec</u>	Twp	<u>Rge</u>	<u>County</u>	
1		SESW	10	23N	19W	LAKE	

Period of Diversion: JANUARY 1 TO JANUARY 31 Flow Rate: 0.70 CFS FEBRUARY 1 TO FEBRUARY 28 Flow Rate: 0.70 CFS MARCH 1 TO MARCH 31 0.70 CFS Flow Rate: APRIL 1 TO APRIL 30 Flow Rate: 0.80 CFS

MAY 1 TO MAY 31 Flow Rate: 1.50 CFS JUNE 1 TO JUNE 30 Flow Rate: 1.80 CFS JULY 1 TO JULY 31 Flow Rate: 0.90 CFS **AUGUST 1 TO AUGUST 31** Flow Rate: 0.70 CFS SEPTEMBER 1 TO SEPTEMBER 30 Flow Rate: 0.70 CFS OCTOBER 1 TO OCTOBER 31 Flow Rate: 0.70 CFS **NOVEMBER 1 TO NOVEMBER 30** Flow Rate: 0.70 CFS

Diversion Means: INSTREAM Diversion Type: PRIMARY

> THE POINT OF DIVERSION IS THE ENFORCEABLE SCHEDULE COMPLIANCE POINT AS SET FORTH IN THE LAW OF ADMINISTRATION CHAPTER II. PART 1.

Flow Rate:

0.70 CFS

SECTION 2-1-115 AND MCA 85-20-1902.

DECEMBER 1 TO DECEMBER 31

Period of Use: JANUARY 1 to DECEMBER 31

Place of Use:

<u>ID</u>	Acres Govt Lot	Qtr Sec	<u>Sec</u>	<u>Twp</u>	Rge	County
1			10	23N	19W	LAKE
2			14	23N	19W	LAKE
3			15	23N	19W	LAKE

Remarks:

THE MAP DATA SOURCE FOR PLACE OF USE AND POINT OF DIVERSION FOR THIS WATER RIGHT ARE CONTAINED IN A GIS DATABASE FILE ENTITLED "CSKT-MT WATER RIGHTS COMPACT." THIS FILE MAY BE DOWNLOADED FROM THE MONTANA STATE LIBRARY (NRIS.MT.GOV) OR OBTAINED IN HARDCOPY FORM FROM THE OFFICE OF THE ENGINEER OF THE FLATHEAD RESERVATION WATER MANAGEMENT BOARD.

Page 2 of 2

Remarks:

THE EXERCISE OF THIS WATER RIGHT IS SUBJECT TO THE TERMS AND CONDITIONS OF THE WATER RIGHTS COMPACT ENTERED INTO BY THE CONFEDERATED SALISH AND KOOTENAI TRIBES, THE STATE OF MONTANA, AND THE UNITED STATES OF AMERICA.

THIS IS A NONCONSUMPTIVE INSTREAM FLOW WATER RIGHT; THE PURPOSE AND INSTREAM PLACE OF USE CANNOT BE CHANGED.

PURSUANT TO ARTICLE III.C.1.D.III OF THE WATER RIGHTS COMPACT ENTERED INTO BY THE CONFEDERATED SALISH AND KOOTENAI TRIBES, THE STATE OF MONTANA, AND THE UNITED STATES OF AMERICA, THE TRIBES HAVE AN INSTREAM FLOW RIGHT FOR THE STREAM REACH IDENTIFIED IN THIS ABSTRACT. THE TRIBES SHALL DEFER THE ENFORCEMENT OF THIS RIGHT UNTIL AN ENFORCEABLE FLOW SCHEDULE FOR THAT RIGHT HAS BEEN ESTABLISHED PURSUANT TO THE PROCESS SET FORTH IN THE LAW OF ADMINISTRATION FOR THE DEVELOPMENT OF SUCH ENFORCEABLE SCHEDULE, WHICH CANNOT OCCUR UNTIL AFTER THE WATER COURT HAS ISSUED ITS FINAL DECREE FOR THE BASIN IN WHICH THIS WATER RIGHT IS LOCATED.

SEE 30052821 MAP EXHIBIT(S) 1.

THE ENFORCEABLE LEVEL OF THIS WATER RIGHT SHALL BE AS DETERMINED BY THE PROCESS SET FORTH IN THE LAW OF ADMINISTRATION, THAT BODY OF LAWS ENACTED BY BOTH THE STATE AND THE TRIBES TO PROVIDE FOR THE ADMINISTRATION OF SURFACE AND GROUNDWATER WITHIN THE RESERVATION AS WELL AS THOSE WATERS THAT APPERTAIN TO THE OPERATION AND MAINTENANCE OF THE FIIP THAT HAVE BEEN DIVERTED OR TRANSPORTED ONTO THE RESERVATION FOR FIIP PURPOSES.

Category: INSTREAM - OTHER

V1.2022_0309 APPENDIX 12 Page 1 of 2

STATE OF MONTANA
DEPARTMENT OF NATURAL RESOURCES AND CONSERVATION

1424 9TH AVENUE P.O.BOX 201601 HELENA, MONTANA 59620-1601

GENERAL ABSTRACT

Water Right Number: 76LJ 30052822 COMPACT

Version: 1 -- ORIGINAL RIGHT

Version Status:

Owners: USA (DEPT OF INTERIOR BUREAU OF INDIAN AFF)

IN TRUST FOR CONFEDERATED SALISH & KOOTENAI

TRIBES

OF MONTANA

911 NE 11TH AVENUE PORTLAND, OR 97232-4169

ALL COMMUNICATION SHALL BE COPIED TO THE CSKT TRIBAL CHAIRMAN AS THE

BENEFICIAL OWNER AT PO BOX 278, PABLO, MT 59855-0278.

Priority Date: TIME IMMEMORIAL
Purpose (use): FISH AND WILDLIFE

Maximum Flow Rate: 3.60 CFS

THE MEASUREMENT POINT FOR THIS WATER RIGHT SHALL BE WITHIN SKIDOO CREEK (NENE SEC 21 T23N R19W) (LAT 47° 44' 35.42" N LONG 114° 1' 58.79" W). THE ENFORCEABLE SCHEDULE COMPLIANCE POINT SHALL BE ADDED TO THIS WATER RIGHT UPON COMPLETION OF THE PROCESS SET

FORTH IN ARTICLE 111.C.1.D.III OF THE WATER RIGHTS COMPACT.

Maximum Volume:

Source Name: SKIDOO CREEK

Source Type: SURFACE WATER

Point of Diversion and Means of Diversion:

IDGovt LotQtr SecSecTwpRgeCounty1NENE2123N19WLAKE

Period of Diversion: JANUARY 1 TO JANUARY 31 Flow Rate: 1.50 CFS

FEBRUARY 1 TO FEBRUARY 28 Flow Rate: 1.50 CFS MARCH 1 TO MARCH 31 Flow Rate: 1.50 CFS **APRIL 1 TO APRIL 30** Flow Rate: 1.60 CFS MAY 1 TO MAY 31 Flow Rate: 3.10 CFS JUNE 1 TO JUNE 30 Flow Rate: 3.60 CFS JULY 1 TO JULY 31 Flow Rate: 1.70 CFS **AUGUST 1 TO AUGUST 31** Flow Rate: 1.50 CFS SEPTEMBER 1 TO SEPTEMBER 30 Flow Rate: 1.50 CFS OCTOBER 1 TO OCTOBER 31 Flow Rate: 1.50 CFS **NOVEMBER 1 TO NOVEMBER 30** Flow Rate: 1.50 CFS **DECEMBER 1 TO DECEMBER 31** Flow Rate: 1.50 CFS

Diversion Means: INSTREAM **Diversion Type:** PRIMARY

THE POINT OF DIVERSION IS THE ENFORCEABLE SCHEDULE COMPLIANCE POINT AS SET FORTH IN THE LAW OF ADMINISTRATION CHAPTER II. PART 1.

SECTION 2-1-115 AND MCA 85-20-1902.

Period of Use: JANUARY 1 to DECEMBER 31

Place of Use:

ID Acres Govt Lot Otr Sec Rge **County** Sec **Twp** 1 21 23N 19W LAKE 2 22 23N 19W LAKE

Remarks:

THE MAP DATA SOURCE FOR PLACE OF USE AND POINT OF DIVERSION FOR THIS WATER RIGHT ARE CONTAINED IN A GIS DATABASE FILE ENTITLED "CSKT-MT WATER RIGHTS COMPACT." THIS FILE MAY BE DOWNLOADED FROM THE MONTANA STATE LIBRARY (NRIS.MT.GOV) OR OBTAINED IN HARDCOPY FORM FROM THE OFFICE OF THE ENGINEER OF THE FLATHEAD RESERVATION WATER MANAGEMENT BOARD.

Page 2 of 2

Remarks:

THE EXERCISE OF THIS WATER RIGHT IS SUBJECT TO THE TERMS AND CONDITIONS OF THE WATER RIGHTS COMPACT ENTERED INTO BY THE CONFEDERATED SALISH AND KOOTENAI TRIBES, THE STATE OF MONTANA, AND THE UNITED STATES OF AMERICA.

THIS IS A NONCONSUMPTIVE INSTREAM FLOW WATER RIGHT; THE PURPOSE AND INSTREAM PLACE OF USE CANNOT BE CHANGED.

SEE 30052822 MAP EXHIBIT(S) 1.

THE ENFORCEABLE LEVEL OF THIS WATER RIGHT SHALL BE AS DETERMINED BY THE PROCESS SET FORTH IN THE LAW OF ADMINISTRATION, THAT BODY OF LAWS ENACTED BY BOTH THE STATE AND THE TRIBES TO PROVIDE FOR THE ADMINISTRATION OF SURFACE AND GROUNDWATER WITHIN THE RESERVATION AS WELL AS THOSE WATERS THAT APPERTAIN TO THE OPERATION AND MAINTENANCE OF THE FIIP THAT HAVE BEEN DIVERTED OR TRANSPORTED ONTO THE RESERVATION FOR FIIP PURPOSES.

PURSUANT TO ARTICLE III.C.1.D.III OF THE WATER RIGHTS COMPACT ENTERED INTO BY THE CONFEDERATED SALISH AND KOOTENAI TRIBES, THE STATE OF MONTANA, AND THE UNITED STATES OF AMERICA, THE TRIBES HAVE AN INSTREAM FLOW RIGHT FOR THE STREAM REACH IDENTIFIED IN THIS ABSTRACT. THE TRIBES SHALL DEFER THE ENFORCEMENT OF THIS RIGHT UNTIL AN ENFORCEABLE FLOW SCHEDULE FOR THAT RIGHT HAS BEEN ESTABLISHED PURSUANT TO THE PROCESS SET FORTH IN THE LAW OF ADMINISTRATION FOR THE DEVELOPMENT OF SUCH ENFORCEABLE SCHEDULE, WHICH CANNOT OCCUR UNTIL AFTER THE WATER COURT HAS ISSUED ITS FINAL DECREE FOR THE BASIN IN WHICH THIS WATER RIGHT IS LOCATED.

STATE OF MONTANA DEPARTMENT OF NATURAL RESOURCES AND CONSERVATION

1424 9TH AVENUE P.O.BOX 201601 HELENA, MONTANA 59620-1601

GENERAL ABSTRACT

Water Right Number: 76LJ 30052823 COMPACT

Version: 1 -- ORIGINAL RIGHT

Version Status:

USA (DEPT OF INTERIOR BUREAU OF INDIAN AFF) **Owners:**

IN TRUST FOR CONFEDERATED SALISH & KOOTENAI

TRIBES

OF MONTANA

911 NE 11TH AVENUE PORTLAND, OR 97232-4169

ALL COMMUNICATION SHALL BE COPIED TO THE CSKT TRIBAL CHAIRMAN AS THE

BENEFICIAL OWNER AT PO BOX 278, PABLO, MT 59855-0278.

Priority Date: TIME IMMEMORIAL Purpose (use): FISH AND WILDLIFE

Maximum Flow Rate: 314.18 GPM

> THE MEASUREMENT POINT FOR THIS WATER RIGHT SHALL BE WITHIN HOLMES CREEK (NESE SEC 29 T23N R19W) (LAT 47° 43' 22.86" N LONG 114° 3' 4.78" W). THE ENFORCEABLE SCHEDULE COMPLIANCE POINT SHALL BE ADDED TO THIS WATER RIGHT UPON COMPLETION OF THE PROCESS SET

FORTH IN ARTICLE 111.C.1.D.III OF THE WATER RIGHTS COMPACT.

Maximum Volume:

Source Name: HOLMES CREEK

> **Source Type:** SURFACE WATER

Point of Diversion and Means of Diversion:

<u>ID</u>	Govt Lot	Qtr Sec	<u>Sec</u>	<u>Twp</u>	Rge	County
1		NESE	29	23N	19W	LAKE

Period of Diversion: JANUARY 1 TO JANUARY 31 Flow Rate: 134.65 GPM FEBRUARY 1 TO FEBRUARY 28 Flow Rate: 134.65 GPM MARCH 1 TO MARCH 31 134.65 GPM Flow Rate: APRIL 1 TO APRIL 30 Flow Rate: 134.65 GPM MAY 1 TO MAY 31 Flow Rate: 269.30 GPM JUNE 1 TO JUNE 30 Flow Rate: 314.18 GPM JULY 1 TO JULY 31 Flow Rate: 134.65 GPM **AUGUST 1 TO AUGUST 31** Flow Rate: 134 65 GPM SEPTEMBER 1 TO SEPTEMBER 30 134.65 GPM Flow Rate: OCTOBER 1 TO OCTOBER 31 Flow Rate: 134.65 GPM **NOVEMBER 1 TO NOVEMBER 30** Flow Rate: 134.65 GPM

Diversion Means: INSTREAM Diversion Type: PRIMARY

> THE POINT OF DIVERSION IS THE ENFORCEABLE SCHEDULE COMPLIANCE POINT AS SET FORTH IN THE LAW OF ADMINISTRATION CHAPTER II. PART 1.

Flow Rate:

134.65 GPM

SECTION 2-1-115 AND MCA 85-20-1902.

DECEMBER 1 TO DECEMBER 31

Period of Use: JANUARY 1 to DECEMBER 31

Place of Use:

$\overline{\mathbf{ID}}$	Acres	Govt Lot	Qtr Sec	<u>Sec</u>	<u>Twp</u>	Rge	County
1				21	23N	19W	LAKE
2				22	23N	19W	LAKE
3				28	23N	19W	LAKE
4				29	23N	19W	LAKE

Remarks:

Page 2 of 2

Remarks:

THE MAP DATA SOURCE FOR PLACE OF USE AND POINT OF DIVERSION FOR THIS WATER RIGHT ARE CONTAINED IN A GIS DATABASE FILE ENTITLED "CSKT-MT WATER RIGHTS COMPACT." THIS FILE MAY BE DOWNLOADED FROM THE MONTANA STATE LIBRARY (NRIS.MT.GOV) OR OBTAINED IN HARDCOPY FORM FROM THE OFFICE OF THE ENGINEER OF THE FLATHEAD RESERVATION WATER MANAGEMENT BOARD.

SEE 30052823 MAP EXHIBIT(S) 1.

THIS IS A NONCONSUMPTIVE INSTREAM FLOW WATER RIGHT; THE PURPOSE AND INSTREAM PLACE OF USE CANNOT BE CHANGED.

PURSUANT TO ARTICLE III.C.1.D.III OF THE WATER RIGHTS COMPACT ENTERED INTO BY THE CONFEDERATED SALISH AND KOOTENAI TRIBES, THE STATE OF MONTANA, AND THE UNITED STATES OF AMERICA, THE TRIBES HAVE AN INSTREAM FLOW RIGHT FOR THE STREAM REACH IDENTIFIED IN THIS ABSTRACT. THE TRIBES SHALL DEFER THE ENFORCEMENT OF THIS RIGHT UNTIL AN ENFORCEABLE FLOW SCHEDULE FOR THAT RIGHT HAS BEEN ESTABLISHED PURSUANT TO THE PROCESS SET FORTH IN THE LAW OF ADMINISTRATION FOR THE DEVELOPMENT OF SUCH ENFORCEABLE SCHEDULE, WHICH CANNOT OCCUR UNTIL AFTER THE WATER COURT HAS ISSUED ITS FINAL DECREE FOR THE BASIN IN WHICH THIS WATER RIGHT IS LOCATED.

THE EXERCISE OF THIS WATER RIGHT IS SUBJECT TO THE TERMS AND CONDITIONS OF THE WATER RIGHTS COMPACT ENTERED INTO BY THE CONFEDERATED SALISH AND KOOTENAI TRIBES, THE STATE OF MONTANA, AND THE UNITED STATES OF AMERICA.

THE ENFORCEABLE LEVEL OF THIS WATER RIGHT SHALL BE AS DETERMINED BY THE PROCESS SET FORTH IN THE LAW OF ADMINISTRATION, THAT BODY OF LAWS ENACTED BY BOTH THE STATE AND THE TRIBES TO PROVIDE FOR THE ADMINISTRATION OF SURFACE AND GROUNDWATER WITHIN THE RESERVATION AS WELL AS THOSE WATERS THAT APPERTAIN TO THE OPERATION AND MAINTENANCE OF THE FIIP THAT HAVE BEEN DIVERTED OR TRANSPORTED ONTO THE RESERVATION FOR FIIP PURPOSES.

STATE OF MONTANA DEPARTMENT OF NATURAL RESOURCES AND CONSERVATION

1424 9TH AVENUE P.O.BOX 201601 HELENA, MONTANA 59620-1601

GENERAL ABSTRACT

Water Right Number: 76LJ 30052824 COMPACT

Version: 1 -- ORIGINAL RIGHT

Version Status:

Owners: USA (DEPT OF INTERIOR BUREAU OF INDIAN AFF)

IN TRUST FOR CONFEDERATED SALISH & KOOTENAI

TRIBES

OF MONTANA

911 NE 11TH AVENUE PORTLAND, OR 97232-4169

ALL COMMUNICATION SHALL BE COPIED TO THE CSKT TRIBAL CHAIRMAN AS THE

BENEFICIAL OWNER AT PO BOX 278, PABLO, MT 59855-0278.

Priority Date: TIME IMMEMORIAL
Purpose (use): FISH AND WILDLIFE

Maximum Flow Rate: 3.50 CFS

THE MEASUREMENT POINT FOR THIS WATER RIGHT SHALL BE WITHIN MOSS CREEK (NESW SEC 5 T22N R19W) (LAT 47° 41' 39.66" N LONG 114° 3' 53.77" W). THE ENFORCEABLE SCHEDULE COMPLIANCE POINT SHALL BE ADDED TO THIS WATER RIGHT UPON COMPLETION OF THE PROCESS SET FORTH IN

ARTICLE 111.C.1.D.III OF THE WATER RIGHTS COMPACT.

Maximum Volume:

Source Name: MOSS CREEK

Source Type: SURFACE WATER

Point of Diversion and Means of Diversion:

IDGovt LotQtr SecSecTwpRgeCounty1NESW522N19WLAKE

Period of Diversion: JANUARY 1 TO DECEMBER 31 Flow Rate: 3.50 CFS

Diversion Means: INSTREAM **Diversion Type:** PRIMARY

THE POINT OF DIVERSION IS THE ENFORCEABLE SCHEDULE COMPLIANCE POINT AS SET FORTH IN THE LAW OF ADMINISTRATION CHAPTER II. PART 1.

SECTION 2-1-115 AND MCA 85-20-1902.

Period of Use: JANUARY 1 to DECEMBER 31

Place of Use:

<u>ID</u>	Acres Govt l	Lot Qtr Sec	<u>Sec</u>	Twp	Rge	County
1			4	22N	19W	LAKE
2			5	22N	19W	LAKE
3			8	22N	19W	LAKE
4			9	22N	19W	LAKE

Remarks:

THE MAP DATA SOURCE FOR PLACE OF USE AND POINT OF DIVERSION FOR THIS WATER RIGHT ARE CONTAINED IN A GIS DATABASE FILE ENTITLED "CSKT-MT WATER RIGHTS COMPACT." THIS FILE MAY BE DOWNLOADED FROM THE MONTANA STATE LIBRARY (NRIS.MT.GOV) OR OBTAINED IN HARDCOPY FORM FROM THE OFFICE OF THE ENGINEER OF THE FLATHEAD RESERVATION WATER MANAGEMENT BOARD.

SEE 30052824 MAP EXHIBIT(S) 1.

PURSUANT TO ARTICLE III.C.1.D.III OF THE WATER RIGHTS COMPACT ENTERED INTO BY THE CONFEDERATED SALISH AND KOOTENAI TRIBES, THE STATE OF MONTANA, AND THE UNITED STATES OF AMERICA, THE TRIBES HAVE AN INSTREAM FLOW RIGHT FOR THE STREAM REACH IDENTIFIED IN THIS ABSTRACT. THE TRIBES SHALL DEFER THE ENFORCEMENT OF THIS RIGHT UNTIL AN ENFORCEABLE FLOW SCHEDULE FOR THAT RIGHT HAS BEEN ESTABLISHED PURSUANT TO THE PROCESS SET FORTH IN THE LAW OF ADMINISTRATION FOR THE DEVELOPMENT OF SUCH ENFORCEABLE SCHEDULE, WHICH CANNOT OCCUR UNTIL AFTER THE WATER COURT HAS ISSUED ITS FINAL DECREE FOR THE BASIN IN WHICH THIS WATER RIGHT IS LOCATED.

THIS IS A NONCONSUMPTIVE INSTREAM FLOW WATER RIGHT; THE PURPOSE AND INSTREAM PLACE OF USE CANNOT BE CHANGED.

Page 2 of 2

Remarks:

THE ENFORCEABLE LEVEL OF THIS WATER RIGHT SHALL BE AS DETERMINED BY THE PROCESS SET FORTH IN THE LAW OF ADMINISTRATION, THAT BODY OF LAWS ENACTED BY BOTH THE STATE AND THE TRIBES TO PROVIDE FOR THE ADMINISTRATION OF SURFACE AND GROUNDWATER WITHIN THE RESERVATION AS WELL AS THOSE WATERS THAT APPERTAIN TO THE OPERATION AND MAINTENANCE OF THE FIIP THAT HAVE BEEN DIVERTED OR TRANSPORTED ONTO THE RESERVATION FOR FIIP PURPOSES.

THE EXERCISE OF THIS WATER RIGHT IS SUBJECT TO THE TERMS AND CONDITIONS OF THE WATER RIGHTS COMPACT ENTERED INTO BY THE CONFEDERATED SALISH AND KOOTENAI TRIBES, THE STATE OF MONTANA, AND THE UNITED STATES OF AMERICA.

V1.2022_0309 **APPENDIX 12** Page 1 of 2

STATE OF MONTANA

DEPARTMENT OF NATURAL RESOURCES AND CONSERVATION

1424 9TH AVENUE P.O.BOX 201601 HELENA, MONTANA 59620-1601

GENERAL ABSTRACT

Water Right Number: 76LJ 30052825 COMPACT

Version: 1 -- ORIGINAL RIGHT

Version Status:

USA (DEPT OF INTERIOR BUREAU OF INDIAN AFF) **Owners:**

IN TRUST FOR CONFEDERATED SALISH & KOOTENAI

TRIBES

OF MONTANA

911 NE 11TH AVENUE PORTLAND, OR 97232-4169

ALL COMMUNICATION SHALL BE COPIED TO THE CSKT TRIBAL CHAIRMAN AS THE

BENEFICIAL OWNER AT PO BOX 278, PABLO, MT 59855-0278.

Priority Date: TIME IMMEMORIAL Purpose (use): FISH AND WILDLIFE

Maximum Flow Rate: 41.50 CFS

> THE MEASUREMENT POINT FOR THIS WATER RIGHT SHALL BE WITHIN DAYTON CREEK (SESE SEC 4 T24N R21W) (LAT 47° 51' 47.17" N LONG 114° 17' 18.08" W). THE ENFORCEABLE SCHEDULE COMPLIANCE POINT SHALL BE ADDED TO THIS WATER RIGHT UPON COMPLETION OF THE PROCESS SET

FORTH IN ARTICLE 111.C.1.D.III OF THE WATER RIGHTS COMPACT.

Maximum Volume:

Source Name: DAYTON CREEK

> **Source Type:** SURFACE WATER

Point of Diversion and Means of Diversion:

<u>ID</u>	Govt Lot	<u>Qtr Sec</u>	<u>Sec</u>	<u>Twp</u>	<u>Rge</u>	County
1		SESE	4	24N	21W	LAKE

Period of Diversion: JANUARY 1 TO JANUARY 31	Flow Rate:	3.70 CFS
FEBRUARY 1 TO FEBRUARY 28	Flow Rate:	5.40 CFS
MARCH 1 TO MARCH 31	Flow Rate:	8.40 CFS
APRIL 1 TO APRIL 30	Flow Rate:	41.50 CFS
MAY 1 TO MAY 31	Flow Rate:	16.50 CFS
JUNE 1 TO JUNE 30	Flow Rate:	19.50 CFS
JULY 1 TO JULY 31	Flow Rate:	8.00 CFS
AUGUST 1 TO AUGUST 31	Flow Rate:	3.00 CFS
SEPTEMBER 1 TO SEPTEMBER 30	Flow Rate:	2.30 CFS
OCTOBER 1 TO OCTOBER 31	Flow Rate:	1.00 CFS
NOVEMBER 1 TO NOVEMBER 30	Flow Rate:	1.30 CFS
DECEMBER 1 TO DECEMBER 31	Flow Rate:	1.00 CFS

Diversion Means: INSTREAM Diversion Type: PRIMARY

> THE POINT OF DIVERSION IS THE ENFORCEABLE SCHEDULE COMPLIANCE POINT AS SET FORTH IN THE LAW OF ADMINISTRATION CHAPTER II. PART 1.

SECTION 2-1-115 AND MCA 85-20-1902.

Period of Use: JANUARY 1 to DECEMBER 31

Place of Use:

<u>ID</u>	Acres	Govt Lot	Qtr Sec	<u>Sec</u>	Twp	Rge	County
1				4	24N	21W	LAKE
2				5	24N	21W	LAKE
3				9	24N	21W	LAKE
4				10	24N	21W	LAKE
5				33	25N	21W	LAKE

Remarks:

Page 2 of 2

Remarks:

THE MAP DATA SOURCE FOR PLACE OF USE AND POINT OF DIVERSION FOR THIS WATER RIGHT ARE CONTAINED IN A GIS DATABASE FILE ENTITLED "CSKT-MT WATER RIGHTS COMPACT." THIS FILE MAY BE DOWNLOADED FROM THE MONTANA STATE LIBRARY (NRIS.MT.GOV) OR OBTAINED IN HARDCOPY FORM FROM THE OFFICE OF THE ENGINEER OF THE FLATHEAD RESERVATION WATER MANAGEMENT BOARD.

THE EXERCISE OF THIS WATER RIGHT IS SUBJECT TO THE TERMS AND CONDITIONS OF THE WATER RIGHTS COMPACT ENTERED INTO BY THE CONFEDERATED SALISH AND KOOTENAI TRIBES, THE STATE OF MONTANA, AND THE UNITED STATES OF AMERICA.

THIS IS A NONCONSUMPTIVE INSTREAM FLOW WATER RIGHT; THE PURPOSE AND INSTREAM PLACE OF USE CANNOT BE CHANGED.

THE ENFORCEABLE LEVEL OF THIS WATER RIGHT SHALL BE AS DETERMINED BY THE PROCESS SET FORTH IN THE LAW OF ADMINISTRATION, THAT BODY OF LAWS ENACTED BY BOTH THE STATE AND THE TRIBES TO PROVIDE FOR THE ADMINISTRATION OF SURFACE AND GROUNDWATER WITHIN THE RESERVATION AS WELL AS THOSE WATERS THAT APPERTAIN TO THE OPERATION AND MAINTENANCE OF THE FIIP THAT HAVE BEEN DIVERTED OR TRANSPORTED ONTO THE RESERVATION FOR FIIP PURPOSES.

SEE 30052825 MAP EXHIBIT(S) 1.

PURSUANT TO ARTICLE III.C.1.D.III OF THE WATER RIGHTS COMPACT ENTERED INTO BY THE CONFEDERATED SALISH AND KOOTENAI TRIBES, THE STATE OF MONTANA, AND THE UNITED STATES OF AMERICA, THE TRIBES HAVE AN INSTREAM FLOW RIGHT FOR THE STREAM REACH IDENTIFIED IN THIS ABSTRACT. THE TRIBES SHALL DEFER THE ENFORCEMENT OF THIS RIGHT UNTIL AN ENFORCEABLE FLOW SCHEDULE FOR THAT RIGHT HAS BEEN ESTABLISHED PURSUANT TO THE PROCESS SET FORTH IN THE LAW OF ADMINISTRATION FOR THE DEVELOPMENT OF SUCH ENFORCEABLE SCHEDULE, WHICH CANNOT OCCUR UNTIL AFTER THE WATER COURT HAS ISSUED ITS FINAL DECREE FOR THE BASIN IN WHICH THIS WATER RIGHT IS LOCATED.

STATE OF MONTANA DEPARTMENT OF NATURAL RESOURCES AND CONSERVATION

1424 9TH AVENUE P.O.BOX 201601 HELENA, MONTANA 59620-1601

GENERAL ABSTRACT

Water Right Number: 76LJ 30052826 COMPACT

Version: 1 -- ORIGINAL RIGHT

Version Status:

Owners: USA (DEPT OF INTERIOR BUREAU OF INDIAN AFF)

IN TRUST FOR CONFEDERATED SALISH & KOOTENAI

TRIBES

OF MONTANA

911 NE 11TH AVENUE PORTLAND, OR 97232-4169

ALL COMMUNICATION SHALL BE COPIED TO THE CSKT TRIBAL CHAIRMAN AS THE

BENEFICIAL OWNER AT PO BOX 278, PABLO, MT 59855-0278.

Priority Date: TIME IMMEMORIAL
Purpose (use): FISH AND WILDLIFE

Maximum Flow Rate: 1.18 CFS

THE MEASUREMENT POINT FOR THIS WATER RIGHT SHALL BE WITHIN PROCTOR CREEK (SESE SEC 4 T24N R21W) {LAT 47° 51 ' 56.20" N LONG 114° 17' 15.81" W). THE ENFORCEABLE SCHEDULE COMPLIANCE POINT SHALL BE ADDED TO THIS WATER RIGHT UPON COMPLETION OF THE PROCESS SET

FORTH IN ARTICLE 111.C.1.D.III OF THE WATER RIGHTS COMPACT.

Maximum Volume:

Source Name: PROCTOR CREEK
Source Type: SURFACE WATER

Point of Diversion and Means of Diversion:

<u>ID</u>	Govt Lot	<u>Qtr Sec</u>	<u>Sec</u>	Twp	<u>Rge</u>	County	
1		SESE	4	24N	21W	LAKE	

Period of Diversion: JANUARY 1 TO JANUARY 31	Flow Rate:	0.11 CFS
FEBRUARY 1 TO FEBRUARY 28	Flow Rate:	0.15 CFS
MARCH 1 TO MARCH 31	Flow Rate:	0.24 CFS
APRIL 1 TO APRIL 30	Flow Rate:	1.18 CFS
MAY 1 TO MAY 31	Flow Rate:	0.47 CFS
JUNE 1 TO JUNE 30	Flow Rate:	0.55 CFS
JULY 1 TO JULY 31	Flow Rate:	0.23 CFS
AUGUST 1 TO AUGUST 31	Flow Rate:	0.08 CFS
SEPTEMBER 1 TO SEPTEMBER 30	Flow Rate:	0.06 CFS
OCTOBER 1 TO OCTOBER 31	Flow Rate:	0.03 CFS
NOVEMBER 1 TO NOVEMBER 30	Flow Rate:	0.04 CFS
DECEMBER 1 TO DECEMBER 31	Flow Rate:	0.03 CFS

Diversion Means: INSTREAM **Diversion Type:** PRIMARY

THE POINT OF DIVERSION IS THE ENFORCEABLE SCHEDULE COMPLIANCE POINT AS SET FORTH IN THE LAW OF ADMINISTRATION CHAPTER II. PART 1.

SECTION 2-1-115 AND MCA 85-20-1902.

Period of Use: JANUARY 1 to DECEMBER 31

Place of Use:

$\overline{\mathbf{ID}}$	<u>Acres</u>	Govt Lot	Qtr Sec	<u>Sec</u>	<u>Twp</u>	Rge	County
1				3	24N	21W	LAKE
2				4	24N	21W	LAKE
3				33	25N	21W	LAKE
4				34	25N	21W	LAKE

Remarks:

Page 2 of 2

Remarks:

THE MAP DATA SOURCE FOR PLACE OF USE AND POINT OF DIVERSION FOR THIS WATER RIGHT ARE CONTAINED IN A GIS DATABASE FILE ENTITLED "CSKT-MT WATER RIGHTS COMPACT." THIS FILE MAY BE DOWNLOADED FROM THE MONTANA STATE LIBRARY (NRIS.MT.GOV) OR OBTAINED IN HARDCOPY FORM FROM THE OFFICE OF THE ENGINEER OF THE FLATHEAD RESERVATION WATER MANAGEMENT BOARD.

THIS IS A NONCONSUMPTIVE INSTREAM FLOW WATER RIGHT; THE PURPOSE AND INSTREAM PLACE OF USE CANNOT BE CHANGED.

SEE 30052826 MAP EXHIBIT(S) 1.

THE EXERCISE OF THIS WATER RIGHT IS SUBJECT TO THE TERMS AND CONDITIONS OF THE WATER RIGHTS COMPACT ENTERED INTO BY THE CONFEDERATED SALISH AND KOOTENAI TRIBES, THE STATE OF MONTANA, AND THE UNITED STATES OF AMERICA.

PURSUANT TO ARTICLE III.C.1.D.III OF THE WATER RIGHTS COMPACT ENTERED INTO BY THE CONFEDERATED SALISH AND KOOTENAI TRIBES, THE STATE OF MONTANA, AND THE UNITED STATES OF AMERICA, THE TRIBES HAVE AN INSTREAM FLOW RIGHT FOR THE STREAM REACH IDENTIFIED IN THIS ABSTRACT. THE TRIBES SHALL DEFER THE ENFORCEMENT OF THIS RIGHT UNTIL AN ENFORCEABLE FLOW SCHEDULE FOR THAT RIGHT HAS BEEN ESTABLISHED PURSUANT TO THE PROCESS SET FORTH IN THE LAW OF ADMINISTRATION FOR THE DEVELOPMENT OF SUCH ENFORCEABLE SCHEDULE, WHICH CANNOT OCCUR UNTIL AFTER THE WATER COURT HAS ISSUED ITS FINAL DECREE FOR THE BASIN IN WHICH THIS WATER RIGHT IS LOCATED.

THE ENFORCEABLE LEVEL OF THIS WATER RIGHT SHALL BE AS DETERMINED BY THE PROCESS SET FORTH IN THE LAW OF ADMINISTRATION, THAT BODY OF LAWS ENACTED BY BOTH THE STATE AND THE TRIBES TO PROVIDE FOR THE ADMINISTRATION OF SURFACE AND GROUNDWATER WITHIN THE RESERVATION AS WELL AS THOSE WATERS THAT APPERTAIN TO THE OPERATION AND MAINTENANCE OF THE FIIP THAT HAVE BEEN DIVERTED OR TRANSPORTED ONTO THE RESERVATION FOR FIIP PURPOSES.

STATE OF MONTANA

DEPARTMENT OF NATURAL RESOURCES AND CONSERVATION

1424 9TH AVENUE P.O.BOX 201601 HELENA, MONTANA 59620-1601

GENERAL ABSTRACT

Water Right Number: 76LJ 30052827 COMPACT

Version: 1 -- ORIGINAL RIGHT

Version Status:

USA (DEPT OF INTERIOR BUREAU OF INDIAN AFF) **Owners:**

IN TRUST FOR CONFEDERATED SALISH & KOOTENAI

TRIBES

OF MONTANA

911 NE 11TH AVENUE PORTLAND, OR 97232-4169

ALL COMMUNICATION SHALL BE COPIED TO THE CSKT TRIBAL CHAIRMAN AS THE

BENEFICIAL OWNER AT PO BOX 278, PABLO, MT 59855-0278.

Priority Date: TIME IMMEMORIAL Purpose (use): FISH AND WILDLIFE

Maximum Flow Rate: 12,700.00 CFS

> THE MEASUREMENT POINT FOR THIS WATER RIGHT SHALL BE WITHIN THE FLATHEAD RIVER (NESE SEC 11 T22N R21W) (LAT 47° 40' 46.85" N LONG 114° 14' 41.72" W). THE ENFORCEABLE SCHEDULE COMPLIANCE POINT SHALL BE ADDED TO THIS WATER RIGHT UPON COMPLETION OF THE PROCESS SET

FORTH IN ARTICLE 111.C.1.D.III OF THE WATER RIGHTS COMPACT.

Maximum Volume:

Source Name: FLATHFAD RIVER **Source Type:** SURFACE WATER

Point of Diversion and Means of Diversion:

<u>Sec</u> **Govt Lot Qtr Sec** <u>Twp</u> ΙD Rge County 1 **NESE** 22N 21W LAKE 11

Period of Diversion: JANUARY 1 TO JANUARY 31 Flow Rate: 3,200.00 CFS

> FEBRUARY 1 TO FEBRUARY 28 Flow Rate: 3,200.00 CFS MARCH 1 TO MARCH 31 Flow Rate: 3,200.00 CFS APRIL 1 TO APRIL 30 Flow Rate: 3,620.00 CFS 10,702.00 MAY 1 TO MAY 31 Flow Rate:

CFS

JUNE 1 TO JUNE 30 Flow Rate: 12,700.00

CFS

JULY 1 TO JULY 31 Flow Rate: 7,252.00 CFS AUGUST 1 TO AUGUST 31 Flow Rate: 3,200.00 CFS SEPTEMBER 1 TO SEPTEMBER 30 Flow Rate: 3,200.00 CFS OCTOBER 1 TO OCTOBER 31 Flow Rate: 3,200.00 CFS **NOVEMBER 1 TO NOVEMBER 30** Flow Rate: 3,200.00 CFS **DECEMBER 1 TO DECEMBER 31** Flow Rate: 3,200.00 CFS

Diversion Means: INSTREAM Diversion Type: PRIMARY

> THE POINT OF DIVERSION IS THE ENFORCEABLE SCHEDULE COMPLIANCE POINT AS SET FORTH IN THE LAW OF ADMINISTRATION CHAPTER II. PART 1.

SECTION 2-1-115 AND MCA 85-20-1902.

Period of Use: JANUARY 1 to DECEMBER 31

Place of Use:

<u>ID</u>	<u>Acres</u>	Govt Lot	Qtr Sec	<u>Sec</u>	<u>Twp</u>	Rge	County
1				2	20N	22W	LAKE
2				2	20N	22W	SANDERS
3				11	20N	22W	LAKE
4				11	20N	22W	SANDERS
5				13	20N	22W	LAKE
6				13	20N	22W	SANDERS
7				14	20N	22W	LAKE
8				14	20N	22W	SANDERS
9				15	20N	22W	LAKE
10				15	20N	22W	SANDERS

PROPOSED.V1.2015

Place of Use:

<u>ID</u>	Acres	Govt Lot	Qtr Sec	<u>Sec</u>	Twp	Rge	County
11				22	20N	22W	LAKE
12				22	20N	22W	SANDERS
13				23	20N	22W	LAKE
14				23	20N	22W	SANDERS
15				6	21N	21W	LAKE
16				7	21N	21W	LAKE
17				7	21N	21W	SANDERS
18				8	21N	21W	LAKE
19				8	21N	21W	SANDERS
20				18	21N	21W	LAKE
21				18	21N	21W	SANDERS
22				19	21N	21W	LAKE
23				19	21N	21W	SANDERS
24				30	21N	21W	LAKE
25				30	21N	21W	SANDERS
26				1	21N	22W	LAKE
27				12	21N	22W	LAKE
28				12	21N	22W	SANDERS
29				25	21N	22W	LAKE
30				25	21N	22W	SANDERS
31				36	21N	22W	LAKE
32				36	21N	22W	SANDERS
33				10	22N	21W	LAKE
34				11	22N	21W	LAKE
35				15	22N	21W	LAKE
36				19	22N	21W	LAKE
37				20	22N	21W	LAKE
38				21	22N	21W	LAKE
39				22	22N	21W	LAKE
40				24	22N	22W	LAKE
41				25	22N	22W	LAKE
42				36	22N	22W	LAKE

Remarks:

THE MAP DATA SOURCE FOR PLACE OF USE AND POINT OF DIVERSION FOR THIS WATER RIGHT ARE CONTAINED IN A GIS DATABASE FILE ENTITLED "CSKT-MT WATER RIGHTS COMPACT." THIS FILE MAY BE DOWNLOADED FROM THE MONTANA STATE LIBRARY (NRIS.MT.GOV) OR OBTAINED IN HARDCOPY FORM FROM THE OFFICE OF THE ENGINEER OF THE FLATHEAD RESERVATION WATER MANAGEMENT BOARD.

THE ENFORCEABLE LEVEL OF THIS WATER RIGHT SHALL BE AS DETERMINED BY THE PROCESS SET FORTH IN THE LAW OF ADMINISTRATION, THAT BODY OF LAWS ENACTED BY BOTH THE STATE AND THE TRIBES TO PROVIDE FOR THE ADMINISTRATION OF SURFACE AND GROUNDWATER WITHIN THE RESERVATION AS WELL AS THOSE WATERS THAT APPERTAIN TO THE OPERATION AND MAINTENANCE OF THE FIIP THAT HAVE BEEN DIVERTED OR TRANSPORTED ONTO THE RESERVATION FOR FIIP PURPOSES.

PURSUANT TO ARTICLE III.C.1.D.III OF THE WATER RIGHTS COMPACT ENTERED INTO BY THE CONFEDERATED SALISH AND KOOTENAI TRIBES, THE STATE OF MONTANA, AND THE UNITED STATES OF AMERICA, THE TRIBES HAVE AN INSTREAM FLOW RIGHT FOR THE STREAM REACH IDENTIFIED IN THIS ABSTRACT. THE TRIBES SHALL DEFER THE ENFORCEMENT OF THIS RIGHT UNTIL AN ENFORCEABLE FLOW SCHEDULE FOR THAT RIGHT HAS BEEN ESTABLISHED PURSUANT TO THE PROCESS SET FORTH IN THE LAW OF ADMINISTRATION FOR THE DEVELOPMENT OF SUCH ENFORCEABLE SCHEDULE, WHICH CANNOT OCCUR UNTIL AFTER THE WATER COURT HAS ISSUED ITS FINAL DECREE FOR THE BASIN IN WHICH THIS WATER RIGHT IS LOCATED.

THE EXERCISE OF THIS WATER RIGHT IS SUBJECT TO THE TERMS AND CONDITIONS OF THE WATER RIGHTS COMPACT ENTERED INTO BY THE CONFEDERATED SALISH AND KOOTENAI TRIBES, THE STATE OF MONTANA, AND THE UNITED STATES OF AMERICA.

SEE 30052827 MAP EXHIBIT(S) 1 THROUGH 6.

THIS IS A NONCONSUMPTIVE INSTREAM FLOW WATER RIGHT; THE PURPOSE AND INSTREAM PLACE OF USE CANNOT BE CHANGED.

V1.2022_0309 Category: INSTREAM - OTHER **APPENDIX 12**

Page 1 of 2

STATE OF MONTANA DEPARTMENT OF NATURAL RESOURCES AND CONSERVATION

1424 9TH AVENUE P.O.BOX 201601 HELENA, MONTANA 59620-1601

GENERAL ABSTRACT

Water Right Number: 76L 30052828 COMPACT

Version: 1 -- ORIGINAL RIGHT

Version Status:

USA (DEPT OF INTERIOR BUREAU OF INDIAN AFF) **Owners:**

IN TRUST FOR CONFEDERATED SALISH & KOOTENAI

TRIBES

OF MONTANA

911 NE 11TH AVENUE PORTLAND, OR 97232-4169

ALL COMMUNICATION SHALL BE COPIED TO THE CSKT TRIBAL CHAIRMAN AS THE

BENEFICIAL OWNER AT PO BOX 278, PABLO, MT 59855-0278.

Priority Date: TIME IMMEMORIAL Purpose (use): FISH AND WILDLIFE

Maximum Flow Rate: 33.40 CFS

> THE MEASUREMENT POINT FOR THIS WATER RIGHT SHALL BE WITHIN WHITE EARTH CREEK (NWNW SEC 36 T22N R22W) (LAT 47° 37' 49.43" N LONG 114° 22' 4.42" W). THE ENFORCEABLE SCHEDULE COMPLIANCE POINT SHALL BE ADDED TO THIS WATER RIGHT UPON COMPLETION OF THE PROCESS SET

FORTH IN ARTICLE 111.C.1.D.III OF THE WATER RIGHTS COMPACT.

Maximum Volume:

Source Name: WHITE EARTH CREEK **Source Type:** SURFACE WATER

Point of Diversion and Means of Diversion:

<u>ID</u>	Govt Lot	Qtr Sec	<u>Sec</u>	Twp	<u>Rge</u>	County
1		NWNW	36	22N	22W	LAKE

Period of Diversion: JANUARY 1 TO JANUARY 31	Flow Rate:	3.00 CFS
FEBRUARY 1 TO FEBRUARY 28	Flow Rate:	4.30 CFS
MARCH 1 TO MARCH 31	Flow Rate:	6.80 CFS
APRIL 1 TO APRIL 30	Flow Rate:	33.40 CFS
MAY 1 TO MAY 31	Flow Rate:	13.30 CFS
JUNE 1 TO JUNE 30	Flow Rate:	15.70 CFS
JULY 1 TO JULY 31	Flow Rate:	6.50 CFS
AUGUST 1 TO AUGUST 31	Flow Rate:	2.40 CFS
SEPTEMBER 1 TO SEPTEMBER 30	Flow Rate:	1.90 CFS
OCTOBER 1 TO OCTOBER 31	Flow Rate:	0.80 CFS
NOVEMBER 1 TO NOVEMBER 30	Flow Rate:	1.10 CFS
DECEMBER 1 TO DECEMBER 31	Flow Rate:	0.80 CFS

Diversion Means: INSTREAM Diversion Type: PRIMARY

> THE POINT OF DIVERSION IS THE ENFORCEABLE SCHEDULE COMPLIANCE POINT AS SET FORTH IN THE LAW OF ADMINISTRATION CHAPTER II. PART 1.

SECTION 2-1-115 AND MCA 85-20-1902.

Period of Use: JANUARY 1 to DECEMBER 31

Place of Use:

<u>ID</u>	Acres Govt Lot	Qtr Sec	<u>Sec</u>	Twp	Rge	County
1			2	22N	22W	LAKE
2			11	22N	22W	LAKE
3			14	22N	22W	LAKE
4			23	22N	22W	LAKE
5			26	22N	22W	LAKE
6			35	22N	22W	LAKE
7			36	22N	22W	LAKE
8			29	23N	22W	LAKE
9			30	23N	22W	LAKE
10			32	23N	22W	LAKE
11			33	23N	22W	LAKE
12			34	23N	22W	LAKE

PROPOSED.V1.2015

Page 2 of 2

Place of Use:

<u>ID</u>	<u>Acres</u>	Govt Lot	Qtr Sec	<u>Sec</u>	<u>Twp</u>	Rge	County
13				35	23N	22W	LAKE

Remarks:

THE MAP DATA SOURCE FOR PLACE OF USE AND POINT OF DIVERSION FOR THIS WATER RIGHT ARE CONTAINED IN A GIS DATABASE FILE ENTITLED "CSKT-MT WATER RIGHTS COMPACT." THIS FILE MAY BE DOWNLOADED FROM THE MONTANA STATE LIBRARY (NRIS.MT.GOV) OR OBTAINED IN HARDCOPY FORM FROM THE OFFICE OF THE ENGINEER OF THE FLATHEAD RESERVATION WATER MANAGEMENT BOARD.

THE EXERCISE OF THIS WATER RIGHT IS SUBJECT TO THE TERMS AND CONDITIONS OF THE WATER RIGHTS COMPACT ENTERED INTO BY THE CONFEDERATED SALISH AND KOOTENAI TRIBES, THE STATE OF MONTANA, AND THE UNITED STATES OF AMERICA.

THE ENFORCEABLE LEVEL OF THIS WATER RIGHT SHALL BE AS DETERMINED BY THE PROCESS SET FORTH IN THE LAW OF ADMINISTRATION, THAT BODY OF LAWS ENACTED BY BOTH THE STATE AND THE TRIBES TO PROVIDE FOR THE ADMINISTRATION OF SURFACE AND GROUNDWATER WITHIN THE RESERVATION AS WELL AS THOSE WATERS THAT APPERTAIN TO THE OPERATION AND MAINTENANCE OF THE FIIP THAT HAVE BEEN DIVERTED OR TRANSPORTED ONTO THE RESERVATION FOR FIIP PURPOSES

PURSUANT TO ARTICLE III.C.1.D.III OF THE WATER RIGHTS COMPACT ENTERED INTO BY THE CONFEDERATED SALISH AND KOOTENAI TRIBES, THE STATE OF MONTANA, AND THE UNITED STATES OF AMERICA, THE TRIBES HAVE AN INSTREAM FLOW RIGHT FOR THE STREAM REACH IDENTIFIED IN THIS ABSTRACT. THE TRIBES SHALL DEFER THE ENFORCEMENT OF THIS RIGHT UNTIL AN ENFORCEABLE FLOW SCHEDULE FOR THAT RIGHT HAS BEEN ESTABLISHED PURSUANT TO THE PROCESS SET FORTH IN THE LAW OF ADMINISTRATION FOR THE DEVELOPMENT OF SUCH ENFORCEABLE SCHEDULE, WHICH CANNOT OCCUR UNTIL AFTER THE WATER COURT HAS ISSUED ITS FINAL DECREE FOR THE BASIN IN WHICH THIS WATER RIGHT IS LOCATED.

THIS IS A NONCONSUMPTIVE INSTREAM FLOW WATER RIGHT; THE PURPOSE AND INSTREAM PLACE OF USE CANNOT BE CHANGED.

SEE 30052828 MAP EXHIBIT(S) 1.

STATE OF MONTANA DEPARTMENT OF NATURAL RESOURCES AND CONSERVATION

1424 9TH AVENUE P.O.BOX 201601 HELENA, MONTANA 59620-1601

GENERAL ABSTRACT

Water Right Number: 76L 30052829 COMPACT

Version: 1 -- ORIGINAL RIGHT

Version Status:

USA (DEPT OF INTERIOR BUREAU OF INDIAN AFF) **Owners:**

IN TRUST FOR CONFEDERATED SALISH & KOOTENAI

TRIBES

OF MONTANA

911 NE 11TH AVENUE PORTLAND, OR 97232-4169

ALL COMMUNICATION SHALL BE COPIED TO THE CSKT TRIBAL CHAIRMAN AS THE

BENEFICIAL OWNER AT PO BOX 278, PABLO, MT 59855-0278.

Priority Date: TIME IMMEMORIAL Purpose (use): FISH AND WILDLIFE

Maximum Flow Rate: 18.90 CFS

> THE MEASUREMENT POINT FOR THIS WATER RIGHT SHALL BE WITHIN SPRING CREEK (NWSE SEC 15 T20N R20W) (LAT 47° 29' 32.45" N LONG 114° 7' 37.91" W). THE ENFORCEABLE SCHEDULE COMPLIANCE POINT SHALL BE ADDED TO THIS WATER RIGHT UPON COMPLETION OF THE PROCESS SET

FORTH IN ARTICLE 111.C.1.D.III OF THE WATER RIGHTS COMPACT.

Maximum Volume:

Source Name: SPRING CREEK

> **Source Type:** SURFACE WATER

> > ALSO KNOWN AS RONAN SPRING CREEK

THE SOURCE IS A TRIBUTARY OF CROW CREEK.

Point of Diversion and Means of Diversion:

<u>ID</u>	Govt Lot	Qtr Sec	<u>Sec</u>	<u>Twp</u>	Rge	County
1		NWSE	15	20N	20W	LAKE

Period of Diversion: JANUARY 1 TO JANUARY 31 Flow Rate: 16.00 CFS FEBRUARY 1 TO FEBRUARY 28 Flow Rate: 16.60 CFS MARCH 1 TO MARCH 31 Flow Rate: 10.90 CFS APRIL 1 TO APRIL 30 Flow Rate: 11.80 CFS MAY 1 TO MAY 31 Flow Rate: 12.20 CFS JUNE 1 TO JUNE 30 Flow Rate: 13.20 CFS JULY 1 TO JULY 31 Flow Rate: 15.10 CFS **AUGUST 1 TO AUGUST 31** Flow Rate: 14.50 CFS SEPTEMBER 1 TO SEPTEMBER 30 Flow Rate: 15.60 CFS OCTOBER 1 TO OCTOBER 31 Flow Rate: 16.10 CFS **NOVEMBER 1 TO NOVEMBER 30** Flow Rate: 14.20 CFS **DECEMBER 1 TO DECEMBER 31** Flow Rate: 18.90 CFS

Diversion Means: INSTREAM Diversion Type: PRIMARY

> THE POINT OF DIVERSION IS THE ENFORCEABLE SCHEDULE COMPLIANCE POINT AS SET FORTH IN THE LAW OF ADMINISTRATION CHAPTER II. PART 1.

SECTION 2-1-115 AND MCA 85-20-1902.

Period of Use: JANUARY 1 to DECEMBER 31

Place of Use:

<u>ID</u>	Acres	Govt Lot	Qtr Sec	<u>Sec</u>	Twp	<u>Rge</u>	County
1				1	20N	20W	LAKE
2				2	20N	20W	LAKE
3				11	20N	20W	LAKE
4				14	20N	20W	LAKE
5				15	20N	20W	LAKE
6				31	21N	19W	LAKE
7				36	21N	20W	LAKE

Page 2 of 2

Remarks

THE MAP DATA SOURCE FOR PLACE OF USE AND POINT OF DIVERSION FOR THIS WATER RIGHT ARE CONTAINED IN A GIS DATABASE FILE ENTITLED "CSKT-MT WATER RIGHTS COMPACT." THIS FILE MAY BE DOWNLOADED FROM THE MONTANA STATE LIBRARY (NRIS.MT.GOV) OR OBTAINED IN HARDCOPY FORM FROM THE OFFICE OF THE ENGINEER OF THE FLATHEAD RESERVATION WATER MANAGEMENT BOARD.

THE ENFORCEABLE LEVEL OF THIS WATER RIGHT SHALL BE AS DETERMINED BY THE PROCESS SET FORTH IN THE LAW OF ADMINISTRATION, THAT BODY OF LAWS ENACTED BY BOTH THE STATE AND THE TRIBES TO PROVIDE FOR THE ADMINISTRATION OF SURFACE AND GROUNDWATER WITHIN THE RESERVATION AS WELL AS THOSE WATERS THAT APPERTAIN TO THE OPERATION AND MAINTENANCE OF THE FIIP THAT HAVE BEEN DIVERTED OR TRANSPORTED ONTO THE RESERVATION FOR FIIP PURPOSES.

THIS IS A NONCONSUMPTIVE INSTREAM FLOW WATER RIGHT; THE PURPOSE AND INSTREAM PLACE OF USE CANNOT BE CHANGED.

PURSUANT TO ARTICLE III.C.1.D.III OF THE WATER RIGHTS COMPACT ENTERED INTO BY THE CONFEDERATED SALISH AND KOOTENAI TRIBES, THE STATE OF MONTANA, AND THE UNITED STATES OF AMERICA, THE TRIBES HAVE AN INSTREAM FLOW RIGHT FOR THE STREAM REACH IDENTIFIED IN THIS ABSTRACT. THE TRIBES SHALL DEFER THE ENFORCEMENT OF THIS RIGHT UNTIL AN ENFORCEABLE FLOW SCHEDULE FOR THAT RIGHT HAS BEEN ESTABLISHED PURSUANT TO THE PROCESS SET FORTH IN THE LAW OF ADMINISTRATION FOR THE DEVELOPMENT OF SUCH ENFORCEABLE SCHEDULE, WHICH CANNOT OCCUR UNTIL AFTER THE WATER COURT HAS ISSUED ITS FINAL DECREE FOR THE BASIN IN WHICH THIS WATER RIGHT IS LOCATED.

THE EXERCISE OF THIS WATER RIGHT IS SUBJECT TO THE TERMS AND CONDITIONS OF THE WATER RIGHTS COMPACT ENTERED INTO BY THE CONFEDERATED SALISH AND KOOTENAI TRIBES, THE STATE OF MONTANA, AND THE UNITED STATES OF AMERICA.

SEE 30052829 MAP EXHIBIT(S) 1.

76L 30052830 Category: INSTREAM - OTHER V1.2022_0309 APPENDIX 12 Page 1 of 2

STATE OF MONTANA DEPARTMENT OF NATURAL RESOURCES AND CONSERVATION

1424 9TH AVENUE P.O.BOX 201601 HELENA, MONTANA 59620-1601

GENERAL ABSTRACT

Water Right Number: 76L 30052830 COMPACT

Version: 1 -- ORIGINAL RIGHT

Version Status:

Owners: USA (DEPT OF INTERIOR BUREAU OF INDIAN AFF)

IN TRUST FOR CONFEDERATED SALISH & KOOTENAI

TRIBES

OF MONTANA

911 NE 11TH AVENUE PORTLAND, OR 97232-4169

ALL COMMUNICATION SHALL BE COPIED TO THE CSKT TRIBAL CHAIRMAN AS THE

BENEFICIAL OWNER AT PO BOX 278, PABLO, MT 59855-0278.

Priority Date: TIME IMMEMORIAL
Purpose (use): FISH AND WILDLIFE

Maximum Flow Rate: 53.60 CFS

THE MEASUREMENT POINT FOR THIS WATER RIGHT SHALL BE WITHIN MUD CREEK (NESE SEC 27 T21N R20W) (LAT 47° 33' 3.64" N LONG 114° 8' 19.34" W). THE ENFORCEABLE SCHEDULE COMPLIANCE POINT SHALL BE ADDED TO THIS WATER RIGHT UPON COMPLETION OF THE MALE SET FORTH IN

ARTICLE 111.C.1.D.III OF THE WATER RIGHTS COMPACT.

Maximum Volume:

Source Name: MUD CREEK

Source Type: SURFACE WATER

Point of Diversion and Means of Diversion:

<u>ID</u>	Govt Lot	Qtr Sec	<u>Sec</u>	<u>Twp</u>	Rge	County
1		NESE	27	21N	20W	LAKE

Period of Diversion: JANUARY 1 TO JANUARY 31	Flow Rate:	8.10 CFS
FEBRUARY 1 TO FEBRUARY 28	Flow Rate:	6.30 CFS
MARCH 1 TO MARCH 31	Flow Rate:	6.20 CFS
APRIL 1 TO APRIL 30	Flow Rate:	8.00 CFS
MAY 1 TO MAY 31	Flow Rate:	27.30 CFS
JUNE 1 TO JUNE 30	Flow Rate:	53.60 CFS
JULY 1 TO JULY 31	Flow Rate:	41.20 CFS
AUGUST 1 TO AUGUST 31	Flow Rate:	13.50 CFS
SEPTEMBER 1 TO SEPTEMBER 30	Flow Rate:	14.50 CFS
OCTOBER 1 TO OCTOBER 31	Flow Rate:	14.20 CFS
NOVEMBER 1 TO NOVEMBER 30	Flow Rate:	14.40 CFS
DECEMBER 1 TO DECEMBER 31	Flow Rate:	11.50 CFS

Diversion Means: INSTREAM **Diversion Type:** PRIMARY

THE POINT OF DIVERSION IS THE ENFORCEABLE SCHEDULE COMPLIANCE POINT AS SET FORTH IN THE LAW OF ADMINISTRATION CHAPTER II. PART 1.

SECTION 2-1-115 AND MCA 85-20-1902.

Period of Use: JANUARY 1 to DECEMBER 31

Place of Use:

<u>ID</u>	Acres Govt Lot	Qtr Sec	<u>Sec</u>	<u>Twp</u>	Rge	County
1			12	21N	20W	LAKE
2			13	21N	20W	LAKE
3			14	21N	20W	LAKE
4			23	21N	20W	LAKE
5			26	21N	20W	LAKE
6			27	21N	20W	LAKE

Remarks:

Page 2 of 2

Remarks:

THE MAP DATA SOURCE FOR PLACE OF USE AND POINT OF DIVERSION FOR THIS WATER RIGHT ARE CONTAINED IN A GIS DATABASE FILE ENTITLED "CSKT-MT WATER RIGHTS COMPACT." THIS FILE MAY BE DOWNLOADED FROM THE MONTANA STATE LIBRARY (NRIS.MT.GOV) OR OBTAINED IN HARDCOPY FORM FROM THE OFFICE OF THE ENGINEER OF THE FLATHEAD RESERVATION WATER MANAGEMENT BOARD.

SEE 30052830 MAP EXHIBIT(S) 1.

THE EXERCISE OF THIS WATER RIGHT IS SUBJECT TO THE TERMS AND CONDITIONS OF THE WATER RIGHTS COMPACT ENTERED INTO BY THE CONFEDERATED SALISH AND KOOTENAI TRIBES, THE STATE OF MONTANA, AND THE UNITED STATES OF AMERICA.

PURSUANT TO ARTICLE III.C.1.D.III OF THE WATER RIGHTS COMPACT ENTERED INTO BY THE CONFEDERATED SALISH AND KOOTENAI TRIBES, THE STATE OF MONTANA, AND THE UNITED STATES OF AMERICA, THE TRIBES HAVE AN INSTREAM FLOW RIGHT FOR THE STREAM REACH IDENTIFIED IN THIS ABSTRACT. THE TRIBES SHALL DEFER THE ENFORCEMENT OF THIS RIGHT UNTIL AN ENFORCEABLE FLOW SCHEDULE FOR THAT RIGHT HAS BEEN ESTABLISHED PURSUANT TO THE PROCESS SET FORTH IN THE LAW OF ADMINISTRATION FOR THE DEVELOPMENT OF SUCH ENFORCEABLE SCHEDULE, WHICH CANNOT OCCUR UNTIL AFTER THE WATER COURT HAS ISSUED ITS FINAL DECREE FOR THE BASIN IN WHICH THIS WATER RIGHT IS LOCATED.

THE ENFORCEABLE LEVEL OF THIS WATER RIGHT SHALL BE AS DETERMINED BY THE PROCESS SET FORTH IN THE LAW OF ADMINISTRATION, THAT BODY OF LAWS ENACTED BY BOTH THE STATE AND THE TRIBES TO PROVIDE FOR THE ADMINISTRATION OF SURFACE AND GROUNDWATER WITHIN THE RESERVATION AS WELL AS THOSE WATERS THAT APPERTAIN TO THE OPERATION AND MAINTENANCE OF THE FIIP THAT HAVE BEEN DIVERTED OR TRANSPORTED ONTO THE RESERVATION FOR FIIP PURPOSES.

THIS IS A NONCONSUMPTIVE INSTREAM FLOW WATER RIGHT; THE PURPOSE AND INSTREAM PLACE OF USE CANNOT BE CHANGED.

Page 1 of 2

STATE OF MONTANA DEPARTMENT OF NATURAL RESOURCES AND CONSERVATION

1424 9TH AVENUE P.O.BOX 201601 HELENA, MONTANA 59620-1601

GENERAL ABSTRACT

Water Right Number: 76L 30052831 COMPACT

Version: 1 -- ORIGINAL RIGHT

Version Status:

USA (DEPT OF INTERIOR BUREAU OF INDIAN AFF) **Owners:**

IN TRUST FOR CONFEDERATED SALISH & KOOTENAI

TRIBES

OF MONTANA

911 NE 11TH AVENUE PORTLAND, OR 97232-4169

ALL COMMUNICATION SHALL BE COPIED TO THE CSKT TRIBAL CHAIRMAN AS THE

BENEFICIAL OWNER AT PO BOX 278, PABLO, MT 59855-0278.

Priority Date: TIME IMMEMORIAL Purpose (use): FISH AND WILDLIFE

Maximum Flow Rate: 1.30 CFS

> THE MEASUREMENT POINT FOR THIS WATER RIGHT SHALL BE WITHIN STINGER CREEK (NWSE SEC 27 T21N R20W) (LAT 47° 33' 2.48" N LONG 114° 8' 28.35" W). THE ENFORCEABLE SCHEDULE COMPLIANCE POINT SHALL BE ADDED TO THIS WATER RIGHT UPON COMPLETION OF THE PROCESS SET

FORTH IN ARTICLE 111.C.1.D.III OF THE WATER RIGHTS COMPACT.

Maximum Volume:

Source Name: STINGER CREEK

> **Source Type:** SURFACE WATER

Point of Diversion and Means of Diversion:

Govt Lot Qtr Sec <u>Twp</u> Rge County ΙD <u>Sec</u> NWSE 1 20W LAKE 27 21N

Period of Diversion: JANUARY 1 TO DECEMBER 31 Flow Rate: 1.30 CFS

Diversion Means: INSTREAM Diversion Type: PRIMARY

> THE POINT OF DIVERSION IS THE ENFORCEABLE SCHEDULE COMPLIANCE POINT AS SET FORTH IN THE LAW OF ADMINISTRATION CHAPTER II. PART 1.

SECTION 2-1-115 AND MCA 85-20-1902.

Period of Use: JANUARY 1 to DECEMBER 31

Place of Use:

<u>ID</u>	Acres Govt I	<u>Qtr Sec</u>	<u>Sec</u>	<u>Twp</u>	Rge	County
1			14	21N	20W	LAKE
2			15	21N	20W	LAKE
3			22	21N	20W	LAKE
4			27	21N	20W	LAKE

Remarks:

THE MAP DATA SOURCE FOR PLACE OF USE AND POINT OF DIVERSION FOR THIS WATER RIGHT ARE CONTAINED IN A GIS DATABASE FILE ENTITLED "CSKT-MT WATER RIGHTS COMPACT." THIS FILE MAY BE DOWNLOADED FROM THE MONTANA STATE LIBRARY (NRIS.MT.GOV) OR OBTAINED IN HARDCOPY FORM FROM THE OFFICE OF THE ENGINEER OF THE FLATHEAD RESERVATION WATER MANAGEMENT BOARD.

SEE 30052831 MAP EXHIBIT(S) 1.

THE EXERCISE OF THIS WATER RIGHT IS SUBJECT TO THE TERMS AND CONDITIONS OF THE WATER RIGHTS COMPACT ENTERED INTO BY THE CONFEDERATED SALISH AND KOOTENAI TRIBES, THE STATE OF MONTANA, AND THE UNITED STATES OF AMERICA.

THIS IS A NONCONSUMPTIVE INSTREAM FLOW WATER RIGHT; THE PURPOSE AND INSTREAM PLACE OF USE CANNOT BE CHANGED.

Page 2 of 2

Remarks:

PURSUANT TO ARTICLE III.C.1.D.III OF THE WATER RIGHTS COMPACT ENTERED INTO BY THE CONFEDERATED SALISH AND KOOTENAI TRIBES, THE STATE OF MONTANA, AND THE UNITED STATES OF AMERICA, THE TRIBES HAVE AN INSTREAM FLOW RIGHT FOR THE STREAM REACH IDENTIFIED IN THIS ABSTRACT. THE TRIBES SHALL DEFER THE ENFORCEMENT OF THIS RIGHT UNTIL AN ENFORCEABLE FLOW SCHEDULE FOR THAT RIGHT HAS BEEN ESTABLISHED PURSUANT TO THE PROCESS SET FORTH IN THE LAW OF ADMINISTRATION FOR THE DEVELOPMENT OF SUCH ENFORCEABLE SCHEDULE, WHICH CANNOT OCCUR UNTIL AFTER THE WATER COURT HAS ISSUED ITS FINAL DECREE FOR THE BASIN IN WHICH THIS WATER RIGHT IS LOCATED.

THE ENFORCEABLE LEVEL OF THIS WATER RIGHT SHALL BE AS DETERMINED BY THE PROCESS SET FORTH IN THE LAW OF ADMINISTRATION, THAT BODY OF LAWS ENACTED BY BOTH THE STATE AND THE TRIBES TO PROVIDE FOR THE ADMINISTRATION OF SURFACE AND GROUNDWATER WITHIN THE RESERVATION AS WELL AS THOSE WATERS THAT APPERTAIN TO THE OPERATION AND MAINTENANCE OF THE FIIP THAT HAVE BEEN DIVERTED OR TRANSPORTED ONTO THE RESERVATION FOR FIIP PURPOSES.

Page 1 of 2

STATE OF MONTANA DEPARTMENT OF NATURAL RESOURCES AND CONSERVATION

1424 9TH AVENUE P.O.BOX 201601 HELENA, MONTANA 59620-1601

GENERAL ABSTRACT

Water Right Number: 76L 30052832 COMPACT

Version: 1 -- ORIGINAL RIGHT

Version Status:

Owners: USA (DEPT OF INTERIOR BUREAU OF INDIAN AFF)

IN TRUST FOR CONFEDERATED SALISH & KOOTENAL

TRIBES

OF MONTANA

911 NE 11TH AVENUE PORTLAND, OR 97232-4169

ALL COMMUNICATION SHALL BE COPIED TO THE CSKT TRIBAL CHAIRMAN AS THE

BENEFICIAL OWNER AT PO BOX 278, PABLO, MT 59855-0278.

Priority Date: TIME IMMEMORIAL
Purpose (use): FISH AND WILDLIFE

Maximum Flow Rate: 58.10 CFS

THE MEASUREMENT POINT FOR THIS WATER RIGHT SHALL BE WITHIN MUD CREEK (NENW SEC 12 T20N R21W) (LAT 47° 30' 48.94" N LONG 114° 12' 52.59" W). THE ENFORCEABLE SCHEDULE COMPLIANCE POINT SHALL BE ADDED TO THIS WATER RIGHT UPON COMPLETION OF THE PROCESS SET FORTH IN

ARTICLE 111.C.1.D.III OF THE WATER RIGHTS COMPACT.

Maximum Volume:

Source Name: MUD CREEK

Source Type: SURFACE WATER

Point of Diversion and Means of Diversion:

$\overline{\mathbf{m}}$	Govt Lot	<u>Qtr Sec</u>	<u>Sec</u>	Twp	<u>Rge</u>	County	
1		NENW	12	20N	21W	LAKE	

Period of Diversion: JANUARY 1 TO JANUARY 31	Flow Rate:	14.50 CFS
FEBRUARY 1 TO FEBRUARY 28	Flow Rate:	12.70 CFS
MARCH 1 TO MARCH 31	Flow Rate:	12.50 CFS
APRIL 1 TO APRIL 30	Flow Rate:	14.10 CFS
MAY 1 TO MAY 31	Flow Rate:	33.00 CFS
JUNE 1 TO JUNE 30	Flow Rate:	58.10 CFS
JULY 1 TO JULY 31	Flow Rate:	44.40 CFS
AUGUST 1 TO AUGUST 31	Flow Rate:	17.40 CFS
SEPTEMBER 1 TO SEPTEMBER 30	Flow Rate:	20.10 CFS
OCTOBER 1 TO OCTOBER 31	Flow Rate:	21.40 CFS
NOVEMBER 1 TO NOVEMBER 30	Flow Rate:	21.40 CFS
DECEMBER 1 TO DECEMBER 31	Flow Rate:	18.30 CFS

Diversion Means: INSTREAM **Diversion Type:** PRIMARY

THE POINT OF DIVERSION IS THE ENFORCEABLE SCHEDULE COMPLIANCE POINT AS SET FORTH IN THE LAW OF ADMINISTRATION CHAPTER II. PART 1.

SECTION 2-1-115 AND MCA 85-20-1902.

Period of Use: JANUARY 1 to DECEMBER 31

Place of Use:

<u>ID</u>	Acres Govt Lot	Qtr Sec	<u>Sec</u>	Twp	Rge	County
1			4	20N	20W	LAKE
2			5	20N	20W	LAKE
3			6	20N	20W	LAKE
4			7	20N	20W	LAKE
5			8	20N	20W	LAKE
6			1	20N	21W	LAKE
7			12	20N	21W	LAKE
8			27	21N	20W	LAKE
9			34	21N	20W	LAKE

Page 2 of 2

Remarks:

THE MAP DATA SOURCE FOR PLACE OF USE AND POINT OF DIVERSION FOR THIS WATER RIGHT ARE CONTAINED IN A GIS DATABASE FILE ENTITLED "CSKT-MT WATER RIGHTS COMPACT." THIS FILE MAY BE DOWNLOADED FROM THE MONTANA STATE LIBRARY (NRIS.MT.GOV) OR OBTAINED IN HARDCOPY FORM FROM THE OFFICE OF THE ENGINEER OF THE FLATHEAD RESERVATION WATER MANAGEMENT BOARD.

THE ENFORCEABLE LEVEL OF THIS WATER RIGHT SHALL BE AS DETERMINED BY THE PROCESS SET FORTH IN THE LAW OF ADMINISTRATION, THAT BODY OF LAWS ENACTED BY BOTH THE STATE AND THE TRIBES TO PROVIDE FOR THE ADMINISTRATION OF SURFACE AND GROUNDWATER WITHIN THE RESERVATION AS WELL AS THOSE WATERS THAT APPERTAIN TO THE OPERATION AND MAINTENANCE OF THE FIIP THAT HAVE BEEN DIVERTED OR TRANSPORTED ONTO THE RESERVATION FOR FIIP PURPOSES.

THIS IS A NONCONSUMPTIVE INSTREAM FLOW WATER RIGHT; THE PURPOSE AND INSTREAM PLACE OF USE CANNOT BE CHANGED.

THE EXERCISE OF THIS WATER RIGHT IS SUBJECT TO THE TERMS AND CONDITIONS OF THE WATER RIGHTS COMPACT ENTERED INTO BY THE CONFEDERATED SALISH AND KOOTENAI TRIBES, THE STATE OF MONTANA, AND THE UNITED STATES OF AMERICA.

SEE 30052832 MAP EXHIBIT(S) 1.

PURSUANT TO ARTICLE III.C.1.D.III OF THE WATER RIGHTS COMPACT ENTERED INTO BY THE CONFEDERATED SALISH AND KOOTENAI TRIBES, THE STATE OF MONTANA, AND THE UNITED STATES OF AMERICA, THE TRIBES HAVE AN INSTREAM FLOW RIGHT FOR THE STREAM REACH IDENTIFIED IN THIS ABSTRACT. THE TRIBES SHALL DEFER THE ENFORCEMENT OF THIS RIGHT UNTIL AN ENFORCEABLE FLOW SCHEDULE FOR THAT RIGHT HAS BEEN ESTABLISHED PURSUANT TO THE PROCESS SET FORTH IN THE LAW OF ADMINISTRATION FOR THE DEVELOPMENT OF SUCH ENFORCEABLE SCHEDULE, WHICH CANNOT OCCUR UNTIL AFTER THE WATER COURT HAS ISSUED ITS FINAL DECREE FOR THE BASIN IN WHICH THIS WATER RIGHT IS LOCATED.

Category: INSTREAM - OTHER

V1.2022_0309 APPENDIX 12

Page 1 of 2

STATE OF MONTANA DEPARTMENT OF NATURAL RESOURCES AND CONSERVATION

1424 9TH AVENUE P.O.BOX 201601 HELENA, MONTANA 59620-1601

GENERAL ABSTRACT

Water Right Number: 76L 30052833 COMPACT

Version: 1 -- ORIGINAL RIGHT

Version Status:

Owners: USA (DEPT OF INTERIOR BUREAU OF INDIAN AFF)

IN TRUST FOR CONFEDERATED SALISH & KOOTENAI

TRIBES

OF MONTANA

911 NE 11TH AVENUE PORTLAND, OR 97232-4169

ALL COMMUNICATION SHALL BE COPIED TO THE CSKT TRIBAL CHAIRMAN AS THE

BENEFICIAL OWNER AT PO BOX 278, PABLO, MT 59855-0278.

Priority Date: TIME IMMEMORIAL
Purpose (use): FISH AND WILDLIFE

Maximum Flow Rate: 2.90 CFS

THE MEASUREMENT POINT FOR THIS WATER RIGHT SHALL BE WITHIN POISON OAK CREEK (SWNW SEC 24 T19N R20W) (LAT 47° 23' 43.79" N LONG 114° 5' 33.90" W). THE ENFORCEABLE SCHEDULE COMPLIANCE POINT SHALL BE ADDED TO THIS WATER RIGHT UPON COMPLETION OF THE PROCESS SET

FORTH IN ARTICLE 111.C.1.D.III OF THE WATER RIGHTS COMPACT.

Maximum Volume:

Source Name: POISON OAK CREEK
Source Type: SURFACE WATER

Point of Diversion and Means of Diversion:

IDGovt LotQtr SecSecTwpRgeCounty1SWNW2419N20WLAKE

Period of Diversion: JANUARY 1 TO JANUARY 31 Flow Rate: 0.80 CFS

FEBRUARY 1 TO FEBRUARY 28 Flow Rate: 0.70 CFS MARCH 1 TO MARCH 31 0.70 CFS Flow Rate: **APRIL 1 TO APRIL 30** Flow Rate: 0.90 CFS Flow Rate: MAY 1 TO MAY 31 1.50 CFS JUNE 1 TO JUNE 30 Flow Rate: 2.90 CFS JULY 1 TO JULY 31 Flow Rate: 2.10 CFS **AUGUST 1 TO AUGUST 31** Flow Rate: 1 20 CFS SEPTEMBER 1 TO SEPTEMBER 30 Flow Rate: 0.90 CFS Flow Rate: OCTOBER 1 TO OCTOBER 31 0.90 CFS **NOVEMBER 1 TO NOVEMBER 30** Flow Rate: 0.90 CFS DECEMBER 1 TO DECEMBER 31 Flow Rate: 0.90 CFS

Diversion Means: INSTREAM **Diversion Type:** PRIMARY

THE POINT OF DIVERSION IS THE ENFORCEABLE SCHEDULE COMPLIANCE POINT AS SET FORTH IN THE LAW OF ADMINISTRATION CHAPTER II. PART 1.

SECTION 2-1-115 AND MCA 85-20-1902.

Period of Use: JANUARY 1 to DECEMBER 31

Place of Use:

<u>ID</u> <u>Acres Govt Lot</u> <u>Qtr Sec</u> <u>Sec</u> <u>Twp</u> <u>Rge</u> <u>County</u> 1 20W LAKE

Remarks:

THE MAP DATA SOURCE FOR PLACE OF USE AND POINT OF DIVERSION FOR THIS WATER RIGHT ARE CONTAINED IN A GIS DATABASE FILE ENTITLED "CSKT-MT WATER RIGHTS COMPACT." THIS FILE MAY BE DOWNLOADED FROM THE MONTANA STATE LIBRARY (NRIS.MT.GOV) OR OBTAINED IN HARDCOPY FORM FROM THE OFFICE OF THE ENGINEER OF THE FLATHEAD RESERVATION WATER MANAGEMENT BOARD.

SEE 30052833 MAP EXHIBIT(S) 1.

Page 2 of 2

Remarks:

PURSUANT TO ARTICLE III.C.1.D.III OF THE WATER RIGHTS COMPACT ENTERED INTO BY THE CONFEDERATED SALISH AND KOOTENAI TRIBES, THE STATE OF MONTANA, AND THE UNITED STATES OF AMERICA, THE TRIBES HAVE AN INSTREAM FLOW RIGHT FOR THE STREAM REACH IDENTIFIED IN THIS ABSTRACT. THE TRIBES SHALL DEFER THE ENFORCEMENT OF THIS RIGHT UNTIL AN ENFORCEABLE FLOW SCHEDULE FOR THAT RIGHT HAS BEEN ESTABLISHED PURSUANT TO THE PROCESS SET FORTH IN THE LAW OF ADMINISTRATION FOR THE DEVELOPMENT OF SUCH ENFORCEABLE SCHEDULE, WHICH CANNOT OCCUR UNTIL AFTER THE WATER COURT HAS ISSUED ITS FINAL DECREE FOR THE BASIN IN WHICH THIS WATER RIGHT IS LOCATED.

THE ENFORCEABLE LEVEL OF THIS WATER RIGHT SHALL BE AS DETERMINED BY THE PROCESS SET FORTH IN THE LAW OF ADMINISTRATION, THAT BODY OF LAWS ENACTED BY BOTH THE STATE AND THE TRIBES TO PROVIDE FOR THE ADMINISTRATION OF SURFACE AND GROUNDWATER WITHIN THE RESERVATION AS WELL AS THOSE WATERS THAT APPERTAIN TO THE OPERATION AND MAINTENANCE OF THE FIIP THAT HAVE BEEN DIVERTED OR TRANSPORTED ONTO THE RESERVATION FOR FIIP PURPOSES.

THIS IS A NONCONSUMPTIVE INSTREAM FLOW WATER RIGHT; THE PURPOSE AND INSTREAM PLACE OF USE CANNOT BE CHANGED.

THE EXERCISE OF THIS WATER RIGHT IS SUBJECT TO THE TERMS AND CONDITIONS OF THE WATER RIGHTS COMPACT ENTERED INTO BY THE CONFEDERATED SALISH AND KOOTENAI TRIBES, THE STATE OF MONTANA, AND THE UNITED STATES OF AMERICA.

V1.2022_0309 APPENDIX 12 Page 1 of 2

STATE OF MONTANA
DEPARTMENT OF NATURAL RESOURCES AND CONSERVATION

1424 9TH AVENUE P.O.BOX 201601 HELENA, MONTANA 59620-1601

GENERAL ABSTRACT

Water Right Number: 76L 30052834 COMPACT

Version: 1 -- ORIGINAL RIGHT

Version Status:

Owners: USA (DEPT OF INTERIOR BUREAU OF INDIAN AFF)

IN TRUST FOR CONFEDERATED SALISH & KOOTENAI

TRIBES

OF MONTANA

911 NE 11TH AVENUE PORTLAND, OR 97232-4169

ALL COMMUNICATION SHALL BE COPIED TO THE CSKT TRIBAL CHAIRMAN AS THE

BENEFICIAL OWNER AT PO BOX 278, PABLO, MT 59855-0278.

Priority Date: TIME IMMEMORIAL
Purpose (use): FISH AND WILDLIFE

Maximum Flow Rate: 19.40 CFS

THE MEASUREMENT POINT FOR THIS WATER RIGHT SHALL BE WITHIN ASHLEY CREEK (SWNW SEC 24 T19N R20W) (LAT 47° 23' 38.72" N LONG 114° 5' 48.20" W). THE ENFORCEABLE SCHEDULE COMPLIANCE POINT SHALL BE ADDED TO THIS WATER RIGHT UPON COMPLETION OF THE PROCESS SET

FORTH IN ARTICLE 111.C.1.D.III OF THE WATER RIGHTS COMPACT.

Maximum Volume:

Source Name: ASHLEY CREEK

Source Type: SURFACE WATER

THE SOURCE IS A TRIBUTARY OF POST CREEK.

Point of Diversion and Means of Diversion:

IDGovt LotQtr SecSecTwpRgeCounty1SWNW2419N20WLAKE

Period of Diversion: JANUARY 1 TO JANUARY 31 Flow Rate: 5.30 CFS

FEBRUARY 1 TO FEBRUARY 28 Flow Rate: 4.30 CFS MARCH 1 TO MARCH 31 Flow Rate: 4.90 CFS APRIL 1 TO APRIL 30 Flow Rate: 6.20 CFS MAY 1 TO MAY 31 Flow Rate: 10.00 CFS JUNE 1 TO JUNE 30 Flow Rate: 19.40 CFS JULY 1 TO JULY 31 Flow Rate: 13.90 CFS **AUGUST 1 TO AUGUST 31** Flow Rate: 7.70 CFS SEPTEMBER 1 TO SEPTEMBER 30 Flow Rate: 6.20 CFS OCTOBER 1 TO OCTOBER 31 Flow Rate: 6.20 CFS **NOVEMBER 1 TO NOVEMBER 30** Flow Rate: 6.20 CFS **DECEMBER 1 TO DECEMBER 31** Flow Rate: 6.20 CFS

Diversion Means: INSTREAM **Diversion Type:** PRIMARY

THE POINT OF DIVERSION IS THE ENFORCEABLE SCHEDULE COMPLIANCE POINT AS SET FORTH IN THE LAW OF ADMINISTRATION CHAPTER II. PART 1.

SECTION 2-1-115 AND MCA 85-20-1902.

Period of Use: JANUARY 1 to DECEMBER 31

Place of Use:

<u>ID</u> <u>Acres Govt Lot</u> <u>Qtr Sec</u> <u>Sec</u> <u>Twp</u> <u>Rge</u> <u>County</u> 1 20W LAKE

Remarks:

THE MAP DATA SOURCE FOR PLACE OF USE AND POINT OF DIVERSION FOR THIS WATER RIGHT ARE CONTAINED IN A GIS DATABASE FILE ENTITLED "CSKT-MT WATER RIGHTS COMPACT." THIS FILE MAY BE DOWNLOADED FROM THE MONTANA STATE LIBRARY (NRIS.MT.GOV) OR OBTAINED IN HARDCOPY FORM FROM THE OFFICE OF THE ENGINEER OF THE FLATHEAD RESERVATION WATER MANAGEMENT BOARD.

Page 2 of 2

Remarks

THE ENFORCEABLE LEVEL OF THIS WATER RIGHT SHALL BE AS DETERMINED BY THE PROCESS SET FORTH IN THE LAW OF ADMINISTRATION, THAT BODY OF LAWS ENACTED BY BOTH THE STATE AND THE TRIBES TO PROVIDE FOR THE ADMINISTRATION OF SURFACE AND GROUNDWATER WITHIN THE RESERVATION AS WELL AS THOSE WATERS THAT APPERTAIN TO THE OPERATION AND MAINTENANCE OF THE FIIP THAT HAVE BEEN DIVERTED OR TRANSPORTED ONTO THE RESERVATION FOR FIIP PURPOSES.

SEE 30052834 MAP EXHIBIT(S) 1.

PURSUANT TO ARTICLE III.C.1.D.III OF THE WATER RIGHTS COMPACT ENTERED INTO BY THE CONFEDERATED SALISH AND KOOTENAI TRIBES, THE STATE OF MONTANA, AND THE UNITED STATES OF AMERICA, THE TRIBES HAVE AN INSTREAM FLOW RIGHT FOR THE STREAM REACH IDENTIFIED IN THIS ABSTRACT. THE TRIBES SHALL DEFER THE ENFORCEMENT OF THIS RIGHT UNTIL AN ENFORCEABLE FLOW SCHEDULE FOR THAT RIGHT HAS BEEN ESTABLISHED PURSUANT TO THE PROCESS SET FORTH IN THE LAW OF ADMINISTRATION FOR THE DEVELOPMENT OF SUCH ENFORCEABLE SCHEDULE, WHICH CANNOT OCCUR UNTIL AFTER THE WATER COURT HAS ISSUED ITS FINAL DECREE FOR THE BASIN IN WHICH THIS WATER RIGHT IS LOCATED.

THIS IS A NONCONSUMPTIVE INSTREAM FLOW WATER RIGHT; THE PURPOSE AND INSTREAM PLACE OF USE CANNOT BE CHANGED.

THE EXERCISE OF THIS WATER RIGHT IS SUBJECT TO THE TERMS AND CONDITIONS OF THE WATER RIGHTS COMPACT ENTERED INTO BY THE CONFEDERATED SALISH AND KOOTENAI TRIBES, THE STATE OF MONTANA, AND THE UNITED STATES OF AMERICA.

Category: INSTREAM - OTHER

V1.2022_0309 **APPENDIX 12** Page 1 of 2

STATE OF MONTANA

DEPARTMENT OF NATURAL RESOURCES AND CONSERVATION

1424 9TH AVENUE P.O.BOX 201601 HELENA, MONTANA 59620-1601

GENERAL ABSTRACT

Water Right Number: 76L 30052835 COMPACT

Version: 1 -- ORIGINAL RIGHT

Version Status:

USA (DEPT OF INTERIOR BUREAU OF INDIAN AFF) **Owners:**

IN TRUST FOR CONFEDERATED SALISH & KOOTENAI

TRIBES

OF MONTANA

911 NE 11TH AVENUE PORTLAND, OR 97232-4169

ALL COMMUNICATION SHALL BE COPIED TO THE CSKT TRIBAL CHAIRMAN AS THE

BENEFICIAL OWNER AT PO BOX 278, PABLO, MT 59855-0278.

Priority Date: TIME IMMEMORIAL Purpose (use): FISH AND WILDLIFE

Maximum Flow Rate: 18.50 CFS

> THE MEASUREMENT POINT FOR THIS WATER RIGHT SHALL BE WITHIN ASHLEY CREEK (NWNE SEC 4 T18N R19W) (LAT 47° 21 ' 12.33" N LONG 114° 1' 1.24" W). THE ENFORCEABLE SCHEDULE COMPLIANCE POINT SHALL BE ADDED TO THIS WATER RIGHT UPON COMPLETION OF THE PROCESS SET

FORTH IN ARTICLE 111.C.1.D.III OF THE WATER RIGHTS COMPACT.

Maximum Volume:

Source Name: ASHLEY CREEK

> **Source Type:** SURFACE WATER

> > THE SOURCE IS A TRIBUTARY OF POST CREEK.

Point of Diversion and Means of Diversion:

<u>ID</u>	Govt Lot	Qtr Sec	<u>Sec</u>	<u>Twp</u>	Rge	County
1		NWNE	4	18N	19W	LAKE

Period of Diversion: JANUARY 1 TO JANUARY 31 Flow Rate: 5.00 CFS FEBRUARY 1 TO FEBRUARY 28 Flow Rate: 4.40 CFS MARCH 1 TO MARCH 31 Flow Rate: 4.70 CFS APRIL 1 TO APRIL 30 Flow Rate: 5.90 CFS MAY 1 TO MAY 31 Flow Rate: 9.40 CFS JUNE 1 TO JUNE 30 Flow Rate: 18.50 CFS JULY 1 TO JULY 31 Flow Rate: 12.90 CFS **AUGUST 1 TO AUGUST 31** Flow Rate: 7.30 CFS SEPTEMBER 1 TO SEPTEMBER 30 Flow Rate: 5.90 CFS OCTOBER 1 TO OCTOBER 31 Flow Rate: 5.90 CFS **NOVEMBER 1 TO NOVEMBER 30** 5.90 CFS Flow Rate:

Diversion Means: INSTREAM **Diversion Type: PRIMARY**

> THE POINT OF DIVERSION IS THE ENFORCEABLE SCHEDULE COMPLIANCE POINT AS SET FORTH IN THE LAW OF ADMINISTRATION CHAPTER II. PART 1.

Flow Rate:

5.90 CFS

SECTION 2-1-115 AND MCA 85-20-1902.

DECEMBER 1 TO DECEMBER 31

Period of Use: JANUARY 1 to DECEMBER 31

Place of Use:

$\overline{\mathbf{D}}$	Acres Govt Lot	Qtr Sec	<u>Sec</u>	Twp	Rge	County
1			4	18N	19W	LAKE
2			33	19N	19W	LAKE
3			34	19N	19W	LAKE

Remarks:

Page 2 of 2

Remarks:

THE MAP DATA SOURCE FOR PLACE OF USE AND POINT OF DIVERSION FOR THIS WATER RIGHT ARE CONTAINED IN A GIS DATABASE FILE ENTITLED "CSKT-MT WATER RIGHTS COMPACT." THIS FILE MAY BE DOWNLOADED FROM THE MONTANA STATE LIBRARY (NRIS.MT.GOV) OR OBTAINED IN HARDCOPY FORM FROM THE OFFICE OF THE ENGINEER OF THE FLATHEAD RESERVATION WATER MANAGEMENT BOARD.

THE EXERCISE OF THIS WATER RIGHT IS SUBJECT TO THE TERMS AND CONDITIONS OF THE WATER RIGHTS COMPACT ENTERED INTO BY THE CONFEDERATED SALISH AND KOOTENAI TRIBES, THE STATE OF MONTANA, AND THE UNITED STATES OF AMERICA.

PURSUANT TO ARTICLE III.C.1.D.III OF THE WATER RIGHTS COMPACT ENTERED INTO BY THE CONFEDERATED SALISH AND KOOTENAI TRIBES, THE STATE OF MONTANA, AND THE UNITED STATES OF AMERICA, THE TRIBES HAVE AN INSTREAM FLOW RIGHT FOR THE STREAM REACH IDENTIFIED IN THIS ABSTRACT. THE TRIBES SHALL DEFER THE ENFORCEMENT OF THIS RIGHT UNTIL AN ENFORCEABLE FLOW SCHEDULE FOR THAT RIGHT HAS BEEN ESTABLISHED PURSUANT TO THE PROCESS SET FORTH IN THE LAW OF ADMINISTRATION FOR THE DEVELOPMENT OF SUCH ENFORCEABLE SCHEDULE, WHICH CANNOT OCCUR UNTIL AFTER THE WATER COURT HAS ISSUED ITS FINAL DECREE FOR THE BASIN IN WHICH THIS WATER RIGHT IS LOCATED.

THIS IS A NONCONSUMPTIVE INSTREAM FLOW WATER RIGHT; THE PURPOSE AND INSTREAM PLACE OF USE CANNOT BE CHANGED.

THE ENFORCEABLE LEVEL OF THIS WATER RIGHT SHALL BE AS DETERMINED BY THE PROCESS SET FORTH IN THE LAW OF ADMINISTRATION, THAT BODY OF LAWS ENACTED BY BOTH THE STATE AND THE TRIBES TO PROVIDE FOR THE ADMINISTRATION OF SURFACE AND GROUNDWATER WITHIN THE RESERVATION AS WELL AS THOSE WATERS THAT APPERTAIN TO THE OPERATION AND MAINTENANCE OF THE FIIP THAT HAVE BEEN DIVERTED OR TRANSPORTED ONTO THE RESERVATION FOR FIIP PURPOSES.

SEE 30052835 MAP EXHIBIT(S) 1.

Category: INSTREAM - OTHER

V1.2022_0309 **APPENDIX 12**

Page 1 of 2

STATE OF MONTANA DEPARTMENT OF NATURAL RESOURCES AND CONSERVATION

1424 9TH AVENUE P.O.BOX 201601 HELENA, MONTANA 59620-1601

GENERAL ABSTRACT

Water Right Number: 76L 30052836 COMPACT

Version: 1 -- ORIGINAL RIGHT

Version Status:

USA (DEPT OF INTERIOR BUREAU OF INDIAN AFF) **Owners:**

IN TRUST FOR CONFEDERATED SALISH & KOOTENAI

TRIBES

OF MONTANA

911 NE 11TH AVENUE PORTLAND, OR 97232-4169

ALL COMMUNICATION SHALL BE COPIED TO THE CSKT TRIBAL CHAIRMAN AS THE

BENEFICIAL OWNER AT PO BOX 278, PABLO, MT 59855-0278.

Priority Date: TIME IMMEMORIAL Purpose (use): FISH AND WILDLIFE

Maximum Flow Rate: 27.50 CFS

> THE MEASUREMENT POINT FOR THIS WATER RIGHT SHALL BE WITHIN THE UNNAMED TRIBUTARY TO ASHLEY CREEK (SW SEC 3 T18N R19W) (LAT 47° 20' 38.68" N LONG 114° 0' 38.14" W). THE ENFORCEABLE SCHEDULE COMPLIANCE POINT SHALL BE ADDED TO THIS WATER RIGHT UPON COMPLETION OF THE

PROCESS SET FORTH IN ARTICLE 111.C.1.D.III OF THE WATER RIGHTS

COMPACT.

Maximum Volume:

Source Name: UNNAMED TRIBUTARY OF ASHLEY CREEK

SURFACE WATER **Source Type:**

Point of Diversion and Means of Diversion:

<u>ID</u> Govt Lot Rge County Qtr Sec Twp 18N 19W LAKE SWSW

Period of Diversion: JANUARY 1 TO JANUARY 31 0.20 CFS Flow Rate:

> **FEBRUARY 1 TO FEBRUARY 28** Flow Rate: 0.50 CFS MARCH 1 TO MARCH 31 Flow Rate: 1.50 CFS **APRIL 1 TO APRIL 30** Flow Rate: 27.50 CFS MAY 1 TO MAY 31 Flow Rate: 6.00 CFS JUNE 1 TO JUNE 30 Flow Rate: 3.10 CFS JULY 1 TO JULY 31 Flow Rate: 0.10 CFS **AUGUST 1 TO AUGUST 31** Flow Rate: 0.00 CFS SEPTEMBER 1 TO SEPTEMBER 30 Flow Rate: 0.00 CFS OCTOBER 1 TO OCTOBER 31 Flow Rate: 0.00 CFS **NOVEMBER 1 TO NOVEMBER 30** Flow Rate: 0.00 CFS **DECEMBER 1 TO DECEMBER 31** 0.00 CFS Flow Rate:

Diversion Means: INSTREAM Diversion Type: PRIMARY

> THE POINT OF DIVERSION IS THE ENFORCEABLE SCHEDULE COMPLIANCE POINT AS SET FORTH IN THE LAW OF ADMINISTRATION CHAPTER II. PART 1.

SECTION 2-1-115 AND MCA 85-20-1902.

Period of Use: JANUARY 1 to DECEMBER 31

Place of Use:

ID Acres Govt Lot Qtr Sec Sec <u>Twp</u> Rge **County** 3 18N 19W LAKE

Remarks:

THE MAP DATA SOURCE FOR PLACE OF USE AND POINT OF DIVERSION FOR THIS WATER RIGHT ARE CONTAINED IN A GIS DATABASE FILE ENTITLED "CSKT-MT WATER RIGHTS COMPACT." THIS FILE MAY BE DOWNLOADED FROM THE MONTANA STATE LIBRARY (NRIS.MT.GOV) OR OBTAINED IN HARDCOPY FORM FROM THE OFFICE OF THE ENGINEER OF THE FLATHEAD RESERVATION WATER MANAGEMENT BOARD.

SEE 30052836 MAP EXHIBIT(S) 1.

PROPOSED.V1.2015

Page 2 of 2

Remarks:

THE ENFORCEABLE LEVEL OF THIS WATER RIGHT SHALL BE AS DETERMINED BY THE PROCESS SET FORTH IN THE LAW OF ADMINISTRATION, THAT BODY OF LAWS ENACTED BY BOTH THE STATE AND THE TRIBES TO PROVIDE FOR THE ADMINISTRATION OF SURFACE AND GROUNDWATER WITHIN THE RESERVATION AS WELL AS THOSE WATERS THAT APPERTAIN TO THE OPERATION AND MAINTENANCE OF THE FIIP THAT HAVE BEEN DIVERTED OR TRANSPORTED ONTO THE RESERVATION FOR FIIP PURPOSES.

THE EXERCISE OF THIS WATER RIGHT IS SUBJECT TO THE TERMS AND CONDITIONS OF THE WATER RIGHTS COMPACT ENTERED INTO BY THE CONFEDERATED SALISH AND KOOTENAI TRIBES, THE STATE OF MONTANA, AND THE UNITED STATES OF AMERICA.

THIS IS A NONCONSUMPTIVE INSTREAM FLOW WATER RIGHT; THE PURPOSE AND INSTREAM PLACE OF USE CANNOT BE CHANGED.

PURSUANT TO ARTICLE III.C.1.D.III OF THE WATER RIGHTS COMPACT ENTERED INTO BY THE CONFEDERATED SALISH AND KOOTENAI TRIBES, THE STATE OF MONTANA, AND THE UNITED STATES OF AMERICA, THE TRIBES HAVE AN INSTREAM FLOW RIGHT FOR THE STREAM REACH IDENTIFIED IN THIS ABSTRACT. THE TRIBES SHALL DEFER THE ENFORCEMENT OF THIS RIGHT UNTIL AN ENFORCEABLE FLOW SCHEDULE FOR THAT RIGHT HAS BEEN ESTABLISHED PURSUANT TO THE PROCESS SET FORTH IN THE LAW OF ADMINISTRATION FOR THE DEVELOPMENT OF SUCH ENFORCEABLE SCHEDULE, WHICH CANNOT OCCUR UNTIL AFTER THE WATER COURT HAS ISSUED ITS FINAL DECREE FOR THE BASIN IN WHICH THIS WATER RIGHT IS LOCATED.

STATE OF MONTANA

DEPARTMENT OF NATURAL RESOURCES AND CONSERVATION

1424 9TH AVENUE P.O.BOX 201601 HELENA, MONTANA 59620-1601

GENERAL ABSTRACT

Water Right Number: 76L 30052837 COMPACT

Version: 1 -- ORIGINAL RIGHT

Version Status:

Owners: USA (DEPT OF INTERIOR BUREAU OF INDIAN AFF)

IN TRUST FOR CONFEDERATED SALISH & KOOTENAI

TRIBES

OF MONTANA

911 NE 11TH AVENUE PORTLAND, OR 97232-4169

ALL COMMUNICATION SHALL BE COPIED TO THE CSKT TRIBAL CHAIRMAN AS THE

BENEFICIAL OWNER AT PO BOX 278, PABLO, MT 59855-0278.

Priority Date: TIME IMMEMORIAL
Purpose (use): FISH AND WILDLIFE

Maximum Flow Rate: 4.70 CFS

THE MEASUREMENT POINT FOR THIS WATER RIGHT SHALL BE WITHIN MIKES CREEK (SWSE SEC 21 T18N R19W) (LAT 47° 18' 0.89" N LONG 114° 1' 12.56" W). THE ENFORCEABLE SCHEDULE COMPLIANCE POINT SHALL BE ADDED TO THIS WATER RIGHT UPON COMPLETION OF THE PROCESS SET FORTH IN

ARTICLE 111.C.1.D.III OF THE WATER RIGHTS COMPACT.

Maximum Volume:

Source Name: MIKES CREEK

Source Type: SURFACE WATER

Point of Diversion and Means of Diversion:

 ID
 Govt Lot
 Qtr Sec
 Sec
 Twp
 Rge
 County

 1
 SWSE
 21
 18N
 19W
 LAKE

Period of Diversion: JANUARY 1 TO JANUARY 31 Flow Rate: 1.90 CFS

FEBRUARY 1 TO FEBRUARY 28 Flow Rate: 1.90 CFS MARCH 1 TO MARCH 31 Flow Rate: 2.00 CFS **APRIL 1 TO APRIL 30** Flow Rate: 4.20 CFS MAY 1 TO MAY 31 Flow Rate: 4.70 CFS JUNE 1 TO JUNE 30 Flow Rate: 2.90 CFS JULY 1 TO JULY 31 Flow Rate: 1.90 CFS **AUGUST 1 TO AUGUST 31** Flow Rate: 1.90 CFS SEPTEMBER 1 TO SEPTEMBER 30 Flow Rate: 1.90 CFS OCTOBER 1 TO OCTOBER 31 Flow Rate: 1.90 CFS **NOVEMBER 1 TO NOVEMBER 30** Flow Rate: 1.90 CFS DECEMBER 1 TO DECEMBER 31 Flow Rate: 1.60 CFS

Diversion Means: INSTREAM **Diversion Type:** PRIMARY

THE POINT OF DIVERSION IS THE ENFORCEABLE SCHEDULE COMPLIANCE POINT AS SET FORTH IN THE LAW OF ADMINISTRATION CHAPTER II. PART 1.

SECTION 2-1-115 AND MCA 85-20-1902.

Period of Use: JANUARY 1 to DECEMBER 31

Place of Use:

ID Acres Govt Lot Otr Sec <u>Rge</u> **County** Sec **Twp** 1 21 18N 19W LAKE 2 22 18N 19W LAKE

Remarks:

THE MAP DATA SOURCE FOR PLACE OF USE AND POINT OF DIVERSION FOR THIS WATER RIGHT ARE CONTAINED IN A GIS DATABASE FILE ENTITLED "CSKT-MT WATER RIGHTS COMPACT." THIS FILE MAY BE DOWNLOADED FROM THE MONTANA STATE LIBRARY (NRIS.MT.GOV) OR OBTAINED IN HARDCOPY FORM FROM THE OFFICE OF THE ENGINEER OF THE FLATHEAD RESERVATION WATER MANAGEMENT BOARD.

Page 2 of 2

Remarks:

THE EXERCISE OF THIS WATER RIGHT IS SUBJECT TO THE TERMS AND CONDITIONS OF THE WATER RIGHTS COMPACT ENTERED INTO BY THE CONFEDERATED SALISH AND KOOTENAI TRIBES, THE STATE OF MONTANA, AND THE UNITED STATES OF AMERICA.

SEE 30052837 MAP EXHIBIT(S) 1.

THE ENFORCEABLE LEVEL OF THIS WATER RIGHT SHALL BE AS DETERMINED BY THE PROCESS SET FORTH IN THE LAW OF ADMINISTRATION, THAT BODY OF LAWS ENACTED BY BOTH THE STATE AND THE TRIBES TO PROVIDE FOR THE ADMINISTRATION OF SURFACE AND GROUNDWATER WITHIN THE RESERVATION AS WELL AS THOSE WATERS THAT APPERTAIN TO THE OPERATION AND MAINTENANCE OF THE FIIP THAT HAVE BEEN DIVERTED OR TRANSPORTED ONTO THE RESERVATION FOR FIIP PURPOSES.

THIS IS A NONCONSUMPTIVE INSTREAM FLOW WATER RIGHT; THE PURPOSE AND INSTREAM PLACE OF USE CANNOT BE CHANGED.

PURSUANT TO ARTICLE III.C.1.D.III OF THE WATER RIGHTS COMPACT ENTERED INTO BY THE CONFEDERATED SALISH AND KOOTENAI TRIBES, THE STATE OF MONTANA, AND THE UNITED STATES OF AMERICA, THE TRIBES HAVE AN INSTREAM FLOW RIGHT FOR THE STREAM REACH IDENTIFIED IN THIS ABSTRACT. THE TRIBES SHALL DEFER THE ENFORCEMENT OF THIS RIGHT UNTIL AN ENFORCEABLE FLOW SCHEDULE FOR THAT RIGHT HAS BEEN ESTABLISHED PURSUANT TO THE PROCESS SET FORTH IN THE LAW OF ADMINISTRATION FOR THE DEVELOPMENT OF SUCH ENFORCEABLE SCHEDULE, WHICH CANNOT OCCUR UNTIL AFTER THE WATER COURT HAS ISSUED ITS FINAL DECREE FOR THE BASIN IN WHICH THIS WATER RIGHT IS LOCATED.

STATE OF MONTANA DEPARTMENT OF NATURAL RESOURCES AND CONSERVATION

1424 9TH AVENUE P.O.BOX 201601 HELENA, MONTANA 59620-1601

GENERAL ABSTRACT

Water Right Number: 76L 30052838 COMPACT

Version: 1 -- ORIGINAL RIGHT

Version Status:

Owners: USA (DEPT OF INTERIOR BUREAU OF INDIAN AFF)

IN TRUST FOR CONFEDERATED SALISH & KOOTENAI

TRIBES

OF MONTANA

911 NE 11TH AVENUE PORTLAND, OR 97232-4169

ALL COMMUNICATION SHALL BE COPIED TO THE CSKT TRIBAL CHAIRMAN AS THE

BENEFICIAL OWNER AT PO BOX 278, PABLO, MT 59855-0278.

Priority Date: TIME IMMEMORIAL
Purpose (use): FISH AND WILDLIFE

Maximum Flow Rate: 2.00 CFS

THE MEASUREMENT POINT FOR THIS WATER RIGHT SHALL BE WITHIN MATT CREEK (SENW SEC 33 T19N R20W) (LAT 4 7° 21' 51.34" N LONG 114 ° 9' 1.07" W). THE ENFORCEABLE SCHEDULE COMPLIANCE POINT SHALL BE ADDED TO THIS WATER RIGHT UPON COMPLETION OF THE PROCESS SET FORTH IN

ARTICLE 111.C.1.D.III OF THE WATER RIGHTS COMPACT.

Maximum Volume:

Source Name: MATT CREEK

Source Type: SURFACE WATER

Point of Diversion and Means of Diversion:

IDGovt LotQtr SecSecTwpRgeCounty1SENW3319N20WLAKE

Period of Diversion: JANUARY 1 TO DECEMBER 31 Flow Rate: 2.00 CFS

Diversion Means: INSTREAM **Diversion Type:** PRIMARY

THE POINT OF DIVERSION IS THE ENFORCEABLE SCHEDULE COMPLIANCE POINT AS SET FORTH IN THE LAW OF ADMINISTRATION CHAPTER II. PART 1.

SECTION 2-1-115 AND MCA 85-20-1902.

Period of Use: JANUARY 1 to DECEMBER 31

Place of Use:

<u>ID</u>	Acres Govt Lot	<u>Qtr Sec</u>	<u>Sec</u>	<u>Twp</u>	Rge	County
1			3	18N	20W	LAKE
2			4	18N	20W	LAKE
3			10	18N	20W	LAKE
4			11	18N	20W	LAKE
5			33	19N	20W	LAKE

Remarks:

THE MAP DATA SOURCE FOR PLACE OF USE AND POINT OF DIVERSION FOR THIS WATER RIGHT ARE CONTAINED IN A GIS DATABASE FILE ENTITLED "CSKT-MT WATER RIGHTS COMPACT." THIS FILE MAY BE DOWNLOADED FROM THE MONTANA STATE LIBRARY (NRIS.MT.GOV) OR OBTAINED IN HARDCOPY FORM FROM THE OFFICE OF THE ENGINEER OF THE FLATHEAD RESERVATION WATER MANAGEMENT BOARD.

THE EXERCISE OF THIS WATER RIGHT IS SUBJECT TO THE TERMS AND CONDITIONS OF THE WATER RIGHTS COMPACT ENTERED INTO BY THE CONFEDERATED SALISH AND KOOTENAI TRIBES, THE STATE OF MONTANA, AND THE UNITED STATES OF AMERICA.

THIS IS A NONCONSUMPTIVE INSTREAM FLOW WATER RIGHT; THE PURPOSE AND INSTREAM PLACE OF USE CANNOT BE CHANGED.

SEE 30052838 MAP EXHIBIT(S) 1.

Page 2 of 2

Remarks:

PURSUANT TO ARTICLE III.C.1.D.III OF THE WATER RIGHTS COMPACT ENTERED INTO BY THE CONFEDERATED SALISH AND KOOTENAI TRIBES, THE STATE OF MONTANA, AND THE UNITED STATES OF AMERICA, THE TRIBES HAVE AN INSTREAM FLOW RIGHT FOR THE STREAM REACH IDENTIFIED IN THIS ABSTRACT. THE TRIBES SHALL DEFER THE ENFORCEMENT OF THIS RIGHT UNTIL AN ENFORCEABLE FLOW SCHEDULE FOR THAT RIGHT HAS BEEN ESTABLISHED PURSUANT TO THE PROCESS SET FORTH IN THE LAW OF ADMINISTRATION FOR THE DEVELOPMENT OF SUCH ENFORCEABLE SCHEDULE, WHICH CANNOT OCCUR UNTIL AFTER THE WATER COURT HAS ISSUED ITS FINAL DECREE FOR THE BASIN IN WHICH THIS WATER RIGHT IS LOCATED.

THE ENFORCEABLE LEVEL OF THIS WATER RIGHT SHALL BE AS DETERMINED BY THE PROCESS SET FORTH IN THE LAW OF ADMINISTRATION, THAT BODY OF LAWS ENACTED BY BOTH THE STATE AND THE TRIBES TO PROVIDE FOR THE ADMINISTRATION OF SURFACE AND GROUNDWATER WITHIN THE RESERVATION AS WELL AS THOSE WATERS THAT APPERTAIN TO THE OPERATION AND MAINTENANCE OF THE FIIP THAT HAVE BEEN DIVERTED OR TRANSPORTED ONTO THE RESERVATION FOR FIIP PURPOSES.

Category: INSTREAM - OTHER

V1.2022_0309 APPENDIX 12

Page 1 of 2

STATE OF MONTANA DEPARTMENT OF NATURAL RESOURCES AND CONSERVATION

1424 9TH AVENUE P.O.BOX 201601 HELENA, MONTANA 59620-1601

GENERAL ABSTRACT

Water Right Number: 76L 30052839 COMPACT

Version: 1 -- ORIGINAL RIGHT

Version Status:

Owners: USA (DEPT OF INTERIOR BUREAU OF INDIAN AFF)

IN TRUST FOR CONFEDERATED SALISH & KOOTENAI

TRIBES

OF MONTANA

911 NE 11TH AVENUE PORTLAND, OR 97232-4169

ALL COMMUNICATION SHALL BE COPIED TO THE CSKT TRIBAL CHAIRMAN AS THE

BENEFICIAL OWNER AT PO BOX 278, PABLO, MT 59855-0278.

Priority Date: TIME IMMEMORIAL
Purpose (use): FISH AND WILDLIFE

Maximum Flow Rate: 223.00 CFS

THE MEASUREMENT POINT FOR THIS WATER RIGHT SHALL BE WITHIN POST CREEK (SENW SEC 33 T19N R20W) (LAT 47° 21' 47.56" N LONG 114° 9' 14.06" W). THE ENFORCEABLE SCHEDULE COMPLIANCE POINT SHALL BE ADDED TO THIS WATER RIGHT UPON COMPLETION OF THE PROCESS SET FORTH IN

ARTICLE 111.C.1.D.III OF THE WATER RIGHTS COMPACT.

Maximum Volume:

Source Name: POST CREEK

Source Type: SURFACE WATER

Point of Diversion and Means of Diversion:

<u>ID</u>	Govt Lot	Qtr Sec	<u>Sec</u>	<u>Twp</u>	<u>Rge</u>	County
1		SENW	33	19N	20W	LAKE

Period of Diversion: JANUARY 1 TO JANUARY 31 71.00 CFS Flow Rate: FEBRUARY 1 TO FEBRUARY 28 59.00 CFS Flow Rate: MARCH 1 TO MARCH 31 Flow Rate: 49.00 CFS APRIL 1 TO APRIL 30 Flow Rate: 55.00 CFS MAY 1 TO MAY 31 Flow Rate: 117.00 CFS JUNE 1 TO JUNE 30 Flow Rate: 213.00 CFS JULY 1 TO JULY 31 Flow Rate: 223.00 CFS **AUGUST 1 TO AUGUST 31** Flow Rate: 113 00 CFS Flow Rate: SEPTEMBER 1 TO SEPTEMBER 30 84.00 CFS OCTOBER 1 TO OCTOBER 31 Flow Rate: 100.00 CFS **NOVEMBER 1 TO NOVEMBER 30** Flow Rate: 88.00 CFS

Diversion Means: INSTREAM **Diversion Type:** PRIMARY

THE POINT OF DIVERSION IS THE ENFORCEABLE SCHEDULE COMPLIANCE POINT AS SET FORTH IN THE LAW OF ADMINISTRATION CHAPTER II. PART 1.

Flow Rate:

71.00 CFS

SECTION 2-1-115 AND MCA 85-20-1902.

DECEMBER 1 TO DECEMBER 31

Period of Use: JANUARY 1 to DECEMBER 31

Place of Use:

<u>ID</u>	Acres	Govt Lot	Qtr Sec	<u>Sec</u>	Twp	Rge	County
1				22	19N	20W	LAKE
2				23	19N	20W	LAKE
3				24	19N	20W	LAKE
4				26	19N	20W	LAKE
5				27	19N	20W	LAKE
6				28	19N	20W	LAKE
7				32	19N	20W	LAKE
8				33	19N	20W	LAKE
9				34	19N	20W	LAKE

Page 2 of 2

Remarks:

THE MAP DATA SOURCE FOR PLACE OF USE AND POINT OF DIVERSION FOR THIS WATER RIGHT ARE CONTAINED IN A GIS DATABASE FILE ENTITLED "CSKT-MT WATER RIGHTS COMPACT." THIS FILE MAY BE DOWNLOADED FROM THE MONTANA STATE LIBRARY (NRIS.MT.GOV) OR OBTAINED IN HARDCOPY FORM FROM THE OFFICE OF THE ENGINEER OF THE FLATHEAD RESERVATION WATER MANAGEMENT BOARD.

THIS IS A NONCONSUMPTIVE INSTREAM FLOW WATER RIGHT; THE PURPOSE AND INSTREAM PLACE OF USE CANNOT BE CHANGED.

THE ENFORCEABLE LEVEL OF THIS WATER RIGHT SHALL BE AS DETERMINED BY THE PROCESS SET FORTH IN THE LAW OF ADMINISTRATION, THAT BODY OF LAWS ENACTED BY BOTH THE STATE AND THE TRIBES TO PROVIDE FOR THE ADMINISTRATION OF SURFACE AND GROUNDWATER WITHIN THE RESERVATION AS WELL AS THOSE WATERS THAT APPERTAIN TO THE OPERATION AND MAINTENANCE OF THE FIIP THAT HAVE BEEN DIVERTED OR TRANSPORTED ONTO THE RESERVATION FOR FIIP PURPOSES.

PURSUANT TO ARTICLE III.C.1.D.III OF THE WATER RIGHTS COMPACT ENTERED INTO BY THE CONFEDERATED SALISH AND KOOTENAI TRIBES, THE STATE OF MONTANA, AND THE UNITED STATES OF AMERICA, THE TRIBES HAVE AN INSTREAM FLOW RIGHT FOR THE STREAM REACH IDENTIFIED IN THIS ABSTRACT. THE TRIBES SHALL DEFER THE ENFORCEMENT OF THIS RIGHT UNTIL AN ENFORCEABLE FLOW SCHEDULE FOR THAT RIGHT HAS BEEN ESTABLISHED PURSUANT TO THE PROCESS SET FORTH IN THE LAW OF ADMINISTRATION FOR THE DEVELOPMENT OF SUCH ENFORCEABLE SCHEDULE, WHICH CANNOT OCCUR UNTIL AFTER THE WATER COURT HAS ISSUED ITS FINAL DECREE FOR THE BASIN IN WHICH THIS WATER RIGHT IS LOCATED.

SEE 30052839 MAP EXHIBIT(S) 1.

THE EXERCISE OF THIS WATER RIGHT IS SUBJECT TO THE TERMS AND CONDITIONS OF THE WATER RIGHTS COMPACT ENTERED INTO BY THE CONFEDERATED SALISH AND KOOTENAI TRIBES, THE STATE OF MONTANA, AND THE UNITED STATES OF AMERICA.

V1.2022_0309 Category: INSTREAM - OTHER **APPENDIX 12**

Page 1 of 2

STATE OF MONTANA DEPARTMENT OF NATURAL RESOURCES AND CONSERVATION

1424 9TH AVENUE P.O.BOX 201601 HELENA, MONTANA 59620-1601

GENERAL ABSTRACT

Water Right Number: 76L 30052840 COMPACT

Version: 1 -- ORIGINAL RIGHT

Version Status:

USA (DEPT OF INTERIOR BUREAU OF INDIAN AFF) **Owners:**

IN TRUST FOR CONFEDERATED SALISH & KOOTENAI

TRIBES

OF MONTANA

911 NE 11TH AVENUE PORTLAND, OR 97232-4169

ALL COMMUNICATION SHALL BE COPIED TO THE CSKT TRIBAL CHAIRMAN AS THE

BENEFICIAL OWNER AT PO BOX 278, PABLO, MT 59855-0278.

Priority Date: TIME IMMEMORIAL Purpose (use): FISH AND WILDLIFE

Maximum Flow Rate: 5.00 CFS

> THE MEASUREMENT POINT FOR THIS WATER RIGHT SHALL BE WITHIN SABINE CREEK (SWNE SEC 15 T18N R20W) (LAT 47° 19' 19.33" N LONG 114° 7' 34.07 W). THE ENFORCEABLE SCHEDULE COMPLIANCE POINT SHALL BE ADDED TO THIS WATER RIGHT UPON COMPLETION OF THE PROCESS SET FORTH IN

ARTICLE 111.C.1.D.III OF THE WATER RIGHTS COMPACT.

Maximum Volume:

Source Name: SABINE CREEK

> **Source Type:** SURFACE WATER

Point of Diversion and Means of Diversion:

$\overline{\mathbf{D}}$	Govt Lot	Qtr Sec	<u>Sec</u>	Twp	<u>Rge</u>	County
1		SWNE	15	18N	20W	LAKE

Period of Diversion: JANUARY 1 TO JANUARY 31 Flow Rate: 2.30 CFS FEBRUARY 1 TO FEBRUARY 28 Flow Rate: 2.40 CFS MARCH 1 TO MARCH 31 Flow Rate: 2.90 CFS APRIL 1 TO APRIL 30 Flow Rate: 5.00 CFS MAY 1 TO MAY 31 Flow Rate: 4.30 CFS JUNE 1 TO JUNE 30 Flow Rate: 0.50 CFS JULY 1 TO JULY 31 Flow Rate: 0.40 CFS **AUGUST 1 TO AUGUST 31** Flow Rate: 0.60 CFS 2.30 CFS SEPTEMBER 1 TO SEPTEMBER 30 Flow Rate: OCTOBER 1 TO OCTOBER 31 Flow Rate: 3.00 CFS **NOVEMBER 1 TO NOVEMBER 30** Flow Rate: 2.90 CFS DECEMBER 1 TO DECEMBER 31 Flow Rate: 2.80 CFS

Diversion Means: INSTREAM Diversion Type: PRIMARY

> THE POINT OF DIVERSION IS THE ENFORCEABLE SCHEDULE COMPLIANCE POINT AS SET FORTH IN THE LAW OF ADMINISTRATION CHAPTER II. PART 1.

SECTION 2-1-115 AND MCA 85-20-1902.

Period of Use: JANUARY 1 to DECEMBER 31

Place of Use:

<u>ID</u>	Acres Govt Lot	Qtr Sec	<u>Sec</u>	<u>Twp</u>	Rge	County
1			30	18N	19W	LAKE
2			31	18N	19W	LAKE
3			32	18N	19W	LAKE
4			14	18N	20W	LAKE
5			15	18N	20W	LAKE
6			23	18N	20W	LAKE
7			24	18N	20W	LAKE
8			25	18N	20W	LAKE

Remarks:

Page 2 of 2

Remarks

THE MAP DATA SOURCE FOR PLACE OF USE AND POINT OF DIVERSION FOR THIS WATER RIGHT ARE CONTAINED IN A GIS DATABASE FILE ENTITLED "CSKT-MT WATER RIGHTS COMPACT." THIS FILE MAY BE DOWNLOADED FROM THE MONTANA STATE LIBRARY (NRIS.MT.GOV) OR OBTAINED IN HARDCOPY FORM FROM THE OFFICE OF THE ENGINEER OF THE FLATHEAD RESERVATION WATER MANAGEMENT BOARD.

PURSUANT TO ARTICLE III.C.1.D.III OF THE WATER RIGHTS COMPACT ENTERED INTO BY THE CONFEDERATED SALISH AND KOOTENAI TRIBES, THE STATE OF MONTANA, AND THE UNITED STATES OF AMERICA, THE TRIBES HAVE AN INSTREAM FLOW RIGHT FOR THE STREAM REACH IDENTIFIED IN THIS ABSTRACT. THE TRIBES SHALL DEFER THE ENFORCEMENT OF THIS RIGHT UNTIL AN ENFORCEABLE FLOW SCHEDULE FOR THAT RIGHT HAS BEEN ESTABLISHED PURSUANT TO THE PROCESS SET FORTH IN THE LAW OF ADMINISTRATION FOR THE DEVELOPMENT OF SUCH ENFORCEABLE SCHEDULE, WHICH CANNOT OCCUR UNTIL AFTER THE WATER COURT HAS ISSUED ITS FINAL DECREE FOR THE BASIN IN WHICH THIS WATER RIGHT IS LOCATED.

SEE 30052840 MAP EXHIBIT(S) 1.

THIS IS A NONCONSUMPTIVE INSTREAM FLOW WATER RIGHT; THE PURPOSE AND INSTREAM PLACE OF USE CANNOT BE CHANGED.

THE EXERCISE OF THIS WATER RIGHT IS SUBJECT TO THE TERMS AND CONDITIONS OF THE WATER RIGHTS COMPACT ENTERED INTO BY THE CONFEDERATED SALISH AND KOOTENAI TRIBES, THE STATE OF MONTANA, AND THE UNITED STATES OF AMERICA.

THE ENFORCEABLE LEVEL OF THIS WATER RIGHT SHALL BE AS DETERMINED BY THE PROCESS SET FORTH IN THE LAW OF ADMINISTRATION, THAT BODY OF LAWS ENACTED BY BOTH THE STATE AND THE TRIBES TO PROVIDE FOR THE ADMINISTRATION OF SURFACE AND GROUNDWATER WITHIN THE RESERVATION AS WELL AS THOSE WATERS THAT APPERTAIN TO THE OPERATION AND MAINTENANCE OF THE FIIP THAT HAVE BEEN DIVERTED OR TRANSPORTED ONTO THE RESERVATION FOR FIIP PURPOSES.

Category: INSTREAM - OTHER

V1.2022_0309 APPENDIX 12 Page 1 of 2

STATE OF MONTANA DEPARTMENT OF NATURAL RESOURCES AND CONSERVATION

1424 9TH AVENUE P.O.BOX 201601 HELENA, MONTANA 59620-1601

GENERAL ABSTRACT

Water Right Number: 76L 30052841 COMPACT

Version: 1 -- ORIGINAL RIGHT

Version Status:

Owners: USA (DEPT OF INTERIOR BUREAU OF INDIAN AFF)

IN TRUST FOR CONFEDERATED SALISH & KOOTENAI

TRIBES

OF MONTANA

911 NE 11TH AVENUE PORTLAND, OR 97232-4169

ALL COMMUNICATION SHALL BE COPIED TO THE CSKT TRIBAL CHAIRMAN AS THE

BENEFICIAL OWNER AT PO BOX 278, PABLO, MT 59855-0278.

Priority Date: TIME IMMEMORIAL
Purpose (use): FISH AND WILDLIFE

Maximum Flow Rate: 224.42 GPM

THE MEASUREMENT POINT FOR THIS WATER RIGHT SHALL BE WITHIN PISTOL CREEK (SESE SEC 9 T18N R20W) (LAT 47° 19' 38.67" N LONG 114° 8' 31.05" W). THE ENFORCEABLE SCHEDULE COMPLIANCE POINT SHALL BE ADDED TO THIS WATER RIGHT UPON COMPLETION OF THE PROCESS SET FORTH IN

ARTICLE 111.C.1.D.III OF THE WATER RIGHTS COMPACT.

Maximum Volume:

Source Name: PISTOL CREEK

Source Type: SURFACE WATER

THE SOURCE IS A TRIBUTARY OF SABINE CREEK.

Point of Diversion and Means of Diversion:

IDGovt LotQtr SecSecTwpRgeCounty1SESE918N20WLAKE

Period of Diversion: JANUARY 1 TO JANUARY 31 Flow Rate: 134.65 GPM

FEBRUARY 1 TO FEBRUARY 28 Flow Rate: 134.65 GPM MARCH 1 TO MARCH 31 Flow Rate: 134.65 GPM APRIL 1 TO APRIL 30 Flow Rate: 179.53 GPM MAY 1 TO MAY 31 Flow Rate: 224.42 GPM JUNE 1 TO JUNE 30 Flow Rate: 179.53 GPM JULY 1 TO JULY 31 Flow Rate: 134.65 GPM **AUGUST 1 TO AUGUST 31** Flow Rate: 134.65 GPM SEPTEMBER 1 TO SEPTEMBER 30 Flow Rate: 134.65 GPM OCTOBER 1 TO OCTOBER 31 Flow Rate: 134.65 GPM **NOVEMBER 1 TO NOVEMBER 30** 134.65 GPM Flow Rate: **DECEMBER 1 TO DECEMBER 31** Flow Rate: 134.65 GPM

Diversion Means: INSTREAM **Diversion Type:** PRIMARY

THE POINT OF DIVERSION IS THE ENFORCEABLE SCHEDULE COMPLIANCE

POINT AS SET FORTH IN THE LAW OF ADMINISTRATION CHAPTER II. PART 1.

SECTION 2-1-115 AND MCA 85-20-1902.

Period of Use: JANUARY 1 to DECEMBER 31

Place of Use:

<u>ID</u>	Acres Govt Lot	<u>Qtr Sec</u>	<u>Sec</u>	<u>Twp</u>	<u>Rge</u>	County
1			2	17N	20W	LAKE
2			9	18N	20W	LAKE
3			16	18N	20W	LAKE
4			21	18N	20W	LAKE
5			22	18N	20W	LAKE
6			27	18N	20W	LAKE
7			34	18N	20W	LAKE
8			35	18N	20W	LAKE

Page 2 of 2

Remarks

THE MAP DATA SOURCE FOR PLACE OF USE AND POINT OF DIVERSION FOR THIS WATER RIGHT ARE CONTAINED IN A GIS DATABASE FILE ENTITLED "CSKT-MT WATER RIGHTS COMPACT." THIS FILE MAY BE DOWNLOADED FROM THE MONTANA STATE LIBRARY (NRIS.MT.GOV) OR OBTAINED IN HARDCOPY FORM FROM THE OFFICE OF THE ENGINEER OF THE FLATHEAD RESERVATION WATER MANAGEMENT BOARD.

PURSUANT TO ARTICLE III.C.1.D.III OF THE WATER RIGHTS COMPACT ENTERED INTO BY THE CONFEDERATED SALISH AND KOOTENAI TRIBES, THE STATE OF MONTANA, AND THE UNITED STATES OF AMERICA, THE TRIBES HAVE AN INSTREAM FLOW RIGHT FOR THE STREAM REACH IDENTIFIED IN THIS ABSTRACT. THE TRIBES SHALL DEFER THE ENFORCEMENT OF THIS RIGHT UNTIL AN ENFORCEABLE FLOW SCHEDULE FOR THAT RIGHT HAS BEEN ESTABLISHED PURSUANT TO THE PROCESS SET FORTH IN THE LAW OF ADMINISTRATION FOR THE DEVELOPMENT OF SUCH ENFORCEABLE SCHEDULE, WHICH CANNOT OCCUR UNTIL AFTER THE WATER COURT HAS ISSUED ITS FINAL DECREE FOR THE BASIN IN WHICH THIS WATER RIGHT IS LOCATED.

THIS IS A NONCONSUMPTIVE INSTREAM FLOW WATER RIGHT; THE PURPOSE AND INSTREAM PLACE OF USE CANNOT BE CHANGED.

THE EXERCISE OF THIS WATER RIGHT IS SUBJECT TO THE TERMS AND CONDITIONS OF THE WATER RIGHTS COMPACT ENTERED INTO BY THE CONFEDERATED SALISH AND KOOTENAI TRIBES, THE STATE OF MONTANA, AND THE UNITED STATES OF AMERICA.

SEE 30052841 MAP EXHIBIT(S) 1.

THE ENFORCEABLE LEVEL OF THIS WATER RIGHT SHALL BE AS DETERMINED BY THE PROCESS SET FORTH IN THE LAW OF ADMINISTRATION, THAT BODY OF LAWS ENACTED BY BOTH THE STATE AND THE TRIBES TO PROVIDE FOR THE ADMINISTRATION OF SURFACE AND GROUNDWATER WITHIN THE RESERVATION AS WELL AS THOSE WATERS THAT APPERTAIN TO THE OPERATION AND MAINTENANCE OF THE FIIP THAT HAVE BEEN DIVERTED OR TRANSPORTED ONTO THE RESERVATION FOR FIIP PURPOSES.

STATE OF MONTANA

DEPARTMENT OF NATURAL RESOURCES AND CONSERVATION

1424 9TH AVENUE P.O.BOX 201601 HELENA, MONTANA 59620-1601

GENERAL ABSTRACT

Water Right Number: 76L 30052842 COMPACT

Version: 1 -- ORIGINAL RIGHT

Version Status:

Owners: USA (DEPT OF INTERIOR BUREAU OF INDIAN AFF)

IN TRUST FOR CONFEDERATED SALISH & KOOTENAI

TRIBES

OF MONTANA

911 NE 11TH AVENUE PORTLAND, OR 97232-4169

ALL COMMUNICATION SHALL BE COPIED TO THE CSKT TRIBAL CHAIRMAN AS THE

BENEFICIAL OWNER AT PO BOX 278, PABLO, MT 59855-0278.

Priority Date: TIME IMMEMORIAL
Purpose (use): FISH AND WILDLIFE

Maximum Flow Rate: 14.00 CFS

THE MEASUREMENT POINT FOR THIS WATER RIGHT SHALL BE WITHIN SABINE CREEK (NENE SEC 5 T18N R20W) (LAT 47° 21 ' 20.07" N LONG 114° 9' 48.23" W). THE ENFORCEABLE SCHEDULE COMPLIANCE POINT SHALL BE ADDED TO THIS WATER RIGHT UPON COMPLETION OF THE PROCESS SET FORTH IN

ARTICLE 111.C.1.D.III OF THE WATER RIGHTS COMPACT.

Maximum Volume:

Source Name: SABINE CREEK

Source Type: SURFACE WATER

Point of Diversion and Means of Diversion:

<u>ID</u>	Govt Lot	<u>Qtr Sec</u>	<u>Sec</u>	<u>Twp</u>	<u>Rge</u>	<u>County</u>
1		NENE	5	18N	20W	LAKE

Period of Diversion: JANUARY 1 TO JANUARY 31 Flow Rate: 11.00 CFS FEBRUARY 1 TO FEBRUARY 28 Flow Rate: 12.00 CFS MARCH 1 TO MARCH 31 12.00 CFS Flow Rate: APRIL 1 TO APRIL 30 Flow Rate: 14.00 CFS MAY 1 TO MAY 31 Flow Rate: 12.00 CFS JUNE 1 TO JUNE 30 Flow Rate: 8.90 CFS JULY 1 TO JULY 31 Flow Rate: 8.00 CFS **AUGUST 1 TO AUGUST 31** Flow Rate: 7 90 CFS SEPTEMBER 1 TO SEPTEMBER 30 Flow Rate: 11.00 CFS OCTOBER 1 TO OCTOBER 31 Flow Rate: 11.00 CFS **NOVEMBER 1 TO NOVEMBER 30** Flow Rate: 13.00 CFS DECEMBER 1 TO DECEMBER 31 Flow Rate: 13.00 CFS

Diversion Means: INSTREAM **Diversion Type:** PRIMARY

THE POINT OF DIVERSION IS THE ENFORCEABLE SCHEDULE COMPLIANCE POINT AS SET FORTH IN THE LAW OF ADMINISTRATION CHAPTER II. PART 1.

SECTION 2-1-115 AND MCA 85-20-1902.

Period of Use: JANUARY 1 to DECEMBER 31

Place of Use:

<u>ID</u>	Acres	Govt Lot	Qtr Sec	<u>Sec</u>	<u>Twp</u>	Rge	County
1				4	18N	20W	LAKE
2				5	18N	20W	LAKE
3				9	18N	20W	LAKE
4				10	18N	20W	LAKE
5				15	18N	20W	LAKE

Remarks:

Page 2 of 2

Remarks:

THE MAP DATA SOURCE FOR PLACE OF USE AND POINT OF DIVERSION FOR THIS WATER RIGHT ARE CONTAINED IN A GIS DATABASE FILE ENTITLED "CSKT-MT WATER RIGHTS COMPACT." THIS FILE MAY BE DOWNLOADED FROM THE MONTANA STATE LIBRARY (NRIS.MT.GOV) OR OBTAINED IN HARDCOPY FORM FROM THE OFFICE OF THE ENGINEER OF THE FLATHEAD RESERVATION WATER MANAGEMENT BOARD.

SEE 30052842 MAP EXHIBIT(S) 1.

PURSUANT TO ARTICLE III.C.1.D.III OF THE WATER RIGHTS COMPACT ENTERED INTO BY THE CONFEDERATED SALISH AND KOOTENAI TRIBES, THE STATE OF MONTANA, AND THE UNITED STATES OF AMERICA, THE TRIBES HAVE AN INSTREAM FLOW RIGHT FOR THE STREAM REACH IDENTIFIED IN THIS ABSTRACT. THE TRIBES SHALL DEFER THE ENFORCEMENT OF THIS RIGHT UNTIL AN ENFORCEABLE FLOW SCHEDULE FOR THAT RIGHT HAS BEEN ESTABLISHED PURSUANT TO THE PROCESS SET FORTH IN THE LAW OF ADMINISTRATION FOR THE DEVELOPMENT OF SUCH ENFORCEABLE SCHEDULE, WHICH CANNOT OCCUR UNTIL AFTER THE WATER COURT HAS ISSUED ITS FINAL DECREE FOR THE BASIN IN WHICH THIS WATER RIGHT IS LOCATED.

THE EXERCISE OF THIS WATER RIGHT IS SUBJECT TO THE TERMS AND CONDITIONS OF THE WATER RIGHTS COMPACT ENTERED INTO BY THE CONFEDERATED SALISH AND KOOTENAI TRIBES, THE STATE OF MONTANA, AND THE UNITED STATES OF AMERICA.

THE ENFORCEABLE LEVEL OF THIS WATER RIGHT SHALL BE AS DETERMINED BY THE PROCESS SET FORTH IN THE LAW OF ADMINISTRATION, THAT BODY OF LAWS ENACTED BY BOTH THE STATE AND THE TRIBES TO PROVIDE FOR THE ADMINISTRATION OF SURFACE AND GROUNDWATER WITHIN THE RESERVATION AS WELL AS THOSE WATERS THAT APPERTAIN TO THE OPERATION AND MAINTENANCE OF THE FIIP THAT HAVE BEEN DIVERTED OR TRANSPORTED ONTO THE RESERVATION FOR FIIP PURPOSES.

THIS IS A NONCONSUMPTIVE INSTREAM FLOW WATER RIGHT; THE PURPOSE AND INSTREAM PLACE OF USE CANNOT BE CHANGED.

Page 1 of 2

STATE OF MONTANA DEPARTMENT OF NATURAL RESOURCES AND CONSERVATION

1424 9TH AVENUE P.O.BOX 201601 HELENA, MONTANA 59620-1601

GENERAL ABSTRACT

Water Right Number: 76L 30052843 COMPACT

Version: 1 -- ORIGINAL RIGHT

Version Status:

USA (DEPT OF INTERIOR BUREAU OF INDIAN AFF) **Owners:**

IN TRUST FOR CONFEDERATED SALISH & KOOTENAI

TRIBES

OF MONTANA

911 NE 11TH AVENUE PORTLAND, OR 97232-4169

ALL COMMUNICATION SHALL BE COPIED TO THE CSKT TRIBAL CHAIRMAN AS THE

BENEFICIAL OWNER AT PO BOX 278, PABLO, MT 59855-0278.

Priority Date: TIME IMMEMORIAL Purpose (use): FISH AND WILDLIFE

Maximum Flow Rate: 387.20 CFS

> THE MEASUREMENT POINT FOR THIS WATER RIGHT SHALL BE WITHIN MISSION CREEK (NENE SEC 35 T19N R21W) (LAT 47° 22' 5.74" N LONG 114° 13' 32.05" W). THE ENFORCEABLE SCHEDULE COMPLIANCE POINT SHALL BE ADDED TO THIS WATER RIGHT UPON COMPLETION OF THE PROCESS SET

FORTH IN ARTICLE 111.C.1.D.III OF THE WATER RIGHTS COMPACT.

Maximum Volume:

Source Name: MISSION CREEK

> **Source Type:** SURFACE WATER

Point of Diversion and Means of Diversion:

$\overline{\mathbf{m}}$	Govt Lot	Qtr Sec	<u>Sec</u>	Twp	<u>Rge</u>	County	
1		NENE	35	19N	21W	LAKE	

Period of Diversion: JANUARY 1 TO JANUARY 31 Flow Rate: 116.00 CFS FEBRUARY 1 TO FEBRUARY 28 Flow Rate: 102.40 CFS MARCH 1 TO MARCH 31 92.20 CFS Flow Rate: APRIL 1 TO APRIL 30 Flow Rate: 101.20 CFS MAY 1 TO MAY 31 Flow Rate: 214.60 CFS JUNE 1 TO JUNE 30 Flow Rate: 387.20 CFS JULY 1 TO JULY 31 Flow Rate: 354.00 CFS **AUGUST 1 TO AUGUST 31** Flow Rate: 191 70 CFS 222.60 CFS SEPTEMBER 1 TO SEPTEMBER 30 Flow Rate: OCTOBER 1 TO OCTOBER 31 Flow Rate: 218.50 CFS **NOVEMBER 1 TO NOVEMBER 30** Flow Rate: 175.60 CFS DECEMBER 1 TO DECEMBER 31 Flow Rate: 126.90 CFS

Diversion Means: INSTREAM Diversion Type: PRIMARY

> THE POINT OF DIVERSION IS THE ENFORCEABLE SCHEDULE COMPLIANCE POINT AS SET FORTH IN THE LAW OF ADMINISTRATION CHAPTER II. PART 1.

SECTION 2-1-115 AND MCA 85-20-1902.

Period of Use: JANUARY 1 to DECEMBER 31

Place of Use:

$\overline{\mathbf{ID}}$	Acres	Govt Lot	Qtr Sec	<u>Sec</u>	<u>Twp</u>	Rge	County
1				4	18N	21W	LAKE
2				4	18N	21W	SANDERS
3				31	19N	20W	LAKE
4				32	19N	20W	LAKE
5				27	19N	21W	LAKE
6				28	19N	21W	LAKE
7				33	19N	21W	LAKE
8				34	19N	21W	LAKE
9				35	19N	21W	LAKE
10				36	19N	21W	LAKE

Page 2 of 2

Remarks

THE MAP DATA SOURCE FOR PLACE OF USE AND POINT OF DIVERSION FOR THIS WATER RIGHT ARE CONTAINED IN A GIS DATABASE FILE ENTITLED "CSKT-MT WATER RIGHTS COMPACT." THIS FILE MAY BE DOWNLOADED FROM THE MONTANA STATE LIBRARY (NRIS.MT.GOV) OR OBTAINED IN HARDCOPY FORM FROM THE OFFICE OF THE ENGINEER OF THE FLATHEAD RESERVATION WATER MANAGEMENT BOARD.

THIS IS A NONCONSUMPTIVE INSTREAM FLOW WATER RIGHT; THE PURPOSE AND INSTREAM PLACE OF USE CANNOT BE CHANGED.

THE EXERCISE OF THIS WATER RIGHT IS SUBJECT TO THE TERMS AND CONDITIONS OF THE WATER RIGHTS COMPACT ENTERED INTO BY THE CONFEDERATED SALISH AND KOOTENAI TRIBES, THE STATE OF MONTANA, AND THE UNITED STATES OF AMERICA.

SEE 30052843 MAP EXHIBIT(S) 1.

PURSUANT TO ARTICLE III.C.1.D.III OF THE WATER RIGHTS COMPACT ENTERED INTO BY THE CONFEDERATED SALISH AND KOOTENAI TRIBES, THE STATE OF MONTANA, AND THE UNITED STATES OF AMERICA, THE TRIBES HAVE AN INSTREAM FLOW RIGHT FOR THE STREAM REACH IDENTIFIED IN THIS ABSTRACT. THE TRIBES SHALL DEFER THE ENFORCEMENT OF THIS RIGHT UNTIL AN ENFORCEABLE FLOW SCHEDULE FOR THAT RIGHT HAS BEEN ESTABLISHED PURSUANT TO THE PROCESS SET FORTH IN THE LAW OF ADMINISTRATION FOR THE DEVELOPMENT OF SUCH ENFORCEABLE SCHEDULE, WHICH CANNOT OCCUR UNTIL AFTER THE WATER COURT HAS ISSUED ITS FINAL DECREE FOR THE BASIN IN WHICH THIS WATER RIGHT IS LOCATED.

THE ENFORCEABLE LEVEL OF THIS WATER RIGHT SHALL BE AS DETERMINED BY THE PROCESS SET FORTH IN THE LAW OF ADMINISTRATION, THAT BODY OF LAWS ENACTED BY BOTH THE STATE AND THE TRIBES TO PROVIDE FOR THE ADMINISTRATION OF SURFACE AND GROUNDWATER WITHIN THE RESERVATION AS WELL AS THOSE WATERS THAT APPERTAIN TO THE OPERATION AND MAINTENANCE OF THE FIIP THAT HAVE BEEN DIVERTED OR TRANSPORTED ONTO THE RESERVATION FOR FIIP PURPOSES.

Category: INSTREAM - OTHER

V1.2022_0309 **APPENDIX 12** Page 1 of 2

STATE OF MONTANA DEPARTMENT OF NATURAL RESOURCES AND CONSERVATION

1424 9TH AVENUE P.O.BOX 201601 HELENA, MONTANA 59620-1601

GENERAL ABSTRACT

Water Right Number: 76L 30052844 COMPACT

Version: 1 -- ORIGINAL RIGHT

Version Status:

USA (DEPT OF INTERIOR BUREAU OF INDIAN AFF) **Owners:**

IN TRUST FOR CONFEDERATED SALISH & KOOTENAI

TRIBES

OF MONTANA

911 NE 11TH AVENUE PORTLAND, OR 97232-4169

ALL COMMUNICATION SHALL BE COPIED TO THE CSKT TRIBAL CHAIRMAN AS THE

BENEFICIAL OWNER AT PO BOX 278, PABLO, MT 59855-0278.

Priority Date: TIME IMMEMORIAL Purpose (use): FISH AND WILDLIFE

Maximum Flow Rate: 6.10 CFS

> THE MEASUREMENT POINT FOR THIS WATER RIGHT SHALL BE WITHIN SULLIVAN CREEK (NENE SEC 8 T24N R23W) (LAT 47° 51' 32.78" N LONG 114° 33' 54.08" W). THE ENFORCEABLE SCHEDULE COMPLIANCE POINT SHALL BE ADDED TO THIS WATER RIGHT UPON COMPLETION OF THE PROCESS SET

FORTH IN ARTICLE 111.C.1.D.III OF THE WATER RIGHTS COMPACT.

Maximum Volume:

Source Name: SULLIVAN CREEK **Source Type:** SURFACE WATER

Point of Diversion and Means of Diversion:

<u>ID</u>	Govt Lot	Qtr Sec	<u>Sec</u>	Twp	Rge	County
1		NENE	8	24N	23W	FLATHEAD

Period of Diversion: JANUARY 1 TO JANUARY 31 Flow Rate: 1.90 CFS FEBRUARY 1 TO FEBRUARY 28 Flow Rate: 1.90 CFS MARCH 1 TO MARCH 31 1.90 CFS Flow Rate: APRIL 1 TO APRIL 30 Flow Rate: 6.10 CFS MAY 1 TO MAY 31 Flow Rate: 3.70 CFS JUNE 1 TO JUNE 30 Flow Rate: 3.40 CFS JULY 1 TO JULY 31 Flow Rate: 1.90 CFS **AUGUST 1 TO AUGUST 31** Flow Rate: 1.90 CFS SEPTEMBER 1 TO SEPTEMBER 30 Flow Rate: 1.90 CFS OCTOBER 1 TO OCTOBER 31 Flow Rate: 1.90 CFS **NOVEMBER 1 TO NOVEMBER 30** Flow Rate: 1.90 CFS

Diversion Means: INSTREAM Diversion Type: PRIMARY

> THE POINT OF DIVERSION IS THE ENFORCEABLE SCHEDULE COMPLIANCE POINT AS SET FORTH IN THE LAW OF ADMINISTRATION CHAPTER II. PART 1.

Flow Rate:

1.90 CFS

SECTION 2-1-115 AND MCA 85-20-1902.

DECEMBER 1 TO DECEMBER 31

Period of Use: JANUARY 1 to DECEMBER 31

Place of Use:

$\overline{\mathbf{D}}$	Acres Govt Lot	Qtr Sec Sec	Twp	Rge	County
1		5	24N	23W	FLATHEAD
2		8	24N	23W	FLATHEAD
3		33	25N	23W	FLATHEAD

Remarks:

THE MAP DATA SOURCE FOR PLACE OF USE AND POINT OF DIVERSION FOR THIS WATER RIGHT ARE CONTAINED IN A GIS DATABASE FILE ENTITLED "CSKT-MT WATER RIGHTS COMPACT." THIS FILE MAY BE DOWNLOADED FROM THE MONTANA STATE LIBRARY (NRIS.MT.GOV) OR OBTAINED IN HARDCOPY FORM FROM THE OFFICE OF THE ENGINEER OF THE FLATHEAD RESERVATION WATER MANAGEMENT BOARD.

Page 2 of 2

. ...

Remarks

SEE 30052844 MAP EXHIBIT(S) 1.

PURSUANT TO ARTICLE III.C.1.D.III OF THE WATER RIGHTS COMPACT ENTERED INTO BY THE CONFEDERATED SALISH AND KOOTENAI TRIBES, THE STATE OF MONTANA, AND THE UNITED STATES OF AMERICA, THE TRIBES HAVE AN INSTREAM FLOW RIGHT FOR THE STREAM REACH IDENTIFIED IN THIS ABSTRACT. THE TRIBES SHALL DEFER THE ENFORCEMENT OF THIS RIGHT UNTIL AN ENFORCEABLE FLOW SCHEDULE FOR THAT RIGHT HAS BEEN ESTABLISHED PURSUANT TO THE PROCESS SET FORTH IN THE LAW OF ADMINISTRATION FOR THE DEVELOPMENT OF SUCH ENFORCEABLE SCHEDULE, WHICH CANNOT OCCUR UNTIL AFTER THE WATER COURT HAS ISSUED ITS FINAL DECREE FOR THE BASIN IN WHICH THIS WATER RIGHT IS LOCATED.

THE EXERCISE OF THIS WATER RIGHT IS SUBJECT TO THE TERMS AND CONDITIONS OF THE WATER RIGHTS COMPACT ENTERED INTO BY THE CONFEDERATED SALISH AND KOOTENAI TRIBES, THE STATE OF MONTANA, AND THE UNITED STATES OF AMERICA.

THE ENFORCEABLE LEVEL OF THIS WATER RIGHT SHALL BE AS DETERMINED BY THE PROCESS SET FORTH IN THE LAW OF ADMINISTRATION, THAT BODY OF LAWS ENACTED BY BOTH THE STATE AND THE TRIBES TO PROVIDE FOR THE ADMINISTRATION OF SURFACE AND GROUNDWATER WITHIN THE RESERVATION AS WELL AS THOSE WATERS THAT APPERTAIN TO THE OPERATION AND MAINTENANCE OF THE FIIP THAT HAVE BEEN DIVERTED OR TRANSPORTED ONTO THE RESERVATION FOR FIIP PURPOSES.

THIS IS A NONCONSUMPTIVE INSTREAM FLOW WATER RIGHT; THE PURPOSE AND INSTREAM PLACE OF USE CANNOT BE CHANGED.

STATE OF MONTANA DEPARTMENT OF NATURAL RESOURCES AND CONSERVATION

1424 9TH AVENUE P.O.BOX 201601 HELENA, MONTANA 59620-1601

GENERAL ABSTRACT

Water Right Number: 76L 30052845 COMPACT

Version: 1 -- ORIGINAL RIGHT

Version Status:

USA (DEPT OF INTERIOR BUREAU OF INDIAN AFF) **Owners:**

IN TRUST FOR CONFEDERATED SALISH & KOOTENAI

TRIBES

OF MONTANA

911 NE 11TH AVENUE PORTLAND, OR 97232-4169

ALL COMMUNICATION SHALL BE COPIED TO THE CSKT TRIBAL CHAIRMAN AS THE

BENEFICIAL OWNER AT PO BOX 278, PABLO, MT 59855-0278.

Priority Date: TIME IMMEMORIAL Purpose (use): FISH AND WILDLIFE

Maximum Flow Rate: 15.00 CFS

> THE MEASUREMENT POINT FOR THIS WATER RIGHT SHALL BE WITHIN SULLIVAN CREEK (NWNE SEC 36 T23N R24W) (LAT 47° 42' 52.37" N LONG 114° 36' 39.27" W). THE ENFORCEABLE SCHEDULE COMPLIANCE POINT SHALL BE ADDED TO THIS WATER RIGHT UPON COMPLETION OF THE PROCESS SET

> > 2.70 CFS

FORTH IN ARTICLE 111.C.1.D.III OF THE WATER RIGHTS COMPACT.

Maximum Volume:

Source Name: SULLIVAN CREEK **Source Type:** SURFACE WATER

Point of Diversion and Means of Diversion:

<u>ID</u>	Govt Lot	Qtr Sec	<u>Sec</u>	<u>Twp</u>	<u>Rge</u>	County
1		NWNE	36	23N	24W	SANDERS
Period	of Diversion: JANUARY 1 TO	O JANUAR	Y 31			Flow Rate:

FEBRUARY 1 TO FEBRUARY 28 Flow Rate: 2.80 CFS MARCH 1 TO MARCH 31 4.60 CFS Flow Rate: APRIL 1 TO APRIL 30 Flow Rate: 15.00 CFS MAY 1 TO MAY 31 Flow Rate: 8.40 CFS JUNE 1 TO JUNE 30 Flow Rate: 7.30 CFS JULY 1 TO JULY 31 Flow Rate: 1.70 CFS **AUGUST 1 TO AUGUST 31** Flow Rate: 1.30 CFS SEPTEMBER 1 TO SEPTEMBER 30 Flow Rate: 1.70 CFS OCTOBER 1 TO OCTOBER 31 Flow Rate: 2.10 CFS **NOVEMBER 1 TO NOVEMBER 30** Flow Rate: 2.60 CFS **DECEMBER 1 TO DECEMBER 31** Flow Rate: 2.40 CFS

Diversion Means: INSTREAM Diversion Type: PRIMARY

> THE POINT OF DIVERSION IS THE ENFORCEABLE SCHEDULE COMPLIANCE POINT AS SET FORTH IN THE LAW OF ADMINISTRATION CHAPTER II. PART 1.

SECTION 2-1-115 AND MCA 85-20-1902.

Period of Use: JANUARY 1 to DECEMBER 31

Place of Use:

<u>ID</u>	Acres	Govt Lot	Qtr Sec	<u>Sec</u>	<u>Twp</u>	Rge	County
1				6	23N	23W	LAKE
2				7	23N	23W	LAKE
3				7	23N	23W	SANDERS
4				30	23N	23W	SANDERS
5				12	23N	24W	SANDERS
6				13	23N	24W	SANDERS
7				24	23N	24W	SANDERS
8				25	23N	24W	SANDERS
9				36	23N	24W	SANDERS
10				31	24N	23W	FLATHEAD
11				31	24N	23W	LAKE
12				24	24N	24W	SANDERS

PROPOSED.V1.2015

Page 2 of 2

Place of Use:

<u>ID</u>	Acres Govt Lot	<u>Qtr Sec</u>	<u>Sec</u>	<u>Twp</u>	<u>Rge</u>	County	
13			25	24N	24W	SANDERS	
14			36	24N	24W	FLATHEAD	
15			36	24N	24W	SANDERS	

Remarks:

THE MAP DATA SOURCE FOR PLACE OF USE AND POINT OF DIVERSION FOR THIS WATER RIGHT ARE CONTAINED IN A GIS DATABASE FILE ENTITLED "CSKT-MT WATER RIGHTS COMPACT." THIS FILE MAY BE DOWNLOADED FROM THE MONTANA STATE LIBRARY (NRIS.MT.GOV) OR OBTAINED IN HARDCOPY FORM FROM THE OFFICE OF THE ENGINEER OF THE FLATHEAD RESERVATION WATER MANAGEMENT BOARD.

THE EXERCISE OF THIS WATER RIGHT IS SUBJECT TO THE TERMS AND CONDITIONS OF THE WATER RIGHTS COMPACT ENTERED INTO BY THE CONFEDERATED SALISH AND KOOTENAI TRIBES, THE STATE OF MONTANA, AND THE UNITED STATES OF AMERICA.

THIS IS A NONCONSUMPTIVE INSTREAM FLOW WATER RIGHT; THE PURPOSE AND INSTREAM PLACE OF USE CANNOT BE CHANGED.

PURSUANT TO ARTICLE III.C.1.D.III OF THE WATER RIGHTS COMPACT ENTERED INTO BY THE CONFEDERATED SALISH AND KOOTENAI TRIBES, THE STATE OF MONTANA, AND THE UNITED STATES OF AMERICA, THE TRIBES HAVE AN INSTREAM FLOW RIGHT FOR THE STREAM REACH IDENTIFIED IN THIS ABSTRACT. THE TRIBES SHALL DEFER THE ENFORCEMENT OF THIS RIGHT UNTIL AN ENFORCEABLE FLOW SCHEDULE FOR THAT RIGHT HAS BEEN ESTABLISHED PURSUANT TO THE PROCESS SET FORTH IN THE LAW OF ADMINISTRATION FOR THE DEVELOPMENT OF SUCH ENFORCEABLE SCHEDULE, WHICH CANNOT OCCUR UNTIL AFTER THE WATER COURT HAS ISSUED ITS FINAL DECREE FOR THE BASIN IN WHICH THIS WATER RIGHT IS LOCATED.

SEE 30052845 MAP EXHIBIT(S) 1.

THE ENFORCEABLE LEVEL OF THIS WATER RIGHT SHALL BE AS DETERMINED BY THE PROCESS SET FORTH IN THE LAW OF ADMINISTRATION, THAT BODY OF LAWS ENACTED BY BOTH THE STATE AND THE TRIBES TO PROVIDE FOR THE ADMINISTRATION OF SURFACE AND GROUNDWATER WITHIN THE RESERVATION AS WELL AS THOSE WATERS THAT APPERTAIN TO THE OPERATION AND MAINTENANCE OF THE FIIP THAT HAVE BEEN DIVERTED OR TRANSPORTED ONTO THE RESERVATION FOR FIIP PURPOSES.

Page 1 of 2

STATE OF MONTANA DEPARTMENT OF NATURAL RESOURCES AND CONSERVATION

1424 9TH AVENUE P.O.BOX 201601 HELENA, MONTANA 59620-1601

GENERAL ABSTRACT

Water Right Number: 76L 30052846 COMPACT

Version: 1 -- ORIGINAL RIGHT

Version Status:

Owners: USA (DEPT OF INTERIOR BUREAU OF INDIAN AFF)

IN TRUST FOR CONFEDERATED SALISH & KOOTENAI

TRIBES

OF MONTANA

911 NE 11TH AVENUE PORTLAND, OR 97232-4169

ALL COMMUNICATION SHALL BE COPIED TO THE CSKT TRIBAL CHAIRMAN AS THE

BENEFICIAL OWNER AT PO BOX 278, PABLO, MT 59855-0278.

Priority Date: TIME IMMEMORIAL
Purpose (use): FISH AND WILDLIFE

Maximum Flow Rate: 3.40 CFS

THE MEASUREMENT POINT FOR THIS WATER RIGHT SHALL BE WITHIN GARDEN CREEK (SENE SEC 21 T22N R24W) (LAT 47° 39' 12.66" N LONG 114° 40' 26.34" W). THE ENFORCEABLE SCHEDULE COMPLIANCE POINT SHALL BE ADDED TO THIS WATER RIGHT UPON COMPLETION OF THE PROCESS SET

FORTH IN ARTICLE 111.C.1.D.III OF THE WATER RIGHTS COMPACT.

Maximum Volume:

Source Name: GARDEN CREEK

Source Type: SURFACE WATER

Point of Diversion and Means of Diversion:

IDGovt LotQtr SecSecTwpRgeCounty1SENE2122N24WSANDERS

Period of Diversion: JANUARY 1 TO JANUARY 31 Flow Rate: 0.00 CFS

FEBRUARY 1 TO FEBRUARY 28 Flow Rate: 1.00 CFS MARCH 1 TO MARCH 31 Flow Rate: 0.80 CFS **APRIL 1 TO APRIL 30** Flow Rate: 3.40 CFS MAY 1 TO MAY 31 Flow Rate: 2.30 CFS JUNE 1 TO JUNE 30 Flow Rate: 1.30 CFS JULY 1 TO JULY 31 Flow Rate: 0.00 CFS **AUGUST 1 TO AUGUST 31** Flow Rate: 0.00 CFS SEPTEMBER 1 TO SEPTEMBER 30 Flow Rate: 0.00 CFS OCTOBER 1 TO OCTOBER 31 Flow Rate: 0.00 CFS **NOVEMBER 1 TO NOVEMBER 30** Flow Rate: 0.00 CFS DECEMBER 1 TO DECEMBER 31 Flow Rate: 0.00 CFS

Diversion Means: INSTREAM **Diversion Type:** PRIMARY

THE POINT OF DIVERSION IS THE ENFORCEABLE SCHEDULE COMPLIANCE POINT AS SET FORTH IN THE LAW OF ADMINISTRATION CHAPTER II. PART 1.

SECTION 2-1-115 AND MCA 85-20-1902.

Period of Use: JANUARY 1 to DECEMBER 31

Place of Use:

ID **County** Acres Govt Lot Otr Sec Rge Sec **Twp** 24W **SANDERS** 1 20 22N 2 21 22N 24W SANDERS

Remarks:

THE MAP DATA SOURCE FOR PLACE OF USE AND POINT OF DIVERSION FOR THIS WATER RIGHT ARE CONTAINED IN A GIS DATABASE FILE ENTITLED "CSKT-MT WATER RIGHTS COMPACT." THIS FILE MAY BE DOWNLOADED FROM THE MONTANA STATE LIBRARY (NRIS.MT.GOV) OR OBTAINED IN HARDCOPY FORM FROM THE OFFICE OF THE ENGINEER OF THE FLATHEAD RESERVATION WATER MANAGEMENT BOARD.

Page 2 of 2

Remarks:

THE EXERCISE OF THIS WATER RIGHT IS SUBJECT TO THE TERMS AND CONDITIONS OF THE WATER RIGHTS COMPACT ENTERED INTO BY THE CONFEDERATED SALISH AND KOOTENAI TRIBES, THE STATE OF MONTANA, AND THE UNITED STATES OF AMERICA.

PURSUANT TO ARTICLE III.C.1.D.III OF THE WATER RIGHTS COMPACT ENTERED INTO BY THE CONFEDERATED SALISH AND KOOTENAI TRIBES, THE STATE OF MONTANA, AND THE UNITED STATES OF AMERICA, THE TRIBES HAVE AN INSTREAM FLOW RIGHT FOR THE STREAM REACH IDENTIFIED IN THIS ABSTRACT. THE TRIBES SHALL DEFER THE ENFORCEMENT OF THIS RIGHT UNTIL AN ENFORCEABLE FLOW SCHEDULE FOR THAT RIGHT HAS BEEN ESTABLISHED PURSUANT TO THE PROCESS SET FORTH IN THE LAW OF ADMINISTRATION FOR THE DEVELOPMENT OF SUCH ENFORCEABLE SCHEDULE, WHICH CANNOT OCCUR UNTIL AFTER THE WATER COURT HAS ISSUED ITS FINAL DECREE FOR THE BASIN IN WHICH THIS WATER RIGHT IS LOCATED.

SEE 30052846 MAP EXHIBIT(S) 1.

THIS IS A NONCONSUMPTIVE INSTREAM FLOW WATER RIGHT; THE PURPOSE AND INSTREAM PLACE OF USE CANNOT BE CHANGED.

THE ENFORCEABLE LEVEL OF THIS WATER RIGHT SHALL BE AS DETERMINED BY THE PROCESS SET FORTH IN THE LAW OF ADMINISTRATION, THAT BODY OF LAWS ENACTED BY BOTH THE STATE AND THE TRIBES TO PROVIDE FOR THE ADMINISTRATION OF SURFACE AND GROUNDWATER WITHIN THE RESERVATION AS WELL AS THOSE WATERS THAT APPERTAIN TO THE OPERATION AND MAINTENANCE OF THE FIIP THAT HAVE BEEN DIVERTED OR TRANSPORTED ONTO THE RESERVATION FOR FIIP PURPOSES.

V1.2022_0309 **APPENDIX 12** Page 1 of 2

STATE OF MONTANA DEPARTMENT OF NATURAL RESOURCES AND CONSERVATION

1424 9TH AVENUE P.O.BOX 201601 HELENA, MONTANA 59620-1601

GENERAL ABSTRACT

Water Right Number: 76L 30052847 COMPACT

Version: 1 -- ORIGINAL RIGHT

Version Status:

USA (DEPT OF INTERIOR BUREAU OF INDIAN AFF) **Owners:**

IN TRUST FOR CONFEDERATED SALISH & KOOTENAI

TRIBES

OF MONTANA

911 NE 11TH AVENUE PORTLAND, OR 97232-4169

ALL COMMUNICATION SHALL BE COPIED TO THE CSKT TRIBAL CHAIRMAN AS THE

BENEFICIAL OWNER AT PO BOX 278, PABLO, MT 59855-0278.

Priority Date: TIME IMMEMORIAL Purpose (use): FISH AND WILDLIFE

Maximum Flow Rate: 8.30 CFS

> THE MEASUREMENT POINT FOR THIS WATER RIGHT SHALL BE WITHIN GARCEAU GULCH (NWNW SEC 33 T22N R23W) (LAT 47° 37' 47.01" N LONG 114° 33' 43.19" W). THE ENFORCEABLE SCHEDULE COMPLIANCE POINT SHALL BE ADDED TO THIS WATER RIGHT UPON COMPLETION OF THE PROCESS SET

FORTH IN ARTICLE 111.C.1.D.III OF THE WATER RIGHTS COMPACT.

Maximum Volume:

Source Name: GARCEAU GULCH Source Type: SURFACE WATER

Point of Diversion and Means of Diversion:

<u>ID</u>	Govt Lot	Qtr Sec	<u>Sec</u>	<u>Twp</u>	<u>Rge</u>	County
1		NWNW	33	22N	23W	LAKE

Period of Diversion: JANUARY 1 TO JANUARY 31	Flow Rate:	0.00 CFS
FEBRUARY 1 TO FEBRUARY 28	Flow Rate:	2.50 CFS
MARCH 1 TO MARCH 31	Flow Rate:	2.10 CFS
APRIL 1 TO APRIL 30	Flow Rate:	8.30 CFS
MAY 1 TO MAY 31	Flow Rate:	5.60 CFS
JUNE 1 TO JUNE 30	Flow Rate:	3.30 CFS
JULY 1 TO JULY 31	Flow Rate:	0.00 CFS
AUGUST 1 TO AUGUST 31	Flow Rate:	0.00 CFS
SEPTEMBER 1 TO SEPTEMBER 30	Flow Rate:	0.00 CFS
OCTOBER 1 TO OCTOBER 31	Flow Rate:	0.00 CFS
NOVEMBER 1 TO NOVEMBER 30	Flow Rate:	0.00 CFS
DECEMBER 1 TO DECEMBER 31	Flow Rate:	0.00 CFS

Diversion Means: INSTREAM Diversion Type: PRIMARY

> THE POINT OF DIVERSION IS THE ENFORCEABLE SCHEDULE COMPLIANCE POINT AS SET FORTH IN THE LAW OF ADMINISTRATION CHAPTER II. PART 1.

SECTION 2-1-115 AND MCA 85-20-1902.

Period of Use: JANUARY 1 to DECEMBER 31

Place of Use:

<u>ID</u>	Acres Gove	t Lot Qtr Se	ec Sec	<u>Twp</u>	Rge	County
1			6	22N	22W	LAKE
2			1	22N	23W	LAKE
3			11	22N	23W	LAKE
4			12	22N	23W	LAKE
5			14	22N	23W	LAKE
6			15	22N	23W	LAKE
7			21	22N	23W	LAKE
8			22	22N	23W	LAKE
9			28	22N	23W	LAKE
10			33	22N	23W	LAKE

Page 2 of 2

Remarks:

THE MAP DATA SOURCE FOR PLACE OF USE AND POINT OF DIVERSION FOR THIS WATER RIGHT ARE CONTAINED IN A GIS DATABASE FILE ENTITLED "CSKT-MT WATER RIGHTS COMPACT." THIS FILE MAY BE DOWNLOADED FROM THE MONTANA STATE LIBRARY (NRIS.MT.GOV) OR OBTAINED IN HARDCOPY FORM FROM THE OFFICE OF THE ENGINEER OF THE FLATHEAD RESERVATION WATER MANAGEMENT BOARD.

SEE 30052847 MAP EXHIBIT(S) 1.

PURSUANT TO ARTICLE III.C.1.D.III OF THE WATER RIGHTS COMPACT ENTERED INTO BY THE CONFEDERATED SALISH AND KOOTENAI TRIBES, THE STATE OF MONTANA, AND THE UNITED STATES OF AMERICA, THE TRIBES HAVE AN INSTREAM FLOW RIGHT FOR THE STREAM REACH IDENTIFIED IN THIS ABSTRACT. THE TRIBES SHALL DEFER THE ENFORCEMENT OF THIS RIGHT UNTIL AN ENFORCEABLE FLOW SCHEDULE FOR THAT RIGHT HAS BEEN ESTABLISHED PURSUANT TO THE PROCESS SET FORTH IN THE LAW OF ADMINISTRATION FOR THE DEVELOPMENT OF SUCH ENFORCEABLE SCHEDULE, WHICH CANNOT OCCUR UNTIL AFTER THE WATER COURT HAS ISSUED ITS FINAL DECREE FOR THE BASIN IN WHICH THIS WATER RIGHT IS LOCATED.

THE ENFORCEABLE LEVEL OF THIS WATER RIGHT SHALL BE AS DETERMINED BY THE PROCESS SET FORTH IN THE LAW OF ADMINISTRATION, THAT BODY OF LAWS ENACTED BY BOTH THE STATE AND THE TRIBES TO PROVIDE FOR THE ADMINISTRATION OF SURFACE AND GROUNDWATER WITHIN THE RESERVATION AS WELL AS THOSE WATERS THAT APPERTAIN TO THE OPERATION AND MAINTENANCE OF THE FIIP THAT HAVE BEEN DIVERTED OR TRANSPORTED ONTO THE RESERVATION FOR FIIP PURPOSES.

THE EXERCISE OF THIS WATER RIGHT IS SUBJECT TO THE TERMS AND CONDITIONS OF THE WATER RIGHTS COMPACT ENTERED INTO BY THE CONFEDERATED SALISH AND KOOTENAI TRIBES, THE STATE OF MONTANA, AND THE UNITED STATES OF AMERICA.

THIS IS A NONCONSUMPTIVE INSTREAM FLOW WATER RIGHT; THE PURPOSE AND INSTREAM PLACE OF USE CANNOT BE CHANGED.

STATE OF MONTANA DEPARTMENT OF NATURAL RESOURCES AND CONSERVATION

1424 9TH AVENUE P.O.BOX 201601 HELENA, MONTANA 59620-1601

GENERAL ABSTRACT

Water Right Number: 76L 30052848 COMPACT

Version: 1 -- ORIGINAL RIGHT

Version Status:

Owners: USA (DEPT OF INTERIOR BUREAU OF INDIAN AFF)

IN TRUST FOR CONFEDERATED SALISH & KOOTENAL

TRIBES

OF MONTANA

911 NE 11TH AVENUE PORTLAND, OR 97232-4169

ALL COMMUNICATION SHALL BE COPIED TO THE CSKT TRIBAL CHAIRMAN AS THE

BENEFICIAL OWNER AT PO BOX 278, PABLO, MT 59855-0278.

Priority Date: TIME IMMEMORIAL
Purpose (use): FISH AND WILDLIFE

Maximum Flow Rate: 179.53 GPM

THE MEASUREMENT POINT FOR THIS WATER RIGHT SHALL BE WITHIN WILKS GULCH (SENW SEC 10 T21N R23W) (LAT 47° 35' 52.84" N LONG 114° 31' 53.88" W). THE ENFORCEABLE SCHEDULE COMPLIANCE POINT SHALL BE ADDED TO THIS WATER RIGHT UPON COMPLETION OF THE PROCESS SET FORTH IN

ARTICLE 111.C.1.D.III OF THE WATER RIGHTS COMPACT.

Maximum Volume:

Source Name: WILKS GULCH

Source Type: SURFACE WATER

Point of Diversion and Means of Diversion:

<u>ID</u>	Govt Lot	Qtr Sec	<u>Sec</u>	<u>Twp</u>	<u>Rge</u>	County
1		SENW	10	21N	23W	SANDERS

Period of Diversion: JANUARY 1 TO JANUARY 31 Flow Rate: 89.77 GPM FEBRUARY 1 TO FEBRUARY 28 Flow Rate: 89.77 GPM MARCH 1 TO MARCH 31 89.77 GPM Flow Rate: APRIL 1 TO APRIL 30 Flow Rate: 134.65 GPM MAY 1 TO MAY 31 Flow Rate: 179.53 GPM JUNE 1 TO JUNE 30 Flow Rate: 134.65 GPM JULY 1 TO JULY 31 Flow Rate: 89.77 GPM **AUGUST 1 TO AUGUST 31** Flow Rate: 89 77 GPM SEPTEMBER 1 TO SEPTEMBER 30 Flow Rate: 44.88 GPM OCTOBER 1 TO OCTOBER 31 Flow Rate: 44.88 GPM **NOVEMBER 1 TO NOVEMBER 30** Flow Rate: 44.88 GPM DECEMBER 1 TO DECEMBER 31 Flow Rate: 44.88 GPM

Diversion Means: INSTREAM **Diversion Type:** PRIMARY

THE POINT OF DIVERSION IS THE ENFORCEABLE SCHEDULE COMPLIANCE POINT AS SET FORTH IN THE LAW OF ADMINISTRATION CHAPTER II. PART 1.

SECTION 2-1-115 AND MCA 85-20-1902.

Period of Use: JANUARY 1 to DECEMBER 31

Place of Use:

<u>ID</u>	Acres	Govt Lot	Qtr Sec	<u>Sec</u>	<u>Twp</u>	Rge	County
1				9	21N	23W	SANDERS
2				10	21N	23W	SANDERS
3				16	21N	23W	SANDERS
4				17	21N	23W	SANDERS
5				19	21N	23W	SANDERS
6				20	21N	23W	SANDERS

Page 2 of 2

Remarks:

THE MAP DATA SOURCE FOR PLACE OF USE AND POINT OF DIVERSION FOR THIS WATER RIGHT ARE CONTAINED IN A GIS DATABASE FILE ENTITLED "CSKT-MT WATER RIGHTS COMPACT." THIS FILE MAY BE DOWNLOADED FROM THE MONTANA STATE LIBRARY (NRIS.MT.GOV) OR OBTAINED IN HARDCOPY FORM FROM THE OFFICE OF THE ENGINEER OF THE FLATHEAD RESERVATION WATER MANAGEMENT BOARD.

SEE 30052848 MAP EXHIBIT(S) 1.

THE ENFORCEABLE LEVEL OF THIS WATER RIGHT SHALL BE AS DETERMINED BY THE PROCESS SET FORTH IN THE LAW OF ADMINISTRATION, THAT BODY OF LAWS ENACTED BY BOTH THE STATE AND THE TRIBES TO PROVIDE FOR THE ADMINISTRATION OF SURFACE AND GROUNDWATER WITHIN THE RESERVATION AS WELL AS THOSE WATERS THAT APPERTAIN TO THE OPERATION AND MAINTENANCE OF THE FIIP THAT HAVE BEEN DIVERTED OR TRANSPORTED ONTO THE RESERVATION FOR FIIP PURPOSES.

THIS IS A NONCONSUMPTIVE INSTREAM FLOW WATER RIGHT; THE PURPOSE AND INSTREAM PLACE OF USE CANNOT BE CHANGED.

PURSUANT TO ARTICLE III.C.1.D.III OF THE WATER RIGHTS COMPACT ENTERED INTO BY THE CONFEDERATED SALISH AND KOOTENAI TRIBES, THE STATE OF MONTANA, AND THE UNITED STATES OF AMERICA, THE TRIBES HAVE AN INSTREAM FLOW RIGHT FOR THE STREAM REACH IDENTIFIED IN THIS ABSTRACT. THE TRIBES SHALL DEFER THE ENFORCEMENT OF THIS RIGHT UNTIL AN ENFORCEABLE FLOW SCHEDULE FOR THAT RIGHT HAS BEEN ESTABLISHED PURSUANT TO THE PROCESS SET FORTH IN THE LAW OF ADMINISTRATION FOR THE DEVELOPMENT OF SUCH ENFORCEABLE SCHEDULE, WHICH CANNOT OCCUR UNTIL AFTER THE WATER COURT HAS ISSUED ITS FINAL DECREE FOR THE BASIN IN WHICH THIS WATER RIGHT IS LOCATED.

THE EXERCISE OF THIS WATER RIGHT IS SUBJECT TO THE TERMS AND CONDITIONS OF THE WATER RIGHTS COMPACT ENTERED INTO BY THE CONFEDERATED SALISH AND KOOTENAI TRIBES, THE STATE OF MONTANA, AND THE UNITED STATES OF AMERICA.

Page 1 of 2

STATE OF MONTANA DEPARTMENT OF NATURAL RESOURCES AND CONSERVATION

1424 9TH AVENUE P.O.BOX 201601 HELENA, MONTANA 59620-1601

GENERAL ABSTRACT

Water Right Number: 76L 30052849 COMPACT

Version: 1 -- ORIGINAL RIGHT

Version Status:

Owners: USA (DEPT OF INTERIOR BUREAU OF INDIAN AFF)

IN TRUST FOR CONFEDERATED SALISH & KOOTENAI

TRIBES

OF MONTANA

911 NE 11TH AVENUE PORTLAND, OR 97232-4169

ALL COMMUNICATION SHALL BE COPIED TO THE CSKT TRIBAL CHAIRMAN AS THE

BENEFICIAL OWNER AT PO BOX 278, PABLO, MT 59855-0278.

Priority Date: TIME IMMEMORIAL
Purpose (use): FISH AND WILDLIFE

Maximum Flow Rate: 1.40 CFS

THE MEASUREMENT POINT FOR THIS WATER RIGHT SHALL BE WITHIN OLIVER GULCH (NENE SEC 25 T21N R23W) (LAT 47° 33' 26.51" N LONG 114° 28' 44.33" W). THE ENFORCEABLE SCHEDULE COMPLIANCE POINT SHALL BE ADDED TO THIS WATER RIGHT UPON COMPLETION OF THE PROCESS SET FORTH IN

ARTICLE 111.C.1.D.III OF THE WATER RIGHTS COMPACT.

Maximum Volume:

Source Name: OLIVER GULCH

Source Type: SURFACE WATER

Point of Diversion and Means of Diversion:

<u>ID</u>	Govt Lot	Qtr Sec	<u>Sec</u>	<u>Twp</u>	<u>Rge</u>	County
1		NENE	25	21N	23W	SANDERS

Period of Diversion: JANUARY 1 TO JANUARY 31 Flow Rate: 0.60 CFS FEBRUARY 1 TO FEBRUARY 28 Flow Rate: 0.80 CFS MARCH 1 TO MARCH 31 0.60 CFS Flow Rate: APRIL 1 TO APRIL 30 Flow Rate: 1.20 CFS MAY 1 TO MAY 31 Flow Rate: 1.40 CFS JUNE 1 TO JUNE 30 Flow Rate: 1.10 CFS JULY 1 TO JULY 31 Flow Rate: 0.60 CFS **AUGUST 1 TO AUGUST 31** Flow Rate: 0.60 CFS 0.50 CFS SEPTEMBER 1 TO SEPTEMBER 30 Flow Rate: OCTOBER 1 TO OCTOBER 31 Flow Rate: 0.50 CFS **NOVEMBER 1 TO NOVEMBER 30** Flow Rate: 0.50 CFS DECEMBER 1 TO DECEMBER 31 Flow Rate: 0.50 CFS

Diversion Means: INSTREAM **Diversion Type:** PRIMARY

THE POINT OF DIVERSION IS THE ENFORCEABLE SCHEDULE COMPLIANCE POINT AS SET FORTH IN THE LAW OF ADMINISTRATION CHAPTER II. PART 1.

SECTION 2-1-115 AND MCA 85-20-1902.

Period of Use: JANUARY 1 to DECEMBER 31

Place of Use:

$\overline{\mathbf{D}}$	<u>Acres</u>	Govt Lot	Qtr Sec	<u>Sec</u>	<u>Twp</u>	Rge	County
1				5	21N	22W	LAKE
2				7	21N	22W	SANDERS
3				8	21N	22W	LAKE
4				8	21N	22W	SANDERS
5				18	21N	22W	SANDERS
6				19	21N	22W	SANDERS
7				30	21N	22W	SANDERS
8				25	21N	23W	SANDERS
9				20	22N	22W	LAKE
10				29	22N	22W	LAKE
11				32	22N	22W	LAKE

Page 2 of 2

Remarks:

THE MAP DATA SOURCE FOR PLACE OF USE AND POINT OF DIVERSION FOR THIS WATER RIGHT ARE CONTAINED IN A GIS DATABASE FILE ENTITLED "CSKT-MT WATER RIGHTS COMPACT." THIS FILE MAY BE DOWNLOADED FROM THE MONTANA STATE LIBRARY (NRIS.MT.GOV) OR OBTAINED IN HARDCOPY FORM FROM THE OFFICE OF THE ENGINEER OF THE FLATHEAD RESERVATION WATER MANAGEMENT BOARD.

THE EXERCISE OF THIS WATER RIGHT IS SUBJECT TO THE TERMS AND CONDITIONS OF THE WATER RIGHTS COMPACT ENTERED INTO BY THE CONFEDERATED SALISH AND KOOTENAI TRIBES, THE STATE OF MONTANA, AND THE UNITED STATES OF AMERICA.

THIS IS A NONCONSUMPTIVE INSTREAM FLOW WATER RIGHT; THE PURPOSE AND INSTREAM PLACE OF USE CANNOT BE CHANGED.

SEE 30052849 MAP EXHIBIT(S) 1.

PURSUANT TO ARTICLE III.C.1.D.III OF THE WATER RIGHTS COMPACT ENTERED INTO BY THE CONFEDERATED SALISH AND KOOTENAI TRIBES, THE STATE OF MONTANA, AND THE UNITED STATES OF AMERICA, THE TRIBES HAVE AN INSTREAM FLOW RIGHT FOR THE STREAM REACH IDENTIFIED IN THIS ABSTRACT. THE TRIBES SHALL DEFER THE ENFORCEMENT OF THIS RIGHT UNTIL AN ENFORCEABLE FLOW SCHEDULE FOR THAT RIGHT HAS BEEN ESTABLISHED PURSUANT TO THE PROCESS SET FORTH IN THE LAW OF ADMINISTRATION FOR THE DEVELOPMENT OF SUCH ENFORCEABLE SCHEDULE, WHICH CANNOT OCCUR UNTIL AFTER THE WATER COURT HAS ISSUED ITS FINAL DECREE FOR THE BASIN IN WHICH THIS WATER RIGHT IS LOCATED.

THE ENFORCEABLE LEVEL OF THIS WATER RIGHT SHALL BE AS DETERMINED BY THE PROCESS SET FORTH IN THE LAW OF ADMINISTRATION, THAT BODY OF LAWS ENACTED BY BOTH THE STATE AND THE TRIBES TO PROVIDE FOR THE ADMINISTRATION OF SURFACE AND GROUNDWATER WITHIN THE RESERVATION AS WELL AS THOSE WATERS THAT APPERTAIN TO THE OPERATION AND MAINTENANCE OF THE FIIP THAT HAVE BEEN DIVERTED OR TRANSPORTED ONTO THE RESERVATION FOR FIIP PURPOSES.

Page 1 of 2

STATE OF MONTANA DEPARTMENT OF NATURAL RESOURCES AND CONSERVATION

1424 9TH AVENUE P.O.BOX 201601 HELENA, MONTANA 59620-1601

GENERAL ABSTRACT

Water Right Number: 76L 30052850 COMPACT

Version: 1 -- ORIGINAL RIGHT

Version Status:

Owners: USA (DEPT OF INTERIOR BUREAU OF INDIAN AFF)

IN TRUST FOR CONFEDERATED SALISH & KOOTENAI

TRIBES

OF MONTANA

911 NE 11TH AVENUE PORTLAND, OR 97232-4169

ALL COMMUNICATION SHALL BE COPIED TO THE CSKT TRIBAL CHAIRMAN AS THE

BENEFICIAL OWNER AT PO BOX 278, PABLO, MT 59855-0278.

Priority Date: TIME IMMEMORIAL
Purpose (use): FISH AND WILDLIFE

Maximum Flow Rate: 2.40 CFS

THE MEASUREMENT POINT FOR THIS WATER RIGHT SHALL BE WITHIN BIG GULCH (SENE SEC 1 T20N R23W) (LAT 47° 31 $^{\prime}$ 28.53" N LONG 114° 27' 44.85" W). THE ENFORCEABLE SCHEDULE COMPLIANCE POINT SHALL BE ADDED TO THIS WATER RIGHT UPON COMPLETION OF THE PROCESS SET FORTH IN

ARTICLE 111.C.1.D.III OF THE WATER RIGHTS COMPACT.

Maximum Volume:

Source Name: BIG GULCH

Source Type: SURFACE WATER

Point of Diversion and Means of Diversion:

<u>ID</u>	Govt Lot	Qtr Sec	<u>Sec</u>	<u>Twp</u>	Rge	County
1		SENE	1	20N	23W	SANDERS
Period of D	viversion: JANUARY 1 T	O JANUAR	Y 31			Flow Rate:

0.40 CFS FEBRUARY 1 TO FEBRUARY 28 Flow Rate: 0.50 CFS MARCH 1 TO MARCH 31 0.60 CFS Flow Rate: APRIL 1 TO APRIL 30 Flow Rate: 2.00 CFS MAY 1 TO MAY 31 Flow Rate: 2.40 CFS JUNE 1 TO JUNE 30 Flow Rate: 1.20 CFS JULY 1 TO JULY 31 Flow Rate: 0.60 CFS **AUGUST 1 TO AUGUST 31** Flow Rate: 0.30 CFS 0.20 CFS SEPTEMBER 1 TO SEPTEMBER 30 Flow Rate: OCTOBER 1 TO OCTOBER 31 Flow Rate: 0.10 CFS **NOVEMBER 1 TO NOVEMBER 30** Flow Rate: 0.20 CFS DECEMBER 1 TO DECEMBER 31 Flow Rate: 0.20 CFS

Diversion Means: INSTREAM **Diversion Type:** PRIMARY

THE POINT OF DIVERSION IS THE ENFORCEABLE SCHEDULE COMPLIANCE POINT AS SET FORTH IN THE LAW OF ADMINISTRATION CHAPTER II. PART 1.

SECTION 2-1-115 AND MCA 85-20-1902.

Period of Use: JANUARY 1 to DECEMBER 31

Place of Use:

$\underline{\mathbf{ID}}$	Acres	Govt Lot	Qtr Sec	<u>Sec</u>	<u>Twp</u>	Rge	County
1				1	20N	23W	SANDERS
2				2	20N	23W	SANDERS
3				3	20N	23W	SANDERS
4				4	20N	23W	SANDERS
5				9	20N	23W	SANDERS
6				16	20N	23W	SANDERS
7				35	21N	23W	SANDERS
8				36	21N	23W	SANDERS

Page 2 of 2

Remarks

THE MAP DATA SOURCE FOR PLACE OF USE AND POINT OF DIVERSION FOR THIS WATER RIGHT ARE CONTAINED IN A GIS DATABASE FILE ENTITLED "CSKT-MT WATER RIGHTS COMPACT." THIS FILE MAY BE DOWNLOADED FROM THE MONTANA STATE LIBRARY (NRIS.MT.GOV) OR OBTAINED IN HARDCOPY FORM FROM THE OFFICE OF THE ENGINEER OF THE FLATHEAD RESERVATION WATER MANAGEMENT BOARD.

PURSUANT TO ARTICLE III.C.1.D.III OF THE WATER RIGHTS COMPACT ENTERED INTO BY THE CONFEDERATED SALISH AND KOOTENAI TRIBES, THE STATE OF MONTANA, AND THE UNITED STATES OF AMERICA, THE TRIBES HAVE AN INSTREAM FLOW RIGHT FOR THE STREAM REACH IDENTIFIED IN THIS ABSTRACT. THE TRIBES SHALL DEFER THE ENFORCEMENT OF THIS RIGHT UNTIL AN ENFORCEABLE FLOW SCHEDULE FOR THAT RIGHT HAS BEEN ESTABLISHED PURSUANT TO THE PROCESS SET FORTH IN THE LAW OF ADMINISTRATION FOR THE DEVELOPMENT OF SUCH ENFORCEABLE SCHEDULE, WHICH CANNOT OCCUR UNTIL AFTER THE WATER COURT HAS ISSUED ITS FINAL DECREE FOR THE BASIN IN WHICH THIS WATER RIGHT IS LOCATED.

SEE 30052850 MAP EXHIBIT(S) 1.

THE EXERCISE OF THIS WATER RIGHT IS SUBJECT TO THE TERMS AND CONDITIONS OF THE WATER RIGHTS COMPACT ENTERED INTO BY THE CONFEDERATED SALISH AND KOOTENAI TRIBES, THE STATE OF MONTANA, AND THE UNITED STATES OF AMERICA.

THIS IS A NONCONSUMPTIVE INSTREAM FLOW WATER RIGHT; THE PURPOSE AND INSTREAM PLACE OF USE CANNOT BE CHANGED.

THE ENFORCEABLE LEVEL OF THIS WATER RIGHT SHALL BE AS DETERMINED BY THE PROCESS SET FORTH IN THE LAW OF ADMINISTRATION, THAT BODY OF LAWS ENACTED BY BOTH THE STATE AND THE TRIBES TO PROVIDE FOR THE ADMINISTRATION OF SURFACE AND GROUNDWATER WITHIN THE RESERVATION AS WELL AS THOSE WATERS THAT APPERTAIN TO THE OPERATION AND MAINTENANCE OF THE FIIP THAT HAVE BEEN DIVERTED OR TRANSPORTED ONTO THE RESERVATION FOR FIIP PURPOSES.

Category: INSTREAM - OTHER

V1.2022_0309 **APPENDIX 12**

Page 1 of 2

STATE OF MONTANA DEPARTMENT OF NATURAL RESOURCES AND CONSERVATION

1424 9TH AVENUE P.O.BOX 201601 HELENA, MONTANA 59620-1601

GENERAL ABSTRACT

Water Right Number: 76L 30052851 COMPACT

Version: 1 -- ORIGINAL RIGHT

Version Status:

USA (DEPT OF INTERIOR BUREAU OF INDIAN AFF) **Owners:**

IN TRUST FOR CONFEDERATED SALISH & KOOTENAI

TRIBES

OF MONTANA

911 NE 11TH AVENUE PORTLAND, OR 97232-4169

ALL COMMUNICATION SHALL BE COPIED TO THE CSKT TRIBAL CHAIRMAN AS THE

BENEFICIAL OWNER AT PO BOX 278, PABLO, MT 59855-0278.

Priority Date: TIME IMMEMORIAL Purpose (use): FISH AND WILDLIFE

Maximum Flow Rate: 296.23 GPM

> THE MEASUREMENT POINT FOR THIS WATER RIGHT SHALL BE WITHIN WHISKEY CREEK (NWNE SEC 24 T20N R23W) (LAT 47° 29' 1.38" N LONG 114° 27' 46.87" W). THE ENFORCEABLE SCHEDULE COMPLIANCE POINT SHALL BE ADDED TO THIS WATER RIGHT UPON COMPLETION OF THE PROCESS SET

FORTH IN ARTICLE 111.C.1.D.III OF THE WATER RIGHTS COMPACT.

Maximum Volume:

Source Name: WHISKEY CREEK

Source Type: SURFACE WATER Point of Diversion and Means of Diversion:

Govt Lot Qtr Sec <u>Twp</u> ID Rge County <u>Sec</u> **NWNE** 23W **SANDERS** 1 24 20N

Period of Diversion: JANUARY 1 TO JANUARY 31 Flow Rate: 0.00 GPM

> FEBRUARY 1 TO FEBRUARY 28 Flow Rate: 89.77 GPM MARCH 1 TO MARCH 31 76.30 GPM Flow Rate: **APRIL 1 TO APRIL 30** Flow Rate: 296.23 GPM MAY 1 TO MAY 31 Flow Rate: 201.97 GPM JUNE 1 TO JUNE 30 Flow Rate: 116.70 GPM JULY 1 TO JULY 31 Flow Rate: 0.00 GPM **AUGUST 1 TO AUGUST 31** Flow Rate: 0.00 GPM SEPTEMBER 1 TO SEPTEMBER 30 Flow Rate: 0.00 GPM OCTOBER 1 TO OCTOBER 31 Flow Rate: 0.00 GPM **NOVEMBER 1 TO NOVEMBER 30** Flow Rate: 0.00 GPM DECEMBER 1 TO DECEMBER 31 Flow Rate: 0.00 GPM

Diversion Means: INSTREAM Diversion Type: PRIMARY

> THE POINT OF DIVERSION IS THE ENFORCEABLE SCHEDULE COMPLIANCE POINT AS SET FORTH IN THE LAW OF ADMINISTRATION CHAPTER II. PART 1.

SECTION 2-1-115 AND MCA 85-20-1902.

Period of Use: JANUARY 1 to DECEMBER 31

Place of Use:

<u>ID</u>	Acres Govt Lot	Qtr Sec	<u>Sec</u>	<u>Twp</u>	Rge	County
1			22	20N	23W	SANDERS
2			23	20N	23W	SANDERS
3			24	20N	23W	SANDERS

Remarks:

THE MAP DATA SOURCE FOR PLACE OF USE AND POINT OF DIVERSION FOR THIS WATER RIGHT ARE CONTAINED IN A GIS DATABASE FILE ENTITLED "CSKT-MT WATER RIGHTS COMPACT." THIS FILE MAY BE DOWNLOADED FROM THE MONTANA STATE LIBRARY (NRIS.MT.GOV) OR OBTAINED IN HARDCOPY FORM FROM THE OFFICE OF THE ENGINEER OF THE FLATHEAD RESERVATION WATER MANAGEMENT BOARD.

Page 2 of 2

Remarks:

PURSUANT TO ARTICLE III.C.1.D.III OF THE WATER RIGHTS COMPACT ENTERED INTO BY THE CONFEDERATED SALISH AND KOOTENAI TRIBES, THE STATE OF MONTANA, AND THE UNITED STATES OF AMERICA, THE TRIBES HAVE AN INSTREAM FLOW RIGHT FOR THE STREAM REACH IDENTIFIED IN THIS ABSTRACT. THE TRIBES SHALL DEFER THE ENFORCEMENT OF THIS RIGHT UNTIL AN ENFORCEABLE FLOW SCHEDULE FOR THAT RIGHT HAS BEEN ESTABLISHED PURSUANT TO THE PROCESS SET FORTH IN THE LAW OF ADMINISTRATION FOR THE DEVELOPMENT OF SUCH ENFORCEABLE SCHEDULE, WHICH CANNOT OCCUR UNTIL AFTER THE WATER COURT HAS ISSUED ITS FINAL DECREE FOR THE BASIN IN WHICH THIS WATER RIGHT IS LOCATED.

THIS IS A NONCONSUMPTIVE INSTREAM FLOW WATER RIGHT; THE PURPOSE AND INSTREAM PLACE OF USE CANNOT BE CHANGED.

THE ENFORCEABLE LEVEL OF THIS WATER RIGHT SHALL BE AS DETERMINED BY THE PROCESS SET FORTH IN THE LAW OF ADMINISTRATION, THAT BODY OF LAWS ENACTED BY BOTH THE STATE AND THE TRIBES TO PROVIDE FOR THE ADMINISTRATION OF SURFACE AND GROUNDWATER WITHIN THE RESERVATION AS WELL AS THOSE WATERS THAT APPERTAIN TO THE OPERATION AND MAINTENANCE OF THE FIIP THAT HAVE BEEN DIVERTED OR TRANSPORTED ONTO THE RESERVATION FOR FIIP PURPOSES.

THE EXERCISE OF THIS WATER RIGHT IS SUBJECT TO THE TERMS AND CONDITIONS OF THE WATER RIGHTS COMPACT ENTERED INTO BY THE CONFEDERATED SALISH AND KOOTENAI TRIBES, THE STATE OF MONTANA, AND THE UNITED STATES OF AMERICA.

SEE 30052851 MAP EXHIBIT(S) 1.

V1.2022_0309 **APPENDIX 12** Page 1 of 2

STATE OF MONTANA

1424 9TH AVENUE P.O.BOX 201601 HELENA, MONTANA 59620-1601

DEPARTMENT OF NATURAL RESOURCES AND CONSERVATION

GENERAL ABSTRACT

Water Right Number: 76L 30052852 COMPACT

Version: 1 -- ORIGINAL RIGHT

Version Status:

USA (DEPT OF INTERIOR BUREAU OF INDIAN AFF) **Owners:**

IN TRUST FOR CONFEDERATED SALISH & KOOTENAI

TRIBES

OF MONTANA

911 NE 11TH AVENUE PORTLAND, OR 97232-4169

ALL COMMUNICATION SHALL BE COPIED TO THE CSKT TRIBAL CHAIRMAN AS THE

BENEFICIAL OWNER AT PO BOX 278, PABLO, MT 59855-0278.

Priority Date: TIME IMMEMORIAL Purpose (use): FISH AND WILDLIFE

Maximum Flow Rate: 202.00 CFS

> THE MEASUREMENT POINT FOR THIS WATER RIGHT SHALL BE WITHIN LITTLE BITTERROOT RIVER (SESE SEC 13 T20N R22W) (LAT 47° 29' 18.74" N LONG 114° 20' 3.00" W). THE ENFORCEABLE SCHEDULE COMPLIANCE POINT SHALL BE ADDED TO THIS WATER RIGHT UPON COMPLETION OF THE PROCESS SET

FORTH IN ARTICLE 111.C.1.D.III OF THE WATER RIGHTS COMPACT.

Maximum Volume:

Source Name: LITTLE BITTERROOT RIVER **Source Type:** SURFACE WATER

Point of Diversion and Means of Diversion:

Govt Lot Qtr Sec ΙD <u>Sec</u> Rge County Twp **SANDERS** 1 SESE 20N 22W 13

Period of Diversion: JANUARY 1 TO JANUARY 31 Flow Rate: 75.30 CFS

> FEBRUARY 1 TO FEBRUARY 28 Flow Rate: 106.60 CFS MARCH 1 TO MARCH 31 115.70 CFS Flow Rate: APRIL 1 TO APRIL 30 Flow Rate: 202.00 CFS MAY 1 TO MAY 31 Flow Rate: 179.10 CFS JUNE 1 TO JUNE 30 Flow Rate: 110.10 CFS JULY 1 TO JULY 31 Flow Rate: 28.40 CFS **AUGUST 1 TO AUGUST 31** Flow Rate: 48 80 CFS SEPTEMBER 1 TO SEPTEMBER 30 38.50 CFS Flow Rate: OCTOBER 1 TO OCTOBER 31 Flow Rate: 38.00 CFS **NOVEMBER 1 TO NOVEMBER 30** Flow Rate: 38.00 CFS DECEMBER 1 TO DECEMBER 31 Flow Rate: 26.80 CFS

Diversion Means: INSTREAM Diversion Type: PRIMARY

> THE POINT OF DIVERSION IS THE ENFORCEABLE SCHEDULE COMPLIANCE POINT AS SET FORTH IN THE LAW OF ADMINISTRATION CHAPTER II. PART 1.

SECTION 2-1-115 AND MCA 85-20-1902.

Period of Use: JANUARY 1 to DECEMBER 31

Place of Use:

$\overline{\mathbf{ID}}$	Acres	Govt Lot	Qtr Sec	<u>Sec</u>	Twp	Rge	County
1				18	20N	21W	SANDERS
2				6	20N	22W	SANDERS
3				7	20N	22W	SANDERS
4				13	20N	22W	LAKE
5				13	20N	22W	SANDERS
6				19	20N	22W	SANDERS
7				23	20N	22W	SANDERS
8				24	20N	22W	SANDERS
9				26	20N	22W	SANDERS
10				27	20N	22W	SANDERS
11				28	20N	22W	SANDERS
12				29	20N	22W	SANDERS

PROPOSED.V1.2015

Place of Use:

20000 02 0000							
<u>ID</u>	Acres	Govt Lot	Qtr Sec	<u>Sec</u>	<u>Twp</u>	Rge	County
13				30	20N	22W	SANDERS
14				32	20N	22W	SANDERS
15				33	20N	22W	SANDERS
16				1	20N	23W	SANDERS
17				12	20N	23W	SANDERS
18				13	20N	23W	SANDERS
19				24	20N	23W	SANDERS
20				25	20N	23W	SANDERS
21				27	20N	23W	SANDERS
22				30	21N	22W	SANDERS
23				31	21N	22W	SANDERS
24				3	21N	23W	LAKE
25				4	21N	23W	LAKE
26				10	21N	23W	LAKE
27				10	21N	23W	SANDERS
28				14	21N	23W	SANDERS
29				15	21N	23W	SANDERS
30				23	21N	23W	SANDERS
31				24	21N	23W	SANDERS
32				25	21N	23W	SANDERS

Remarks:

THE MAP DATA SOURCE FOR PLACE OF USE AND POINT OF DIVERSION FOR THIS WATER RIGHT ARE CONTAINED IN A GIS DATABASE FILE ENTITLED "CSKT-MT WATER RIGHTS COMPACT." THIS FILE MAY BE DOWNLOADED FROM THE MONTANA STATE LIBRARY (NRIS.MT.GOV) OR OBTAINED IN HARDCOPY FORM FROM THE OFFICE OF THE ENGINEER OF THE FLATHEAD RESERVATION WATER MANAGEMENT BOARD

THIS IS A NONCONSUMPTIVE INSTREAM FLOW WATER RIGHT; THE PURPOSE AND INSTREAM PLACE OF USE CANNOT BE CHANGED.

SEE 30052852 MAP EXHIBIT(S) 1 THROUGH 6.

PURSUANT TO ARTICLE III.C.1.D.III OF THE WATER RIGHTS COMPACT ENTERED INTO BY THE CONFEDERATED SALISH AND KOOTENAI TRIBES, THE STATE OF MONTANA, AND THE UNITED STATES OF AMERICA, THE TRIBES HAVE AN INSTREAM FLOW RIGHT FOR THE STREAM REACH IDENTIFIED IN THIS ABSTRACT. THE TRIBES SHALL DEFER THE ENFORCEMENT OF THIS RIGHT UNTIL AN ENFORCEABLE FLOW SCHEDULE FOR THAT RIGHT HAS BEEN ESTABLISHED PURSUANT TO THE PROCESS SET FORTH IN THE LAW OF ADMINISTRATION FOR THE DEVELOPMENT OF SUCH ENFORCEABLE SCHEDULE, WHICH CANNOT OCCUR UNTIL AFTER THE WATER COURT HAS ISSUED ITS FINAL DECREE FOR THE BASIN IN WHICH THIS WATER RIGHT IS LOCATED.

THE ENFORCEABLE LEVEL OF THIS WATER RIGHT SHALL BE AS DETERMINED BY THE PROCESS SET FORTH IN THE LAW OF ADMINISTRATION, THAT BODY OF LAWS ENACTED BY BOTH THE STATE AND THE TRIBES TO PROVIDE FOR THE ADMINISTRATION OF SURFACE AND GROUNDWATER WITHIN THE RESERVATION AS WELL AS THOSE WATERS THAT APPERTAIN TO THE OPERATION AND MAINTENANCE OF THE FIIP THAT HAVE BEEN DIVERTED OR TRANSPORTED ONTO THE RESERVATION FOR FIIP PURPOSES.

THE EXERCISE OF THIS WATER RIGHT IS SUBJECT TO THE TERMS AND CONDITIONS OF THE WATER RIGHTS COMPACT ENTERED INTO BY THE CONFEDERATED SALISH AND KOOTENAI TRIBES, THE STATE OF MONTANA, AND THE UNITED STATES OF AMERICA.

Page 1 of 2

STATE OF MONTANA DEPARTMENT OF NATURAL RESOURCES AND CONSERVATION

1424 9TH AVENUE P.O.BOX 201601 HELENA, MONTANA 59620-1601

GENERAL ABSTRACT

Water Right Number: 76L 30052853 COMPACT

Version: 1 -- ORIGINAL RIGHT

Version Status:

Owners: USA (DEPT OF INTERIOR BUREAU OF INDIAN AFF)

IN TRUST FOR CONFEDERATED SALISH & KOOTENAI

TRIBES

OF MONTANA

911 NE 11TH AVENUE PORTLAND, OR 97232-4169

ALL COMMUNICATION SHALL BE COPIED TO THE CSKT TRIBAL CHAIRMAN AS THE

BENEFICIAL OWNER AT PO BOX 278, PABLO, MT 59855-0278.

Priority Date: TIME IMMEMORIAL
Purpose (use): FISH AND WILDLIFE

Maximum Flow Rate: 24.80 CFS

THE MEASUREMENT POINT FOR THIS WATER RIGHT SHALL BE WITHIN CAMAS CREEK (SESW SEC 30 T19N R23W) (LAT 47° 22' 17.38" N LONG 114° 34' 41 .82" W). THE ENFORCEABLE SCHEDULE COMPLIANCE POINT SHALL BE ADDED TO THIS WATER RIGHT UPON COMPLETION OF THE PROCESS SET FORTH IN

Rge County

7.20 CFS 0.10 CFS

ARTICLE 111.C.1.D.III OF THE WATER RIGHTS COMPACT.

Sec

Maximum Volume:

ID

Source Name: CAMAS CREEK

Source Type: SURFACE WATER

Govt Lot

Point of Diversion and Means of Diversion:

1	SESW	30	19N	23W	SANDERS	
Period of Diversion: JANUARY 1 T	O JANUAR	Y 31			Flow Rate:	-
FEBRUARY 1	TO FEBRU	ARY 2	28		Flow Rate:	10

Otr Sec

MARCH 1 TO MARCH 31 9.00 CFS Flow Rate: APRIL 1 TO APRIL 30 Flow Rate: 24.80 CFS MAY 1 TO MAY 31 Flow Rate: 19.00 CFS JUNE 1 TO JUNE 30 Flow Rate: 13.00 CFS JULY 1 TO JULY 31 Flow Rate: 4.00 CFS **AUGUST 1 TO AUGUST 31** Flow Rate: 3 80 CFS 2.40 CFS SEPTEMBER 1 TO SEPTEMBER 30 Flow Rate: OCTOBER 1 TO OCTOBER 31 Flow Rate: 2.50 CFS **NOVEMBER 1 TO NOVEMBER 30** Flow Rate: 2.80 CFS DECEMBER 1 TO DECEMBER 31 Flow Rate: 2.40 CFS

Twp

Diversion Means: INSTREAM **Diversion Type:** PRIMARY

THE POINT OF DIVERSION IS THE ENFORCEABLE SCHEDULE COMPLIANCE POINT AS SET FORTH IN THE LAW OF ADMINISTRATION CHAPTER II. PART 1.

SECTION 2-1-115 AND MCA 85-20-1902.

Period of Use: JANUARY 1 to DECEMBER 31

Place of Use:

2000 02 0000							
<u>ID</u>	Acres	Govt Lot	Qtr Sec	<u>Sec</u>	Twp	Rge	County
1				18	19N	23W	SANDERS
2				19	19N	23W	SANDERS
3				30	19N	23W	SANDERS
4				2	19N	24W	SANDERS
5				11	19N	24W	SANDERS
6				12	19N	24W	SANDERS
7				13	19N	24W	SANDERS
8				18	20N	24W	SANDERS
9				19	20N	24W	SANDERS
10				20	20N	24W	SANDERS
11				21	20N	24W	SANDERS
12				27	20N	24W	SANDERS

PROPOSED.V1.2015

Acres Govt Lot

Page 2 of 2

Place of Use:

==	110105	GOTT BOT	Qui bee	<u> </u>	<u> </u>	1150	<u>county</u>	
13				28	20N	24W	SANDERS	
14				34	20N	24W	SANDERS	
15				35	20N	24W	SANDERS	

Otr Sec Sec

Remarks:

THE MAP DATA SOURCE FOR PLACE OF USE AND POINT OF DIVERSION FOR THIS WATER RIGHT ARE CONTAINED IN A GIS DATABASE FILE ENTITLED "CSKT-MT WATER RIGHTS COMPACT." THIS FILE MAY BE DOWNLOADED FROM THE MONTANA STATE LIBRARY (NRIS.MT.GOV) OR OBTAINED IN HARDCOPY FORM FROM THE OFFICE OF THE ENGINEER OF THE FLATHEAD RESERVATION WATER MANAGEMENT BOARD.

Twn

Rge County

THIS IS A NONCONSUMPTIVE INSTREAM FLOW WATER RIGHT; THE PURPOSE AND INSTREAM PLACE OF USE CANNOT BE CHANGED.

THE EXERCISE OF THIS WATER RIGHT IS SUBJECT TO THE TERMS AND CONDITIONS OF THE WATER RIGHTS COMPACT ENTERED INTO BY THE CONFEDERATED SALISH AND KOOTENAI TRIBES, THE STATE OF MONTANA, AND THE UNITED STATES OF AMERICA.

PURSUANT TO ARTICLE III.C.1.D.III OF THE WATER RIGHTS COMPACT ENTERED INTO BY THE CONFEDERATED SALISH AND KOOTENAI TRIBES, THE STATE OF MONTANA, AND THE UNITED STATES OF AMERICA, THE TRIBES HAVE AN INSTREAM FLOW RIGHT FOR THE STREAM REACH IDENTIFIED IN THIS ABSTRACT. THE TRIBES SHALL DEFER THE ENFORCEMENT OF THIS RIGHT UNTIL AN ENFORCEABLE FLOW SCHEDULE FOR THAT RIGHT HAS BEEN ESTABLISHED PURSUANT TO THE PROCESS SET FORTH IN THE LAW OF ADMINISTRATION FOR THE DEVELOPMENT OF SUCH ENFORCEABLE SCHEDULE, WHICH CANNOT OCCUR UNTIL AFTER THE WATER COURT HAS ISSUED ITS FINAL DECREE FOR THE BASIN IN WHICH THIS WATER RIGHT IS LOCATED.

THE ENFORCEABLE LEVEL OF THIS WATER RIGHT SHALL BE AS DETERMINED BY THE PROCESS SET FORTH IN THE LAW OF ADMINISTRATION, THAT BODY OF LAWS ENACTED BY BOTH THE STATE AND THE TRIBES TO PROVIDE FOR THE ADMINISTRATION OF SURFACE AND GROUNDWATER WITHIN THE RESERVATION AS WELL AS THOSE WATERS THAT APPERTAIN TO THE OPERATION AND MAINTENANCE OF THE FIIP THAT HAVE BEEN DIVERTED OR TRANSPORTED ONTO THE RESERVATION FOR FIIP PURPOSES.

SEE 30052853 MAP EXHIBIT(S) 1 THROUGH 4.

Category: INSTREAM - OTHER

V1.2022_0309 APPENDIX 12 Page 1 of 2

STATE OF MONTANA

DEPARTMENT OF NATURAL RESOURCES AND CONSERVATION

1424 9TH AVENUE P.O.BOX 201601 HELENA, MONTANA 59620-1601

GENERAL ABSTRACT

Water Right Number: 76L 30052854 COMPACT

Version: 1 -- ORIGINAL RIGHT

Version Status:

Owners: USA (DEPT OF INTERIOR BUREAU OF INDIAN AFF)

IN TRUST FOR CONFEDERATED SALISH & KOOTENAI

TRIBES

OF MONTANA

911 NE 11TH AVENUE PORTLAND, OR 97232-4169

ALL COMMUNICATION SHALL BE COPIED TO THE CSKT TRIBAL CHAIRMAN AS THE

BENEFICIAL OWNER AT PO BOX 278, PABLO, MT 59855-0278.

Priority Date: TIME IMMEMORIAL
Purpose (use): FISH AND WILDLIFE

Maximum Flow Rate: 105.90 CFS

THE MEASUREMENT POINT FOR THIS WATER RIGHT SHALL BE WITHIN REVAIS CREEK (SENW SEC 22 T18N R22W) (LAT 47° 18' 19.68" N LONG 114° 23' 15.98" W). THE ENFORCEABLE SCHEDULE COMPLIANCE POINT SHALL BE ADDED TO THIS WATER RIGHT UPON COMPLETION OF THE PROCESS SET FORTH IN

ARTICLE 111.C.1.D.III OF THE WATER RIGHTS COMPACT.

Maximum Volume:

Source Name: REVAIS CREEK

Source Type: SURFACE WATER

Point of Diversion and Means of Diversion:

<u>ID</u>	Govt Lot	Qtr Sec	<u>Sec</u>	<u>Twp</u>	<u>Rge</u>	County
1		SENW	22	18N	22W	SANDERS

Period of Diversion: JANUARY 1 TO JANUARY 31 Flow Rate: 8.30 CFS FEBRUARY 1 TO FEBRUARY 28 Flow Rate: 9.60 CFS MARCH 1 TO MARCH 31 12.00 CFS Flow Rate: APRIL 1 TO APRIL 30 Flow Rate: 38.20 CFS MAY 1 TO MAY 31 Flow Rate: 97.30 CFS JUNE 1 TO JUNE 30 Flow Rate: 105.90 CFS JULY 1 TO JULY 31 Flow Rate: 11.80 CFS **AUGUST 1 TO AUGUST 31** Flow Rate: 3 00 CFS SEPTEMBER 1 TO SEPTEMBER 30 Flow Rate: 3.10 CFS OCTOBER 1 TO OCTOBER 31 Flow Rate: 6.00 CFS

Diversion Means: INSTREAM **Diversion Type:** PRIMARY

THE POINT OF DIVERSION IS THE ENFORCEABLE SCHEDULE COMPLIANCE POINT AS SET FORTH IN THE LAW OF ADMINISTRATION CHAPTER II. PART 1.

Flow Rate:

Flow Rate:

6.30 CFS

5.20 CFS

SECTION 2-1-115 AND MCA 85-20-1902.

NOVEMBER 1 TO NOVEMBER 30

DECEMBER 1 TO DECEMBER 31

Period of Use: JANUARY 1 to DECEMBER 31

Place of Use:

$\overline{\mathbf{D}}$	Acres	Govt Lot	Qtr Sec	<u>Sec</u>	<u>Twp</u>	<u>Rge</u>	County
1				22	18N	22W	SANDERS
2				27	18N	22W	SANDERS
3				28	18N	22W	SANDERS
4				33	18N	22W	SANDERS

Page 2 of 2

Remarks

THE MAP DATA SOURCE FOR PLACE OF USE AND POINT OF DIVERSION FOR THIS WATER RIGHT ARE CONTAINED IN A GIS DATABASE FILE ENTITLED "CSKT-MT WATER RIGHTS COMPACT." THIS FILE MAY BE DOWNLOADED FROM THE MONTANA STATE LIBRARY (NRIS.MT.GOV) OR OBTAINED IN HARDCOPY FORM FROM THE OFFICE OF THE ENGINEER OF THE FLATHEAD RESERVATION WATER MANAGEMENT BOARD

PURSUANT TO ARTICLE III.C.1.D.III OF THE WATER RIGHTS COMPACT ENTERED INTO BY THE CONFEDERATED SALISH AND KOOTENAI TRIBES, THE STATE OF MONTANA, AND THE UNITED STATES OF AMERICA, THE TRIBES HAVE AN INSTREAM FLOW RIGHT FOR THE STREAM REACH IDENTIFIED IN THIS ABSTRACT. THE TRIBES SHALL DEFER THE ENFORCEMENT OF THIS RIGHT UNTIL AN ENFORCEABLE FLOW SCHEDULE FOR THAT RIGHT HAS BEEN ESTABLISHED PURSUANT TO THE PROCESS SET FORTH IN THE LAW OF ADMINISTRATION FOR THE DEVELOPMENT OF SUCH ENFORCEABLE SCHEDULE, WHICH CANNOT OCCUR UNTIL AFTER THE WATER COURT HAS ISSUED ITS FINAL DECREE FOR THE BASIN IN WHICH THIS WATER RIGHT IS LOCATED.

THE EXERCISE OF THIS WATER RIGHT IS SUBJECT TO THE TERMS AND CONDITIONS OF THE WATER RIGHTS COMPACT ENTERED INTO BY THE CONFEDERATED SALISH AND KOOTENAI TRIBES, THE STATE OF MONTANA, AND THE UNITED STATES OF AMERICA.

THIS IS A NONCONSUMPTIVE INSTREAM FLOW WATER RIGHT; THE PURPOSE AND INSTREAM PLACE OF USE CANNOT BE CHANGED.

SEE 30052854 MAP EXHIBIT(S) 1.

THE ENFORCEABLE LEVEL OF THIS WATER RIGHT SHALL BE AS DETERMINED BY THE PROCESS SET FORTH IN THE LAW OF ADMINISTRATION, THAT BODY OF LAWS ENACTED BY BOTH THE STATE AND THE TRIBES TO PROVIDE FOR THE ADMINISTRATION OF SURFACE AND GROUNDWATER WITHIN THE RESERVATION AS WELL AS THOSE WATERS THAT APPERTAIN TO THE OPERATION AND MAINTENANCE OF THE FIIP THAT HAVE BEEN DIVERTED OR TRANSPORTED ONTO THE RESERVATION FOR FIIP PURPOSES.

Category: INSTREAM - OTHER

V1.2022_0309 APPENDIX 12 Page 1 of 2

STATE OF MONTANA

DEPARTMENT OF NATURAL RESOURCES AND CONSERVATION

1424 9TH AVENUE P.O.BOX 201601 HELENA, MONTANA 59620-1601

GENERAL ABSTRACT

Water Right Number: 76L 30052855 COMPACT

Version: 1 -- ORIGINAL RIGHT

Version Status:

Owners: USA (DEPT OF INTERIOR BUREAU OF INDIAN AFF)

IN TRUST FOR CONFEDERATED SALISH & KOOTENAI

TRIBES

OF MONTANA

911 NE 11TH AVENUE PORTLAND, OR 97232-4169

ALL COMMUNICATION SHALL BE COPIED TO THE CSKT TRIBAL CHAIRMAN AS THE

BENEFICIAL OWNER AT PO BOX 278, PABLO, MT 59855-0278.

Priority Date: TIME IMMEMORIAL
Purpose (use): FISH AND WILDLIFE

Maximum Flow Rate: 30.80 CFS

THE MEASUREMENT POINT FOR THIS WATER RIGHT SHALL BE WITHIN MAGPIE CREEK (SWSW SEC 12 T18N R23W) (LAT 47° 19' 46.03" N LONG 114° 28' 33.96" W). THE ENFORCEABLE SCHEDULE COMPLIANCE POINT SHALL BE ADDED TO THIS WATER RIGHT UPON COMPLETION OF THE PROCESS SET

FORTH IN ARTICLE 111.C.1.D.III OF THE WATER RIGHTS COMPACT.

Maximum Volume:

Source Name: MAGPIE CREEK

Source Type: SURFACE WATER

THE SOURCE IS A TRIBUTARY OF FLATHEAD RIVER.

Point of Diversion and Means of Diversion:

<u>ID</u>	Govt Lot	Qtr Sec	<u>Sec</u>	Twp	<u>Rge</u>	County
1		SWSW	12	18N	23W	SANDERS

Period of Diversion: JANUARY 1 TO JANUARY 31 Flow Rate: 4.90 CFS FEBRUARY 1 TO FEBRUARY 28 Flow Rate: 6.90 CFS MARCH 1 TO MARCH 31 Flow Rate: 7.90 CFS APRIL 1 TO APRIL 30 Flow Rate: 10.30 CFS MAY 1 TO MAY 31 Flow Rate: 30.80 CFS JUNE 1 TO JUNE 30 Flow Rate: 29.90 CFS JULY 1 TO JULY 31 Flow Rate: 7.90 CFS **AUGUST 1 TO AUGUST 31** Flow Rate: 5.90 CFS SEPTEMBER 1 TO SEPTEMBER 30 Flow Rate: 4.40 CFS OCTOBER 1 TO OCTOBER 31 Flow Rate: 4.30 CFS NOVEMBER 1 TO NOVEMBER 30 4.30 CFS Flow Rate:

Diversion Means: INSTREAM **Diversion Type:** PRIMARY

THE POINT OF DIVERSION IS THE ENFORCEABLE SCHEDULE COMPLIANCE POINT AS SET FORTH IN THE LAW OF ADMINISTRATION CHAPTER II. PART 1.

Flow Rate:

3.60 CFS

SECTION 2-1-115 AND MCA 85-20-1902.

DECEMBER 1 TO DECEMBER 31

Period of Use: JANUARY 1 to DECEMBER 31

Place of Use:

<u>ID</u>	Acres Govt Lot	Qtr Sec	<u>Sec</u>	Twp	Rge	County
1			12	18N	23W	SANDERS
2			13	18N	23W	SANDERS
3			14	18N	23W	SANDERS
4			23	18N	23W	SANDERS

Page 2 of 2

Remarks:

THE MAP DATA SOURCE FOR PLACE OF USE AND POINT OF DIVERSION FOR THIS WATER RIGHT ARE CONTAINED IN A GIS DATABASE FILE ENTITLED "CSKT-MT WATER RIGHTS COMPACT." THIS FILE MAY BE DOWNLOADED FROM THE MONTANA STATE LIBRARY (NRIS.MT.GOV) OR OBTAINED IN HARDCOPY FORM FROM THE OFFICE OF THE ENGINEER OF THE FLATHEAD RESERVATION WATER MANAGEMENT BOARD.

THE EXERCISE OF THIS WATER RIGHT IS SUBJECT TO THE TERMS AND CONDITIONS OF THE WATER RIGHTS COMPACT ENTERED INTO BY THE CONFEDERATED SALISH AND KOOTENAI TRIBES, THE STATE OF MONTANA, AND THE UNITED STATES OF AMERICA.

THIS IS A NONCONSUMPTIVE INSTREAM FLOW WATER RIGHT; THE PURPOSE AND INSTREAM PLACE OF USE CANNOT BE CHANGED.

PURSUANT TO ARTICLE III.C.1.D.III OF THE WATER RIGHTS COMPACT ENTERED INTO BY THE CONFEDERATED SALISH AND KOOTENAI TRIBES, THE STATE OF MONTANA, AND THE UNITED STATES OF AMERICA, THE TRIBES HAVE AN INSTREAM FLOW RIGHT FOR THE STREAM REACH IDENTIFIED IN THIS ABSTRACT. THE TRIBES SHALL DEFER THE ENFORCEMENT OF THIS RIGHT UNTIL AN ENFORCEABLE FLOW SCHEDULE FOR THAT RIGHT HAS BEEN ESTABLISHED PURSUANT TO THE PROCESS SET FORTH IN THE LAW OF ADMINISTRATION FOR THE DEVELOPMENT OF SUCH ENFORCEABLE SCHEDULE, WHICH CANNOT OCCUR UNTIL AFTER THE WATER COURT HAS ISSUED ITS FINAL DECREE FOR THE BASIN IN WHICH THIS WATER RIGHT IS LOCATED.

SEE 30052855 MAP EXHIBIT(S) 1.

THE ENFORCEABLE LEVEL OF THIS WATER RIGHT SHALL BE AS DETERMINED BY THE PROCESS SET FORTH IN THE LAW OF ADMINISTRATION, THAT BODY OF LAWS ENACTED BY BOTH THE STATE AND THE TRIBES TO PROVIDE FOR THE ADMINISTRATION OF SURFACE AND GROUNDWATER WITHIN THE RESERVATION AS WELL AS THOSE WATERS THAT APPERTAIN TO THE OPERATION AND MAINTENANCE OF THE FIIP THAT HAVE BEEN DIVERTED OR TRANSPORTED ONTO THE RESERVATION FOR FIIP PURPOSES.

Page 1 of 2

STATE OF MONTANA DEPARTMENT OF NATURAL RESOURCES AND CONSERVATION

1424 9TH AVENUE P.O.BOX 201601 HELENA, MONTANA 59620-1601

GENERAL ABSTRACT

Water Right Number: 76L 30052856 COMPACT

Version: 1 -- ORIGINAL RIGHT

Version Status:

USA (DEPT OF INTERIOR BUREAU OF INDIAN AFF) **Owners:**

IN TRUST FOR CONFEDERATED SALISH & KOOTENAI

TRIBES

OF MONTANA

911 NE 11TH AVENUE PORTLAND, OR 97232-4169

ALL COMMUNICATION SHALL BE COPIED TO THE CSKT TRIBAL CHAIRMAN AS THE

BENEFICIAL OWNER AT PO BOX 278, PABLO, MT 59855-0278.

Priority Date: TIME IMMEMORIAL Purpose (use): FISH AND WILDLIFE

Maximum Flow Rate: 9.91 CFS

> THE MEASUREMENT POINT FOR THIS WATER RIGHT SHALL BE WITHIN ANTOINE CREEK (NESW SEC 13 T15N R20W) (LAT 47° 3' 28.68" N LONG 114° 4' 27.53" W). THE ENFORCEABLE SCHEDULE COMPLIANCE POINT SHALL BE ADDED TO THIS WATER RIGHT UPON COMPLETION OF THE PROCESS SET

FORTH IN ARTICLE 111.C.1.D.III OF THE WATER RIGHTS COMPACT.

Maximum Volume:

Source Name: ANTOINE CREEK

> **Source Type:** SURFACE WATER

Point of Diversion and Means of Diversion:

<u>ID</u>	Govt Lot	Qtr Sec	<u>Sec</u>	<u>Twp</u>	Rge	County
1		NESW	13	15N	20W	MISSOULA

Period of Diversion: JANUARY 1 TO JANUARY 31 Flow Rate: 0.72 CFS FEBRUARY 1 TO FEBRUARY 28 Flow Rate: 0.56 CFS MARCH 1 TO MARCH 31 0.70 CFS Flow Rate: APRIL 1 TO APRIL 30 Flow Rate: 2.59 CFS MAY 1 TO MAY 31 Flow Rate: 7.74 CFS JUNE 1 TO JUNE 30 Flow Rate: 9.91 CFS JULY 1 TO JULY 31 Flow Rate: 3.70 CFS **AUGUST 1 TO AUGUST 31** Flow Rate: 1 67 CFS 1.07 CFS SEPTEMBER 1 TO SEPTEMBER 30 Flow Rate: OCTOBER 1 TO OCTOBER 31 Flow Rate: 0.98 CFS **NOVEMBER 1 TO NOVEMBER 30** Flow Rate: 0.83 CFS

Diversion Means: INSTREAM Diversion Type: PRIMARY

> THE POINT OF DIVERSION IS THE ENFORCEABLE SCHEDULE COMPLIANCE POINT AS SET FORTH IN THE LAW OF ADMINISTRATION CHAPTER II. PART 1.

Flow Rate:

0.60 CFS

SECTION 2-1-115 AND MCA 85-20-1902.

DECEMBER 1 TO DECEMBER 31

Period of Use: JANUARY 1 to DECEMBER 31

Place of Use:

$\underline{\mathbf{ID}}$	Acres Govt Lot	Qtr Sec Sec	<u>Twp</u>	Rge	County
1		19	15N	19W	MISSOULA
2		13	15N	20W	MISSOULA
3		24	15N	20W	MISSOULA

Remarks:

THE MAP DATA SOURCE FOR PLACE OF USE AND POINT OF DIVERSION FOR THIS WATER RIGHT ARE CONTAINED IN A GIS DATABASE FILE ENTITLED "CSKT-MT WATER RIGHTS COMPACT." THIS FILE MAY BE DOWNLOADED FROM THE MONTANA STATE LIBRARY (NRIS.MT.GOV) OR OBTAINED IN HARDCOPY FORM FROM THE OFFICE OF THE ENGINEER OF THE FLATHEAD RESERVATION WATER MANAGEMENT BOARD.

Page 2 of 2

Remarks:

SEE 30052856 MAP EXHIBIT(S) 1.

PURSUANT TO ARTICLE III.C.1.D.III OF THE WATER RIGHTS COMPACT ENTERED INTO BY THE CONFEDERATED SALISH AND KOOTENAI TRIBES, THE STATE OF MONTANA, AND THE UNITED STATES OF AMERICA, THE TRIBES HAVE AN INSTREAM FLOW RIGHT FOR THE STREAM REACH IDENTIFIED IN THIS ABSTRACT. THE TRIBES SHALL DEFER THE ENFORCEMENT OF THIS RIGHT UNTIL AN ENFORCEABLE FLOW SCHEDULE FOR THAT RIGHT HAS BEEN ESTABLISHED PURSUANT TO THE PROCESS SET FORTH IN THE LAW OF ADMINISTRATION FOR THE DEVELOPMENT OF SUCH ENFORCEABLE SCHEDULE, WHICH CANNOT OCCUR UNTIL AFTER THE WATER COURT HAS ISSUED ITS FINAL DECREE FOR THE BASIN IN WHICH THIS WATER RIGHT IS LOCATED.

THE EXERCISE OF THIS WATER RIGHT IS SUBJECT TO THE TERMS AND CONDITIONS OF THE WATER RIGHTS COMPACT ENTERED INTO BY THE CONFEDERATED SALISH AND KOOTENAI TRIBES, THE STATE OF MONTANA, AND THE UNITED STATES OF AMERICA.

THIS IS A NONCONSUMPTIVE INSTREAM FLOW WATER RIGHT; THE PURPOSE AND INSTREAM PLACE OF USE CANNOT BE CHANGED.

THE ENFORCEABLE LEVEL OF THIS WATER RIGHT SHALL BE AS DETERMINED BY THE PROCESS SET FORTH IN THE LAW OF ADMINISTRATION, THAT BODY OF LAWS ENACTED BY BOTH THE STATE AND THE TRIBES TO PROVIDE FOR THE ADMINISTRATION OF SURFACE AND GROUNDWATER WITHIN THE RESERVATION AS WELL AS THOSE WATERS THAT APPERTAIN TO THE OPERATION AND MAINTENANCE OF THE FIIP THAT HAVE BEEN DIVERTED OR TRANSPORTED ONTO THE RESERVATION FOR FIIP PURPOSES.

Page 1 of 2

STATE OF MONTANA DEPARTMENT OF NATURAL RESOURCES AND CONSERVATION

1424 9TH AVENUE P.O.BOX 201601 HELENA, MONTANA 59620-1601

GENERAL ABSTRACT

Water Right Number: 76L 30052857 COMPACT

Version: 1 -- ORIGINAL RIGHT

Version Status:

Owners: USA (DEPT OF INTERIOR BUREAU OF INDIAN AFF)

IN TRUST FOR CONFEDERATED SALISH & KOOTENAI

TRIBES

OF MONTANA

911 NE 11TH AVENUE PORTLAND, OR 97232-4169

ALL COMMUNICATION SHALL BE COPIED TO THE CSKT TRIBAL CHAIRMAN AS THE

BENEFICIAL OWNER AT PO BOX 278, PABLO, MT 59855-0278.

Priority Date: TIME IMMEMORIAL
Purpose (use): FISH AND WILDLIFE

Maximum Flow Rate: 403.95 GPM

THE MEASUREMENT POINT FOR THIS WATER RIGHT SHALL BE WITHIN KITTY GIRL CREEK (NWSE SEC 12 T15N R20W) (LAT 47° 4′ 16.62" N LONG 114° 3′ 59.82" W). THE ENFORCEABLE SCHEDULE COMPLIANCE POINT SHALL BE ADDED TO THIS WATER RIGHT UPON COMPLETION OF THE PROCESS SET

FORTH IN ARTICLE 111.C.1.D.III OF THE WATER RIGHTS COMPACT.

Maximum Volume:

Source Name: KITTY GIRL CREEK
Source Type: SURFACE WATER

Point of Diversion and Means of Diversion:

 ID
 Govt Lot
 Qtr Sec
 Sec
 Twp
 Rge
 County

 1
 NWSE
 12
 15N
 20W
 MISSOULA

Period of Diversion: JANUARY 1 TO JANUARY 31 Flow Rate: 89.77 GPM

FEBRUARY 1 TO FEBRUARY 28 Flow Rate: 89.77 GPM MARCH 1 TO MARCH 31 Flow Rate: 134.65 GPM **APRIL 1 TO APRIL 30** Flow Rate: 134.65 GPM MAY 1 TO MAY 31 Flow Rate: 403.95 GPM JUNE 1 TO JUNE 30 Flow Rate: 403.95 GPM JULY 1 TO JULY 31 Flow Rate: 179.53 GPM **AUGUST 1 TO AUGUST 31** Flow Rate: 134 65 GPM SEPTEMBER 1 TO SEPTEMBER 30 Flow Rate: 134.65 GPM OCTOBER 1 TO OCTOBER 31 Flow Rate: 134.65 GPM **NOVEMBER 1 TO NOVEMBER 30** Flow Rate: 89.77 GPM DECEMBER 1 TO DECEMBER 31 Flow Rate: 89.77 GPM

Diversion Means: INSTREAM **Diversion Type:** PRIMARY

THE POINT OF DIVERSION IS THE ENFORCEABLE SCHEDULE COMPLIANCE POINT AS SET FORTH IN THE LAW OF ADMINISTRATION CHAPTER II. PART 1.

SECTION 2-1-115 AND MCA 85-20-1902.

Period of Use: JANUARY 1 to DECEMBER 31

Place of Use:

<u>ID</u>	Acres Govt Lot	Qtr Sec Sec	Twp	Rge	County
1		10	15N	20W	MISSOULA
2		11	15N	20W	MISSOULA
3		12	15N	20W	MISSOULA

Remarks:

THE MAP DATA SOURCE FOR PLACE OF USE AND POINT OF DIVERSION FOR THIS WATER RIGHT ARE CONTAINED IN A GIS DATABASE FILE ENTITLED "CSKT-MT WATER RIGHTS COMPACT." THIS FILE MAY BE DOWNLOADED FROM THE MONTANA STATE LIBRARY (NRIS.MT.GOV) OR OBTAINED IN HARDCOPY FORM FROM THE OFFICE OF THE ENGINEER OF THE FLATHEAD RESERVATION WATER MANAGEMENT BOARD.

Page 2 of 2

Remarks

SEE 30052857 MAP EXHIBIT(S) 1.

PURSUANT TO ARTICLE III.C.1.D.III OF THE WATER RIGHTS COMPACT ENTERED INTO BY THE CONFEDERATED SALISH AND KOOTENAI TRIBES, THE STATE OF MONTANA, AND THE UNITED STATES OF AMERICA, THE TRIBES HAVE AN INSTREAM FLOW RIGHT FOR THE STREAM REACH IDENTIFIED IN THIS ABSTRACT. THE TRIBES SHALL DEFER THE ENFORCEMENT OF THIS RIGHT UNTIL AN ENFORCEABLE FLOW SCHEDULE FOR THAT RIGHT HAS BEEN ESTABLISHED PURSUANT TO THE PROCESS SET FORTH IN THE LAW OF ADMINISTRATION FOR THE DEVELOPMENT OF SUCH ENFORCEABLE SCHEDULE, WHICH CANNOT OCCUR UNTIL AFTER THE WATER COURT HAS ISSUED ITS FINAL DECREE FOR THE BASIN IN WHICH THIS WATER RIGHT IS LOCATED.

THE EXERCISE OF THIS WATER RIGHT IS SUBJECT TO THE TERMS AND CONDITIONS OF THE WATER RIGHTS COMPACT ENTERED INTO BY THE CONFEDERATED SALISH AND KOOTENAI TRIBES, THE STATE OF MONTANA, AND THE UNITED STATES OF AMERICA.

THIS IS A NONCONSUMPTIVE INSTREAM FLOW WATER RIGHT; THE PURPOSE AND INSTREAM PLACE OF USE CANNOT BE CHANGED.

THE ENFORCEABLE LEVEL OF THIS WATER RIGHT SHALL BE AS DETERMINED BY THE PROCESS SET FORTH IN THE LAW OF ADMINISTRATION, THAT BODY OF LAWS ENACTED BY BOTH THE STATE AND THE TRIBES TO PROVIDE FOR THE ADMINISTRATION OF SURFACE AND GROUNDWATER WITHIN THE RESERVATION AS WELL AS THOSE WATERS THAT APPERTAIN TO THE OPERATION AND MAINTENANCE OF THE FIIP THAT HAVE BEEN DIVERTED OR TRANSPORTED ONTO THE RESERVATION FOR FIIP PURPOSES.

DEPARTMENT OF NATURAL RESOURCES AND CONSERVATION

1424 9TH AVENUE P.O.BOX 201601 HELENA, MONTANA 59620-1601

GENERAL ABSTRACT

Water Right Number: 76L 30052858 COMPACT

Version: 1 -- ORIGINAL RIGHT

Version Status:

USA (DEPT OF INTERIOR BUREAU OF INDIAN AFF) **Owners:**

IN TRUST FOR CONFEDERATED SALISH & KOOTENAI

TRIBES

OF MONTANA

911 NE 11TH AVENUE PORTLAND, OR 97232-4169

ALL COMMUNICATION SHALL BE COPIED TO THE CSKT TRIBAL CHAIRMAN AS THE

BENEFICIAL OWNER AT PO BOX 278, PABLO, MT 59855-0278.

Priority Date: TIME IMMEMORIAL Purpose (use): FISH AND WILDLIFE

Maximum Flow Rate: 46.00 CFS

> THE MEASUREMENT POINT FOR THIS WATER RIGHT SHALL BE WITHIN AGENCY CREEK (SWNE SEC 13 T16N R20W) (LAT 47° 8' 48.66" N LONG 114° 4' 8.67" W). THE ENFORCEABLE SCHEDULE COMPLIANCE POINT SHALL BE ADDED TO THIS WATER RIGHT UPON COMPLETION OF THE PROCESS SET

FORTH IN ARTICLE 111.C.1.D.III OF THE WATER RIGHTS COMPACT.

Maximum Volume:

Source Name: AGENCY CREEK

> **Source Type:** SURFACE WATER

Point of Diversion and Means of Diversion:

<u>ID</u>	Govt Lot	<u>Qtr Sec</u>	<u>Sec</u>	<u>Twp</u>	<u>Rge</u>	County
1		SWNE	13	16N	20W	LAKE

Period of Diversion: JANUARY 1 TO JANUARY 31	Flow Rate:	5.80 CFS
Teriod of Diversion, OANOART TTO OANOART OF	riow Rate.	3.00 01 0
FEBRUARY 1 TO FEBRUARY 28	Flow Rate:	4.20 CFS
MARCH 1 TO MARCH 31	Flow Rate:	4.20 CFS
APRIL 1 TO APRIL 30	Flow Rate:	14.00 CFS
MAY 1 TO MAY 31	Flow Rate:	41.00 CFS
JUNE 1 TO JUNE 30	Flow Rate:	46.00 CFS
JULY 1 TO JULY 31	Flow Rate:	6.60 CFS
AUGUST 1 TO AUGUST 31	Flow Rate:	6.10 CFS
SEPTEMBER 1 TO SEPTEMBER 30	Flow Rate:	9.00 CFS
OCTOBER 1 TO OCTOBER 31	Flow Rate:	14.00 CFS
NOVEMBER 1 TO NOVEMBER 30	Flow Rate:	11.00 CFS
DECEMBER 1 TO DECEMBER 31	Flow Rate:	7.40 CFS

Diversion Means: INSTREAM Diversion Type: PRIMARY

> THE POINT OF DIVERSION IS THE ENFORCEABLE SCHEDULE COMPLIANCE POINT AS SET FORTH IN THE LAW OF ADMINISTRATION CHAPTER II. PART 1.

SECTION 2-1-115 AND MCA 85-20-1902.

Period of Use: JANUARY 1 to DECEMBER 31

Place of Use:

$\overline{\mathbf{D}}$	<u>Acres</u>	Govt Lot	Qtr Sec	<u>Sec</u>	<u>Twp</u>	<u>Rge</u>	County
1				16	16N	19W	LAKE
2				17	16N	19W	LAKE
3				18	16N	19W	LAKE
4				13	16N	20W	LAKE

Page 2 of 2

Remarks:

THE MAP DATA SOURCE FOR PLACE OF USE AND POINT OF DIVERSION FOR THIS WATER RIGHT ARE CONTAINED IN A GIS DATABASE FILE ENTITLED "CSKT-MT WATER RIGHTS COMPACT." THIS FILE MAY BE DOWNLOADED FROM THE MONTANA STATE LIBRARY (NRIS.MT.GOV) OR OBTAINED IN HARDCOPY FORM FROM THE OFFICE OF THE ENGINEER OF THE FLATHEAD RESERVATION WATER MANAGEMENT BOARD.

PURSUANT TO ARTICLE III.C.1.D.III OF THE WATER RIGHTS COMPACT ENTERED INTO BY THE CONFEDERATED SALISH AND KOOTENAI TRIBES, THE STATE OF MONTANA, AND THE UNITED STATES OF AMERICA, THE TRIBES HAVE AN INSTREAM FLOW RIGHT FOR THE STREAM REACH IDENTIFIED IN THIS ABSTRACT. THE TRIBES SHALL DEFER THE ENFORCEMENT OF THIS RIGHT UNTIL AN ENFORCEABLE FLOW SCHEDULE FOR THAT RIGHT HAS BEEN ESTABLISHED PURSUANT TO THE PROCESS SET FORTH IN THE LAW OF ADMINISTRATION FOR THE DEVELOPMENT OF SUCH ENFORCEABLE SCHEDULE, WHICH CANNOT OCCUR UNTIL AFTER THE WATER COURT HAS ISSUED ITS FINAL DECREE FOR THE BASIN IN WHICH THIS WATER RIGHT IS LOCATED.

THE ENFORCEABLE LEVEL OF THIS WATER RIGHT SHALL BE AS DETERMINED BY THE PROCESS SET FORTH IN THE LAW OF ADMINISTRATION, THAT BODY OF LAWS ENACTED BY BOTH THE STATE AND THE TRIBES TO PROVIDE FOR THE ADMINISTRATION OF SURFACE AND GROUNDWATER WITHIN THE RESERVATION AS WELL AS THOSE WATERS THAT APPERTAIN TO THE OPERATION AND MAINTENANCE OF THE FIIP THAT HAVE BEEN DIVERTED OR TRANSPORTED ONTO THE RESERVATION FOR FIIP PURPOSES.

SEE 30052858 MAP EXHIBIT(S) 1.

THE EXERCISE OF THIS WATER RIGHT IS SUBJECT TO THE TERMS AND CONDITIONS OF THE WATER RIGHTS COMPACT ENTERED INTO BY THE CONFEDERATED SALISH AND KOOTENAI TRIBES, THE STATE OF MONTANA, AND THE UNITED STATES OF AMERICA.

THIS IS A NONCONSUMPTIVE INSTREAM FLOW WATER RIGHT; THE PURPOSE AND INSTREAM PLACE OF USE CANNOT BE CHANGED.

STATE OF MONTANA DEPARTMENT OF NATURAL RESOURCES AND CONSERVATION

1424 9TH AVENUE P.O.BOX 201601 HELENA, MONTANA 59620-1601

GENERAL ABSTRACT

Water Right Number: 76L 30052859 COMPACT

Version: 1 -- ORIGINAL RIGHT

Version Status:

Owners: USA (DEPT OF INTERIOR BUREAU OF INDIAN AFF)

IN TRUST FOR CONFEDERATED SALISH & KOOTENAI

TRIBES

OF MONTANA

911 NE 11TH AVENUE PORTLAND, OR 97232-4169

ALL COMMUNICATION SHALL BE COPIED TO THE CSKT TRIBAL CHAIRMAN AS THE

BENEFICIAL OWNER AT PO BOX 278, PABLO, MT 59855-0278.

Priority Date: TIME IMMEMORIAL
Purpose (use): FISH AND WILDLIFE

Maximum Flow Rate: 8.00 CFS

THE MEASUREMENT POINT FOR THIS WATER RIGHT SHALL BE WITHIN JOCKO HATCHERY SPRING CREEK (NWSE SEC 2 T16N R20W) (LAT 47° 10' 17.67" N LONG 114° 5' 12.90" W). THE ENFORCEABLE SCHEDULE COMPLIANCE POINT

SHALL BE ADDED TO THIS WATER RIGHT UPON COMPLETION OF THE PROCESS SET FORTH IN ARTICLE 111.C.1.D.III OF THE WATER RIGHTS

COMPACT.

Maximum Volume:

Source Name: JOCKO HATCHERY SPRING CREEK

Source Type: SURFACE WATER

Point of Diversion and Means of Diversion:

IDGovt LotQtr SecSecTwpRgeCounty1NWSE216N20WLAKE

Period of Diversion: JANUARY 1 TO JANUARY 31 Flow Rate: 2.00 CFS

FEBRUARY 1 TO FEBRUARY 28 Flow Rate: 2.00 CFS MARCH 1 TO MARCH 31 Flow Rate: 1.00 CFS **APRIL 1 TO APRIL 30** Flow Rate: 1.00 CFS MAY 1 TO MAY 31 Flow Rate: 3.00 CFS JUNE 1 TO JUNE 30 Flow Rate: 5.00 CFS JULY 1 TO JULY 31 Flow Rate: 8.00 CFS **AUGUST 1 TO AUGUST 31** Flow Rate: 8.00 CFS SEPTEMBER 1 TO SEPTEMBER 30 Flow Rate: 6.00 CFS OCTOBER 1 TO OCTOBER 31 Flow Rate: 5.00 CFS **NOVEMBER 1 TO NOVEMBER 30** Flow Rate: 3.00 CFS **DECEMBER 1 TO DECEMBER 31** 2.00 CFS Flow Rate:

Diversion Means: INSTREAM **Diversion Type:** PRIMARY

THE POINT OF DIVERSION IS THE ENFORCEABLE SCHEDULE COMPLIANCE POINT AS SET FORTH IN THE LAW OF ADMINISTRATION CHAPTER II. PART 1.

SECTION 2-1-115 AND MCA 85-20-1902.

Period of Use: JANUARY 1 to DECEMBER 31

Place of Use:

<u>ID</u> <u>Acres Govt Lot</u> <u>Qtr Sec</u> <u>Sec</u> <u>Twp</u> <u>Rge</u> <u>County</u> 1 2 16N 20W LAKE

Remarks:

THE MAP DATA SOURCE FOR PLACE OF USE AND POINT OF DIVERSION FOR THIS WATER RIGHT ARE CONTAINED IN A GIS DATABASE FILE ENTITLED "CSKT-MT WATER RIGHTS COMPACT." THIS FILE MAY BE DOWNLOADED FROM THE MONTANA STATE LIBRARY (NRIS.MT.GOV) OR OBTAINED IN HARDCOPY FORM FROM THE OFFICE OF THE ENGINEER OF THE FLATHEAD RESERVATION WATER MANAGEMENT BOARD.

SEE 30052859 MAP EXHIBIT(S) 1.

PROPOSED.V1.2015

Page 2 of 2

Remarks:

PURSUANT TO ARTICLE III.C.1.D.III OF THE WATER RIGHTS COMPACT ENTERED INTO BY THE CONFEDERATED SALISH AND KOOTENAI TRIBES, THE STATE OF MONTANA, AND THE UNITED STATES OF AMERICA, THE TRIBES HAVE AN INSTREAM FLOW RIGHT FOR THE STREAM REACH IDENTIFIED IN THIS ABSTRACT. THE TRIBES SHALL DEFER THE ENFORCEMENT OF THIS RIGHT UNTIL AN ENFORCEABLE FLOW SCHEDULE FOR THAT RIGHT HAS BEEN ESTABLISHED PURSUANT TO THE PROCESS SET FORTH IN THE LAW OF ADMINISTRATION FOR THE DEVELOPMENT OF SUCH ENFORCEABLE SCHEDULE, WHICH CANNOT OCCUR UNTIL AFTER THE WATER COURT HAS ISSUED ITS FINAL DECREE FOR THE BASIN IN WHICH THIS WATER RIGHT IS LOCATED.

THE ENFORCEABLE LEVEL OF THIS WATER RIGHT SHALL BE AS DETERMINED BY THE PROCESS SET FORTH IN THE LAW OF ADMINISTRATION, THAT BODY OF LAWS ENACTED BY BOTH THE STATE AND THE TRIBES TO PROVIDE FOR THE ADMINISTRATION OF SURFACE AND GROUNDWATER WITHIN THE RESERVATION AS WELL AS THOSE WATERS THAT APPERTAIN TO THE OPERATION AND MAINTENANCE OF THE FIIP THAT HAVE BEEN DIVERTED OR TRANSPORTED ONTO THE RESERVATION FOR FIIP PURPOSES.

THE EXERCISE OF THIS WATER RIGHT IS SUBJECT TO THE TERMS AND CONDITIONS OF THE WATER RIGHTS COMPACT ENTERED INTO BY THE CONFEDERATED SALISH AND KOOTENAI TRIBES, THE STATE OF MONTANA, AND THE UNITED STATES OF AMERICA.

THIS IS A NONCONSUMPTIVE INSTREAM FLOW WATER RIGHT; THE PURPOSE AND INSTREAM PLACE OF USE CANNOT BE CHANGED.

76L 30052860 Category: INSTREAM - OTHER

V1.2022_0309 **APPENDIX 12** Page 1 of 2

STATE OF MONTANA

DEPARTMENT OF NATURAL RESOURCES AND CONSERVATION

1424 9TH AVENUE P.O.BOX 201601 HELENA, MONTANA 59620-1601

GENERAL ABSTRACT

Water Right Number: 76L 30052860 COMPACT

Version: 1 -- ORIGINAL RIGHT

Version Status:

USA (DEPT OF INTERIOR BUREAU OF INDIAN AFF) **Owners:**

IN TRUST FOR CONFEDERATED SALISH & KOOTENAI

TRIBES

OF MONTANA

911 NE 11TH AVENUE PORTLAND, OR 97232-4169

ALL COMMUNICATION SHALL BE COPIED TO THE CSKT TRIBAL CHAIRMAN AS THE

BENEFICIAL OWNER AT PO BOX 278, PABLO, MT 59855-0278.

Priority Date: TIME IMMEMORIAL Purpose (use): FISH AND WILDLIFE

Maximum Flow Rate: 23.70 CFS

> THE MEASUREMENT POINT FOR THIS WATER RIGHT SHALL BE WITHIN JOCKO SPRING CREEK (NENE SEC 17 T17N R20W) (LAT 47° 14' 19.38" N LONG 114° 9' 56.16" W). THE ENFORCEABLE SCHEDULE COMPLIANCE POINT SHALL BE ADDED TO THIS WATER RIGHT UPON COMPLETION OF THE PROCESS SET

FORTH IN ARTICLE 111.C.1.D.III OF THE WATER RIGHTS COMPACT.

Maximum Volume:

Source Name: JOCKO SPRING CREEK **Source Type:** SURFACE WATER

Point of Diversion and Means of Diversion:

<u>ID</u>	Govt Lot	Qtr Sec	<u>Sec</u>	<u>Twp</u>	Rge	County
1		NENE	17	17N	20W	LAKE

Period of Diversion: JANUARY 1 TO JANUARY 31	Flow Rate:	16.60 CFS
FEBRUARY 1 TO FEBRUARY 28	Flow Rate:	16.30 CFS
MARCH 1 TO MARCH 31	Flow Rate:	14.80 CFS
APRIL 1 TO APRIL 30	Flow Rate:	15.20 CFS
MAY 1 TO MAY 31	Flow Rate:	10.50 CFS
JUNE 1 TO JUNE 30	Flow Rate:	10.00 CFS
JULY 1 TO JULY 31	Flow Rate:	16.50 CFS
AUGUST 1 TO AUGUST 31	Flow Rate:	20.40 CFS
SEPTEMBER 1 TO SEPTEMBER 30	Flow Rate:	23.70 CFS
OCTOBER 1 TO OCTOBER 31	Flow Rate:	20.60 CFS
NOVEMBER 1 TO NOVEMBER 30	Flow Rate:	17.30 CFS
DECEMBER 1 TO DECEMBER 31	Flow Rate:	17.60 CFS

Diversion Means: INSTREAM Diversion Type: PRIMARY

> THE POINT OF DIVERSION IS THE ENFORCEABLE SCHEDULE COMPLIANCE POINT AS SET FORTH IN THE LAW OF ADMINISTRATION CHAPTER II. PART 1.

SECTION 2-1-115 AND MCA 85-20-1902.

Period of Use: JANUARY 1 to DECEMBER 31

Place of Use:

$\overline{\mathbf{ID}}$	Acres	Govt Lot	Qtr Sec	<u>Sec</u>	Twp	Rge	County
1				15	17N	20W	LAKE
2				16	17N	20W	LAKE
3				17	17N	20W	LAKE
4				22	17N	20W	LAKE
5				23	17N	20W	LAKE
6				26	17N	20W	LAKE
7				35	17N	20W	LAKE

Page 2 of 2

. ..9- _ ----

Remarks:

THE MAP DATA SOURCE FOR PLACE OF USE AND POINT OF DIVERSION FOR THIS WATER RIGHT ARE CONTAINED IN A GIS DATABASE FILE ENTITLED "CSKT-MT WATER RIGHTS COMPACT." THIS FILE MAY BE DOWNLOADED FROM THE MONTANA STATE LIBRARY (NRIS.MT.GOV) OR OBTAINED IN HARDCOPY FORM FROM THE OFFICE OF THE ENGINEER OF THE FLATHEAD RESERVATION WATER MANAGEMENT BOARD.

SEE 30052860 MAP EXHIBIT(S) 1.

PURSUANT TO ARTICLE III.C.1.D.III OF THE WATER RIGHTS COMPACT ENTERED INTO BY THE CONFEDERATED SALISH AND KOOTENAI TRIBES, THE STATE OF MONTANA, AND THE UNITED STATES OF AMERICA, THE TRIBES HAVE AN INSTREAM FLOW RIGHT FOR THE STREAM REACH IDENTIFIED IN THIS ABSTRACT. THE TRIBES SHALL DEFER THE ENFORCEMENT OF THIS RIGHT UNTIL AN ENFORCEABLE FLOW SCHEDULE FOR THAT RIGHT HAS BEEN ESTABLISHED PURSUANT TO THE PROCESS SET FORTH IN THE LAW OF ADMINISTRATION FOR THE DEVELOPMENT OF SUCH ENFORCEABLE SCHEDULE, WHICH CANNOT OCCUR UNTIL AFTER THE WATER COURT HAS ISSUED ITS FINAL DECREE FOR THE BASIN IN WHICH THIS WATER RIGHT IS LOCATED.

THE ENFORCEABLE LEVEL OF THIS WATER RIGHT SHALL BE AS DETERMINED BY THE PROCESS SET FORTH IN THE LAW OF ADMINISTRATION, THAT BODY OF LAWS ENACTED BY BOTH THE STATE AND THE TRIBES TO PROVIDE FOR THE ADMINISTRATION OF SURFACE AND GROUNDWATER WITHIN THE RESERVATION AS WELL AS THOSE WATERS THAT APPERTAIN TO THE OPERATION AND MAINTENANCE OF THE FIIP THAT HAVE BEEN DIVERTED OR TRANSPORTED ONTO THE RESERVATION FOR FIIP PURPOSES.

THE EXERCISE OF THIS WATER RIGHT IS SUBJECT TO THE TERMS AND CONDITIONS OF THE WATER RIGHTS COMPACT ENTERED INTO BY THE CONFEDERATED SALISH AND KOOTENAI TRIBES, THE STATE OF MONTANA, AND THE UNITED STATES OF AMERICA.

THIS IS A NONCONSUMPTIVE INSTREAM FLOW WATER RIGHT; THE PURPOSE AND INSTREAM PLACE OF USE CANNOT BE CHANGED.

V1.2022_0309 APPENDIX 12 Page 1 of 2

STATE OF MONTANA

DEPARTMENT OF NATURAL RESOURCES AND CONSERVATION
1424 9TH AVENUE P.O.BOX 201601 HELENA, MONTANA 59620-1601

GENERAL ABSTRACT

Water Right Number: 76L 30052861 COMPACT

Version: 1 -- ORIGINAL RIGHT

Version Status:

Owners: USA (DEPT OF INTERIOR BUREAU OF INDIAN AFF)

IN TRUST FOR CONFEDERATED SALISH & KOOTENAI

TRIBES

OF MONTANA

911 NE 11TH AVENUE PORTLAND, OR 97232-4169

ALL COMMUNICATION SHALL BE COPIED TO THE CSKT TRIBAL CHAIRMAN AS THE

BENEFICIAL OWNER AT PO BOX 278, PABLO, MT 59855-0278.

Priority Date: TIME IMMEMORIAL
Purpose (use): FISH AND WILDLIFE

Maximum Flow Rate: 22.80 CFS

THE MEASUREMENT POINT FOR THIS WATER RIGHT SHALL BE WITHIN

VALLEY CREEK, NORTH FORK (SWNW SEC 24 T17N R21W) (LAT 47° 13' 5.98" N LONG 114° 13' 20.52" W). THE ENFORCEABLE SCHEDULE COMPLIANCE POINT

SHALL BE ADDED TO THIS WATER RIGHT UPON COMPLETION OF THE PROCESS SET FORTH IN ARTICLE 111.C.1.D.III OF THE WATER RIGHTS

COMPACT.

Maximum Volume:

Source Name: VALLEY CREEK, NORTH FORK

Source Type: SURFACE WATER

Point of Diversion and Means of Diversion:

<u>ID</u>	Govt Lot	Qtr Sec	<u>Sec</u>	<u>Twp</u>	Rge	County
1		SWNW	24	17N	21W	SANDERS

Period of Diversion: JANUARY 1 TO JANUARY 31 4.20 CFS Flow Rate: FEBRUARY 1 TO FEBRUARY 28 Flow Rate: 4.40 CFS MARCH 1 TO MARCH 31 Flow Rate: 4.90 CFS **APRIL 1 TO APRIL 30** Flow Rate: 14.50 CFS MAY 1 TO MAY 31 Flow Rate: 22.80 CFS JUNE 1 TO JUNE 30 Flow Rate: 21.20 CFS JULY 1 TO JULY 31 Flow Rate: 10.40 CFS **AUGUST 1 TO AUGUST 31** Flow Rate: 7.50 CFS SEPTEMBER 1 TO SEPTEMBER 30 Flow Rate: 6.00 CFS OCTOBER 1 TO OCTOBER 31 Flow Rate: 7.20 CFS **NOVEMBER 1 TO NOVEMBER 30** Flow Rate: 5.30 CFS

Diversion Means: INSTREAM **Diversion Type:** PRIMARY

THE POINT OF DIVERSION IS THE ENFORCEABLE SCHEDULE COMPLIANCE POINT AS SET FORTH IN THE LAW OF ADMINISTRATION CHAPTER II. PART 1.

Flow Rate:

3.70 CFS

SECTION 2-1-115 AND MCA 85-20-1902.

DECEMBER 1 TO DECEMBER 31

Period of Use: JANUARY 1 to DECEMBER 31

Place of Use:

<u>ID</u>	Acres Govt 1	ot Qtr Sec	Sec_	Twp	Rge	County
1			15	17N	21W	SANDERS
2			22	17N	21W	SANDERS
3			23	17N	21W	SANDERS
4			24	17N	21W	SANDERS

Page 2 of 2

Remarks:

THE MAP DATA SOURCE FOR PLACE OF USE AND POINT OF DIVERSION FOR THIS WATER RIGHT ARE CONTAINED IN A GIS DATABASE FILE ENTITLED "CSKT-MT WATER RIGHTS COMPACT." THIS FILE MAY BE DOWNLOADED FROM THE MONTANA STATE LIBRARY (NRIS.MT.GOV) OR OBTAINED IN HARDCOPY FORM FROM THE OFFICE OF THE ENGINEER OF THE FLATHEAD RESERVATION WATER MANAGEMENT BOARD.

THIS IS A NONCONSUMPTIVE INSTREAM FLOW WATER RIGHT; THE PURPOSE AND INSTREAM PLACE OF USE CANNOT BE CHANGED.

SEE 30052861 MAP EXHIBIT(S) 1.

PURSUANT TO ARTICLE III.C.1.D.III OF THE WATER RIGHTS COMPACT ENTERED INTO BY THE CONFEDERATED SALISH AND KOOTENAI TRIBES, THE STATE OF MONTANA, AND THE UNITED STATES OF AMERICA, THE TRIBES HAVE AN INSTREAM FLOW RIGHT FOR THE STREAM REACH IDENTIFIED IN THIS ABSTRACT. THE TRIBES SHALL DEFER THE ENFORCEMENT OF THIS RIGHT UNTIL AN ENFORCEABLE FLOW SCHEDULE FOR THAT RIGHT HAS BEEN ESTABLISHED PURSUANT TO THE PROCESS SET FORTH IN THE LAW OF ADMINISTRATION FOR THE DEVELOPMENT OF SUCH ENFORCEABLE SCHEDULE, WHICH CANNOT OCCUR UNTIL AFTER THE WATER COURT HAS ISSUED ITS FINAL DECREE FOR THE BASIN IN WHICH THIS WATER RIGHT IS LOCATED.

THE EXERCISE OF THIS WATER RIGHT IS SUBJECT TO THE TERMS AND CONDITIONS OF THE WATER RIGHTS COMPACT ENTERED INTO BY THE CONFEDERATED SALISH AND KOOTENAI TRIBES, THE STATE OF MONTANA, AND THE UNITED STATES OF AMERICA.

THE ENFORCEABLE LEVEL OF THIS WATER RIGHT SHALL BE AS DETERMINED BY THE PROCESS SET FORTH IN THE LAW OF ADMINISTRATION, THAT BODY OF LAWS ENACTED BY BOTH THE STATE AND THE TRIBES TO PROVIDE FOR THE ADMINISTRATION OF SURFACE AND GROUNDWATER WITHIN THE RESERVATION AS WELL AS THOSE WATERS THAT APPERTAIN TO THE OPERATION AND MAINTENANCE OF THE FIIP THAT HAVE BEEN DIVERTED OR TRANSPORTED ONTO THE RESERVATION FOR FIIP PURPOSES.

STATE OF MONTANA

DEPARTMENT OF NATURAL RESOURCES AND CONSERVATION

1424 9TH AVENUE P.O.BOX 201601 HELENA, MONTANA 59620-1601

GENERAL ABSTRACT

Water Right Number: 76L 30052862 COMPACT

Version: 1 -- ORIGINAL RIGHT

Version Status:

Owners: USA (DEPT OF INTERIOR BUREAU OF INDIAN AFF)

IN TRUST FOR CONFEDERATED SALISH & KOOTENAI

TRIBES

OF MONTANA

911 NE 11TH AVENUE PORTLAND, OR 97232-4169

ALL COMMUNICATION SHALL BE COPIED TO THE CSKT TRIBAL CHAIRMAN AS THE

BENEFICIAL OWNER AT PO BOX 278, PABLO, MT 59855-0278.

Priority Date: TIME IMMEMORIAL
Purpose (use): FISH AND WILDLIFE

Maximum Flow Rate: 82.00 CFS

THE MEASUREMENT POINT FOR THIS WATER RIGHT SHALL BE WITHIN VALLEY CREEK (NESW SEC 8 T17N R20W) (LAT 47° 14' 38.86" N LONG 114° 10' 23.94" W). THE ENFORCEABLE SCHEDULE COMPLIANCE POINT SHALL BE ADDED TO THIS WATER RIGHT UPON COMPLETION OF THE PROCESS SET

FORTH IN ARTICLE 111.C.1.D.III OF THE WATER RIGHTS COMPACT.

Maximum Volume:

Source Name: VALLEY CREEK

Source Type: SURFACE WATER

Point of Diversion and Means of Diversion:

<u>ID</u>	Govt Lot	<u>Qtr Sec</u>	<u>Sec</u>	Twp	<u>Rge</u>	County
1		NESW	8	17N	20W	LAKE

Period of Diversion: JANUARY 1 TO JANUARY 31	Flow Rate:	14.20 CFS
FEBRUARY 1 TO FEBRUARY 28	Flow Rate:	15.40 CFS
MARCH 1 TO MARCH 31	Flow Rate:	17.30 CFS
APRIL 1 TO APRIL 30	Flow Rate:	52.00 CFS
MAY 1 TO MAY 31	Flow Rate:	82.00 CFS
JUNE 1 TO JUNE 30	Flow Rate:	79.50 CFS
JULY 1 TO JULY 31	Flow Rate:	43.10 CFS
AUGUST 1 TO AUGUST 31	Flow Rate:	31.50 CFS
SEPTEMBER 1 TO SEPTEMBER 30	Flow Rate:	22.80 CFS
OCTOBER 1 TO OCTOBER 31	Flow Rate:	22.00 CFS
NOVEMBER 1 TO NOVEMBER 30	Flow Rate:	16.10 CFS
DECEMBER 1 TO DECEMBER 31	Flow Rate:	11.40 CFS

Diversion Means: INSTREAM **Diversion Type:** PRIMARY

THE POINT OF DIVERSION IS THE ENFORCEABLE SCHEDULE COMPLIANCE POINT AS SET FORTH IN THE LAW OF ADMINISTRATION CHAPTER II. PART 1.

SECTION 2-1-115 AND MCA 85-20-1902.

Period of Use: JANUARY 1 to DECEMBER 31

Place of Use:

$\underline{\mathbf{ID}}$	Acres	Govt Lot	Qtr Sec	<u>Sec</u>	<u>Twp</u>	Rge	County
1				8	17N	20W	LAKE
2				17	17N	20W	LAKE
3				18	17N	20W	LAKE
4				19	17N	20W	LAKE
5				19	17N	20W	SANDERS
6				13	17N	21W	SANDERS
7				24	17N	21W	SANDERS

V1.2022_0309 APPENDIX 12

Page 2 of 2

Remarks:

THE MAP DATA SOURCE FOR PLACE OF USE AND POINT OF DIVERSION FOR THIS WATER RIGHT ARE CONTAINED IN A GIS DATABASE FILE ENTITLED "CSKT-MT WATER RIGHTS COMPACT." THIS FILE MAY BE DOWNLOADED FROM THE MONTANA STATE LIBRARY (NRIS.MT.GOV) OR OBTAINED IN HARDCOPY FORM FROM THE OFFICE OF THE ENGINEER OF THE FLATHEAD RESERVATION WATER MANAGEMENT BOARD.

SEE 30052862 MAP EXHIBIT(S) 1.

THE EXERCISE OF THIS WATER RIGHT IS SUBJECT TO THE TERMS AND CONDITIONS OF THE WATER RIGHTS COMPACT ENTERED INTO BY THE CONFEDERATED SALISH AND KOOTENAI TRIBES, THE STATE OF MONTANA, AND THE UNITED STATES OF AMERICA.

PURSUANT TO ARTICLE III.C.1.D.III OF THE WATER RIGHTS COMPACT ENTERED INTO BY THE CONFEDERATED SALISH AND KOOTENAI TRIBES, THE STATE OF MONTANA, AND THE UNITED STATES OF AMERICA, THE TRIBES HAVE AN INSTREAM FLOW RIGHT FOR THE STREAM REACH IDENTIFIED IN THIS ABSTRACT. THE TRIBES SHALL DEFER THE ENFORCEMENT OF THIS RIGHT UNTIL AN ENFORCEABLE FLOW SCHEDULE FOR THAT RIGHT HAS BEEN ESTABLISHED PURSUANT TO THE PROCESS SET FORTH IN THE LAW OF ADMINISTRATION FOR THE DEVELOPMENT OF SUCH ENFORCEABLE SCHEDULE, WHICH CANNOT OCCUR UNTIL AFTER THE WATER COURT HAS ISSUED ITS FINAL DECREE FOR THE BASIN IN WHICH THIS WATER RIGHT IS LOCATED.

THE ENFORCEABLE LEVEL OF THIS WATER RIGHT SHALL BE AS DETERMINED BY THE PROCESS SET FORTH IN THE LAW OF ADMINISTRATION, THAT BODY OF LAWS ENACTED BY BOTH THE STATE AND THE TRIBES TO PROVIDE FOR THE ADMINISTRATION OF SURFACE AND GROUNDWATER WITHIN THE RESERVATION AS WELL AS THOSE WATERS THAT APPERTAIN TO THE OPERATION AND MAINTENANCE OF THE FIIP THAT HAVE BEEN DIVERTED OR TRANSPORTED ONTO THE RESERVATION FOR FIIP PURPOSES.

THIS IS A NONCONSUMPTIVE INSTREAM FLOW WATER RIGHT; THE PURPOSE AND INSTREAM PLACE OF USE CANNOT BE CHANGED.

STATE OF MONTANA

DEPARTMENT OF NATURAL RESOURCES AND CONSERVATION

1424 9TH AVENUE P.O.BOX 201601 HELENA, MONTANA 59620-1601

GENERAL ABSTRACT

Water Right Number: 76L 30052863 COMPACT

Version: 1 -- ORIGINAL RIGHT

Version Status:

Owners: USA (DEPT OF INTERIOR BUREAU OF INDIAN AFF)

IN TRUST FOR CONFEDERATED SALISH & KOOTENAI

TRIBES

OF MONTANA

911 NE 11TH AVENUE PORTLAND, OR 97232-4169

ALL COMMUNICATION SHALL BE COPIED TO THE CSKT TRIBAL CHAIRMAN AS THE

BENEFICIAL OWNER AT PO BOX 278, PABLO, MT 59855-0278.

Priority Date: TIME IMMEMORIAL
Purpose (use): FISH AND WILDLIFE

Maximum Flow Rate: 104.90 CFS

THE MEASUREMENT POINT FOR THIS WATER RIGHT SHALL BE WITHIN FINLEY CREEK (SESW SEC 31 T16N R19W) (LAT 47° 5' 50.77" N LONG 114° 3' 7.89" W). THE ENFORCEABLE SCHEDULE COMPLIANCE POINT SHALL BE ADDED TO THIS WATER RIGHT UPON COMPLETION OF THE PROCESS SET FORTH IN

ARTICLE 111.C.1.D.III OF THE WATER RIGHTS COMPACT.

Maximum Volume:

Source Name: FINLEY CREEK

Source Type: SURFACE WATER

THE SOURCE IS A TRIBUTARY OF JOCKO RIVER.

Point of Diversion and Means of Diversion:

<u>ID</u>	Govt Lot	Qtr Sec	<u>Sec</u>	Twp	Rge	County
1		SESW	31	16N	19W	MISSOULA

Period of Diversion: JANUARY 1 TO JANUARY 31 Flow Rate: 2.70 CFS FEBRUARY 1 TO FEBRUARY 28 Flow Rate: 4.50 CFS MARCH 1 TO MARCH 31 Flow Rate: 8.20 CFS APRIL 1 TO APRIL 30 Flow Rate: 29.10 CFS MAY 1 TO MAY 31 Flow Rate: 78.30 CFS JUNE 1 TO JUNE 30 Flow Rate: 104.90 CFS JULY 1 TO JULY 31 Flow Rate: 25.00 CFS **AUGUST 1 TO AUGUST 31** Flow Rate: 4.30 CFS SEPTEMBER 1 TO SEPTEMBER 30 Flow Rate: 2.70 CFS OCTOBER 1 TO OCTOBER 31 Flow Rate: 2.80 CFS NOVEMBER 1 TO NOVEMBER 30 2.40 CFS Flow Rate: **DECEMBER 1 TO DECEMBER 31** Flow Rate: 1.60 CFS

Diversion Means: INSTREAM **Diversion Type:** PRIMARY

THE POINT OF DIVERSION IS THE ENFORCEABLE SCHEDULE COMPLIANCE POINT AS SET FORTH IN THE LAW OF ADMINISTRATION CHAPTER II. PART 1.

SECTION 2-1-115 AND MCA 85-20-1902.

Period of Use: JANUARY 1 to DECEMBER 31

Place of Use:

<u>ID</u>	Acres Govt Lot	<u>Qtr Sec</u>	<u>Sec</u>	<u>Twp</u>	<u>Rge</u>	County
1			6	15N	19W	MISSOULA
2			7	15N	19W	MISSOULA
3			30	15N	19W	MISSOULA
4			12	15N	20W	MISSOULA
5			13	15N	20W	MISSOULA
6			24	15N	20W	MISSOULA
7			25	15N	20W	MISSOULA
8			31	16N	19W	MISSOULA

Page 2 of 2

Remarks:

THE MAP DATA SOURCE FOR PLACE OF USE AND POINT OF DIVERSION FOR THIS WATER RIGHT ARE CONTAINED IN A GIS DATABASE FILE ENTITLED "CSKT-MT WATER RIGHTS COMPACT." THIS FILE MAY BE DOWNLOADED FROM THE MONTANA STATE LIBRARY (NRIS.MT.GOV) OR OBTAINED IN HARDCOPY FORM FROM THE OFFICE OF THE ENGINEER OF THE FLATHEAD RESERVATION WATER MANAGEMENT BOARD.

THE ENFORCEABLE LEVEL OF THIS WATER RIGHT SHALL BE AS DETERMINED BY THE PROCESS SET FORTH IN THE LAW OF ADMINISTRATION, THAT BODY OF LAWS ENACTED BY BOTH THE STATE AND THE TRIBES TO PROVIDE FOR THE ADMINISTRATION OF SURFACE AND GROUNDWATER WITHIN THE RESERVATION AS WELL AS THOSE WATERS THAT APPERTAIN TO THE OPERATION AND MAINTENANCE OF THE FIIP THAT HAVE BEEN DIVERTED OR TRANSPORTED ONTO THE RESERVATION FOR FIIP PURPOSES.

PURSUANT TO ARTICLE III.C.1.D.III OF THE WATER RIGHTS COMPACT ENTERED INTO BY THE CONFEDERATED SALISH AND KOOTENAI TRIBES, THE STATE OF MONTANA, AND THE UNITED STATES OF AMERICA, THE TRIBES HAVE AN INSTREAM FLOW RIGHT FOR THE STREAM REACH IDENTIFIED IN THIS ABSTRACT. THE TRIBES SHALL DEFER THE ENFORCEMENT OF THIS RIGHT UNTIL AN ENFORCEABLE FLOW SCHEDULE FOR THAT RIGHT HAS BEEN ESTABLISHED PURSUANT TO THE PROCESS SET FORTH IN THE LAW OF ADMINISTRATION FOR THE DEVELOPMENT OF SUCH ENFORCEABLE SCHEDULE, WHICH CANNOT OCCUR UNTIL AFTER THE WATER COURT HAS ISSUED ITS FINAL DECREE FOR THE BASIN IN WHICH THIS WATER RIGHT IS LOCATED.

THE EXERCISE OF THIS WATER RIGHT IS SUBJECT TO THE TERMS AND CONDITIONS OF THE WATER RIGHTS COMPACT ENTERED INTO BY THE CONFEDERATED SALISH AND KOOTENAI TRIBES, THE STATE OF MONTANA, AND THE UNITED STATES OF AMERICA.

SEE 30052863 MAP EXHIBIT(S) 1.

THIS IS A NONCONSUMPTIVE INSTREAM FLOW WATER RIGHT; THE PURPOSE AND INSTREAM PLACE OF USE CANNOT BE CHANGED.

Page 1 of 3

STATE OF MONTANA DEPARTMENT OF NATURAL RESOURCES AND CONSERVATION

1424 9TH AVENUE P.O.BOX 201601 HELENA, MONTANA 59620-1601

GENERAL ABSTRACT

Water Right Number: 76L 30052864 COMPACT

Version: 1 -- ORIGINAL RIGHT

Version Status:

Owners: USA (DEPT OF INTERIOR BUREAU OF INDIAN AFF)

IN TRUST FOR CONFEDERATED SALISH & KOOTENAI

TRIBES

OF MONTANA

911 NE 11TH AVENUE PORTLAND, OR 97232-4169

ALL COMMUNICATION SHALL BE COPIED TO THE CSKT TRIBAL CHAIRMAN AS THE

BENEFICIAL OWNER AT PO BOX 278, PABLO, MT 59855-0278.

Priority Date: TIME IMMEMORIAL
Purpose (use): FISH AND WILDLIFE

Maximum Flow Rate: 14,462.00 CFS

THE MEASUREMENT POINT FOR THIS WATER RIGHT SHALL BE WITHIN THE FLATHEAD RIVER (NESE SEC 6 T18N R24W) (LAT 47° 20' 39.79" N LONG 114° 42' 4.25" W). THE ENFORCEABLE SCHEDULE COMPLIANCE POINT SHALL BE ADDED TO THIS WATER RIGHT UPON COMPLETION OF THE PROCESS SET

FORTH IN ARTICLE 111.C.1.D.III OF THE WATER RIGHTS COMPACT.

Maximum Volume:

Source Name: FLATHEAD RIVER
Source Type: SURFACE WATER

Point of Diversion and Means of Diversion:

IDGovt LotQtr SecSecTwpRgeCounty1NESE618N24WSANDERS

Period of Diversion: JANUARY 1 TO JANUARY 31 Flow Rate: 3,574.00 CFS

 FEBRUARY 1 TO FEBRUARY 28
 Flow Rate:
 3,586.00 CFS

 MARCH 1 TO MARCH 31
 Flow Rate:
 3,599.00 CFS

 APRIL 1 TO APRIL 30
 Flow Rate:
 4,314.00 CFS

 MAY 1 TO MAY 31
 Flow Rate:
 11,973.00

CFS

JUNE 1 TO JUNE 30 Flow Rate: 14,462.00

CFS

JULY 1 TO JULY 31

AUGUST 1 TO AUGUST 31

SEPTEMBER 1 TO SEPTEMBER 30

OCTOBER 1 TO OCTOBER 31

NOVEMBER 1 TO NOVEMBER 30

DECEMBER 1 TO DECEMBER 31

Flow Rate: 8,145.00 CFS
3,660.00 CFS
Flow Rate: 3,733.00 CFS
Flow Rate: 3,758.00 CFS
Flow Rate: 3,665.00 CFS
Flow Rate: 3,546.00 CFS

Diversion Means: INSTREAM **Diversion Type:** PRIMARY

THE POINT OF DIVERSION IS THE ENFORCEABLE SCHEDULE COMPLIANCE POINT AS SET FORTH IN THE LAW OF ADMINISTRATION CHAPTER II. PART 1.

SECTION 2-1-115 AND MCA 85-20-1902.

Period of Use: JANUARY 1 to DECEMBER 31

Place of Use:

$\overline{\mathbf{ID}}$	Acres	Govt Lot	Qtr Sec	<u>Sec</u>	<u>Twp</u>	Rge	County
1				4	18N	21W	LAKE
2				4	18N	21W	SANDERS
3				5	18N	21W	LAKE
4				5	18N	21W	SANDERS
5				8	18N	21W	SANDERS
6				17	18N	21W	SANDERS
7				18	18N	21W	SANDERS
8				9	18N	22W	SANDERS
9				10	18N	22W	SANDERS
10				11	18N	22W	SANDERS

PROPOSED.V1.2015

Place of Use:

lace of Use:							
<u>ID</u>	Acres	Govt Lot	Qtr Sec	<u>Sec</u>	Twp	Rge	County
11				12	18N	22W	SANDERS
12				13	18N	22W	SANDERS
13				16	18N	22W	SANDERS
14				17	18N	22W	SANDERS
15				18	18N	22W	SANDERS
16				3	18N	23W	SANDERS
17				4	18N	23W	SANDERS
18				10 11	18N 18N	23W	SANDERS
19 20				12	18N	23W 23W	SANDERS SANDERS
21				13	18N	23W	SANDERS
22				2	18N	24W	SANDERS
23				3	18N	24W	SANDERS
24				4	18N	24W	SANDERS
25				5	18N	24W	SANDERS
26				6	18N	24W	SANDERS
27				9	18N	24W	SANDERS
28				10	18N	24W	SANDERS
29				30	19N	21W	LAKE
30				30	19N	21W	SANDERS
31				31	19N	21W	LAKE
32				31	19N	21W	SANDERS
33				32	19N	21W	LAKE
34				32	19N	21W	SANDERS
35				1	19N	22W	LAKE
36				1	19N	22W	SANDERS
37				12	19N	22W	LAKE
38				12	19N	22W	SANDERS
39				13	19N	22W	LAKE
40				13	19N	22W	SANDERS
41				23	19N	22W	LAKE
42				23	19N	22W	SANDERS
43				24	19N	22W	LAKE
44				24	19N	22W	SANDERS
45				25	19N	22W	LAKE
46				25	19N	22W	SANDERS
47				31	19N	23W	SANDERS
48				32	19N	23W	SANDERS
49				33	19N	23W	SANDERS
50 51				35 36	19N 19N	24W 24W	SANDERS SANDERS
52				30 17	20N	24VV 21W	LAKE
53				17	20N	21W	SANDERS
54				18	20N	21W	LAKE
55				18	20N	21W	SANDERS
56				20	20N	21W	SANDERS
57				21	20N	21W	LAKE
58				21	20N	21W	SANDERS
59				28	20N	21W	LAKE
60				28	20N	21W	SANDERS
61				29	20N	21W	LAKE
62				29	20N	21W	SANDERS
63				30	20N	21W	LAKE
64				30	20N	21W	SANDERS
65				31	20N	21W	LAKE
66				31	20N	21W	SANDERS
67				13	20N	22W	LAKE
68				13	20N	22W	SANDERS
69				36	20N	22W	LAKE
70				36	20N	22W	SANDERS

Remarks:

THE MAP DATA SOURCE FOR PLACE OF USE AND POINT OF DIVERSION FOR THIS WATER RIGHT ARE CONTAINED IN A GIS DATABASE FILE ENTITLED "CSKT-MT WATER RIGHTS COMPACT." THIS FILE MAY BE DOWNLOADED FROM THE MONTANA STATE LIBRARY (NRIS.MT.GOV) OR OBTAINED IN HARDCOPY FORM FROM THE OFFICE OF THE ENGINEER OF THE FLATHEAD RESERVATION WATER MANAGEMENT BOARD.

V1.2022_0309 APPENDIX 12

Page 3 of 3

Remarks:

THE EXERCISE OF THIS WATER RIGHT IS SUBJECT TO THE TERMS AND CONDITIONS OF THE WATER RIGHTS COMPACT ENTERED INTO BY THE CONFEDERATED SALISH AND KOOTENAI TRIBES, THE STATE OF MONTANA, AND THE UNITED STATES OF AMERICA.

THIS IS A NONCONSUMPTIVE INSTREAM FLOW WATER RIGHT; THE PURPOSE AND INSTREAM PLACE OF USE CANNOT BE CHANGED.

THE ENFORCEABLE LEVEL OF THIS WATER RIGHT SHALL BE AS DETERMINED BY THE PROCESS SET FORTH IN THE LAW OF ADMINISTRATION, THAT BODY OF LAWS ENACTED BY BOTH THE STATE AND THE TRIBES TO PROVIDE FOR THE ADMINISTRATION OF SURFACE AND GROUNDWATER WITHIN THE RESERVATION AS WELL AS THOSE WATERS THAT APPERTAIN TO THE OPERATION AND MAINTENANCE OF THE FIIP THAT HAVE BEEN DIVERTED OR TRANSPORTED ONTO THE RESERVATION FOR FIIP PURPOSES.

PURSUANT TO ARTICLE III.C.1.D.III OF THE WATER RIGHTS COMPACT ENTERED INTO BY THE CONFEDERATED SALISH AND KOOTENAI TRIBES, THE STATE OF MONTANA, AND THE UNITED STATES OF AMERICA, THE TRIBES HAVE AN INSTREAM FLOW RIGHT FOR THE STREAM REACH IDENTIFIED IN THIS ABSTRACT. THE TRIBES SHALL DEFER THE ENFORCEMENT OF THIS RIGHT UNTIL AN ENFORCEABLE FLOW SCHEDULE FOR THAT RIGHT HAS BEEN ESTABLISHED PURSUANT TO THE PROCESS SET FORTH IN THE LAW OF ADMINISTRATION FOR THE DEVELOPMENT OF SUCH ENFORCEABLE SCHEDULE, WHICH CANNOT OCCUR UNTIL AFTER THE WATER COURT HAS ISSUED ITS FINAL DECREE FOR THE BASIN IN WHICH THIS WATER RIGHT IS LOCATED.

SEE 30052864 MAP EXHIBIT(S) 1 THROUGH 9.

V1.2022_0309 APPENDIX 12

Page 1 of 2

STATE OF MONTANA DEPARTMENT OF NATURAL RESOURCES AND CONSERVATION

1424 9TH AVENUE P.O.BOX 201601 HELENA, MONTANA 59620-1601

GENERAL ABSTRACT

Water Right Number: 76L 30052865 COMPACT

Version: 1 -- ORIGINAL RIGHT

Version Status:

Owners: USA (DEPT OF INTERIOR BUREAU OF INDIAN AFF)

IN TRUST FOR CONFEDERATED SALISH & KOOTENAI

TRIBES

OF MONTANA

911 NE 11TH AVENUE PORTLAND, OR 97232-4169

ALL COMMUNICATION SHALL BE COPIED TO THE CSKT TRIBAL CHAIRMAN AS THE

BENEFICIAL OWNER AT PO BOX 278, PABLO, MT 59855-0278.

Priority Date: TIME IMMEMORIAL
Purpose (use): FISH AND WILDLIFE

Maximum Flow Rate: 2.60 CFS

THE MEASUREMENT POINT FOR THIS WATER RIGHT SHALL BE WITHIN COTTONWOOD CREEK (NENW SEC 4 T20N R24W) (LAT 47° 31 ' 35.79" N LONG 114° 39' 37.94" W)). THE ENFORCEABLE SCHEDULE COMPLIANCE POINT SHALL BE ADDED TO THIS WATER RIGHT UPON COMPLETION OF THE PROCESS SET FORTH IN ARTICLE 111.C.1.D.III OF THE WATER RIGHTS

COMPACT.

Maximum Volume:

Source Name: COTTONWOOD CREEK
Source Type: SURFACE WATER

Point of Diversion and Means of Diversion:

<u>ID</u>	Govt Lot	Qtr Sec	<u>Sec</u>	<u>Twp</u>	Rge	County
1		NENW	4	20N	24W	SANDERS

Period of Diversion: JANUARY 1 TO JANUARY 31 Flow Rate: 0.00 CFS FEBRUARY 1 TO FEBRUARY 28 Flow Rate: 0.80 CFS MARCH 1 TO MARCH 31 Flow Rate: 0.70 CFS **APRIL 1 TO APRIL 30** Flow Rate: 2.60 CFS MAY 1 TO MAY 31 Flow Rate: 1.80 CFS JUNE 1 TO JUNE 30 Flow Rate: 1.00 CFS JULY 1 TO JULY 31 Flow Rate: 0.00 CFS **AUGUST 1 TO AUGUST 31** Flow Rate: 0.00 CFS SEPTEMBER 1 TO SEPTEMBER 30 Flow Rate: 0.00 CFS OCTOBER 1 TO OCTOBER 31 Flow Rate: 0.00 CFS

Diversion Means: INSTREAM **Diversion Type:** PRIMARY

THE POINT OF DIVERSION IS THE ENFORCEABLE SCHEDULE COMPLIANCE POINT AS SET FORTH IN THE LAW OF ADMINISTRATION CHAPTER II. PART 1.

Flow Rate:

Flow Rate:

0.00 CFS

0.00 CFS

SECTION 2-1-115 AND MCA 85-20-1902.

NOVEMBER 1 TO NOVEMBER 30

DECEMBER 1 TO DECEMBER 31

Period of Use: JANUARY 1 to DECEMBER 31

Place of Use:

<u>ID</u>	Acres Govt	Lot Qtr Sec	<u>Sec</u>	Twp	Rge	County
1			4	20N	24W	SANDERS
2			28	21N	24W	SANDERS
3			33	21N	24W	SANDERS
4			34	21N	24W	SANDERS

Remarks:

Page 2 of 2

Remarks:

THE MAP DATA SOURCE FOR PLACE OF USE AND POINT OF DIVERSION FOR THIS WATER RIGHT ARE CONTAINED IN A GIS DATABASE FILE ENTITLED "CSKT-MT WATER RIGHTS COMPACT." THIS FILE MAY BE DOWNLOADED FROM THE MONTANA STATE LIBRARY (NRIS.MT.GOV) OR OBTAINED IN HARDCOPY FORM FROM THE OFFICE OF THE ENGINEER OF THE FLATHEAD RESERVATION WATER MANAGEMENT BOARD.

THE ENFORCEABLE LEVEL OF THIS WATER RIGHT SHALL BE AS DETERMINED BY THE PROCESS SET FORTH IN THE LAW OF ADMINISTRATION, THAT BODY OF LAWS ENACTED BY BOTH THE STATE AND THE TRIBES TO PROVIDE FOR THE ADMINISTRATION OF SURFACE AND GROUNDWATER WITHIN THE RESERVATION AS WELL AS THOSE WATERS THAT APPERTAIN TO THE OPERATION AND MAINTENANCE OF THE FIIP THAT HAVE BEEN DIVERTED OR TRANSPORTED ONTO THE RESERVATION FOR FIIP PURPOSES.

PURSUANT TO ARTICLE III.C.1.D.III OF THE WATER RIGHTS COMPACT ENTERED INTO BY THE CONFEDERATED SALISH AND KOOTENAI TRIBES, THE STATE OF MONTANA, AND THE UNITED STATES OF AMERICA, THE TRIBES HAVE AN INSTREAM FLOW RIGHT FOR THE STREAM REACH IDENTIFIED IN THIS ABSTRACT. THE TRIBES SHALL DEFER THE ENFORCEMENT OF THIS RIGHT UNTIL AN ENFORCEABLE FLOW SCHEDULE FOR THAT RIGHT HAS BEEN ESTABLISHED PURSUANT TO THE PROCESS SET FORTH IN THE LAW OF ADMINISTRATION FOR THE DEVELOPMENT OF SUCH ENFORCEABLE SCHEDULE, WHICH CANNOT OCCUR UNTIL AFTER THE WATER COURT HAS ISSUED ITS FINAL DECREE FOR THE BASIN IN WHICH THIS WATER RIGHT IS LOCATED.

THIS IS A NONCONSUMPTIVE INSTREAM FLOW WATER RIGHT; THE PURPOSE AND INSTREAM PLACE OF USE CANNOT BE CHANGED.

SEE 30052865 MAP EXHIBIT(S) 1.

THE EXERCISE OF THIS WATER RIGHT IS SUBJECT TO THE TERMS AND CONDITIONS OF THE WATER RIGHTS COMPACT ENTERED INTO BY THE CONFEDERATED SALISH AND KOOTENAI TRIBES, THE STATE OF MONTANA, AND THE UNITED STATES OF AMERICA.

Category: INSTREAM - OTHER

V1.2022_0309 APPENDIX 12 Page 1 of 2

STATE OF MONTANA
DEPARTMENT OF NATURAL RESOURCES AND CONSERVATION

1424 9TH AVENUE P.O.BOX 201601 HELENA, MONTANA 59620-1601

1424 FITTAVENUE F.O.BOX 201001 TILLENA, MONTANA 39020-1001

GENERAL ABSTRACT

Water Right Number: 76L 30052866 COMPACT

Version: 1 -- ORIGINAL RIGHT

Version Status:

Owners: USA (DEPT OF INTERIOR BUREAU OF INDIAN AFF)

IN TRUST FOR CONFEDERATED SALISH & KOOTENAI

TRIBES

OF MONTANA

911 NE 11TH AVENUE PORTLAND, OR 97232-4169

ALL COMMUNICATION SHALL BE COPIED TO THE CSKT TRIBAL CHAIRMAN AS THE

BENEFICIAL OWNER AT PO BOX 278, PABLO, MT 59855-0278.

Priority Date: TIME IMMEMORIAL
Purpose (use): FISH AND WILDLIFE

Maximum Flow Rate: 30.90 CFS

THE MEASUREMENT POINT FOR THIS WATER RIGHT SHALL BE WITHIN BIG CREEK (NESW SEC 21 T22N R19W) (LAT 47° 39′ 9.07″ N LONG 114° 2′ 19.11″ W). THE ENFORCEABLE SCHEDULE COMPLIANCE POINT SHALL BE ADDED TO THIS WATER RIGHT UPON COMPLETION OF THE PROCESS SET FORTH IN

ARTICLE 111.C.1.D.III OF THE WATER RIGHTS COMPACT.

Maximum Volume:

Source Name: BIG CREEK

Source Type: SURFACE WATER

Point of Diversion and Means of Diversion:

IDGovt LotQtr SecSecTwpRgeCounty1NESW2122N19WLAKE

Period of Diversion: JANUARY 1 TO JANUARY 31 Flow Rate: 1.30 CFS

FEBRUARY 1 TO FEBRUARY 28 Flow Rate: 0.90 CFS MARCH 1 TO MARCH 31 1.80 CFS Flow Rate: APRIL 1 TO APRIL 30 Flow Rate: 5.20 CFS Flow Rate: MAY 1 TO MAY 31 19.50 CFS JUNE 1 TO JUNE 30 Flow Rate: 30.90 CFS JULY 1 TO JULY 31 Flow Rate: 5.20 CFS **AUGUST 1 TO AUGUST 31** Flow Rate: 3.90 CFS SEPTEMBER 1 TO SEPTEMBER 30 Flow Rate: 2.60 CFS OCTOBER 1 TO OCTOBER 31 Flow Rate: 1.40 CFS **NOVEMBER 1 TO NOVEMBER 30** Flow Rate: 1.50 CFS **DECEMBER 1 TO DECEMBER 31** Flow Rate: 1.10 CFS

Diversion Means: INSTREAM **Diversion Type:** PRIMARY

THE POINT OF DIVERSION IS THE ENFORCEABLE SCHEDULE COMPLIANCE POINT AS SET FORTH IN THE LAW OF ADMINISTRATION CHAPTER II. PART 1.

SECTION 2-1-115 AND MCA 85-20-1902.

Period of Use: JANUARY 1 to DECEMBER 31

Place of Use:

ID Acres Govt Lot Otr Sec Rge **County** Sec **Twp** 1 21 22N 19W LAKE 2 22 22N 19W LAKE

Remarks:

THE MAP DATA SOURCE FOR PLACE OF USE AND POINT OF DIVERSION FOR THIS WATER RIGHT ARE CONTAINED IN A GIS DATABASE FILE ENTITLED "CSKT-MT WATER RIGHTS COMPACT." THIS FILE MAY BE DOWNLOADED FROM THE MONTANA STATE LIBRARY (NRIS.MT.GOV) OR OBTAINED IN HARDCOPY FORM FROM THE OFFICE OF THE ENGINEER OF THE FLATHEAD RESERVATION WATER MANAGEMENT BOARD.

SEE 30052866 MAP EXHIBIT(S) 1.

PROPOSED.V1.2015

Page 2 of 2

Remarks:

PURSUANT TO ARTICLE III.C.1.D.III OF THE WATER RIGHTS COMPACT ENTERED INTO BY THE CONFEDERATED SALISH AND KOOTENAI TRIBES, THE STATE OF MONTANA, AND THE UNITED STATES OF AMERICA, THE TRIBES HAVE AN INSTREAM FLOW RIGHT FOR THE STREAM REACH IDENTIFIED IN THIS ABSTRACT. THE TRIBES SHALL DEFER THE ENFORCEMENT OF THIS RIGHT UNTIL AN ENFORCEABLE FLOW SCHEDULE FOR THAT RIGHT HAS BEEN ESTABLISHED PURSUANT TO THE PROCESS SET FORTH IN THE LAW OF ADMINISTRATION FOR THE DEVELOPMENT OF SUCH ENFORCEABLE SCHEDULE, WHICH CANNOT OCCUR UNTIL AFTER THE WATER COURT HAS ISSUED ITS FINAL DECREE FOR THE BASIN IN WHICH THIS WATER RIGHT IS LOCATED.

THIS IS A NONCONSUMPTIVE INSTREAM FLOW WATER RIGHT; THE PURPOSE AND INSTREAM PLACE OF USE CANNOT BE CHANGED.

THE ENFORCEABLE LEVEL OF THIS WATER RIGHT SHALL BE AS DETERMINED BY THE PROCESS SET FORTH IN THE LAW OF ADMINISTRATION, THAT BODY OF LAWS ENACTED BY BOTH THE STATE AND THE TRIBES TO PROVIDE FOR THE ADMINISTRATION OF SURFACE AND GROUNDWATER WITHIN THE RESERVATION AS WELL AS THOSE WATERS THAT APPERTAIN TO THE OPERATION AND MAINTENANCE OF THE FIIP THAT HAVE BEEN DIVERTED OR TRANSPORTED ONTO THE RESERVATION FOR FIIP PURPOSES.

THE EXERCISE OF THIS WATER RIGHT IS SUBJECT TO THE TERMS AND CONDITIONS OF THE WATER RIGHTS COMPACT ENTERED INTO BY THE CONFEDERATED SALISH AND KOOTENAI TRIBES, THE STATE OF MONTANA, AND THE UNITED STATES OF AMERICA.

Compact Appendix 15: FIIP Reservoir Minimum Pool Abstracts

Category: FIIP RESERVOIR MINUMUM POOL

V1.2022_0309 APPENDIX 15 Page 1 of 4

STATE OF MONTANA
DEPARTMENT OF NATURAL RESOURCES AND CONSERVATION

1424 9TH AVENUE P.O.BOX 201601 HELENA, MONTANA 59620-1601

GENERAL ABSTRACT

**** THIS IS AN INTERBASIN TRANSFER ****

THIS APPROPRIATION OF WATER TAKES WATER FROM THE FLATHEAD RIVER, BELOW FLATHEAD LAKE (BASIN 76L) AND TRIBUTARIES TO THE CLARK FORK RIVER BELOW THE FLATHEAD RIVER (BASIN 76N), AND USED THE WATER IN THE FLATHEAD RIVER DRAINAGE, BELOW FLATHEAD LAKE (BASIN 76L).

Water Right Number: 76L 30052927 COMPACT

Version: 1 -- ORIGINAL RIGHT

Version Status:

Owners: USA (DEPT OF INTERIOR BUREAU OF INDIAN AFF)

IN TRUST FOR CONFEDERATED SALISH & KOOTENAI

TRIBES OF MONTANA

911 NE 11TH AVENUE PORTLAND, OR 97232-4169

ALL COMMUNICATION SHALL BE COPIED TO THE CSKT TRIBAL CHAIRMAN AS THE

BENEFICIAL OWNER AT PO BOX 278, PABLO, MT 59855-0278.

Priority Date: JULY 16, 1855 at 12:00 A.M.

Enforceable Priority Date: JULY 16, 1855 at 12:00 A.M.

Purpose (use): FISH AND WILDLIFE

Maximum Flow Rate:

THE MAXIMUM FLOW RATE IS SUBJECT TO ARTICLE IV.C THROUGH F OF THE

COMPACT.

Maximum Volume: 1,335.00 AC-FT

Source Name: UNNAMED TRIBUTARY OF ALDER CREEK

Source Type: SURFACE WATER

Source Name: ALDER CREEK

Source Type: SURFACE WATER
Source Name: REDMOND CREEK
Source Type: SURFACE WATER
Source Name: DRY FORK CREEK

Source Type: SURFACE WATER
Source Name: LITTLE BITTERROOT RIVER

Source Type: SURFACE WATER

Source Name: BRIGGS CREEK

Source Type: SURFACE WATER

Source Name: MILL CREEK

Source Type: SURFACE WATER
Source Name: MILL POCKET CREEK
Source Type: SURFACE WATER

MILL CREEK IS A TRIBUTARY OF LITTLE BITTERROOT RIVER.

Point of Diversion and Means of Diversion:

 ID
 Govt Lot
 Qtr Sec
 Sec
 Twp
 Rge
 County

 1
 4
 3
 22N
 24W
 SANDERS

Period of Diversion: JANUARY 1 TO DECEMBER 31 Flow Rate: 55.00 CFS

Source Name: DRY FORK CREEK

Diversion Means: DAM **Diversion Type:** PRIMARY

2 SESW 16 23N 24W SANDERS

Period of Diversion: JANUARY 1 TO DECEMBER 31

Source Name: DRY FORK CREEK

Diversion Means: DAM **Diversion Type:** PRIMARY

Ditch Name: DRY FORK FEEDER CANAL

PROPOSED.V1.2015

Page 2 of 4

IDGovt LotQtr SecSecTwpRgeCounty3NWSW1523N25WSANDERS

Period of Diversion: JANUARY 1 TO DECEMBER 31 Flow Rate: 25.00 CFS

Source Name: UNNAMED TRIBUTARY OF ALDER CREEK

Diversion Means: HEADGATE
Diversion Type: PRIMARY
Ditch Name: ALDER DITCH

4 NWSW 15 23N 25W SANDERS

Period of Diversion: JANUARY 1 TO DECEMBER 31 Flow Rate: 25.00 CFS

Source Name: UNNAMED TRIBUTARY OF ALDER CREEK

Diversion Means: DITCH
Diversion Type: PRIMARY
Ditch Name: ALDER DITCH

5 NESW 16 23N 25W SANDERS

Period of Diversion: JANUARY 1 TO DECEMBER 31 Flow Rate: 25.00 CFS

Source Name: ALDER CREEK
Diversion Means: DIVERSION DAM
Diversion Type: PRIMARY

6 NWSE 16 24N 24W SANDERS

Period of Diversion: JANUARY 1 TO DECEMBER 31 Flow Rate: 89.00 CFS

Source Name: LITTLE BITTERROOT RIVER

ALDER DITCH

Diversion Means: DIVERSION DAM

Diversion Type: PRIMARY

Ditch Name:

Ditch Name: CAMAS A CANAL

7 NENW 21 24N 24W SANDERS

Period of Diversion: JANUARY 1 TO DECEMBER 31 Flow Rate: 89.00 CFS

Source Name: MILL CREEK
Diversion Means: HEADGATE
Diversion Type: PRIMARY

Ditch Name: CAMAS A CANAL

8 NWNW 34 24N 24W SANDERS

Period of Diversion: JANUARY 1 TO DECEMBER 31 Flow Rate: 89.00 CFS

Source Name: MILL POCKET CREEK

Diversion Means: HEADGATE **Diversion Type:** PRIMARY

Ditch Name: CAMAS A CANAL

9 SENE 18 25N 24W SANDERS

Period of Diversion: JANUARY 1 TO DECEMBER 31

Source Name:

Diversion Means: DAM **Diversion Type:** PRIMARY

10 NESW 24 25N 25W SANDERS

Period of Diversion: JANUARY 1 TO DECEMBER 15

Source Name: REDMOND CREEK

Diversion Means: HEADGATE **Diversion Type:** PRIMARY

Ditch Name: BRIGGS-REDMOND DITCH

11 SESW 13 25N 25W SANDERS

Period of Diversion: JANUARY 1 TO DECEMBER 31

Source Name: BRIGGS CREEK

Diversion Means: DITCH **Diversion Type:** PRIMARY

Ditch Name: BRIGGS-REDMOND DITCH

ID Govt Lot Qtr Sec Sec Twp Rge County

WATER DIVERTED AT #6 (LITTLE BITTERROOT RIVER), #7 (MILL CR), AND #8 (MILL POCKET CR) IS CONVEYED THROUGH CAMAS A CANAL TO DRY FORK CREEK WHICH IS USED AS A NATURAL CARRIER TO THE PLACE OF USE AT DIVERSION #1 (LOWER DRY FORK RESERVOIR). WATER DIVERTED AT #5 (ALDER CR), #4 (ALDER CR TRIB), & #3 (ALDER CR TRIB) IS CONVEYED THROUGH ALDER DITCH TO DRY FORK CREEK WHICH IS USED AS A NATURAL CARRIER TO THE PLACE OF USE AT DIVERSIONS #2 (UPPER DRY FORK RESERVOIR) AND #1 (LOWER DRY FORK RESERVOIR). WATER IN DRY FORK CREEK IS IMPOUNDED IN THE PLACE OF USE AT DIVERSIONS #2 (UPPER DRY FORK RESERVOIR) AND #1 (LOWER DRY FORK RESERVOIR). WATER DIVERTED AT #10 (REDMOND CR) & #11 (BRIGGS CR) IS CONVEYED THROUGH BRIGGS-REDMOND DITCH TO THE PLACE OF USE AT DIVERSION #9 (HUBBART RESERVOIR). WATER IN LITTLE BITTERROOT RIVER IS IMPOUNDED AT THE PLACE OF USE AT DIVERSION #9 (HUBBART RESERVOIR).

LOWER DRY FORK RESERVOIR IS ALSO SUPPLIED BY DIVERSION(S) #3 (ALDER CR TRIB), #4 (ALDER CR TRIB), #5 (ALDER CR), #6 (CAMAS A AT LITTLE BITTERROOT R), #7 (CAMAS A AT MILL CR), AND #8 (CAMAS A AT MILL POCKET CR).

UPPER DRY FORK RESERVOIR IS ALSO SUPPLIED BY DIVERSION(S) #3 (ALDER CR TRIB), #4 (ALDER CR TRIB), AND #5 (ALDER CR).

HUBBART RESERVOIR IS ALSO SUPPLIED BY DIVERSION(S) #10 (REDMOND CR) AND 11 (BRIGGS CR).

Reservoir: ON STREAM Reservoir Name LOWER DRY FORK RESERVOIR

Govt Lot Qtr Sec Sec Twp Rge County
4 3 22N 24W SANDERS

Diversion to Reservoir: DIVERSION # 1

Dam Height: 29.50 FEET Surface Area: 370.00 ACRES

Current Capacity: 3,860.00 ACRE-FEET

Reservoir: ON STREAM Reservoir Name UPPER DRY FORK RESERVOIR

Govt LotQtr SecSecTwpRgeCountySESW1623N24WSANDERS

Diversion to Reservoir: DIVERSION # 2

Dam Height:40.00 FEETSurface Area:320.00 ACRES

Current Capacity: 2,800.00 ACRE-FEET

Reservoir: ON STREAM Reservoir Name HUBBART RESERVOIR

Govt LotQtr SecSecTwpRgeCountySENE1825N24WFLATHEAD

Diversion to Reservoir: DIVERSION # 39

Dam Height:130.00 FEETSurface Area:1,450.00 ACRESCurrent Capacity:12,000.00 ACRE-FEET

SEE THE ATTACHED RESERVOIR DIAGRAMS.

Period of Use: JANUARY 1 to DECEMBER 31

Place of Use:

<u>ID</u>	Acres	Govt Lot	Qtr Sec	<u>Sec</u>	Twp	Rge	County
1				3	22N	24W	SANDERS
2				4	22N	24W	SANDERS
3				16	23N	24W	SANDERS
4				17	23N	24W	SANDERS
5				33	23N	24W	SANDERS
6				34	23N	24W	SANDERS
7				5	25N	24W	FLATHEAD
8				6	25N	24W	FLATHEAD
9				7	25N	24W	FLATHEAD
10				8	25N	24W	FLATHEAD
11				18	25N	24W	FLATHEAD
12				31	26N	24W	FLATHEAD
13				32	26N	24W	FLATHEAD

Remarks:

THE WATER RIGHTS FOLLOWING THIS STATEMENT ARE ASSOCIATED WHICH MEANS THE RIGHTS SHARE THE SAME POINT OF DIVERSION AND RESERVOIR.

30052927 30052930

THE MAP DATA SOURCE FOR PLACE OF USE AND POINT OF DIVERSION FOR THIS WATER RIGHT ARE CONTAINED IN A GIS DATABASE FILE ENTITLED "CSKT-MT WATER RIGHTS COMPACT." THIS FILE MAY BE DOWNLOADED FROM THE MONTANA STATE LIBRARY (NRIS.MT.GOV) OR OBTAINED IN HARDCOPY FORM FROM THE OFFICE OF THE ENGINEER OF THE FLATHEAD RESERVATION WATER MANAGEMENT BOARD.

THE EXERCISE OF THIS WATER RIGHT IS SUBJECT TO THE TERMS AND CONDITIONS OF THE WATER RIGHTS COMPACT ENTERED INTO BY THE CONFEDERATED SALISH AND KOOTENAI TRIBES, THE STATE OF MONTANA, AND THE UNITED STATES OF AMERICA.

THE MINIMUM POOL LEVEL FOR UPPER DRY FORK RESERVOIR SHALL BE MAINTAINED AT 2,915 FEET ELEVATION, EQUALING 413 ACRE-FEET OF STORAGE.

SEE 30052927 MAP EXHIBIT(S) 1 THROUGH 5.

THE MAXIMUM CONSUMPTIVE VOLUME FOR THIS WATER RIGHT SHALL BE LIMITED TO THE MAXIMUM ANNUAL VOLUME LOST TO EVAPORATION FROM THE TOTAL RESERVOIR SURFACE AREAS .

THE FOLLOWING ADMINISTRATIVE AREA, AS DEFINED IN APPENDIX 3.2 TO THE COMPACT, IS PERTINENT TO THIS WATER RIGHT: LITTLE BITTERROOT RIVER, ALDER DIVERSION.

THE MINIMUM POOL LEVEL FOR LOWER DRY FORK RESERVOIR SHALL BE MAINTAINED AT 2,842 FEET ELEVATION, EQUALING 636 ACRE-FEET OF STORAGE.

THE MINIMUM POOL LEVEL FOR HUBBART RESERVOIR SHALL BE MAINTAINED AT 27 FEET ELEVATION, EQUALING 3,150.4 ACRE-FEET OF STORAGE.

ELEVATIONS ARE IN FEET ABOVE MEAN SEA LEVEL AS DETERMINED BY REFERENCE TO A CERTAIN US GEOLOGICAL SURVEY BENCH MARK, ELEVATION 2,910.882 FEET, STAMPED "2,900 N", AS NOW LOCATED AND ESTABLISHED AT SOMERS, FLATHEAD COUNTY, OR TO SUCH OTHER BENCH MARKS AS MAY BE ESTABLISHED BY THE US GEOLOGICAL SURVEY HAVING THE SAME DATUM.

Category: FIIP RESERVOIR MINUMUM POOL

V1.2022_0309 APPENDIX 15 Page 1 of 11

STATE OF MONTANA DEPARTMENT OF NATURAL RESOURCES AND CONSERVATION

1424 9TH AVENUE P.O.BOX 201601 HELENA, MONTANA 59620-1601

GENERAL ABSTRACT

**** THIS IS AN INTERBASIN TRANSFER ****

THIS APPROPRIATION OF WATER TAKES WATER FROM THE FLATHEAD RIVER, BELOW AND INCLUDING FLATHEAD LAKE (BASINS 76L AND 76LJ) AND FROM TRIBUTARIES TO THE BLACKFOOT RIVER (BASIN 76F) AND USES THE WATER IN THE FLATHEAD RIVER, BELOW AND INCLUDING FLATHEAD LAKE (BASINS 76L AND 76LJ).

Water Right Number: 76L 30052929 COMPACT

Version: 1 -- ORIGINAL RIGHT

Version Status:

Owners: USA (DEPT OF INTERIOR BUREAU OF INDIAN AFF)

IN TRUST FOR CONFEDERATED SALISH & KOOTENAI

TRIBES

OF MONTANA

911 NE 11TH AVENUE PORTLAND, OR 97232-4169

ALL COMMUNICATION SHALL BE COPIED TO THE CSKT TRIBAL CHAIRMAN AS THE

BENEFICIAL OWNER AT PO BOX 278, PABLO, MT 59855-0278.

Priority Date: JULY 16, 1855 at 12:00 A.M.

Enforceable Priority Date: JULY 16, 1855 at 12:00 A.M.

Purpose (use): FISH AND WILDLIFE

Maximum Flow Rate:

THE MAXIMUM FLOW RATE IS SUBJECT TO ARTICLE IV.C THROUGH F OF THE

COMPACT.

Maximum Volume: 28,248.00 AC-FT Source Name: ASHLEY CREEK

Source Type: SURFACE WATER
Source Name: NORTH CROW CREEK
Source Type: SURFACE WATER

Source Name: PLACID CREEK, NORTH FORK

Source Type: SURFACE WATER

Source Name: MISSION CREEK

Source Type: SURFACE WATER

Source Name: MARSH CREEK

Source Type: SURFACE WATER

Source Name: ROCK CREEK

Source Type: SURFACE WATER

Source Name: JOCKO RIVER, MIDDLE FORK

Source Type: SURFACE WATER

Source Name: HELLROARING CREEK
Source Type: SURFACE WATER

COURVILLE CREEK
Source Type: SURFACE WATER

Source Name: SOUTH CROW CREEK

Source Type: SURFACE WATER
Source Name: MOLLMAN CREEK

Source Type: SURFACE WATER
Source Name: CROW CREEK

Source Type: SURFACE WATER

Source Name: S-14 CREEK

Source Type: SURFACE WATER

Source Name: MIKES CREEK

Source Type: SURFACE WATER

PROPOSED.V1.2015

Source Name: POST CREEK

Source Type: SURFACE WATER
Source Name: POISON OAK CREEK
Source Type: SURFACE WATER

Source Name: FALLS CREEK

Source Type: SURFACE WATER

Source Name: VALENTINE CREEK
Source Type: SURFACE WATER

Source Name: EAGLE PASS CREEK
Source Type: SURFACE WATER

Source Name: MIDDLE CROW CREEK
Source Type: SURFACE WATER

Source Name: BISSON CREEK

Source Type: SURFACE WATER

Source Name: POIRIER CREEK

Source Type: SURFACE WATER

Source Name: MUD CREEK

Source Type: SURFACE WATER

Source Name: FLATHEAD RIVER (IMPOUNDMENTS BEHIND KERR DAM)

Source Type: SURFACE WATER

Source Name: DRY CREEK

Source Type: SURFACE WATER

Source Name: GRIZZLY CREEK

Source Type: SURFACE WATER

Source Name: JOCKO RIVER, NORTH FORK

Source Type: SURFACE WATER

Source Name: LOST CREEK

Source Type: SURFACE WATER

Source Name: CENTIPEDE CREEK

Source Type: SURFACE WATER

Source Name: FLATHEAD RIVER

Source Type: SURFACE WATER

DRY CREEK IS A TRIBUTARY OF MISSION CREEK.

DRY CREEK, A TRIBUTARY OF ASHLEY CREEK, IS ALSO KNOWN AS NORTH

DRY CREEK.

ASHLEY CREEK IS A TRIBUTARY OF POST CREEK

ASHLEY CREEK, A TRIBUTARY OF MUD CREEK, IS ALSO KNOWN AS NORTH

ASHLEY CREEK.

WATER IMPOUNDED BY KERR DAM MAY BE DIVERTED PER ARTICLES #41 THROUGH #43 OF THE FERC LICENSE IN ORDER TO MEET THE MINIMUM POOL

REQUIREMENTS OF PABLO RESERVOIR.

Point of Diversion and Means of Diversion:

<u>ID</u> <u>Govt Lot</u> <u>Qtr Sec</u> <u>Sec</u> <u>Twp</u> <u>Rge</u> <u>County</u> 1 NWSE 29 17N 16W MISSOULA

Period of Diversion: APRIL 15 TO SEPTEMBER 15 Flow Rate: 120.00 CFS

Source Name: PLACID CREEK, NORTH FORK

Diversion Means: DIVERSION DAM

Diversion Type: PRIMARY
Ditch Name: PLACID CANAL

2 SWSW 20 17N 17W MISSOULA

Period of Diversion: MARCH 1 TO OCTOBER 15 Flow Rate: 150.00 CFS

Source Name: JOCKO RIVER, MIDDLE FORK

Diversion Means: DIVERSION DAM

Diversion Type: PRIMARY

Ditch Name: TABOR FEEDER CANAL

IDGovt LotQtr SecSecTwpRgeCounty32617N18WLAKE

Period of Diversion: JANUARY 1 TO DECEMBER 31

Source Name: DRY CREEK

Diversion Means: DAM **Diversion Type:** PRIMARY

Ditch Name: DRY CREEK LINING

4 SESE 15 17N 18W LAKE

Period of Diversion: MARCH 1 TO OCTOBER 15 Flow Rate: 450.00 CFS

Source Name: FALLS CREEK
Diversion Means: HEADGATE
Diversion Type: PRIMARY

Ditch Name: TABOR FEEDER CANAL

5 SWSW 15 17N 18W LAKE

Period of Diversion: MARCH 1 TO OCTOBER 15 Flow Rate: 450.00 CFS

Source Name: S-14 CREEK
Diversion Means: HEADGATE
Diversion Type: PRIMARY

Ditch Name: TABOR FEEDER CANAL

6 NWNW 16 17N 18W LAKE

Period of Diversion: MARCH 1 TO OCTOBER 15 Flow Rate: 450.00 CFS

Source Name: GRIZZLY CREEK

Diversion Means: DITCH **Diversion Type:** PRIMARY

Ditch Name: TABOR FEEDER CANAL

7 NWNE 24 17N 18W LAKE

Period of Diversion: MARCH 1 TO OCTOBER 15 Flow Rate: 420.00 CFS

Source Name: JOCKO RIVER, NORTH FORK

Diversion Means: DIVERSION DAM

Diversion Type: PRIMARY

Ditch Name: TABOR FEEDER CANAL

8 2 4 18N 19W LAKE

Period of Diversion: JANUARY 1 TO DECEMBER 31 Flow Rate: 300.00 CFS

Source Name: ASHLEY CREEK
Diversion Means: HEADGATE
Diversion Type: PRIMARY

Ditch Name: PABLO FEEDER CANAL

9 NWNW 10 18N 19W LAKE

Period of Diversion: JANUARY 1 TO DECEMBER 31 Flow Rate: 300.00 CFS

Source Name: DRY CREEK
Diversion Means: DITCH
Diversion Type: PRIMARY

Ditch Name: PABLO FEEDER CANAL

10 4 16 18N 19W LAKE

Period of Diversion: JANUARY 1 TO DECEMBER 31

Source Name: MISSION CREEK

Diversion Means: DAM **Diversion Type:** PRIMARY

11 4 16 18N 19W LAKE

Period of Diversion: JANUARY 1 TO DECEMBER 31 Flow Rate: 300.00 CFS

Source Name: MISSION CREEK

Diversion Means: OTHER **Diversion Type:** PRIMARY

Ditch Name: PABLO FEEDER CANAL

IDGovt LotQtr SecSecTwpRgeCounty12SWSE2118N19WLAKE

Period of Diversion: JANUARY 1 TO DECEMBER 31 Flow Rate: 255.00 CFS

Source Name: MIKES CREEK

Diversion Means: DITCH **Diversion Type:** PRIMARY

Ditch Name: PABLO FEEDER CANAL

13 SWSW 28 18N 19W LAKE

Period of Diversion: JANUARY 1 TO DECEMBER 31 Flow Rate: 255.00 CFS

Source Name: DRY CREEK
Diversion Means: OTHER
Diversion Type: PRIMARY

Ditch Name: PABLO FEEDER CANAL

14 SENE 4 19N 19W LAKE

Period of Diversion: JANUARY 1 TO DECEMBER 31 Flow Rate: 220.00 CFS

Source Name: POST CREEK
Diversion Means: DIVERSION DAM

Diversion Type: PRIMARY

Ditch Name: PABLO FEEDER CANAL

15 SWNE 5 19N 19W LAKE

Period of Diversion: JANUARY 1 TO DECEMBER 31 Flow Rate: 250.00 CFS

Source Name: POST CREEK
Diversion Means: DIVERSION DAM

Diversion Type: PRIMARY

Ditch Name: KICKING HORSE FEEDER CANAL

16 1 10 19N 19W LAKE

Period of Diversion: JANUARY 1 TO DECEMBER 31

Source Name: POST CREEK

Diversion Means: DAM **Diversion Type:** PRIMARY

17 NWSE 16 19N 19W LAKE

Period of Diversion: JANUARY 1 TO DECEMBER 31 Flow Rate: 300.00 CFS

Source Name: VALENTINE CREEK

Diversion Means: DITCH **Diversion Type:** PRIMARY

Ditch Name: PABLO FEEDER CANAL

18 SWNE 21 19N 19W LAKE

Period of Diversion: JANUARY 1 TO DECEMBER 31 Flow Rate: 300.00 CFS

Source Name: POISON OAK CREEK

Diversion Means: DITCH **Diversion Type:** PRIMARY

Ditch Name: PABLO FEEDER CANAL

19 NWSW 4 20N 19W LAKE

Period of Diversion: JANUARY 1 TO DECEMBER 31 Flow Rate: 270.00 CFS

Source Name: LOST CREEK
Diversion Means: DITCH
Diversion Type: PRIMARY

Ditch Name: PABLO FEEDER CANAL

20 NESW 16 20N 19W LAKE

Period of Diversion: JANUARY 1 TO DECEMBER 31 Flow Rate: 270.00 CFS

Source Name: SOUTH CROW CREEK

Diversion Means: OTHER **Diversion Type:** PRIMARY

Ditch Name: PABLO FEEDER CANAL

<u>ID</u> <u>Govt Lot</u> <u>Qtr Sec</u> <u>Sec</u> <u>Twp</u> <u>Rge</u> <u>County</u> 21 NENE 19 20N 19W LAKE

Period of Diversion: JANUARY 1 TO DECEMBER 31 Flow Rate: 275.00 CFS

Source Name: SOUTH CROW CREEK Diversion Means: DIVERSION DAM

Diversion Type: PRIMARY

Ditch Name: SOUTH CROW FEEDER CANAL

22 NWNE 28 20N 19W LAKE

Period of Diversion: JANUARY 1 TO DECEMBER 31 Flow Rate: 220.00 CFS

Source Name: MOLLMAN CREEK

Diversion Means: DITCH **Diversion Type:** PRIMARY

Ditch Name: PABLO FEEDER CANAL

23 SWSE 28 20N 19W LAKE

Period of Diversion: JANUARY 1 TO DECEMBER 31 Flow Rate: 220.00 CFS

Source Name: MARSH CREEK
Diversion Means: HEADGATE
Diversion Type: PRIMARY

Ditch Name: PABLO FEEDER CANAL

24 NWSE 31 20N 19W LAKE

Period of Diversion: JANUARY 1 TO DECEMBER 31 Flow Rate: 250.00 CFS

Source Name: MARSH CREEK

Diversion Means: DITCH **Diversion Type:** PRIMARY

Ditch Name: KICKING HORSE FEEDER CANAL

25 SESE 33 20N 19W LAKE

Period of Diversion: JANUARY 1 TO DECEMBER 31 Flow Rate: 220.00 CFS

Source Name: EAGLE PASS CREEK

Diversion Means: DITCH **Diversion Type:** PRIMARY

Ditch Name: PABLO FEEDER CANAL

26 NESE 16 20N 20W LAKE

Period of Diversion: JANUARY 1 TO DECEMBER 31 Flow Rate: 22.00 CFS

Source Name: CROW CREEK

Diversion Means: OTHER **Diversion Type:** PRIMARY

Ditch Name: CROW PUMP CANAL

27 NWNW 34 20N 20W LAKE

Period of Diversion: JANUARY 1 TO DECEMBER 31

Source Name:

Diversion Means: DAM

Diversion Type: SECONDARY

28 36 20N 20W LAKE

Period of Diversion: JANUARY 1 TO DECEMBER 31

Source Name:

Diversion Means: DAM

Diversion Type: SECONDARY

Ditch Name: NINEPIPE FEEDER CANAL

29 11 20N 21W LAKE

Period of Diversion: JANUARY 1 TO DECEMBER 31

Source Name: CROW CREEK

Diversion Means: DAM **Diversion Type:** PRIMARY

Category: FIIP RESERVOIR MINUMUM POOL

V1.2022_0309 APPENDIX 15 Page 6 of 11

IDGovt LotQtr SecSecTwpRgeCounty30NESE2021N19WLAKE

Period of Diversion: JANUARY 1 TO DECEMBER 31 Flow Rate: 470.00 CFS

Source Name: ROCK CREEK

Diversion Means: DITCH **Diversion Type:** PRIMARY

Ditch Name: PABLO FEEDER CANAL

31 NWNW 28 21N 19W LAKE

Period of Diversion: JANUARY 1 TO DECEMBER 31 Flow Rate: 470.00 CFS

Source Name: NORTH CROW CREEK
Diversion Means: DIVERSION DAM

Diversion Type: PRIMARY

Ditch Name: PABLO FEEDER CANAL

32 NENW 33 21N 19W LAKE

Period of Diversion: JANUARY 1 TO DECEMBER 31 Flow Rate: 270.00 CFS

Source Name: MIDDLE CROW CREEK

Diversion Means: HEADGATE **Diversion Type:** PRIMARY

Ditch Name: PABLO FEEDER CANAL

33 4 4 22N 19W LAKE

Period of Diversion: APRIL 15 TO SEPTEMBER 15 Flow Rate: 15.00 CFS

Source Name: HELLROARING CREEK

Diversion Means: HEADGATE **Diversion Type:** PRIMARY

Ditch Name: TWIN FEEDER CANAL

34 NWNW 9 22N 19W LAKE

Period of Diversion: APRIL 15 TO SEPTEMBER 15 Flow Rate: 15.00 CFS

Source Name: CENTIPEDE CREEK

Diversion Means: DITCH **Diversion Type:** PRIMARY

Ditch Name: TWIN FEEDER CANAL

35 NENW 16 22N 19W LAKE

Period of Diversion: APRIL 15 TO SEPTEMBER 15 Flow Rate: 8.00 CFS

Source Name: BISSON CREEK **Diversion Means:** DIVERSION DAM

Diversion Type: PRIMARY

Ditch Name: LOWER TWIN FEEDER CANAL

36 18 22N 19W LAKE

Period of Diversion: APRIL 15 TO SEPTEMBER 15 Flow Rate: 15.00 CFS

Source Name:

Diversion Means: DAM

Diversion Type: SECONDARY

37 SENW 28 22N 19W LAKE

Period of Diversion: JANUARY 1 TO DECEMBER 31 Flow Rate: 400.00 CFS

Source Name: POIRIER CREEK

Diversion Means: DITCH **Diversion Type:** PRIMARY

Ditch Name: PABLO FEEDER CANAL

38 NWSW 28 22N 19W LAKE

Period of Diversion: JANUARY 1 TO DECEMBER 31 Flow Rate: 400.00 CFS

Source Name: ASHLEY CREEK

Diversion Means: DITCH **Diversion Type:** PRIMARY

Ditch Name: PABLO FEEDER CANAL

V1.2022_0309 Category: FIIP RESERVOIR MINUMUM POOL **APPENDIX 15** Page 7 of 11

<u>ID</u> Govt Lot Qtr Sec <u>Sec</u> <u>Twp</u> Rge County 39 SESE 32 22N 19W LAKE

Period of Diversion: JANUARY 1 TO DECEMBER 31 470.00 CFS Flow Rate:

Source Name: COURVILLE CREEK

Diversion Means: DITCH **Diversion Type: PRIMARY**

PABLO FEEDER CANAL **Ditch Name:**

40 NWNW 33 22N 19W LAKE

Period of Diversion: JANUARY 1 TO DECEMBER 31 400.00 CFS Flow Rate:

Source Name: MUD CREEK **Diversion Means: OTHER Diversion Type:** PRIMARY

Ditch Name: PABLO FEEDER CANAL

41 17 22N 20W LAKE

Flow Rate: 210.00 CFS Period of Diversion: JANUARY 1 TO DECEMBER 31

Source Name: FLATHEAD RIVER

Diversion Means: OTHER Diversion Type: PRIMARY

Ditch Name: FLATHEAD PUMP CANAL

42 27 22N 20W LAKE SWNE

Period of Diversion: JANUARY 1 TO DECEMBER 31 Flow Rate: 340.00 CFS

Source Name:

Diversion Means: DAM

Diversion Type: SECONDARY

43 22N 21W LAKE 12

Period of Diversion: JANUARY 1 TO DECEMBER 31

Source Name: FLATHEAD RIVER (IMPOUNDMENTS BEHIND KERR DAM)

Diversion Means: DAM **Diversion Type: PRIMARY**

WATER DIVERTED AT #1 (NORTH FORK PLACID) IS CONVEYED THROUGH PLACID CANAL TO JOCKO RIVER, MIDDLE FORK WHICH IS USED AS A NATURAL CARRIER TO DIVERSION #2 (TABOR FEEDER). WATER DIVERTED AT #2 (MIDDLE FORK JOCKO), #7 (N FORK JOCKO), #4 (FALLS CR), #5 (S-14 CR), AND #6 (GRIZZLY CR) IS CONVEYED THROUGH TABOR FEEDER CANAL TO THE PLACE OF USE AT DIVERSION #3 (TABOR RESERVOIR) AND DRY CREEK (LINING) WHICH IS USED AS A NATURAL CARRIER TO DIVERSION #13 (PABLO FEEDER). WATER FROM DRY CREEK IS IMPOUNDED IN THE PLACE OF USE AT DIVERSION #3 (TABOR RESERVOIR). WATER DIVERTED AT #13 (DRY CR), #12 (MIKES CR), #11 (MISSION CR), #9 (N DRY CR), #8 (ASHLEY CR), #18 (POISON OAK CR), AND #17 (VALENTINE CR) IS CONVEYED THROUGH PABLO FEEDER CANAL TO DIVERSION #14 (PABLO FEEDER AT POST CR) AND POST CREEK WHICH IS USED AS A NATURAL CARRIER TO DIVERSION #15 (KICKING HORSE FEEDER).

WATER FROM MISSION CREEK IS IMPOUNDED IN THE PLACE OF USE AT DIVERSION #10 (MISSION RESERVOIR). WATER FROM POST CREEK IS IMPOUNDED IN THE PLACE OF USE AT DIVERSION #16 (MCDONALD RESERVOIR). WATER DIVERTED AT #15 (POST CR) AND #24 (MARSH CR) IS CONVEYED THROUGH KICKING HORSE FEEDER CANAL TO THE PLACE OF USE AT DIVERSION #28 (KICKING HORSE RESERVOIR) AND THROUGH NINEPIPE FEEDER TO THE PLACE OF USE AT DIVERSION #27 (NINEPIPE RESERVOIR). WATER DIVERTED AT #14 (POST CR), #25 (EAGLE PASS CR), #23 (MARSH CR) AND #22 (MOLLMAN CR) IS CONVEYED THROUGH PABLO FEEDER CANAL TO DIVERSION #20 (PABLO FEEDER AT S CROW CR) AND TO SOUTH CROW CREEK (CROW CREEK) WHICH IS USED AS A NATURAL CARRIER TO DIVERSIONS #21 (S CROW FEEDER) AND #26 (CROW PUMP) AND THE PLACE OF USE AT DIVERSION #29 (LOWER CROW RESERVOIR).

ID Govt Lot Qtr Sec Sec Twp Rge County

WATER DIVERTED AT #21 (S CROW CR) IS CONVEYED THROUGH SOUTH CROW FEEDER CANAL TO THE PLACE OF USE AT DIVERSION #28 (KICKING HORSE RESERVOIR) AND THROUGH NINEPIPE FEEDER CANAL TO THE PLACE OF USE AT DIVERSION #27 (NINEPIPE RESERVOIR). WATER DIVERTED AT #26 (CROW CR) IS CONVEYED THROUGH CROW PUMP CANAL AND POST A CANAL TO THE PLACE OF USE AT DIVERSION #27 (NINEPIPE RESERVOIR). WATER IN CROW CREEK IS IMPOUNDED IN THE PLACE OF USE AT DIVERSION #29 (LOWER CROW RESERVOIR). WATER DIVERTED AT #20 (S CROW CR), #19 (LOST CR), #32 (MIDDLE CROW CR), #31 (N CROW CR), #30 (ROCK CR), #39 (COURVILLE CR), #40 (MUD CR), #38 (N ASHLEY CR), AND #37 (POIRIER CR) IS CONVEYED THROUGH PABLO FEEDER CANAL TO THE PLACE OF USE AT DIVERSION #42 (PABLO RESERVOIR). WATER IN FLATHEAD RIVER OR IMPOUNDED AT DIVERSION #43 (KERR DAM) IS DIVERTED AT #41 (FLATHEAD PUMPS) AND CONVEYED THROUGH FLATHEAD PUMP CANAL AND PABLO FEEDER CANAL TO THE PLACE OF USE AT DIVERSION #42 (PABLO RESERVOIR).

WATER DIVERTED AT #35 (BISSON CR) IS CONVEYED THROUGH LOWER TWIN FEEDER CANAL TO THE PLACE OF USE AT DIVERSION #36 (TURTLE RESERVOIR). WATER DIVERTED AT #33 (HELLROARING CR) AND #34 (CENTIPEDE CR) IS CONVEYED THROUGH TWIN FEEDER CANAL TO THE PLACE OF USE AT DIVERSION #36 (TURTLE RESERVOIR).

THE MEANS OF DIVERSION FOR #13, #11, #20, AND #40 IS HEADWORKS.

THE MEANS OF DIVERSION FOR #26 IS DIVERSION DAM WITH PUMPING PLANT.

THE MEANS OF DIVERSION FOR #41 IS PUMPING PLANT AND PENSTOCK.

SECONDARY POINT OF DIVERSION WATER SOURCES ARE A MIX OF RELEASES FROM THE PRIMARY POINTS OF DIVERSION.

TABOR RESERVOIR IS ALSO SUPPLIED BY DIVERSION(S) #1 (N FK PLACID CR), #2 (TABOR FEEDER AT MDL FK JOCKO R), #7 (TABOR FEEDER AT N FK JOCKO R), #4 (TABOR FEEDER AT FALLS CR), #5 (TABOR FEEDER AT S-14 CR), AND #6 (TABOR FEEDER AT GRIZZLY CR).

KICKING HORSE RESERVOIR IS ALSO SUPPLIED BY DIVERSION(S) #1 (N FK PLACID CR), #2 (TABOR FEEDER AT MDL FK JOCKO R), #7 (TABOR FEEDER AT N FK JOCKO R), #4, TABOR FEEDER AT FALLS CR), #5 (TABOR FEEDER AT S-14 CR), #6 (TABOR FEEDER AT GRIZZLY CR), #13 (PABLO FEEDER AT DRY CR), #12 (PABLO FEEDER AT MIKES CR), #11 (PABLO FEEDER AT MISSION CR), 9 (PABLO FEEDER AT N DRY CR), #8 (PABLO FEEDER AT ASHLEY CR), #18 (PABLO FEEDER AT POISON OAK CR), #17 (PABLO FEEDER AT VALENTINE CR), #15 (KICKING HORSE FEEDER AT POST CR), #25 (PABLO FEEDER AT EAGLE PASS CR), AND #24 (KICKING HORSE FEEDER AT MARSH CR).

WATER IN KICKING HORSE RESERVOIR IS IMPOUNDED AT DIVERSION #28.

NINEPIPE RESERVOIR IS ALSO SUPPLIED BY DIVERSION(S) #1 (N FK PLACID CR), #2 (TABOR FEEDER AT MDL FK JOCKO R), #7 (TABOR FEEDER AT N FK JOCKO R), #4 (TABOR FEEDER AT FALLS CR), #5 (TABOR FEEDER AT S-14 CR), #6 (TABOR FEEDER AT GRIZZLY CR), #13 (PABLO FEEDER AT DRY CR), #12 (PABLO FEEDER AT MIKES CR), #11 (PABLO FEEDER AT MISSION CR), #9 (PABLO FEEDER AT N DRY CR), #8 (PABLO FEEDER AT ASHLEY CR), #18 (PABLO FEEDER AT POISON OAK CR), #17 (PABLO FEEDER AT VALENTINE CR), #15 (KICKING HORSE FEEDER AT POST CR), #25 (PABLO FEEDER AT EAGLE PASS CR), #24 (KICKING HORSE FEEDER AT MARSH CR), AND #21 (S CROW FEEDER AT S CROW CR).

WATER IN NINEPIPE RESERVOIR IS IMPOUNDED AT DIVERSION #27.

LOWER CROW RESERVOIR IS ALSO SUPPLIED BY DIVERSION(S) #1 (N FK PLACID CR), #2 (TABOR FEEDER AT MDL FK JOCKO R), #7 (TABOR FEEDER AT N FK JOCKO R), #4 (TABOR FEEDER AT FALLS CR), #5 (TABOR FEEDER AT S-14 CR), #6 (TABOR FEEDER AT GRIZZLY CR), #13 (PABLO FEEDER AT DRY CR), #12 (PABLO FEEDER AT MIKES CR), #11 (PABLO FEEDER AT MISSION CR), #9 (PABLO FEEDER AT N DRY CR), #8 (PABLO FEEDER AT ASHLEY CR), #18 (PABLO FEEDER AT POISON OAK CR), #17 (PABLO FEEDER AT VALENTINE CR), #14 (PABLO FEEDER AT POST CR), #25 (PABLO FEEDER AT EAGLE PASS CR), #23 (PABLO FEEDER AT MARSH CR), AND #22 (PABLO FEEDER AT MOLLMAN CR).

Category: FIIP RESERVOIR MINUMUM POOL

V1.2022_0309 APPENDIX 15

Page 9 of 11

ID Govt Lot Qtr Sec Sec Twp Rge County

PABLO RESERVOIR IS ALSO SUPPLIED BY DIVERSIONS #1 (N FK PLACID CR), #2 (TABOR FEEDER AT MDL FK JOCKO R), #7 (TABOR FEEDER AT N FK JOCKO R), #4 (TABOR FEEDER AT FALLS CR), #5 (TABOR FEEDER AT S-14 CR), #6 (TABOR FEEDER AT GRIZZLY CR), #13 (PABLO FEEDER AT DRY CR), #12 (PABLO FEEDER AT MIKES CR), #11 (PABLO FEEDER AT MISSION CR), #9 (PABLO FEEDER AT N DRY CR), #8 (PABLO FEEDER AT ASHLEY CR), #18 (PABLO FEEDER AT POISON OAK CR), #17 (PABLO FEEDER AT VALENTINE CR), #14 (PABLO FEEDER AT MARSH CR), #25 (PABLO FEEDER AT EAGLE PASS CR), #23 (PABLO FEEDER AT MARSH CR), #22 (PABLO FEEDER AT MOLLMAN CR), #20 (PABLO FEEDER AT MDL CROW CR), #31 (PABLO FEEDER AT N CROW CR), #32 (PABLO FEEDER AT MDL CROW CR), #31 (PABLO FEEDER AT COURVILLE CR), #30 (PABLO FEEDER AT MUD CR), #38 (PABLO FEEDER AT N ASHLEY CR), #37 (PABLO FEEDER AT POIRIER CR), AND #43 (KERR DAM).

WATER IN PABLO RESERVOIR IS IMPOUNDED AT DIVERSION #42.

TURTLE RESERVOIR IS ALSO SUPPLIED BY DIVERSIONS #33 (TWIN FEEDER AT

HELLROARING CR) AND #35 (LWR TWIN FEEDER AT BISSON CR).

WATER IN TURTLE RESERVOIR IS IMPOUNDED AT DIVERSION #36.

Reservoir: ON STREAM Reservoir Name TABOR (ST. MARY'S) RESERVOIR

Diversion to Reservoir: DIVERSION #3

Dam Height: 53.00 FEET Surface Area: 285.00 ACRES

Current Capacity: 23,200.00 ACRE-FEET

Reservoir: ON STREAM Reservoir Name MISSION RESERVOIR

 Govt Lot
 Qtr Sec
 Sec
 Twp
 Rge
 County

 4
 16
 18N
 19W
 LAKE

Diversion to Reservoir: DIVERSION # 10

Dam Height:83.00 FEETSurface Area:290.00 ACRESCurrent Capacity:7,250.00 ACRE-FEET

Reservoir: ON STREAM Reservoir Name MCDONALD RESERVOIR

Diversion to Reservoir: DIVERSION # 16

Dam Height:48.00 FEETSurface Area:200.00 ACRES

Current Capacity: 8,200.00 ACRE-FEET

Reservoir: OFF STREAM Reservoir Name KICKING HORSE RESERVOIR

Govt Lot Qtr Sec Sec Twp Rge County
NENE 19 20N 19W LAKE

Diversion to Reservoir: DIVERSION # 21

Dam Height:29.00 FEETSurface Area:800.00 ACRESCurrent Capacity:8,400.00 ACRE-FEET

Reservoir: OFF STREAM Reservoir Name NINEPIPE RESERVOIR

Govt LotQtr SecSecTwpRgeCountyNESE1620N20WLAKE

Diversion to Reservoir: DIVERSION # 26

Dam Height:38.00 FEETSurface Area:1,550.00 ACRESCurrent Capacity:15,000.00 ACRE-FEET

Reservoir: ON STREAM Reservoir Name LOWER CROW RESERVOIR

Govt Lot Qtr Sec Sec Twp Rge County 11 20N 21W LAKE

Diversion to Reservoir: DIVERSION # 29

Dam Height:99.00 FEETSurface Area:345.00 ACRESCurrent Capacity:1,035.00 ACRE-FEET

76L 30052929 Category: FIIP RESERVOIR MINUMUM POOL

V1.2022_0309 **APPENDIX 15** Page 10 of 11

OFF STREAM Reservoir Name TURTLE (TWIN) RESERVOIR Reservoir:

Qtr SecSecTwpRgeCountyNWNW922N19WLAKE **Govt Lot** NWNW

Diversion to Reservoir: DIVERSION # 34

20.00 FEET Dam Height: **Surface Area:** 65.00 ACRES

Current Capacity: 1,900.00 ACRE-FEET

Reservoir: OFF STREAM Reservoir Name PABLO RESERVOIR

Qtr Sec Sec Twp Rge County Govt Lot 22N 20W LAKE 17

Diversion to Reservoir: DIVERSION #41

Dam Height: 43.00 FEET **Surface Area:** 205.00 ACRES

Current Capacity: 32,800.00 ACRE-FEET

SEE THE ATTACHED RESERVOIR DIAGRAMS.

Period of Use: JANUARY 1 to DECEMBER 31

Place of Use:

<u>ID</u>	Acres	Govt Lot	Qtr Sec	Sec	Twp	Rge	County
1				4	17N	18W	LAKE
2				5	17N	18W	LAKE
3				6	17N	18W	LAKE
4				14	18N	19W	LAKE
5				15	18N	19W	LAKE
6				16	18N	19W	LAKE
7				10	19N	19W	LAKE
8				11	19N	19W	LAKE
9				12	19N	19W	LAKE
10				1	19N	20W	LAKE
11				2	19N	20W	LAKE
12				3	19N	20W	LAKE
13				11	19N	20W	LAKE
14				19	20N	19W	LAKE
15				30	20N	19W	LAKE
16				31	20N	19W	LAKE
17				7	20N	20W	LAKE
18				18	20N	20W	LAKE
19				25	20N	20W	LAKE
20				34	20N	20W	LAKE
21				35	20N	20W	LAKE
22				36	20N	20W	LAKE
23				11	20N	21W	LAKE
24				12	20N	21W	LAKE
25				13	20N	21W	LAKE
26				18	22N	19W	LAKE
27				20	22N	20W	LAKE
28				21	22N	20W	LAKE
29				22	22N	20W	LAKE
30				26	22N	20W	LAKE
31				27	22N	20W	LAKE
32				28	22N	20W	LAKE
33				29	22N	20W	LAKE
34				32	22N	20W	LAKE
35				33	22N	20W	LAKE
36				34	22N	20W	LAKE

Remarks:

THE WATER RIGHTS FOLLOWING THIS STATEMENT ARE ASSOCIATED WHICH MEANS THE RIGHTS SHARE THE SAME RESERVOIR.

30052929 30052932

THE WATER RIGHTS FOLLOWING THIS STATEMENT ARE ASSOCIATED WHICH MEANS THE RIGHTS SHARE THE SAME POINT OF DIVERSION.

30052929 30052931 30052932

Remarks:

THE MAP DATA SOURCE FOR PLACE OF USE AND POINT OF DIVERSION FOR THIS WATER RIGHT ARE CONTAINED IN A GIS DATABASE FILE ENTITLED "CSKT-MT WATER RIGHTS COMPACT." THIS FILE MAY BE DOWNLOADED FROM THE MONTANA STATE LIBRARY (NRIS.MT.GOV) OR OBTAINED IN HARDCOPY FORM FROM THE OFFICE OF THE ENGINEER OF THE FLATHEAD RESERVATION WATER MANAGEMENT BOARD

THE MINIMUM POOL LEVEL FOR NINEPIPE RESERVOIR SHALL BE MAINTAINED AT 2,998 FEET ELEVATION, EQUALING 1,905 ACRE-FEET OF STORAGE.

THE MINIMUM POOL LEVEL FOR PABLO RESERVOIR SHALL BE MAINTAINED AT 3,188 FEET ELEVATION, EQUALING 1,425 ACRE-FEET OF STORAGE.

THE MAXIMUM CONSUMPTIVE VOLUME FOR THIS WATER RIGHT SHALL BE LIMITED TO THE MAXIMUM ANNUAL VOLUME LOST TO EVAPORATION FROM THE TOTAL RESERVOIR SURFACE AREAS .

THE FOLLOWING ADMINISTRATIVE AREAS, AS DEFINED IN APPENDIX 3.2 TO THE COMPACT, ARE PERTINENT TO THIS WATER RIGHT: PLACID CANAL, TABOR FEEDER CANAL, PABLO FEEDER CANAL, UPPER MISSION CREEK, UPPER CROW CREEK, HELLROARING / CENTIPEDE / BISSON CREEKS, FLATHEAD RIVER PUMPING PLANT.

SEE 30052929 MAP EXHIBIT(S) 1 THROUGH 19.

THE EXERCISE OF THIS WATER RIGHT IS SUBJECT TO THE TERMS AND CONDITIONS OF THE WATER RIGHTS COMPACT ENTERED INTO BY THE CONFEDERATED SALISH AND KOOTENAI TRIBES, THE STATE OF MONTANA, AND THE UNITED STATES OF AMERICA.

THE MINIMUM POOL LEVEL FOR MCDONALD RESERVOIR SHALL BE MAINTAINED AT 3,549 FEET ELEVATION, EQUALING 385 ACRE-FEET OF STORAGE.

THE MINIMUM POOL LEVEL FOR TABOR (ST. MARY'S) RESERVOIR SHALL BE MAINTAINED ACCORDING TO THE FOLLOWING SCHEDULE:

FROM NOVEMBER 15 UP TO AUGUST 1, THE MINIMUM POOL LEVEL SHALL BE MAINTAINED AT 4,006 FEET ELEVATION, EQUALING 18,162 ACRE-FEET OF STORAGE. THIS ANNUAL TARGET IS REQUIRED TO BE MET ONE YEAR OUT OF FOUR.

FROM AUGUST 1 UP TO AUGUST 15, THE MINIMUM POOL LEVEL SHALL BE MAINTAINED AT 3,980 FEET ELEVATION, EQUALING 12,119 ACRE-FEET OF STORAGE. THIS ANNUAL TARGET IS REQUIRED TO BE MET THREE YEARS OUT OF FOUR.

FROM AUGUST 15 UP TO NOVEMBER 15, THE MINIMUM POOL LEVEL SHALL BE MAINTAINED AT 3,927 FEET ELEVATION, EQUALING 2,416 ACRE-FEET OF STORAGE. THIS ANNUAL TARGET IS REQUIRED TO BE MET EVERY YEAR.

THE MINIMUM POOL LEVEL FOR KICKING HORSE RESERVOIR SHALL BE MAINTAINED AT 3,049 FEET ELEVATION, EQUALING 1,230 ACRE-FEET OF STORAGE.

THE MINIMUM POOL LEVEL FOR MISSION RESERVOIR SHALL BE MAINTAINED AT 3,379 FEET ELEVATION. EQUALING 1.006 ACRE-FEET OF STORAGE.

THE MINIMUM POOL LEVEL FOR LOWER CROW RESERVOIR SHALL BE MAINTAINED AT 2,839 FEET ELEVATION, EQUALING 2,039 ACRE-FEET OF STORAGE.

THE MINIMUM POOL LEVEL FOR TURTLE (TWIN) RESERVOIR SHALL BE MAINTAINED AT 3,068 FEET ELEVATION, EQUALING 96 ACRE-FEET OF STORAGE.

ELEVATIONS ARE IN FEET ABOVE MEAN SEA LEVEL AS DETERMINED BY REFERENCE TO A CERTAIN US GEOLOGICAL SURVEY BENCH MARK, ELEVATION 2,910.882 FEET, STAMPED "2,900 N", AS NOW LOCATED AND ESTABLISHED AT SOMERS, FLATHEAD COUNTY, OR TO SUCH OTHER BENCH MARKS AS MAY BE ESTABLISHED BY THE US GEOLOGICAL SURVEY HAVING THE SAME DATUM.

Compact Appendix 16: Wetlands Abstracts

STATE OF MONTANA DEPARTMENT OF NATURAL RESOURCES AND CONSERVATION

1424 9TH AVENUE P.O.BOX 201601 HELENA, MONTANA 59620-1601

GENERAL ABSTRACT

Water Right Number: 76L 30052661 COMPACT

Version: 1 -- ORIGINAL RIGHT

Version Status:

USA (DEPT OF INTERIOR BUREAU OF INDIAN AFF) **Owners:**

IN TRUST FOR CONFEDERATED SALISH & KOOTENAL

TRIBES

OF MONTANA

911 NE 11TH AVENUE PORTLAND, OR 97232-4169

ALL COMMUNICATION SHALL BE COPIED TO THE CSKT TRIBAL CHAIRMAN AS THE

BENEFICIAL OWNER AT PO BOX 278, PABLO, MT 59855-0278.

Priority Date: TIME IMMEMORIAL

Purpose (use): **WETLAND**

Maximum Flow Rate:

NO FLOW RATE IS DEFINED FOR THIS INWETLAND WATER RIGHT.

Maximum Volume:

THIS WATER RIGHT IS FOR ALL NATURALLY OCCURRING SURFACE AND

GROUNDWATER FOR THESE WETLANDS.

Maximum Acres: 274.43

Source Name: WETLAND

> ALL NATURALLY OCCURING WATER **Source Type:**

> > THE SOURCE IS WETLANDS TRIBUTARY TO CAMAS CREEK.

Point of Diversion and Means of Diversion:

<u>ID</u> **Govt Lot** Qtr Sec <u>Sec</u> **Twp** Rge County **SANDERS**

Period of Diversion: JANUARY 1 TO DECEMBER 31

Diversion Means: INWETLAND **Diversion Type: PRIMARY**

THE POINT OF DIVERSION IS THE SAME AS THE PLACE OF USE.

Period of Use: JANUARY 1 to DECEMBER 31

Place of Use: ID

<u>ID</u>	Acres	Govt Lot	Qtr Sec	<u>Sec</u>	Twp	Rge	County
1				8	19N	23W	SANDERS
2				18	19N	23W	SANDERS
3				19	19N	23W	SANDERS
4				20	19N	23W	SANDERS
5				30	19N	23W	SANDERS
6				31	19N	23W	SANDERS
7				4	19N	24W	SANDERS
8				9	19N	24W	SANDERS
9				10	19N	24W	SANDERS
10				15	19N	24W	SANDERS
11				24	19N	24W	SANDERS
12				25	19N	24W	SANDERS
13				19	20N	23W	SANDERS
14				29	20N	23W	SANDERS
15				4	20N	24W	SANDERS
16				7	20N	24W	SANDERS
17				19	20N	24W	SANDERS
18				20	20N	24W	SANDERS
19				22	20N	24W	SANDERS
20				23	20N	24W	SANDERS
21				26	20N	24W	SANDERS
22				27	20N	24W	SANDERS
23				29	20N	24W	SANDERS
24				32	20N	24W	SANDERS
25				35	20N	24W	SANDERS
26				1	20N	25W	SANDERS
27				2	20N	25W	SANDERS
ROPOSED.V1.2	015						

PROPOSED.V1.2015

Place of Use:

<u>ID</u>	Acres Govt	Lot Qtr Sec	<u>Sec</u>	Twp	Rge	County
28			3	20N	25W	SANDERS
29			4	20N	25W	SANDERS
30			12	20N	25W	SANDERS
31			28	21N	24W	SANDERS
32			29	21N	24W	SANDERS
33			31	21N	24W	SANDERS
34			32	21N	24W	SANDERS
35			33	21N	24W	SANDERS
36			34	21N	24W	SANDERS
37			35	21N	25W	SANDERS
38			36	21N	25W	SANDERS

Remarks:

THE MAP DATA SOURCE FOR PLACE OF USE AND POINT OF DIVERSION FOR THIS WATER RIGHT ARE CONTAINED IN A GIS DATABASE FILE ENTITLED "CSKT-MT WATER RIGHTS COMPACT." THIS FILE MAY BE DOWNLOADED FROM THE MONTANA STATE LIBRARY (NRIS.MT.GOV) OR OBTAINED IN HARDCOPY FORM FROM THE OFFICE OF THE ENGINEER OF THE FLATHEAD RESERVATION WATER MANAGEMENT BOARD.

THIS WATER RIGHT CANNOT BE EXERCISED TO MAKE A CALL ON ANY WATER RIGHT THAT WAS IN EXISTENCE AS OF THE EFFECTIVE DATE OF THE WATER RIGHTS COMPACT AMONG THE CONFEDERATED SALISH AND KOOTENAI TRIBES, THE STATE OF MONTANA AND THE UNITED STATES OF AMERICA THAT IS OPERATING WITHIN THE LAWFUL PARAMETERS OF THAT WATER RIGHT.

THE PLACES OF USE AND POINTS OF DIVERSION FOR THIS WATER RIGHT ARE NATURAL WETLANDS WHOSE PERIMETERS ARE DEMARCATED ON THE MAP(S) ASSOCIATED WITH THIS WATER RIGHT.

SEE 30052661 MAP EXHIBIT(S) 1 THROUGH 8.

THIS WATER RIGHT HAS NO ARTIFICIAL MEANS OF DIVERSION OR CONTROL OF WATER THAT CAN BE USED TO CONTROL, MANIPULATE OR OTHERWISE AFFECT THE WATER SUPPLY, WETTED BOUNDARY PERIMETER, OR DURATION OF WATER INUNDATION OF THE WETLANDS.

THE EXERCISE OF THIS WATER RIGHT CANNOT EXTEND TO REQUIRING THE USE OF ANY OTHER WATER RIGHT SO AS TO MAKE WATER AVAILABLE TO SATISFY THIS WATER RIGHT.

THE EXERCISE OF THIS WATER RIGHT IS SUBJECT TO THE TERMS AND CONDITIONS OF THE WATER RIGHTS COMPACT ENTERED INTO BY THE CONFEDERATED SALISH AND KOOTENAI TRIBES, THE STATE OF MONTANA, AND THE UNITED STATES OF AMERICA.

STATE OF MONTANA DEPARTMENT OF NATURAL RESOURCES AND CONSERVATION

1424 9TH AVENUE P.O.BOX 201601 HELENA, MONTANA 59620-1601

GENERAL ABSTRACT

Water Right Number: 76L 30052662 COMPACT

Version: 1 -- ORIGINAL RIGHT

Version Status:

USA (DEPT OF INTERIOR BUREAU OF INDIAN AFF) **Owners:**

IN TRUST FOR CONFEDERATED SALISH & KOOTENAL

TRIBES

OF MONTANA

911 NE 11TH AVENUE PORTLAND, OR 97232-4169

ALL COMMUNICATION SHALL BE COPIED TO THE CSKT TRIBAL CHAIRMAN AS THE

BENEFICIAL OWNER AT PO BOX 278, PABLO, MT 59855-0278.

Priority Date: TIME IMMEMORIAL

Purpose (use): **WETLAND**

Maximum Flow Rate:

NO FLOW RATE IS DEFINED FOR THIS INWETLAND WATER RIGHT.

Maximum Volume:

THIS WATER RIGHT IS FOR ALL NATURALLY OCCURRING SURFACE AND

GROUNDWATER FOR THESE WETLANDS.

Maximum Acres: 1,707.04 **Source Name:** WETLAND

> ALL NATURALLY OCCURING WATER **Source Type:**

> > THE SOURCE IS WETLANDS TRIBUTARY TO CROW CREEK.

Point of Diversion and Means of Diversion:

<u>ID</u> **Govt Lot** Qtr Sec <u>Sec</u> **Twp** Rge County **LAKE**

Period of Diversion: JANUARY 1 TO DECEMBER 31

Diversion Means: INWETLAND **Diversion Type: PRIMARY**

THE POINT OF DIVERSION IS THE SAME AS THE PLACE OF USE.

Period of Use: JANUARY 1 to DECEMBER 31

Place of Use: ID

<u>ID</u>	Acres	Govt Lot	Qtr Sec	<u>Sec</u>	Twp	Rge	County
1				5	20N	18W	LAKE
2				6	20N	18W	LAKE
3				7	20N	18W	LAKE
4				8	20N	18W	LAKE
5				18	20N	18W	LAKE
6				1	20N	19W	LAKE
7				3	20N	19W	LAKE
8				5	20N	19W	LAKE
9				6	20N	19W	LAKE
10				7	20N	19W	LAKE
11				8	20N	19W	LAKE
12				9	20N	19W	LAKE
13				10	20N	19W	LAKE
14				11	20N	19W	LAKE
15				12	20N	19W	LAKE
16				17	20N	19W	LAKE
17				18	20N	19W	LAKE
18				19	20N	19W	LAKE
19				20	20N	19W	LAKE
20				30	20N	19W	LAKE
21				1	20N	20W	LAKE
22				2	20N	20W	LAKE
23				3	20N	20W	LAKE
24				4	20N	20W	LAKE
25				6	20N	20W	LAKE
26				7	20N	20W	LAKE
27				8	20N	20W	LAKE
ROPOSED.V1.2	015						

PROPOSED.V1.2015

Page 2 of 3

ΡI	ace	Λf	T	co.
ГΙ	ace	OI.	u	Se.

Place of Use:							
ID	Acres	Govt Lot	Qtr Sec	<u>Sec</u>	<u>Twp</u>	Rge	County
== 28	110105	00,1200	Q12 500				LAKE
				10	20N	20W	
29				12	20N	20W	LAKE
30				13	20N	20W	LAKE
31				14	20N	20W	LAKE
32				15	20N	20W	LAKE
33				16	20N	20W	LAKE
34				17	20N	20W	LAKE
35				18	20N	20W	LAKE
36				24	20N	20W	LAKE
37				25	20N	20W	LAKE
38				1	20N	21W	LAKE
39				10	20N	21W	LAKE
40				11	20N	21W	LAKE
41				12	20N	21W	LAKE
42				14	20N	21W	LAKE
43				22	20N	21W	LAKE
44				28	20N	21W	LAKE
45				6	21N	18W	LAKE
46				7	21N	18W	LAKE
47				8	21N	18W	LAKE
48				17	21N	18W	LAKE
49				18	21N	18W	LAKE
50				19	21N	18W	LAKE
51				20	21N	18W	LAKE
52				29	21N	18W	LAKE
53				30	21N	18W	LAKE
54				31	21N	18W	LAKE
55				32	21N	18W	LAKE
56				1	21N	19W	LAKE
57					21N	19W	LAKE
				2			
58				4	21N	19W	LAKE
59				5	21N	19W	LAKE
60				6	21N	19W	LAKE
				7		19W	
61					21N		LAKE
62				8	21N	19W	LAKE
63				11	21N	19W	LAKE
64				12	21N	19W	LAKE
65				21	21N	19W	LAKE
66				24	21N	19W	LAKE
67				25	21N	19W	LAKE
68				28	21N	19W	LAKE
69				30	21N	19W	LAKE
70				31	21N	19W	LAKE
71				33	21N	19W	LAKE
72				36	21N	19W	LAKE
73				3	21N	20W	LAKE
74				4	21N	20W	LAKE
75				12	21N	20W	LAKE
76				13	21N	20W	LAKE
77				14	21N	20W	LAKE
78				15	21N	20W	LAKE
79				22	21N	20W	LAKE
					21N	20W	LAKE
80				23			
81				24	21N	20W	LAKE
82				25	21N	20W	LAKE
83				26	21N	20W	LAKE
84				28	21N	20W	LAKE
85				29	21N	20W	LAKE
86				35	21N	20W	LAKE
87				36	21N	20W	LAKE
88				25	21N	21W	LAKE
89				26	21N	21W	LAKE
90				11	22N	19W	LAKE
91				13	22N	19W	LAKE
92				20	22N	19W	LAKE
93				21	22N	19W	LAKE
94				23	22N	19W	LAKE
95				24	22N	19W	LAKE
96				25	22N	19W	LAKE

Place of Use:

<u>ID</u>	Acres	Govt Lot	Qtr Sec	<u>Sec</u>	Twp	Rge	County
97				31	22N	19W	LAKE
98				32	22N	19W	LAKE
99				35	22N	19W	LAKE
100				36	22N	19W	LAKE
101				21	22N	20W	LAKE
102				22	22N	20W	LAKE
103				26	22N	20W	LAKE
104				27	22N	20W	LAKE
105				28	22N	20W	LAKE
106				29	22N	20W	LAKE
107				32	22N	20W	LAKE
108				33	22N	20W	LAKE
109				34	22N	20W	LAKE
110				35	22N	20W	LAKE

Remarks:

THE MAP DATA SOURCE FOR PLACE OF USE AND POINT OF DIVERSION FOR THIS WATER RIGHT ARE CONTAINED IN A GIS DATABASE FILE ENTITLED "CSKT-MT WATER RIGHTS COMPACT." THIS FILE MAY BE DOWNLOADED FROM THE MONTANA STATE LIBRARY (NRIS.MT.GOV) OR OBTAINED IN HARDCOPY FORM FROM THE OFFICE OF THE ENGINEER OF THE FLATHEAD RESERVATION WATER MANAGEMENT BOARD.

THIS WATER RIGHT CANNOT BE EXERCISED TO MAKE A CALL ON ANY WATER RIGHT THAT WAS IN EXISTENCE AS OF THE EFFECTIVE DATE OF THE WATER RIGHTS COMPACT AMONG THE CONFEDERATED SALISH AND KOOTENAI TRIBES, THE STATE OF MONTANA AND THE UNITED STATES OF AMERICA THAT IS OPERATING WITHIN THE LAWFUL PARAMETERS OF THAT WATER RIGHT.

THE EXERCISE OF THIS WATER RIGHT CANNOT EXTEND TO REQUIRING THE USE OF ANY OTHER WATER RIGHT SO AS TO MAKE WATER AVAILABLE TO SATISFY THIS WATER RIGHT.

SEE 30052662 MAP EXHIBIT(S) 1 THROUGH 16.

THE PLACES OF USE AND POINTS OF DIVERSION FOR THIS WATER RIGHT ARE NATURAL WETLANDS WHOSE PERIMETERS ARE DEMARCATED ON THE MAP(S) ASSOCIATED WITH THIS WATER RIGHT.

THIS WATER RIGHT HAS NO ARTIFICIAL MEANS OF DIVERSION OR CONTROL OF WATER THAT CAN BE USED TO CONTROL, MANIPULATE OR OTHERWISE AFFECT THE WATER SUPPLY, WETTED BOUNDARY PERIMETER, OR DURATION OF WATER INUNDATION OF THE WETLANDS.

THE EXERCISE OF THIS WATER RIGHT IS SUBJECT TO THE TERMS AND CONDITIONS OF THE WATER RIGHTS COMPACT ENTERED INTO BY THE CONFEDERATED SALISH AND KOOTENAI TRIBES, THE STATE OF MONTANA, AND THE UNITED STATES OF AMERICA.

Category: WETLANDS

STATE OF MONTANA

DEPARTMENT OF NATURAL RESOURCES AND CONSERVATION 1424 9TH AVENUE P.O.BOX 201601 HELENA, MONTANA 59620-1601

GENERAL ABSTRACT

Water Right Number: 76L 30052663 COMPACT

Version: 1 -- ORIGINAL RIGHT

Version Status:

USA (DEPT OF INTERIOR BUREAU OF INDIAN AFF) **Owners:**

IN TRUST FOR CONFEDERATED SALISH & KOOTENAI

TRIBES

OF MONTANA

911 NE 11TH AVENUE PORTLAND, OR 97232-4169

ALL COMMUNICATION SHALL BE COPIED TO THE CSKT TRIBAL CHAIRMAN AS THE

BENEFICIAL OWNER AT PO BOX 278, PABLO, MT 59855-0278.

Priority Date: TIME IMMEMORIAL

Purpose (use): **WETLAND**

Maximum Flow Rate:

NO FLOW RATE IS DEFINED FOR THIS INWETLAND WATER RIGHT.

Maximum Volume:

THIS WATER RIGHT IS FOR ALL NATURALLY OCCURRING SURFACE AND

GROUNDWATER FOR THESE WETLANDS.

Maximum Acres: 1,789.98 **Source Name:** WETLAND

> **Source Type:** ALL NATURALLY OCCURING WATER

> > THE SOURCE IS WETLANDS TRIBUTARY TO FLATHEAD RIVER.

Point of Diversion and Means of Diversion:

<u>ID</u> Govt Lot **Qtr Sec Sec Twp** Rge County **LAKE**

Period of Diversion: JANUARY 1 TO DECEMBER 31

Diversion Means: INWETLAND **Diversion Type: PRIMARY**

2 **SANDERS**

Period of Diversion: JANUARY 1 TO DECEMBER 31

Diversion Means: INWETLAND **Diversion Type: PRIMARY**

THE POINT OF DIVERSION IS THE SAME AS THE PLACE OF USE.

Period of Use: JANUARY 1 to DECEMBER 31

Place of Use:

<u>ID</u>	<u>Acres</u>	Govt Lot	Qtr Sec	<u>Sec</u>	<u>Twp</u>	<u>Rge</u>	County
1				4	17N	22W	SANDERS
2				9	17N	22W	SANDERS
3				17	17N	22W	SANDERS
4				20	17N	22W	SANDERS
5				26	17N	22W	SANDERS
6				27	17N	22W	SANDERS
7				28	17N	22W	SANDERS
8				34	17N	22W	SANDERS
9				35	17N	22W	SANDERS
10				4	17N	23W	SANDERS
11				5	17N	23W	SANDERS
12				6	17N	23W	SANDERS
13				9	17N	23W	SANDERS
14				1	17N	24W	SANDERS
15				2	17N	24W	SANDERS
16				4	18N	21W	SANDERS
17				5	18N	21W	SANDERS
18				6	18N	21W	SANDERS
19				7	18N	21W	SANDERS
20				8	18N	21W	SANDERS
21				17	18N	21W	SANDERS

Place of Use:

Place of Use:							
<u>ID</u>	Acres	Govt Lot	Qtr Sec	<u>Sec</u>	Twp	Rge	County
22				18	18N	21W	SANDERS
23				2	18N	22W	SANDERS
24				4	18N	22W	SANDERS
25				5	18N	22W	SANDERS
26				6	18N	22W	SANDERS
27				7	18N	22W	SANDERS
28				8	18N	22W	SANDERS
29				9	18N	22W	SANDERS
30				10	18N	22W	SANDERS
31				11	18N	22W	SANDERS
32				12	18N	22W	SANDERS
33				13	18N	22W	SANDERS
34				14	18N	22W	SANDERS
35				15	18N	22W	SANDERS
36				16	18N	22W	SANDERS
37				17	18N	22W	SANDERS
38				18	18N	22W	SANDERS
39				20	18N	22W	SANDERS
40				21	18N	22W	SANDERS
41				23	18N	22W	SANDERS
42				27	18N	22W	SANDERS
43				28	18N	22W	SANDERS
44				29	18N	22W	SANDERS
45				32	18N	22W	SANDERS
46				33	18N	22W	SANDERS
47				3	18N	23W	SANDERS
48				4	18N	23W	SANDERS
49				5	18N	23W	SANDERS
50				6	18N	23W	SANDERS
51				8	18N	23W	SANDERS
52				9	18N	23W	SANDERS
53				10	18N	23W	SANDERS
54				11	18N	23W	SANDERS
55				12	18N	23W	SANDERS
56				13	18N	23W	SANDERS
57				14	18N	23W	SANDERS
58				15	18N	23W	SANDERS
59				1	18N	24W	SANDERS
60				2	18N	24W	SANDERS
				3			
61					18N	24W	SANDERS
62				4	18N	24W	SANDERS
63				5	18N	24W	SANDERS
64				6	18N	24W	SANDERS
65				8	18N	24W	SANDERS
66				9	18N	24W	SANDERS
67				10	18N	24W	SANDERS
68				16	18N	24W	SANDERS
69				28	18N	24W	SANDERS
70				32	18N	24W	SANDERS
71				34	18N	24W	SANDERS
72				35	18N	24W	SANDERS
73				29	19N	21W	LAKE
74				30	19N	21W	LAKE
75				30	19N	21W	SANDERS
76				31	19N	21W	LAKE
77 77				31	19N	21W	SANDERS
78				32	19N	21W	LAKE
79				32	19N	21W	SANDERS
80				1	19N	22W	SANDERS
81				11	19N	22W	SANDERS
82				12	19N	22W	SANDERS
83				13	19N	22W	SANDERS
84				14	19N	22W	SANDERS
85				15	19N	22W	SANDERS
86				19	19N	22W	SANDERS
87				21	19N	22W	SANDERS
88				22	19N	22W	SANDERS
89				23	19N	22W	SANDERS
90				24	19N	22W	SANDERS
							J = 1.00

Page 3 of 4

:

Place of Use:							
<u>ID</u>	<u>Acres</u>	Govt Lot	Qtr Sec	<u>Sec</u>	Twp	Rge	County
91				25	19N	22W	LAKE
92				25	19N	22W	SANDERS
93				26	19N	22W	SANDERS
94				27	19N	22W	SANDERS
95				31	19N	22W	SANDERS
96				32	19N	22W	SANDERS
97				34	19N	22W	SANDERS
98				35	19N	22W	SANDERS
99				36	19N	22W	SANDERS
100				10	19N	23W	SANDERS
101				13	19N	23W	SANDERS
102				14	19N	23W	SANDERS
103				15	19N	23W	SANDERS
104				23	19N	23W	SANDERS
105				24	19N	23W 23W	SANDERS
106				26	19N		SANDERS
107				27	19N	23W 23W	SANDERS
108				31	19N	23W	SANDERS SANDERS
109 110				32 33	19N	23W	SANDERS
111				33	19N 19N	23W	SANDERS
112				35	19N	23W	SANDERS
113				25	19N	23VV 24W	SANDERS
114				26 26	19N	24W	SANDERS
115				32	19N	24W	SANDERS
116				33	19N	24W	SANDERS
117				35	19N	24W	SANDERS
118				36	19N	24W	SANDERS
119				17	20N	21W	LAKE
120				18	20N	21W	LAKE
121				18	20N	21W	SANDERS
122				21	20N	21W	LAKE
123				28	20N	21W	LAKE
124				29	20N	21W	LAKE
125				29	20N	21W	SANDERS
126				30	20N	21W	LAKE
127				30	20N	21W	SANDERS
128				31	20N	21W	LAKE
129				2	20N	22W	LAKE
130				11	20N	22W	LAKE
131				11	20N	22W	SANDERS
132				13	20N	22W	SANDERS
133				22	20N	22W	LAKE
134				35	20N	22W	SANDERS
135				36	20N	22W	SANDERS
136				6	21N	21W	LAKE
137				7	21N	21W	LAKE
138				7	21N	21W	SANDERS
139				8	21N	21W	LAKE
140				8	21N	21W	SANDERS
141				18	21N	21W	SANDERS
142				19	21N	21W	LAKE
143				19	21N	21W	SANDERS
144				20	21N	21W	LAKE
145				27	21N	21W	LAKE
146				28	21N	21W	LAKE
147				30	21N	21W	LAKE
148				30	21N	21W	SANDERS
149				34	21N	21W	LAKE
150				1	21N	22W	LAKE
151				10	21N	22W	SANDERS
152				22	21N	22W	SANDERS
153				23	21N	22W	SANDERS
154				26	21N	22W	SANDERS
155				27	21N	22W	SANDERS
156				4	22N	20W	LAKE
157				5	22N	20W	LAKE
158				10	22N	21W	LAKE
159				11	22N	21W	LAKE

Place of Use: m

<u>ID</u>	Acres	Govt Lot	Qtr Sec	Sec	Twp	Rge	County
160				12	22N	21W	LAKE
161				15	22N	21W	LAKE
162				19	22N	21W	LAKE
163				20	22N	21W	LAKE
164				21	22N	21W	LAKE
165				22	22N	21W	LAKE
166				25	22N	21W	LAKE
167				26	22N	21W	LAKE
168				28	22N	21W	LAKE
169				30	22N	21W	LAKE
170				24	22N	22W	LAKE
171				25	22N	22W	LAKE
172				26	22N	22W	LAKE
173				34	22N	22W	LAKE
174				36	22N	22W	LAKE
175				34	23N	21W	LAKE
176				2	23N	22W	LAKE
177				10	23N	22W	LAKE
178				15	23N	22W	LAKE

Remarks:

THE MAP DATA SOURCE FOR PLACE OF USE AND POINT OF DIVERSION FOR THIS WATER RIGHT ARE CONTAINED IN A GIS DATABASE FILE ENTITLED "CSKT-MT WATER RIGHTS COMPACT." THIS FILE MAY BE DOWNLOADED FROM THE MONTANA STATE LIBRARY (NRIS.MT.GOV) OR OBTAINED IN HARDCOPY FORM FROM THE OFFICE OF THE ENGINEER OF THE FLATHEAD RESERVATION WATER MANAGEMENT BOARD.

THIS WATER RIGHT CANNOT BE EXERCISED TO MAKE A CALL ON ANY WATER RIGHT THAT WAS IN EXISTENCE AS OF THE EFFECTIVE DATE OF THE WATER RIGHTS COMPACT AMONG THE CONFEDERATED SALISH AND KOOTENAI TRIBES, THE STATE OF MONTANA AND THE UNITED STATES OF AMERICA THAT IS OPERATING WITHIN THE LAWFUL PARAMETERS OF THAT WATER RIGHT.

THE PLACES OF USE AND POINTS OF DIVERSION FOR THIS WATER RIGHT ARE NATURAL WETLANDS WHOSE PERIMETERS ARE DEMARCATED ON THE MAP(S) ASSOCIATED WITH THIS WATER RIGHT.

THIS WATER RIGHT HAS NO ARTIFICIAL MEANS OF DIVERSION OR CONTROL OF WATER THAT CAN BE USED TO CONTROL, MANIPULATE OR OTHERWISE AFFECT THE WATER SUPPLY, WETTED BOUNDARY PERIMETER, OR DURATION OF WATER INUNDATION OF THE WETLANDS.

THE EXERCISE OF THIS WATER RIGHT CANNOT EXTEND TO REQUIRING THE USE OF ANY OTHER WATER RIGHT SO AS TO MAKE WATER AVAILABLE TO SATISFY THIS WATER RIGHT.

THE EXERCISE OF THIS WATER RIGHT IS SUBJECT TO THE TERMS AND CONDITIONS OF THE WATER RIGHTS COMPACT ENTERED INTO BY THE CONFEDERATED SALISH AND KOOTENAI TRIBES, THE STATE OF MONTANA, AND THE UNITED STATES OF AMERICA.

SEE 30052663 MAP EXHIBIT(S) 1 THROUGH 26.

STATE OF MONTANA

DEPARTMENT OF NATURAL RESOURCES AND CONSERVATION

1424 9TH AVENUE P.O.BOX 201601 HELENA, MONTANA 59620-1601

GENERAL ABSTRACT

Water Right Number: 76L 30052664 COMPACT

Version: 1 -- ORIGINAL RIGHT

Version Status:

Owners: USA (DEPT OF INTERIOR BUREAU OF INDIAN AFF)

IN TRUST FOR CONFEDERATED SALISH & KOOTENAI

TRIBES

OF MONTANA

911 NE 11TH AVENUE PORTLAND, OR 97232-4169

ALL COMMUNICATION SHALL BE COPIED TO THE CSKT TRIBAL CHAIRMAN AS THE

BENEFICIAL OWNER AT PO BOX 278, PABLO, MT 59855-0278.

Priority Date: TIME IMMEMORIAL

Purpose (use): WETLAND

Maximum Flow Rate:

NO FLOW RATE IS DEFINED FOR THIS INWETLAND WATER RIGHT.

Maximum Volume:

THIS WATER RIGHT IS FOR ALL NATURALLY OCCURRING SURFACE AND

GROUNDWATER FOR THESE WETLANDS.

Maximum Acres: 3,252.88
Source Name: WETLAND

Source Type: ALL NATURALLY OCCURING WATER

THE SOURCE IS WETLANDS TRIBUTARY TO JOCKO RIVER.

Point of Diversion and Means of Diversion:

Period of Diversion: JANUARY 1 TO DECEMBER 31

Diversion Means: INWETLAND **Diversion Type:** PRIMARY

2 MISSOULA

Period of Diversion: JANUARY 1 TO DECEMBER 31

Diversion Means: INWETLAND **Diversion Type:** PRIMARY

3 SANDERS

Period of Diversion: JANUARY 1 TO DECEMBER 31

Diversion Means: INWETLAND **Diversion Type:** PRIMARY

THE POINT OF DIVERSION IS THE SAME AS THE PLACE OF USE.

Period of Use: JANUARY 1 to DECEMBER 31

Place of Use:

<u> 110</u>	Acres	Govt Lot	<u>Qtr Sec</u>	<u>Sec</u>	<u>Twp</u>	<u>Rge</u>	County
1				6	14N	19W	MISSOULA
2				1	14N	20W	MISSOULA
3				3	15N	17W	MISSOULA
4				4	15N	17W	MISSOULA
5				5	15N	17W	MISSOULA
6				10	15N	17W	MISSOULA
7				2	15N	18W	MISSOULA
8				3	15N	18W	MISSOULA
9				6	15N	18W	MISSOULA
10				1	15N	19W	MISSOULA
11				2	15N	19W	MISSOULA
12				3	15N	19W	MISSOULA
13				4	15N	19W	MISSOULA
14				5	15N	19W	MISSOULA
15				6	15N	19W	MISSOULA
16				7	15N	19W	MISSOULA

PROPOSED.V1.2015

Place of Use:

Place of Use:							
<u>ID</u>	Acres	Govt Lot	Qtr Sec	<u>Sec</u>	Twp	Rge	County
17				8	15N	19W	MISSOULA
18				11	15N	19W	MISSOULA
19				14	15N	19W	MISSOULA
20				15	15N	19W	MISSOULA
21				17	15N	19W	MISSOULA
22				18	15N	19W	MISSOULA
23				19	15N	19W	MISSOULA
24				22	15N	19W	MISSOULA
25				30	15N	19W	MISSOULA
26				31	15N	19W	MISSOULA
27				12	15N	20W	MISSOULA
28				13	15N	20W	MISSOULA
29				14	15N	20W	MISSOULA
					15N	20W	
30				23			MISSOULA
31				24	15N	20W	MISSOULA
32				25	15N	20W	MISSOULA
33				19	16N	16W	MISSOULA
34				30	16N	16W	MISSOULA
35				3	16N	17W	MISSOULA
36				4	16N	17W	MISSOULA
37				5	16N	17W	MISSOULA
38				6	16N	17W	MISSOULA
39				7	16N	17W	MISSOULA
40				8	16N	17W	MISSOULA
41				9	16N	17W	MISSOULA
42				13	16N	17W	MISSOULA
43				14	16N	17W	MISSOULA
44				15	16N	17W	MISSOULA
45				17	16N	17W	MISSOULA
46				18	16N	17W	MISSOULA
47				19	16N	17W	MISSOULA
48				20	16N	17W	MISSOULA
49				21	16N	17W	MISSOULA
50				22	16N	17W	MISSOULA
51				23	16N	17W	MISSOULA
52				24	16N	17W	MISSOULA
53				25	16N	17W	MISSOULA
54				28	16N	17W	MISSOULA
55				29	16N	17W	MISSOULA
56				31	16N	17W	MISSOULA
57				32	16N	17W	MISSOULA
58				33	16N	17W	MISSOULA
59				34	16N	17W	MISSOULA
60				1	16N	18W	MISSOULA
61				2	16N	18W	MISSOULA
62				3	16N	18W	MISSOULA
63				4	16N	18W	MISSOULA
64				5	16N	18W	MISSOULA
65				8	16N	18W	MISSOULA
66				9	16N	18W	MISSOULA
67				10	16N	18W	MISSOULA
68				11	16N	18W	MISSOULA
69				12	16N	18W	MISSOULA
70 71				13	16N	18W	MISSOULA
71				14	16N	18W	MISSOULA
72				15	16N	18W	MISSOULA
73				17	16N	18W	MISSOULA
74				18	16N	18W	MISSOULA
75				19	16N	18W	MISSOULA
76				20	16N	18W	MISSOULA
77				21	16N	18W	MISSOULA
78				22	16N	18W	MISSOULA
78 79				24	16N	18W	MISSOULA
80				26	16N	18W	MISSOULA
81				27	16N	18W	MISSOULA
82				28	16N	18W	MISSOULA
83				29	16N	18W	MISSOULA
84				30	16N	18W	MISSOULA
85				31	16N	18W	MISSOULA

Page 3 of 6

Place of Us	se:

Place of Use:							
<u>ID</u>	<u>Acres</u>	Govt Lot	Qtr Sec	<u>Sec</u>	Twp	Rge	County
86				32	16N	18W	MISSOULA
87				33	16N	18W	MISSOULA
88				34	16N	18W	MISSOULA
89				35	16N	18W 19W	MISSOULA LAKE
90 91				1 2	16N 16N	19W	LAKE
92				4	16N	19W	LAKE
93				5	16N	19W	LAKE
94				7	16N	19W	LAKE
95				9	16N	19W	LAKE
96				10	16N	19W	LAKE
97				11	16N	19W	LAKE
98				14	16N	19W	LAKE
99				15	16N	19W	LAKE
100				16	16N	19W	LAKE
101				17	16N	19W	LAKE
102 103				18 19	16N 16N	19W 19W	LAKE MISSOULA
103				21	16N	19W	MISSOULA
105				22	16N	19W	MISSOULA
106				25	16N	19W	MISSOULA
107				26	16N	19W	MISSOULA
108				27	16N	19W	MISSOULA
109				28	16N	19W	MISSOULA
110				29	16N	19W	MISSOULA
111				30	16N	19W	MISSOULA
112				31	16N	19W	MISSOULA
113				32	16N	19W	MISSOULA
114 115				33 36	16N 16N	19W 19W	MISSOULA MISSOULA
116				30 1	16N	20W	LAKE
117				2	16N	20W	LAKE
118				3	16N	20W	LAKE
119				4	16N	20W	LAKE
120				7	16N	20W	LAKE
121				8	16N	20W	LAKE
122				9	16N	20W	LAKE
123				10	16N	20W	LAKE
124				11	16N	20W	LAKE
125				12	16N	20W	LAKE
126 127				13 14	16N 16N	20W 20W	LAKE LAKE
127				15	16N	20W	LAKE
129				23	16N	20W	MISSOULA
130				24	16N	20W	LAKE
131				24	16N	20W	MISSOULA
132				36	16N	20W	MISSOULA
133				1	16N	21W	SANDERS
134				2	16N	21W	SANDERS
135				3	16N	21W	SANDERS
136				10	16N	21W 21W	SANDERS
137 138				11 12	16N 16N	21W	SANDERS SANDERS
139				15	16N	21W	SANDERS
140				1	16N	22W	SANDERS
141				2	16N	22W	SANDERS
142				11	16N	22W	SANDERS
143				12	16N	22W	SANDERS
144				13	16N	22W	SANDERS
145				14	16N	22W	SANDERS
146				2	17N	17W	MISSOULA
147				3	17N	17W	MISSOULA
148 149				4 6	17N 17N	17W 17W	MISSOULA MISSOULA
150				8	17N 17N	17 W	MISSOULA
151				9	17N	17W	MISSOULA
152				11	17N	17W	MISSOULA
153				15	17N	17W	MISSOULA
154				16	17N	17W	MISSOULA

Page 4 of 6

Place of Use:							
<u>ID</u>	Acres	Govt Lot	Qtr Sec	<u>Sec</u>	Twp	Rge	County
155				17	17N	17W	MISSOULA
156				18	17N	17W	MISSOULA
157				19	17N	17W	MISSOULA
158				20	17N	17W	MISSOULA
159				21	17N	17W	MISSOULA
160				22	17N	17W	MISSOULA
161				28	17N	17W	MISSOULA
162				29	17N	17W	MISSOULA
163				30	17N	17W	MISSOULA
164				31	17N	17W	MISSOULA
165				32	17N	17W	MISSOULA
166				35	17N	17W	MISSOULA
167				1	17N	18W	LAKE
168				2	17N	18W	LAKE
169				3	17N	18W	LAKE
170				7	17N	18W	LAKE

18W 29 17N LAKE 190 30 17N 18W **LAKE** 31 18W 191 17N **LAKE** 192 34 18W 17N **LAKE** 193 35 17N 18W LAKE 36 194 18W **LAKE** 17N 195 36 17N 18W **MISSOULA** 196 7 17N 19W LAKE 197 13 17N 19W LAKE 198 14 17N 19W **LAKE** 15 19W 199 17N LAKE 200 18 17N 19W **LAKE** 201 19 17N 19W **LAKE** 202 20 19W 17N LAKE 203 19W 22 17N **LAKE**

204 23 17N 19W **LAKE** 17N 205 24 19W LAKE 206 25 19W **LAKE** 17N 207 26 17N 19W **LAKE** 29 19W 208 17N LAKE 209 30 17N 19W **LAKE** 210 32 17N 19W LAKE 211 19W 33 17N **LAKE** 212 36 17N 19W **LAKE** 4 213 17N 20W **LAKE**

5 20W 214 17N **LAKE** 215 7 17N 20W **LAKE** 7 216 20W **SANDERS** 17N 8 20W LAKE 217 17N 218 9 17N 20W **LAKE** 10 20W **LAKE** 219 17N 20W 220 11 17N **LAKE** 221 12 17N 20W **LAKE** LAKE 20W 222 13 17N

20W

LAKE

223 14 17N PROPOSED.V1.2015

Pl	ace	of	Use:
	acc	VI.	USC.

Place of Use:							
<u>ID</u>	Acres	Govt Lot	Qtr Sec	<u>Sec</u>	Twp	Rge	County
224				15	17N	20W	LAKE
225				16	17N	20W	LAKE
226				17	17N	20W	LAKE
227				18	17N	20W	LAKE
228				19	17N	20W	LAKE
229				20	17N	20W	LAKE
230				21	17N	20W	LAKE
231				22	17N	20W	LAKE
232				23	17N	20W	LAKE
233				24	17N	20W	LAKE
234				25	17N	20W	LAKE
235				26	17N	20W	LAKE
236				27	17N	20W	LAKE
237				28	17N	20W	LAKE
238				30	17N	20W	LAKE
239				31	17N	20W	LAKE
240				32	17N	20W	LAKE
241				33	17N	20W	LAKE
242				34	17N	20W	LAKE
243				35	17N	20W	LAKE
244				36	17N	20W	LAKE
245				1	17N	21W	SANDERS
246				2	17N	21W	SANDERS
247				4	17N	21W	SANDERS
248				9	17N	21W	SANDERS
249				10	17N	21W	SANDERS
250				12	17N	21W	SANDERS
251				13	17N	21W	SANDERS
252				15 10	17N	21W	SANDERS
253				16	17N	21W	SANDERS
254				18	17N	21W	SANDERS
255				21	17N	21W 21W	SANDERS SANDERS
256 257				22 23	17N 17N	21W	SANDERS
258				23 24	17N	21W	SANDERS
259				25	17N	21W	SANDERS
260				26	17N	21W	SANDERS
261				27	17N	21W	SANDERS
262				36	17N	21W	SANDERS
263				27	18N	17W	MISSOULA
264				28	18N	17W	MISSOULA
265				31	18N	17W	MISSOULA
266				32	18N	17W	MISSOULA
267				33	18N	17W	MISSOULA
268				34	18N	17W	MISSOULA
269				35	18N	17W	MISSOULA
270				26	18N	18W	LAKE
271				34	18N	18W	LAKE
272				35	18N	18W	LAKE
273				36	18N	18W	LAKE
274				29	18N	20W	LAKE
275				31	18N	20W	LAKE
276				31	18N	20W	SANDERS
277				32	18N	20W	LAKE
278				33	18N	20W	LAKE
279				17	18N	21W	SANDERS
280				20	18N	21W	SANDERS
281				21	18N	21W	SANDERS
282				22	18N	21W	SANDERS
283				25	18N	21W	SANDERS
284				26	18N	21W	SANDERS
285				27	18N	21W	SANDERS
286				33	18N	21W	SANDERS
287				36	18N	21W	SANDERS

Remarks:

Remarks:

THE MAP DATA SOURCE FOR PLACE OF USE AND POINT OF DIVERSION FOR THIS WATER RIGHT ARE CONTAINED IN A GIS DATABASE FILE ENTITLED "CSKT-MT WATER RIGHTS COMPACT." THIS FILE MAY BE DOWNLOADED FROM THE MONTANA STATE LIBRARY (NRIS.MT.GOV) OR OBTAINED IN HARDCOPY FORM FROM THE OFFICE OF THE ENGINEER OF THE FLATHEAD RESERVATION WATER MANAGEMENT BOARD.

THIS WATER RIGHT CANNOT BE EXERCISED TO MAKE A CALL ON ANY WATER RIGHT THAT WAS IN EXISTENCE AS OF THE EFFECTIVE DATE OF THE WATER RIGHTS COMPACT AMONG THE CONFEDERATED SALISH AND KOOTENAI TRIBES, THE STATE OF MONTANA AND THE UNITED STATES OF AMERICA THAT IS OPERATING WITHIN THE LAWFUL PARAMETERS OF THAT WATER RIGHT.

THIS WATER RIGHT HAS NO ARTIFICIAL MEANS OF DIVERSION OR CONTROL OF WATER THAT CAN BE USED TO CONTROL, MANIPULATE OR OTHERWISE AFFECT THE WATER SUPPLY, WETTED BOUNDARY PERIMETER, OR DURATION OF WATER INUNDATION OF THE WETLANDS.

THE EXERCISE OF THIS WATER RIGHT IS SUBJECT TO THE TERMS AND CONDITIONS OF THE WATER RIGHTS COMPACT ENTERED INTO BY THE CONFEDERATED SALISH AND KOOTENAI TRIBES, THE STATE OF MONTANA, AND THE UNITED STATES OF AMERICA.

THE EXERCISE OF THIS WATER RIGHT CANNOT EXTEND TO REQUIRING THE USE OF ANY OTHER WATER RIGHT SO AS TO MAKE WATER AVAILABLE TO SATISFY THIS WATER RIGHT.

SEE 30052664 MAP EXHIBIT(S) 1 THROUGH 32.

THE PLACES OF USE AND POINTS OF DIVERSION FOR THIS WATER RIGHT ARE NATURAL WETLANDS WHOSE PERIMETERS ARE DEMARCATED ON THE MAP(S) ASSOCIATED WITH THIS WATER RIGHT.

Category: WETLANDS

STATE OF MONTANA

DEPARTMENT OF NATURAL RESOURCES AND CONSERVATION

1424 9TH AVENUE P.O.BOX 201601 HELENA, MONTANA 59620-1601

GENERAL ABSTRACT

Water Right Number: 76L 30052665 COMPACT

Version: 1 -- ORIGINAL RIGHT

Version Status:

USA (DEPT OF INTERIOR BUREAU OF INDIAN AFF) **Owners:**

IN TRUST FOR CONFEDERATED SALISH & KOOTENAI

TRIBES

OF MONTANA

911 NE 11TH AVENUE PORTLAND, OR 97232-4169

ALL COMMUNICATION SHALL BE COPIED TO THE CSKT TRIBAL CHAIRMAN AS THE

BENEFICIAL OWNER AT PO BOX 278, PABLO, MT 59855-0278.

Priority Date: TIME IMMEMORIAL

Purpose (use): **WETLAND**

Maximum Flow Rate:

NO FLOW RATE IS DEFINED FOR THIS INWETLAND WATER RIGHT.

Maximum Volume:

THIS WATER RIGHT IS FOR ALL NATURALLY OCCURRING SURFACE AND

GROUNDWATER FOR THESE WETLANDS.

Maximum Acres: 1,309.44 **Source Name:** WETLAND

> **Source Type:** ALL NATURALLY OCCURING WATER

> > THE SOURCE IS WETLANDS TRIBUTARY TO LITTLE BITTERROOT RIVER.

Point of Diversion and Means of Diversion:

Govt Lot ΙD **Qtr Sec Sec Twp** Rge County **FLATHEAD**

Period of Diversion: JANUARY 1 TO DECEMBER 31

Diversion Means: INWETLAND **Diversion Type: PRIMARY**

2 **LAKE**

Period of Diversion: JANUARY 1 TO DECEMBER 31

Diversion Means: INWETLAND **Diversion Type: PRIMARY**

SANDERS

Period of Diversion: JANUARY 1 TO DECEMBER 31

Diversion Means: INWETLAND **Diversion Type: PRIMARY**

THE POINT OF DIVERSION IS THE SAME AS THE PLACE OF USE.

JANUARY 1 to DECEMBER 31 Period of Use:

Place of Use:

<u> 110</u>	Acres	Govt Lot	<u>Qtr Sec</u>	<u>Sec</u>	<u>Twp</u>	<u>Rge</u>	County
1				18	20N	21W	SANDERS
2				6	20N	22W	SANDERS
3				7	20N	22W	SANDERS
4				13	20N	22W	SANDERS
5				23	20N	22W	SANDERS
6				24	20N	22W	SANDERS
7				26	20N	22W	SANDERS
8				27	20N	22W	SANDERS
9				28	20N	22W	SANDERS
10				29	20N	22W	SANDERS
11				32	20N	22W	SANDERS
12				33	20N	22W	SANDERS
13				1	20N	23W	SANDERS
14				12	20N	23W	SANDERS
15				13	20N	23W	SANDERS
16				4	21N	22W	LAKE

PROPOSED.V1.2015

Place of Use:

lace of Use:							
<u>ID</u>	Acres	Govt Lot	Qtr Sec	<u>Sec</u>	<u>Twp</u>	Rge	County
 17				 5	21N	22W	LAKE
18				6	21N	22W	LAKE
19				7	21N	22W	SANDERS
20				8	21N	22W	SANDERS
21				9	21N	22W	SANDERS
22				19	21N	22W	SANDERS
23				20	21N	22W	SANDERS
24				21	21N	22W	SANDERS
25				28	21N	22W	SANDERS
26				30	21N	22W	SANDERS
27				31	21N	22W	SANDERS
28				1	21N	23W	LAKE
29				4	21N	23W	LAKE
30				10	21N	23W	SANDERS
31				14	21N	23W	SANDERS
32				15	21N	23W	SANDERS
33				25	21N	23W	SANDERS
34				1	21N	24W	SANDERS
35				2	21N	24W	SANDERS
36				3	21N	24W	SANDERS
37				4	21N	24W	SANDERS
38				5	21N	24W	SANDERS
39				13	21N	24W	SANDERS
40				15	21N	24W	SANDERS
41				18	22N	23W	SANDERS
42				28	22N	23W	LAKE
43				32	22N	23W	LAKE
44				33	22N	23W	LAKE
45				34	22N	23W	LAKE
46				35	22N	23W	LAKE
47				1	22N	24W	SANDERS
48				4	22N	24W	SANDERS
49				18	22N	24W	SANDERS
50				20	22N	24W	SANDERS
51							
				21	22N	24W	SANDERS
52				22	22N	24W	SANDERS
53				34	22N	24W	SANDERS
54				35	22N	24W	SANDERS
55				6	23N	23W	LAKE
56				7	23N	23W	LAKE
57				7	23N	23W	SANDERS
58				9	23N	23W	LAKE
59				15	23N	23W	LAKE
60				16	23N	23W	LAKE
61				20	23N	23W	LAKE
62				21	23N	23W	LAKE
63				30	23N	23W	SANDERS
64				31	23N	23W	SANDERS
65				2	23N	24W	SANDERS
66				3	23N	24W	SANDERS
67				10	23N	24W	SANDERS
68				11	23N	24W	SANDERS
69				12	23N	24W	SANDERS
70				13	23N	24W	SANDERS
71				15	23N	24W	SANDERS
72				16	23N	24W	SANDERS
73				17	23N	24W	SANDERS
74				20	23N	24W	SANDERS
75				21	23N	24W	SANDERS
76				22	23N	24W	SANDERS
77				23	23N	24W	SANDERS
78 70				24	23N	24W	SANDERS
79				25	23N	24W	SANDERS
80				26	23N	24W	SANDERS
81				27	23N	24W	SANDERS
82				28	23N	24W	SANDERS
83				29	23N	24W	SANDERS
84				33	23N	24W	SANDERS
85				34	23N	24W	SANDERS

Place of Use:

<u>ID</u>	Acres	Govt Lot	Qtr Sec	Sec	Twp	Rge	County
86				35	23N	24W	SANDERS
87				36	23N	24W	SANDERS
88				1	24N	23W	FLATHEAD
89				8	24N	23W	FLATHEAD
90				9	24N	23W	FLATHEAD
91				10	24N	23W	FLATHEAD
92				12	24N	23W	FLATHEAD
93				15	24N	23W	FLATHEAD
94				16	24N	23W	FLATHEAD
95				17	24N	23W	FLATHEAD
96				18	24N	23W	FLATHEAD
97				18	24N	23W	SANDERS
98				21	24N	23W	FLATHEAD
99				25	24N	23W	FLATHEAD
100				30	24N	23W	FLATHEAD
101				31	24N	23W	FLATHEAD
102				31	24N	23W	LAKE
103				2	24N	24W	SANDERS
104				4	24N	24W	SANDERS
105				9	24N	24W	SANDERS
106				10	24N	24W	SANDERS
107				11	24N	24W	SANDERS
108				12	24N	24W	SANDERS
109				13	24N	24W	SANDERS
110				16	24N	24W	SANDERS
111				18	24N	24W	SANDERS
112				19	24N	24W	SANDERS
113				21	24N	24W	SANDERS
114				22	24N	24W	SANDERS
115				23	24N	24W	SANDERS
116				24	24N	24W	SANDERS
117				25	24N	24W	SANDERS
118				26	24N	24W	SANDERS
119				34	24N	24W	SANDERS
120				35	24N	24W	SANDERS
121				34	25N	24W	FLATHEAD

Remarks:

THE MAP DATA SOURCE FOR PLACE OF USE AND POINT OF DIVERSION FOR THIS WATER RIGHT ARE CONTAINED IN A GIS DATABASE FILE ENTITLED "CSKT-MT WATER RIGHTS COMPACT." THIS FILE MAY BE DOWNLOADED FROM THE MONTANA STATE LIBRARY (NRIS.MT.GOV) OR OBTAINED IN HARDCOPY FORM FROM THE OFFICE OF THE ENGINEER OF THE FLATHEAD RESERVATION WATER MANAGEMENT BOARD.

THIS WATER RIGHT CANNOT BE EXERCISED TO MAKE A CALL ON ANY WATER RIGHT THAT WAS IN EXISTENCE AS OF THE EFFECTIVE DATE OF THE WATER RIGHTS COMPACT AMONG THE CONFEDERATED SALISH AND KOOTENAI TRIBES, THE STATE OF MONTANA AND THE UNITED STATES OF AMERICA THAT IS OPERATING WITHIN THE LAWFUL PARAMETERS OF THAT WATER RIGHT.

THE PLACES OF USE AND POINTS OF DIVERSION FOR THIS WATER RIGHT ARE NATURAL WETLANDS WHOSE PERIMETERS ARE DEMARCATED ON THE MAP(S) ASSOCIATED WITH THIS WATER RIGHT.

THE EXERCISE OF THIS WATER RIGHT IS SUBJECT TO THE TERMS AND CONDITIONS OF THE WATER RIGHTS COMPACT ENTERED INTO BY THE CONFEDERATED SALISH AND KOOTENAI TRIBES, THE STATE OF MONTANA, AND THE UNITED STATES OF AMERICA.

THIS WATER RIGHT HAS NO ARTIFICIAL MEANS OF DIVERSION OR CONTROL OF WATER THAT CAN BE USED TO CONTROL, MANIPULATE OR OTHERWISE AFFECT THE WATER SUPPLY, WETTED BOUNDARY PERIMETER, OR DURATION OF WATER INUNDATION OF THE WETLANDS.

SEE 30052665 MAP EXHIBIT(S) 1 THROUGH 22.

THE EXERCISE OF THIS WATER RIGHT CANNOT EXTEND TO REQUIRING THE USE OF ANY OTHER WATER RIGHT SO AS TO MAKE WATER AVAILABLE TO SATISFY THIS WATER RIGHT.

STATE OF MONTANA DEPARTMENT OF NATURAL RESOURCES AND CONSERVATION

1424 9TH AVENUE P.O.BOX 201601 HELENA, MONTANA 59620-1601

GENERAL ABSTRACT

Water Right Number: 76L 30052666 COMPACT

Version: 1 -- ORIGINAL RIGHT

Version Status:

Owners: USA (DEPT OF INTERIOR BUREAU OF INDIAN AFF)

IN TRUST FOR CONFEDERATED SALISH & KOOTENAI

TRIBES

OF MONTANA

911 NE 11TH AVENUE PORTLAND, OR 97232-4169

ALL COMMUNICATION SHALL BE COPIED TO THE CSKT TRIBAL CHAIRMAN AS THE

BENEFICIAL OWNER AT PO BOX 278, PABLO, MT 59855-0278.

Priority Date: TIME IMMEMORIAL

Purpose (use): WETLAND

Maximum Flow Rate:

NO FLOW RATE IS DEFINED FOR THIS INWETLAND WATER RIGHT.

Maximum Volume:

THIS WATER RIGHT IS FOR ALL NATURALLY OCCURRING SURFACE AND

GROUNDWATER FOR THESE WETLANDS.

Maximum Acres: 1,940.79
Source Name: WETLAND

Source Type: ALL NATURALLY OCCURING WATER

THE SOURCE IS WETLANDS TRIBUTARY TO MISSION CREEK.

Point of Diversion and Means of Diversion:

Period of Diversion: JANUARY 1 TO DECEMBER 31

Diversion Means: INWETLAND **Diversion Type:** PRIMARY

2 SANDERS

Period of Diversion: JANUARY 1 TO DECEMBER 31

Diversion Means: INWETLAND **Diversion Type:** PRIMARY

THE POINT OF DIVERSION IS THE SAME AS THE PLACE OF USE.

Period of Use: JANUARY 1 to DECEMBER 31

Place of Use:

<u>ID</u>	Acres Govt Lot	Qtr Sec	<u>Sec</u>	<u>Twp</u>	<u>Rge</u>	County
1			6	17N	18W	LAKE
2			2	17N	19W	LAKE
3			4	17N	19W	LAKE
4			9	17N	19W	LAKE
5			4	18N	18W	LAKE
6			5	18N	18W	LAKE
7			6	18N	18W	LAKE
8			8	18N	18W	LAKE
9			9	18N	18W	LAKE
10			16	18N	18W	LAKE
11			17	18N	18W	LAKE
12			19	18N	18W	LAKE
13			20	18N	18W	LAKE
14			21	18N	18W	LAKE
15			22	18N	18W	LAKE
16			27	18N	18W	LAKE
17			29	18N	18W	LAKE
18			3	18N	19W	LAKE
19			4	18N	19W	LAKE
20			6	18N	19W	LAKE
21			7	18N	19W	LAKE

Place of Use:

lace of Use:							
<u>ID</u>	Acres	Govt Lot	Qtr Sec	<u>Sec</u>	<u>Twp</u>	Rge	County
 22			<u></u>	9	18N	19W	LAKE
23				10	18N	19W	LAKE
24				11	18N	19W	LAKE
25				12	18N	19W	LAKE
						19W	
26				13	18N		LAKE
27				14	18N	19W	LAKE
28				19	18N	19W	LAKE
29				21	18N	19W	LAKE
30				22	18N	19W	LAKE
31				23	18N	19W	LAKE
32				24	18N	19W	LAKE
33				26	18N	19W	LAKE
34				27	18N	19W	LAKE
35				28	18N	19W	LAKE
				29	18N	19W	LAKE
36							
37				30	18N	19W	LAKE
38				31	18N	19W	LAKE
39				32	18N	19W	LAKE
40				33	18N	19W	LAKE
41				1	18N	20W	LAKE
42				2	18N	20W	LAKE
43				4	18N	20W	LAKE
44				9	18N	20W	LAKE
45				11	18N	20W	LAKE
				12		20W	
46					18N		LAKE
47				13	18N	20W	LAKE
48				14	18N	20W	LAKE
49				15	18N	20W	LAKE
50				16	18N	20W	LAKE
51				21	18N	20W	LAKE
52				22	18N	20W	LAKE
53				23	18N	20W	LAKE
54				24	18N	20W	LAKE
55				25	18N	20W	LAKE
56				27		20W	LAKE
					18N		
57				28	18N	20W	LAKE
58				34	18N	20W	LAKE
59				35	18N	20W	LAKE
60				4	18N	21W	LAKE
61				4	18N	21W	SANDERS
62				4	19N	18W	LAKE
63				5	19N	18W	LAKE
64				6	19N	18W	LAKE
65				7	19N	18W	LAKE
66				9	19N	18W	LAKE
67				16	19N	18W	LAKE
68				17	19N	18W	LAKE
69				21	19N	18W	LAKE
70				22	19N	18W	LAKE
71				27	19N	18W	LAKE
72				28	19N	18W	LAKE
73				29	19N	18W	LAKE
74				30	19N	18W	LAKE
75				31	19N	18W	LAKE
76				32	19N	18W	LAKE
				1	19N	19W	LAKE
77							
78				3	19N	19W	LAKE
79				4	19N	19W	LAKE
80				5	19N	19W	LAKE
81				6	19N	19W	LAKE
82				7	19N	19W	LAKE
83				9	19N	19W	LAKE
84				10	19N	19W	LAKE
85				12	19N	19W	LAKE
86				15	19N	19W	LAKE
87				16	19N	19W	LAKE
88				17	19N	19W	LAKE
89				20	19N	19W	LAKE
90				21	19N	19W	LAKE
30				۱ ک	IJIN	1311	

P

Place of Use:							
<u>ID</u>	Acres	Govt Lot	Qtr Sec	<u>Sec</u>	Twp	Rge	County
91				22	19N	19W	LAKE
92				24	19N	19W	LAKE
93				25	19N	19W	LAKE
94				26	19N	19W	LAKE
95				27	19N	19W	LAKE
96				28	19N	19W	LAKE
97				31	19N	19W	LAKE
98				34	19N	19W	LAKE
99				35	19N	19W	LAKE
100				36	19N	19W	LAKE
101				1	19N	20W	LAKE
102				2	19N	20W	LAKE
103				3	19N	20W	LAKE
104				6	19N	20W	LAKE
105				8 9	19N 19N	20W 20W	LAKE LAKE
106 107				10	19N	20W	LAKE
107				11	19N	20W	LAKE
109				14	19N	20W	LAKE
110				15	19N	20W	LAKE
111				16	19N	20W	LAKE
112				17	19N	20W	LAKE
113				19	19N	20W	LAKE
114				20	19N	20W	LAKE
115				23	19N	20W	LAKE
116				24	19N	20W	LAKE
117				25	19N	20W	LAKE
118				33	19N	20W	LAKE
119				35	19N	20W	LAKE
120				36	19N	20W	LAKE
121				11	19N	21W	LAKE
122				12	19N	21W	LAKE
123				27	19N	21W	LAKE
124				28	19N	21W	LAKE
125				33	19N	21W	LAKE
126				19	20N	18W	LAKE
127				30	20N	18W	LAKE
128				31	20N	18W	LAKE
129				32	20N	18W	LAKE
130				13	20N	19W	LAKE
131				14	20N	19W	LAKE
132 133				15 16	20N 20N	19W 19W	LAKE LAKE
134				17	20N	19W	LAKE
135				19	20N	19W	LAKE
136				20	20N	19W	LAKE
137				21	20N	19W	LAKE
138				23	20N	19W	LAKE
139				24	20N	19W	LAKE
140				25	20N	19W	LAKE
141				26	20N	19W	LAKE
142				27	20N	19W	LAKE
143				29	20N	19W	LAKE
144				30	20N	19W	LAKE
145				31	20N	19W	LAKE
146				32	20N	19W	LAKE
147				33	20N	19W	LAKE
148				36	20N	19W	LAKE
149				16	20N	20W	LAKE
150				25	20N	20W	LAKE
151				27	20N	20W	LAKE
152				28	20N	20W	LAKE
153				33	20N	20W	LAKE
154				34	20N	20W	LAKE
155				35	20N	20W	LAKE
156				36	20N	20W	LAKE

V1.2022_0309 APPENDIX 16 Page 4 of 4

Remarks:

THE MAP DATA SOURCE FOR PLACE OF USE AND POINT OF DIVERSION FOR THIS WATER RIGHT ARE CONTAINED IN A GIS DATABASE FILE ENTITLED "CSKT-MT WATER RIGHTS COMPACT." THIS FILE MAY BE DOWNLOADED FROM THE MONTANA STATE LIBRARY (NRIS.MT.GOV) OR OBTAINED IN HARDCOPY FORM FROM THE OFFICE OF THE ENGINEER OF THE FLATHEAD RESERVATION WATER MANAGEMENT BOARD

THIS WATER RIGHT CANNOT BE EXERCISED TO MAKE A CALL ON ANY WATER RIGHT THAT WAS IN EXISTENCE AS OF THE EFFECTIVE DATE OF THE WATER RIGHTS COMPACT AMONG THE CONFEDERATED SALISH AND KOOTENAI TRIBES, THE STATE OF MONTANA AND THE UNITED STATES OF AMERICA THAT IS OPERATING WITHIN THE LAWFUL PARAMETERS OF THAT WATER RIGHT.

THE EXERCISE OF THIS WATER RIGHT IS SUBJECT TO THE TERMS AND CONDITIONS OF THE WATER RIGHTS COMPACT ENTERED INTO BY THE CONFEDERATED SALISH AND KOOTENAI TRIBES, THE STATE OF MONTANA, AND THE UNITED STATES OF AMERICA.

THE EXERCISE OF THIS WATER RIGHT CANNOT EXTEND TO REQUIRING THE USE OF ANY OTHER WATER RIGHT SO AS TO MAKE WATER AVAILABLE TO SATISFY THIS WATER RIGHT.

THE PLACES OF USE AND POINTS OF DIVERSION FOR THIS WATER RIGHT ARE NATURAL WETLANDS WHOSE PERIMETERS ARE DEMARCATED ON THE MAP(S) ASSOCIATED WITH THIS WATER RIGHT.

SEE 30052666 MAP EXHIBIT(S) 1 THROUGH 18.

THIS WATER RIGHT HAS NO ARTIFICIAL MEANS OF DIVERSION OR CONTROL OF WATER THAT CAN BE USED TO CONTROL, MANIPULATE OR OTHERWISE AFFECT THE WATER SUPPLY, WETTED BOUNDARY PERIMETER, OR DURATION OF WATER INUNDATION OF THE WETLANDS.

STATE OF MONTANA DEPARTMENT OF NATURAL RESOURCES AND CONSERVATION

1424 9TH AVENUE P.O.BOX 201601 HELENA, MONTANA 59620-1601

GENERAL ABSTRACT

Water Right Number: 76LJ 30052667 COMPACT

Version: 1 -- ORIGINAL RIGHT

Version Status:

Owners: USA (DEPT OF INTERIOR BUREAU OF INDIAN AFF)

IN TRUST FOR CONFEDERATED SALISH & KOOTENAI

TRIBES

OF MONTANA

911 NE 11TH AVENUE PORTLAND, OR 97232-4169

ALL COMMUNICATION SHALL BE COPIED TO THE CSKT TRIBAL CHAIRMAN AS THE

BENEFICIAL OWNER AT PO BOX 278, PABLO, MT 59855-0278.

Priority Date: TIME IMMEMORIAL

Purpose (use): WETLAND

Maximum Flow Rate:

NO FLOW RATE IS DEFINED FOR THIS INWETLAND WATER RIGHT.

Maximum Volume:

THIS WATER RIGHT IS FOR ALL NATURALLY OCCURRING SURFACE AND

GROUNDWATER FOR THESE WETLANDS.

Maximum Acres: 339.19

Source Name: WETLAND

Source Type: ALL NATURALLY OCCURING WATER

THE SOURCE IS WETLANDS TRIBUTARY TO FLATHEAD RIVER (FLATHEAD

LAKE).

Point of Diversion and Means of Diversion:

Period of Diversion: JANUARY 1 TO DECEMBER 31

Diversion Means: INWETLAND **Diversion Type:** PRIMARY

THE POINT OF DIVERSION IS THE SAME AS THE PLACE OF USE.

Period of Use: JANUARY 1 to DECEMBER 31

Place of Use:

1000 01 000.							
<u>ID</u>	Acres	Govt Lot	Qtr Sec	<u>Sec</u>	<u>Twp</u>	Rge	County
1				6	22N	18W	LAKE
2				1	22N	19W	LAKE
3				5	22N	19W	LAKE
4				17	22N	19W	LAKE
5				2	22N	20W	LAKE
6				19	23N	18W	LAKE
7				19	23N	19W	LAKE
8				20	23N	19W	LAKE
9				21	23N	19W	LAKE
10				24	23N	19W	LAKE
11				29	23N	19W	LAKE
12				30	23N	19W	LAKE
13				32	23N	19W	LAKE
14				33	23N	19W	LAKE
15				34	23N	19W	LAKE
16				36	23N	19W	LAKE
17				3	23N	20W	LAKE
18				4	23N	20W	LAKE
19				5	23N	20W	LAKE
20				6	23N	20W	LAKE
21				7	23N	20W	LAKE
22				9	23N	20W	LAKE
23				10	23N	20W	LAKE
24				11	23N	20W	LAKE
25				21	23N	20W	LAKE
26				28	23N	20W	LAKE

PROPOSED.V1.2015

Place of Use:

ID.	A	C4 T -4	O4 C	C	лг	D	C4
<u>ID</u>	<u>Acres</u>	Govt Lot	Qtr Sec	Sec	Twp	Rge	County
27				29	23N	20W	LAKE
28				35	23N	20W	LAKE
29				36	23N	20W	LAKE
30				1	23N	21W	LAKE
31				2	23N	21W	LAKE
32				3	23N	21W	LAKE
33				9	23N	21W	LAKE
34				10	23N	21W	LAKE
35				11	23N	21W	LAKE
36				14	23N	21W	LAKE
37				17	23N	21W	LAKE
38				20	23N	21W	LAKE
39				18	24N	18W	LAKE
40				31	24N	18W	LAKE
41				1	24N	19W	LAKE
42				10	24N	19W	LAKE
43				13	24N	19W	LAKE
44				15	24N	19W	LAKE
45				23	24N	19W	LAKE
46				31	24N	20W	LAKE
47				2	24N	21W	LAKE
48				3	24N	21W	LAKE
49				4	24N	21W	LAKE
50				5	24N	21W	LAKE
51				7	24N	21W	LAKE
52				9	24N	21W	LAKE
53				10	24N	21W	LAKE
54				19	24N	21W	LAKE
55				25	24N	21W	LAKE
56				35	24N	21W	LAKE
57				1	24N	22W	LAKE
58				11	24N	22W	LAKE
59				13	24N	22W	LAKE
60				24	24N	22W	LAKE
61				25	24N	22W	LAKE
62				31	25N	21W	LAKE
63				32	25N	21W	LAKE
64				35	25N	22W	LAKE
					= "		

Remarks:

THE MAP DATA SOURCE FOR PLACE OF USE AND POINT OF DIVERSION FOR THIS WATER RIGHT ARE CONTAINED IN A GIS DATABASE FILE ENTITLED "CSKT-MT WATER RIGHTS COMPACT." THIS FILE MAY BE DOWNLOADED FROM THE MONTANA STATE LIBRARY (NRIS.MT.GOV) OR OBTAINED IN HARDCOPY FORM FROM THE OFFICE OF THE ENGINEER OF THE FLATHEAD RESERVATION WATER MANAGEMENT BOARD.

THIS WATER RIGHT CANNOT BE EXERCISED TO MAKE A CALL ON ANY WATER RIGHT THAT WAS IN EXISTENCE AS OF THE EFFECTIVE DATE OF THE WATER RIGHTS COMPACT AMONG THE CONFEDERATED SALISH AND KOOTENAI TRIBES, THE STATE OF MONTANA AND THE UNITED STATES OF AMERICA THAT IS OPERATING WITHIN THE LAWFUL PARAMETERS OF THAT WATER RIGHT.

THE PLACES OF USE AND POINTS OF DIVERSION FOR THIS WATER RIGHT ARE NATURAL WETLANDS WHOSE PERIMETERS ARE DEMARCATED ON THE MAP(S) ASSOCIATED WITH THIS WATER RIGHT.

THE EXERCISE OF THIS WATER RIGHT CANNOT EXTEND TO REQUIRING THE USE OF ANY OTHER WATER RIGHT SO AS TO MAKE WATER AVAILABLE TO SATISFY THIS WATER RIGHT.

SEE 30052667 MAP EXHIBIT(S) 1 THROUGH 15.

THE EXERCISE OF THIS WATER RIGHT IS SUBJECT TO THE TERMS AND CONDITIONS OF THE WATER RIGHTS COMPACT ENTERED INTO BY THE CONFEDERATED SALISH AND KOOTENAI TRIBES, THE STATE OF MONTANA, AND THE UNITED STATES OF AMERICA.

THIS WATER RIGHT HAS NO ARTIFICIAL MEANS OF DIVERSION OR CONTROL OF WATER THAT CAN BE USED TO CONTROL, MANIPULATE OR OTHERWISE AFFECT THE WATER SUPPLY, WETTED BOUNDARY PERIMETER, OR DURATION OF WATER INUNDATION OF THE WETLANDS.

Compact Appendix 17: High Mountain Lakes Abstracts

Page 1 of 2

STATE OF MONTANA DEPARTMENT OF NATURAL RESOURCES AND CONSERVATION

1424 9TH AVENUE P.O.BOX 201601 HELENA, MONTANA 59620-1601

GENERAL ABSTRACT

Water Right Number: 76L 30052668 COMPACT

Version: 1 -- ORIGINAL RIGHT

Version Status:

USA (DEPT OF INTERIOR BUREAU OF INDIAN AFF) **Owners:**

IN TRUST FOR CONFEDERATED SALISH & KOOTENAI

TRIBES

OF MONTANA

911 NE 11TH AVENUE PORTLAND, OR 97232-4169

ALL COMMUNICATION SHALL BE COPIED TO THE CSKT TRIBAL CHAIRMAN AS THE

BENEFICIAL OWNER AT PO BOX 278, PABLO, MT 59855-0278.

Priority Date: TIME IMMEMORIAL Purpose (use): FISH AND WILDLIFE

Maximum Flow Rate:

NO FLOW RATE IS DEFINED FOR THIS HIGH MOUNTAIN LAKE WATER RIGHT.

Maximum Volume:

THIS WATER RIGHT IS FOR ALL NATURALLY OCCURRING SURFACE AND

GROUNDWATER FOR THESE LAKES.

Source Name: CAMAS CREEK

> ALL NATURALLY OCCURING WATER **Source Type:**

> > SOURCE LOCATED WITHIN AN INTERIOR DRAINAGE.

THE SOURCE IS HIGH MOUNTAIN LAKES TRIBUTARY TO CAMAS CREEK. THESE

LAKE(S) INCLUDE RAINBOW (DOG) LAKE.

Point of Diversion and Means of Diversion:

ID **Govt Lot** Qtr Sec <u>Sec</u> **Twp** Rge County 1 SANDERS

Period of Diversion: JANUARY 1 TO DECEMBER 31

Diversion Means: INI AKE **Diversion Type: PRIMARY**

THE POINT OF DIVERSION IS THE SAME AS THE PLACE OF USE.

Period of Use: JANUARY 1 to DECEMBER 31

Place of Use:

$\underline{\mathbf{ID}}$	Acres	Govt Lot	Qtr Sec	<u>Sec</u>	<u>Twp</u>	Rge	County
1				2	20N	25W	SANDERS
2				3	20N	25W	SANDERS
3				4	20N	25W	SANDERS
4				35	21N	25W	SANDERS
5				36	21N	25W	SANDERS

Remarks:

THE MAP DATA SOURCE FOR PLACE OF USE AND POINT OF DIVERSION FOR THIS WATER RIGHT ARE CONTAINED IN A GIS DATABASE FILE ENTITLED "CSKT-MT WATER RIGHTS COMPACT." THIS FILE MAY BE DOWNLOADED FROM THE MONTANA STATE LIBRARY (NRIS.MT.GOV) OR OBTAINED IN HARDCOPY FORM FROM THE OFFICE OF THE ENGINEER OF THE FLATHEAD RESERVATION WATER MANAGEMENT BOARD.

THIS WATER RIGHT CANNOT BE EXERCISED TO MAKE A CALL ON ANY WATER RIGHT THAT WAS IN EXISTENCE AS OF THE EFFECTIVE DATE OF THE WATER RIGHTS COMPACT AMONG THE CONFEDERATED SALISH AND KOOTENAI TRIBES, THE STATE OF MONTANA AND THE UNITED STATES OF AMERICA THAT IS OPERATING WITHIN THE LAWFUL PARAMETERS OF THAT WATER RIGHT.

THIS WATER RIGHT HAS NO ARTIFICIAL MEANS OF DIVERSION OR CONTROL OF WATER THAT CAN BE USED TO CONTROL, MANIPULATE OR OTHERWISE AFFECT THE WATER SUPPLY, WETTED BOUNDARY PERIMETER, OR DURATION OF WATER INUNDATION OF THE LAKES.

SEE 30052668 MAP EXHIBIT(S) 1.

THE PLACES OF USE AND POINTS OF DIVERSION FOR THIS WATER RIGHT ARE LAKES WHOSE PERIMETERS ARE DEMARCATED ON THE MAP(S) ASSOCIATED WITH THIS WATER RIGHT.

PROPOSED.V1.2015

V1.2022_0309 APPENDIX 17 Page 2 of 2

Remarks:

THE EXERCISE OF THIS WATER RIGHT CANNOT EXTEND TO REQUIRING THE USE OF ANY OTHER WATER RIGHT SO AS TO MAKE WATER AVAILABLE TO SATISFY THIS WATER RIGHT.

THE EXERCISE OF THIS WATER RIGHT IS SUBJECT TO THE TERMS AND CONDITIONS OF THE WATER RIGHTS COMPACT ENTERED INTO BY THE CONFEDERATED SALISH AND KOOTENAI TRIBES, THE STATE OF MONTANA, AND THE UNITED STATES OF AMERICA.

Category: HIGHMOUNTAINLAKES

V1.2022_0309 **APPENDIX 17**

Page 1 of 2

STATE OF MONTANA DEPARTMENT OF NATURAL RESOURCES AND CONSERVATION

1424 9TH AVENUE P.O.BOX 201601 HELENA, MONTANA 59620-1601

GENERAL ABSTRACT

Water Right Number: 76L 30052669 COMPACT

Version: 1 -- ORIGINAL RIGHT

Version Status:

USA (DEPT OF INTERIOR BUREAU OF INDIAN AFF) **Owners:**

IN TRUST FOR CONFEDERATED SALISH & KOOTENAI

TRIBES

OF MONTANA

911 NE 11TH AVENUE PORTLAND, OR 97232-4169

ALL COMMUNICATION SHALL BE COPIED TO THE CSKT TRIBAL CHAIRMAN AS THE

BENEFICIAL OWNER AT PO BOX 278, PABLO, MT 59855-0278.

Priority Date: TIME IMMEMORIAL Purpose (use): FISH AND WILDLIFE

Maximum Flow Rate:

NO FLOW RATE IS DEFINED FOR THIS HIGH MOUNTAIN LAKE WATER RIGHT.

Maximum Volume:

THIS WATER RIGHT IS FOR ALL NATURALLY OCCURRING SURFACE AND

GROUNDWATER FOR THESE LAKES.

Source Name: CROW CREEK

> ALL NATURALLY OCCURING WATER **Source Type:**

> > THE SOURCE IS HIGH MOUNTAIN LAKES TRIBUTARY TO CROW CREEK. THESE LAKE(S) INCLUDE 62 UNNAMED LAKES, COURVILLE LAKE (2), CROW LAKE (4), LOST LAKE (3), MIDDLE CROW LAKE, MUD LAKE (4), NORTH CROW LAKE,

SCHWARZ LAKE, AND TERRACE LAKE.

Point of Diversion and Means of Diversion:

<u>ID</u> Govt Lot Qtr Sec <u>Sec</u> **Twp** Rge County 1 **LAKE**

Period of Diversion: JANUARY 1 TO DECEMBER 31

Diversion Means: INLAKE Diversion Type: PRIMARY

THE POINT OF DIVERSION IS THE SAME AS THE PLACE OF USE.

Period of Use: JANUARY 1 to DECEMBER 31

Place of Use: ID

<u>ID</u>	Acres	Govt Lot	Qtr Sec	<u>Sec</u>	Twp	Rge	County
1				5	20N	18W	LAKE
2				6	20N	18W	LAKE
3				7	20N	18W	LAKE
4				8	20N	18W	LAKE
5				18	20N	18W	LAKE
6				1	20N	19W	LAKE
7				10	20N	19W	LAKE
8				12	20N	19W	LAKE
9				13	20N	19W	LAKE
10				7	21N	18W	LAKE
11				8	21N	18W	LAKE
12				17	21N	18W	LAKE
13				18	21N	18W	LAKE
14				19	21N	18W	LAKE
15				20	21N	18W	LAKE
16				29	21N	18W	LAKE
17				30	21N	18W	LAKE
18				31	21N	18W	LAKE
19				32	21N	18W	LAKE
20				1	21N	19W	LAKE
21				2	21N	19W	LAKE
22				11	21N	19W	LAKE
23				12	21N	19W	LAKE
24				24	21N	19W	LAKE
25				25	21N	19W	LAKE

Place of Use:

$\overline{\mathbf{ID}}$	Acres	Govt Lot	Qtr Sec	<u>Sec</u>	<u>Twp</u>	Rge	County
26				36	21N	19W	LAKE
27				11	22N	19W	LAKE
28				13	22N	19W	LAKE
29				24	22N	19W	LAKE
30				25	22N	19W	LAKE
31				26	22N	19W	LAKE
32				35	22N	19W	LAKE
33				36	22N	19W	LAKE

Remarks:

THE MAP DATA SOURCE FOR PLACE OF USE AND POINT OF DIVERSION FOR THIS WATER RIGHT ARE CONTAINED IN A GIS DATABASE FILE ENTITLED "CSKT-MT WATER RIGHTS COMPACT." THIS FILE MAY BE DOWNLOADED FROM THE MONTANA STATE LIBRARY (NRIS.MT.GOV) OR OBTAINED IN HARDCOPY FORM FROM THE OFFICE OF THE ENGINEER OF THE FLATHEAD RESERVATION WATER MANAGEMENT BOARD.

THIS WATER RIGHT CANNOT BE EXERCISED TO MAKE A CALL ON ANY WATER RIGHT THAT WAS IN EXISTENCE AS OF THE EFFECTIVE DATE OF THE WATER RIGHTS COMPACT AMONG THE CONFEDERATED SALISH AND KOOTENAI TRIBES, THE STATE OF MONTANA AND THE UNITED STATES OF AMERICA THAT IS OPERATING WITHIN THE LAWFUL PARAMETERS OF THAT WATER RIGHT.

SEE 30052669 MAP EXHIBIT(S) 1 THROUGH 5.

THE EXERCISE OF THIS WATER RIGHT IS SUBJECT TO THE TERMS AND CONDITIONS OF THE WATER RIGHTS COMPACT ENTERED INTO BY THE CONFEDERATED SALISH AND KOOTENAI TRIBES, THE STATE OF MONTANA, AND THE UNITED STATES OF AMERICA.

THE PLACES OF USE AND POINTS OF DIVERSION FOR THIS WATER RIGHT ARE LAKES WHOSE PERIMETERS ARE DEMARCATED ON THE MAP(S) ASSOCIATED WITH THIS WATER RIGHT.

THE EXERCISE OF THIS WATER RIGHT CANNOT EXTEND TO REQUIRING THE USE OF ANY OTHER WATER RIGHT SO AS TO MAKE WATER AVAILABLE TO SATISFY THIS WATER RIGHT.

THIS WATER RIGHT HAS NO ARTIFICIAL MEANS OF DIVERSION OR CONTROL OF WATER THAT CAN BE USED TO CONTROL, MANIPULATE OR OTHERWISE AFFECT THE WATER SUPPLY, WETTED BOUNDARY PERIMETER, OR DURATION OF WATER INUNDATION OF THE LAKES.

Category: HIGHMOUNTAINLAKES

V1.2022_0309 APPENDIX 17 Page 1 of 2

STATE OF MONTANA
DEPARTMENT OF NATURAL RESOURCES AND CONSERVATION

1424 9TH AVENUE P.O.BOX 201601 HELENA, MONTANA 59620-1601

GENERAL ABSTRACT

Water Right Number: 76L 30052670 COMPACT

Version: 1 -- ORIGINAL RIGHT

Version Status:

Owners: USA (DEPT OF INTERIOR BUREAU OF INDIAN AFF)

IN TRUST FOR CONFEDERATED SALISH & KOOTENAI

TRIBES

OF MONTANA

911 NE 11TH AVENUE PORTLAND, OR 97232-4169

ALL COMMUNICATION SHALL BE COPIED TO THE CSKT TRIBAL CHAIRMAN AS THE

BENEFICIAL OWNER AT PO BOX 278, PABLO, MT 59855-0278.

Priority Date: TIME IMMEMORIAL
Purpose (use): FISH AND WILDLIFE

Maximum Flow Rate:

NO FLOW RATE IS DEFINED FOR THIS HIGH MOUNTAIN LAKE WATER RIGHT.

Maximum Volume:

THIS WATER RIGHT IS FOR ALL NATURALLY OCCURRING SURFACE AND

GROUNDWATER FOR THESE LAKES.

Source Name: FLATHEAD RIVER

Source Type: ALL NATURALLY OCCURING WATER

THE SOURCE IS HIGH MOUNTAIN LAKES TRIBUTARY TO FLATHEAD RIVER. THESE LAKE(S) INCLUDE 10 UNNAMED LAKES AND THREE LAKES (3).

Point of Diversion and Means of Diversion:

<u>ID</u> <u>Govt Lot</u> <u>Qtr Sec</u> <u>Sec</u> <u>Twp</u> <u>Rge</u> <u>County</u> 1 SANDERS

Period of Diversion: JANUARY 1 TO DECEMBER 31

Diversion Means: INLAKE **Diversion Type:** PRIMARY

THE POINT OF DIVERSION IS THE SAME AS THE PLACE OF USE.

Period of Use: JANUARY 1 to DECEMBER 31

Place of Use:

<u> 110</u>	Acres Govt Lot	<u>Qtr Sec</u>	<u>Sec</u>	Twp	<u> Rge</u>	County
1			20	17N	22W	SANDERS
2			27	17N	22W	SANDERS
3			28	17N	22W	SANDERS
4			35	17N	22W	SANDERS
5			5	17N	23W	SANDERS
6			6	17N	23W	SANDERS
7			8	17N	23W	SANDERS
8			1	17N	24W	SANDERS

Remarks:

THE MAP DATA SOURCE FOR PLACE OF USE AND POINT OF DIVERSION FOR THIS WATER RIGHT ARE CONTAINED IN A GIS DATABASE FILE ENTITLED "CSKT-MT WATER RIGHTS COMPACT." THIS FILE MAY BE DOWNLOADED FROM THE MONTANA STATE LIBRARY (NRIS.MT.GOV) OR OBTAINED IN HARDCOPY FORM FROM THE OFFICE OF THE ENGINEER OF THE FLATHEAD RESERVATION WATER MANAGEMENT BOARD.

THIS WATER RIGHT CANNOT BE EXERCISED TO MAKE A CALL ON ANY WATER RIGHT THAT WAS IN EXISTENCE AS OF THE EFFECTIVE DATE OF THE WATER RIGHTS COMPACT AMONG THE CONFEDERATED SALISH AND KOOTENAI TRIBES, THE STATE OF MONTANA AND THE UNITED STATES OF AMERICA THAT IS OPERATING WITHIN THE LAWFUL PARAMETERS OF THAT WATER RIGHT.

THIS WATER RIGHT HAS NO ARTIFICIAL MEANS OF DIVERSION OR CONTROL OF WATER THAT CAN BE USED TO CONTROL, MANIPULATE OR OTHERWISE AFFECT THE WATER SUPPLY, WETTED BOUNDARY PERIMETER, OR DURATION OF WATER INUNDATION OF THE LAKES.

V1.2022_0309 APPENDIX 17

Page 2 of 2

Remarks:

THE EXERCISE OF THIS WATER RIGHT IS SUBJECT TO THE TERMS AND CONDITIONS OF THE WATER RIGHTS COMPACT ENTERED INTO BY THE CONFEDERATED SALISH AND KOOTENAI TRIBES, THE STATE OF MONTANA, AND THE UNITED STATES OF AMERICA.

THE PLACES OF USE AND POINTS OF DIVERSION FOR THIS WATER RIGHT ARE LAKES WHOSE PERIMETERS ARE DEMARCATED ON THE MAP(S) ASSOCIATED WITH THIS WATER RIGHT.

THE EXERCISE OF THIS WATER RIGHT CANNOT EXTEND TO REQUIRING THE USE OF ANY OTHER WATER RIGHT SO AS TO MAKE WATER AVAILABLE TO SATISFY THIS WATER RIGHT.

SEE 30052670 MAP EXHIBIT(S) 1 THROUGH 3.

Category: HIGHMOUNTAINLAKES

V1.2022_0309 APPENDIX 17 Page 1 of 2

STATE OF MONTANA

DEPARTMENT OF NATURAL RESOURCES AND CONSERVATION

1424 9TH AVENUE P.O.BOX 201601 HELENA, MONTANA 59620-1601

GENERAL ABSTRACT

Water Right Number: 76LJ 30052671 COMPACT

Version: 1 -- ORIGINAL RIGHT

Version Status:

Owners: USA (DEPT OF INTERIOR BUREAU OF INDIAN AFF)

IN TRUST FOR CONFEDERATED SALISH & KOOTENAI

TRIBES

OF MONTANA

911 NE 11TH AVENUE PORTLAND, OR 97232-4169

ALL COMMUNICATION SHALL BE COPIED TO THE CSKT TRIBAL CHAIRMAN AS THE

BENEFICIAL OWNER AT PO BOX 278, PABLO, MT 59855-0278.

Priority Date: TIME IMMEMORIAL
Purpose (use): FISH AND WILDLIFE

Maximum Flow Rate:

NO FLOW RATE IS DEFINED FOR THIS HIGH MOUNTAIN LAKE WATER RIGHT.

Maximum Volume:

THIS WATER RIGHT IS FOR ALL NATURALLY OCCURRING SURFACE AND

GROUNDWATER FOR THESE LAKES.

Source Name: FLATHEAD RIVER (FLATHEAD LAKE)

Source Type: ALL NATURALLY OCCURING WATER

THE SOURCE IS HIGH MOUNTAIN LAKES TRIBUTARY TO FLATHEAD RIVER (FLATHEAD LAKE). THESE LAKE(S) INCLUDE 1 UNNAMED LAKE AND BLACK

LAKE.

Point of Diversion and Means of Diversion:

Period of Diversion: JANUARY 1 TO DECEMBER 31

Diversion Means: INLAKE
Diversion Type: PRIMARY

THE POINT OF DIVERSION IS THE SAME AS THE PLACE OF USE.

Period of Use: JANUARY 1 to DECEMBER 31

Place of Use:

<u> 110</u>	<u>Acres</u>	Govt Lot	<u>Qtr Sec</u>	<u>Sec</u>	<u>Twp</u>	<u>Rge</u>	County	
1				1	24N	19W	LAKE	
2				5	24N	21W	LAKE	
3				8	24N	21W	LAKE	

Remarks:

THE MAP DATA SOURCE FOR PLACE OF USE AND POINT OF DIVERSION FOR THIS WATER RIGHT ARE CONTAINED IN A GIS DATABASE FILE ENTITLED "CSKT-MT WATER RIGHTS COMPACT." THIS FILE MAY BE DOWNLOADED FROM THE MONTANA STATE LIBRARY (NRIS.MT.GOV) OR OBTAINED IN HARDCOPY FORM FROM THE OFFICE OF THE ENGINEER OF THE FLATHEAD RESERVATION WATER MANAGEMENT BOARD.

THIS RIGHT CANNOT BE EXERCISED TO MAKE A CALL AGAINST WATER RIGHT(S) 76LJ 147267-00 WHEN SAID WATER RIGHT(S) ARE OPERATING WITHIN THE LAWFUL PARAMETERS OF SAID WATER RIGHT(S).

THIS WATER RIGHT HAS NO ARTIFICIAL MEANS OF DIVERSION OR CONTROL OF WATER THAT CAN BE USED TO CONTROL, MANIPULATE OR OTHERWISE AFFECT THE WATER SUPPLY, WETTED BOUNDARY PERIMETER, OR DURATION OF WATER INUNDATION OF THE LAKES.

THE PLACES OF USE AND POINTS OF DIVERSION FOR THIS WATER RIGHT ARE LAKES WHOSE PERIMETERS ARE DEMARCATED ON THE MAP(S) ASSOCIATED WITH THIS WATER RIGHT.

THE EXERCISE OF THIS WATER RIGHT IS SUBJECT TO THE TERMS AND CONDITIONS OF THE WATER RIGHTS COMPACT ENTERED INTO BY THE CONFEDERATED SALISH AND KOOTENAI TRIBES, THE STATE OF MONTANA, AND THE UNITED STATES OF AMERICA.

SEE 30052671 MAP EXHIBIT(S) 1.

March 8, 2022 76LJ 30052671 Category: HIGHMOUNTAINLAKES

V1.2022_0309 APPENDIX 17 Page 2 of 2

Remarks:

THE EXERCISE OF THIS WATER RIGHT CANNOT EXTEND TO REQUIRING THE USE OF ANY OTHER WATER RIGHT SO AS TO MAKE WATER AVAILABLE TO SATISFY THIS WATER RIGHT.

STATE OF MONTANA

DEPARTMENT OF NATURAL RESOURCES AND CONSERVATION

1424 9TH AVENUE P.O.BOX 201601 HELENA, MONTANA 59620-1601

GENERAL ABSTRACT

Water Right Number: 76L 30052672 COMPACT

Version: 1 -- ORIGINAL RIGHT

Version Status:

Owners: USA (DEPT OF INTERIOR BUREAU OF INDIAN AFF)

IN TRUST FOR CONFEDERATED SALISH & KOOTENAI

TRIBES

OF MONTANA

911 NE 11TH AVENUE PORTLAND, OR 97232-4169

ALL COMMUNICATION SHALL BE COPIED TO THE CSKT TRIBAL CHAIRMAN AS THE

BENEFICIAL OWNER AT PO BOX 278, PABLO, MT 59855-0278.

Priority Date: TIME IMMEMORIAL
Purpose (use): FISH AND WILDLIFE

Maximum Flow Rate:

NO FLOW RATE IS DEFINED FOR THIS HIGH MOUNTAIN LAKE WATER RIGHT.

Maximum Volume:

THIS WATER RIGHT IS FOR ALL NATURALLY OCCURRING SURFACE AND

GROUNDWATER FOR THESE LAKES.

Source Name: JOCKO RIVER

Source Type: ALL NATURALLY OCCURING WATER

THE SOURCE IS HIGH MOUNTAIN LAKES TRIBUTARY TO JOCKO RIVER. THESE LAKE(S) INCLUDE 124 UNNAMED LAKES, BLACKTAIL LAKE, BOLES MEADOWS, BUCK LAKE, CHACOYA LAKE, COLD CREEK LAKES (2), CRAZY FISH LAKE, DRY LAKE, EAGLE LAKE (2), FINLEY LAKES (7), FLOYD LAKE, HIDDEN LAKES, MOE MCCLURE LAKE, LOST SHEEP LAKE, LOUIE LAKE, LOWER RIDDELL/GRIZZLY LAKE, MAD BULL LAKE, MARMOT LAKE, MEADOW LAKE, SA-OL-SOOTH, SCENIC LAKES (2), SUDDEN LAKE, SUMMIT LAKE, SUNSET LAKE, TWIN LAKES,

UPPER RIDDELL/GRIZZLY LAKE, WAPITI LAKE, WHITE HORSE LAKE, AND

YELLOW LAKE.

Point of Diversion and Means of Diversion:

IDGovt LotQtr SecSecTwpRgeCounty1LAKE

Period of Diversion: JANUARY 1 TO DECEMBER 31

Diversion Means: INLAKE **Diversion Type:** PRIMARY

2 MISSOULA

Period of Diversion: JANUARY 1 TO DECEMBER 31

Diversion Means: INLAKE **Diversion Type:** PRIMARY

3 SANDERS

Period of Diversion: JANUARY 1 TO DECEMBER 31

Diversion Means: INLAKE **Diversion Type:** PRIMARY

THE POINT OF DIVERSION IS THE SAME AS THE PLACE OF USE.

Period of Use: JANUARY 1 to DECEMBER 31

Place of Use:

$\underline{\mathbf{ID}}$	Acres	Govt Lot	Qtr Sec	<u>Sec</u>	Twp	Rge	County
1				6	14N	19W	MISSOULA
2				3	15N	17W	MISSOULA
3				4	15N	17W	MISSOULA
4				5	15N	17W	MISSOULA
5				2	15N	18W	MISSOULA
6				3	15N	18W	MISSOULA
7				6	15N	18W	MISSOULA
8				1	15N	19W	MISSOULA
9				2	15N	19W	MISSOULA

Page 2 of 3

Place	of	Use:
--------------	----	------

Place of Use:							
<u>ID</u>	Acres	Govt Lot	Qtr Sec	<u>Sec</u>	Twp	Rge	County
10				11	15N	19W	MISSOULA
11				14	15N	19W	MISSOULA
12				15	15N	19W	MISSOULA
13				3	16N	17W	MISSOULA
14				8	16N	17W	MISSOULA
15				14	16N	17W	MISSOULA
16				15	16N	17W	MISSOULA
17				18	16N	17W	MISSOULA
18				19	16N	17W	MISSOULA
19				22	16N	17W	MISSOULA
20				24	16N	17W	MISSOULA
21				25	16N	17W	MISSOULA
22				33	16N	17W	MISSOULA
23				34	16N	17W	MISSOULA
24				1	16N	18W	MISSOULA
25				2	16N	18W	MISSOULA
26				3	16N	18W	MISSOULA
27				4	16N	18W	MISSOULA
28				5	16N	18W	MISSOULA
29				8	16N	18W	MISSOULA
30				9	16N	18W	MISSOULA
31				10	16N	18W	MISSOULA
32				11	16N	18W	MISSOULA
33				12	16N	18W	MISSOULA
33 34				13	16N	18W	MISSOULA
				14			
35 36				15	16N 16N	18W 18W	MISSOULA MISSOULA
36 37				16	16N	18W	MISSOULA
							MISSOULA
38				19	16N	18W	
39				20	16N	18W	MISSOULA
40				21	16N	18W	MISSOULA
41				24	16N	18W	MISSOULA
42				26	16N	18W	MISSOULA
43				27	16N	18W	MISSOULA
44				28	16N	18W	MISSOULA
45				29	16N	18W	MISSOULA
46				30	16N	18W	MISSOULA
47				31	16N	18W	MISSOULA
48				32	16N	18W	MISSOULA
49				33	16N	18W	MISSOULA
50				34	16N	18W	MISSOULA
51				35	16N	18W	MISSOULA
52				36	16N	18W	MISSOULA
53				25	16N	19W	MISSOULA
54				27	16N	19W	MISSOULA
55				36	16N	19W	MISSOULA
56				2	16N	22W	SANDERS
57				11	16N	22W	SANDERS
58				12	16N	22W	SANDERS
59				2	17N	17W	MISSOULA
60				3	17N	17W	MISSOULA
61				6	17N	17W	MISSOULA
62				15	17N	17W	MISSOULA
63				16	17N	17W	MISSOULA
64				28	17N	17W	MISSOULA
65				1	17N	18W	LAKE
66				2	17N	18W	LAKE
67				3	17N	18W	LAKE
68				8	17N	18W	LAKE
69				9	17N	18W	LAKE
70				15	17N	18W	LAKE
71				16	17N	18W	LAKE
72				17	17N	18W	LAKE
73				23	17N	18W	LAKE
74				27	18N	17W	MISSOULA
75				28	18N	17W	MISSOULA
76				31	18N	17W	MISSOULA
77				32	18N	17W	MISSOULA
78				33	18N	17W	MISSOULA

Place of Use:

<u>ID</u>	Acres Govt Lot	Qtr Sec	<u>Sec</u>	<u>Twp</u>	Rge	County
79			34	18N	17W	MISSOULA
80			35	18N	17W	MISSOULA
81			26	18N	18W	LAKE
82			34	18N	18W	LAKE
83			35	18N	18W	LAKE
84			36	18N	18W	LAKE

Remarks:

THE MAP DATA SOURCE FOR PLACE OF USE AND POINT OF DIVERSION FOR THIS WATER RIGHT ARE CONTAINED IN A GIS DATABASE FILE ENTITLED "CSKT-MT WATER RIGHTS COMPACT." THIS FILE MAY BE DOWNLOADED FROM THE MONTANA STATE LIBRARY (NRIS.MT.GOV) OR OBTAINED IN HARDCOPY FORM FROM THE OFFICE OF THE ENGINEER OF THE FLATHEAD RESERVATION WATER MANAGEMENT BOARD.

THIS WATER RIGHT CANNOT BE EXERCISED TO MAKE A CALL ON ANY WATER RIGHT THAT WAS IN EXISTENCE AS OF THE EFFECTIVE DATE OF THE WATER RIGHTS COMPACT AMONG THE CONFEDERATED SALISH AND KOOTENAI TRIBES, THE STATE OF MONTANA AND THE UNITED STATES OF AMERICA THAT IS OPERATING WITHIN THE LAWFUL PARAMETERS OF THAT WATER RIGHT.

THE EXERCISE OF THIS WATER RIGHT IS SUBJECT TO THE TERMS AND CONDITIONS OF THE WATER RIGHTS COMPACT ENTERED INTO BY THE CONFEDERATED SALISH AND KOOTENAI TRIBES, THE STATE OF MONTANA, AND THE UNITED STATES OF AMERICA.

THE EXERCISE OF THIS WATER RIGHT CANNOT EXTEND TO REQUIRING THE USE OF ANY OTHER WATER RIGHT SO AS TO MAKE WATER AVAILABLE TO SATISFY THIS WATER RIGHT.

SEE 30052672 MAP EXHIBIT(S) 1.

THIS WATER RIGHT HAS NO ARTIFICIAL MEANS OF DIVERSION OR CONTROL OF WATER THAT CAN BE USED TO CONTROL, MANIPULATE OR OTHERWISE AFFECT THE WATER SUPPLY, WETTED BOUNDARY PERIMETER, OR DURATION OF WATER INUNDATION OF THE LAKES.

THE PLACES OF USE AND POINTS OF DIVERSION FOR THIS WATER RIGHT ARE LAKES WHOSE PERIMETERS ARE DEMARCATED ON THE MAP(S) ASSOCIATED WITH THIS WATER RIGHT.

Page 1 of 2

STATE OF MONTANA DEPARTMENT OF NATURAL RESOURCES AND CONSERVATION

1424 9TH AVENUE P.O.BOX 201601 HELENA, MONTANA 59620-1601

GENERAL ABSTRACT

Water Right Number: 76L 30052673 COMPACT

Version: 1 -- ORIGINAL RIGHT

Version Status:

Owners: USA (DEPT OF INTERIOR BUREAU OF INDIAN AFF)

IN TRUST FOR CONFEDERATED SALISH & KOOTENAI

TRIBES

OF MONTANA

911 NE 11TH AVENUE PORTLAND, OR 97232-4169

ALL COMMUNICATION SHALL BE COPIED TO THE CSKT TRIBAL CHAIRMAN AS THE

BENEFICIAL OWNER AT PO BOX 278, PABLO, MT 59855-0278.

Priority Date: TIME IMMEMORIAL
Purpose (use): FISH AND WILDLIFE

Maximum Flow Rate:

NO FLOW RATE IS DEFINED FOR THIS HIGH MOUNTAIN LAKE WATER RIGHT.

Maximum Volume:

THIS WATER RIGHT IS FOR ALL NATURALLY OCCURRING SURFACE AND

GROUNDWATER FOR THESE LAKES.

Source Name: MISSION CREEK

Source Type: ALL NATURALLY OCCURING WATER

THE SOURCE IS HIGH MOUNTAIN LAKES TRIBUTARY TO MISSION CREEK. THESE LAKE(S) INCLUDE 70 UNNAMED LAKES, ASHLEY LAKES (2), CLIFF LAKE, DISAPPOINTMENT LAKE (2), DRY LAKE, DUNCAN LAKE, FIRST LAKE, FROG LAKES, ICEFLOE LAKE, LAKE OF THE CLOUDS, LAKE OF THE STARS, LONG LAKE, LUCIFER LAKE, MOON LAKE, NO NAME LAKE, PICTURE LAKE, SONIELEM

LAKE, SUMMIT LAKE (3), AND TWIN LAKES.

Point of Diversion and Means of Diversion:

Period of Diversion: JANUARY 1 TO DECEMBER 31

Diversion Means: INLAKE **Diversion Type:** PRIMARY

THE POINT OF DIVERSION IS THE SAME AS THE PLACE OF USE.

Period of Use: JANUARY 1 to DECEMBER 31

Place of Use:

<u>ID</u>	Acres Govt Lot	<u>Qtr Sec</u>	<u>Sec</u>	<u>Twp</u>	<u>Rge</u>	County
1			8	17N	18W	LAKE
2			4	18N	18W	LAKE
3			5	18N	18W	LAKE
4			6	18N	18W	LAKE
5			8	18N	18W	LAKE
6			9	18N	18W	LAKE
7			16	18N	18W	LAKE
8			17	18N	18W	LAKE
9			18	18N	18W	LAKE
10			20	18N	18W	LAKE
11			21	18N	18W	LAKE
12			22	18N	18W	LAKE
13			27	18N	18W	LAKE
14			29	18N	18W	LAKE
15			4	19N	18W	LAKE
16			5	19N	18W	LAKE
17			9	19N	18W	LAKE
18			16	19N	18W	LAKE
19			21	19N	18W	LAKE
20			22	19N	18W	LAKE
21			27	19N	18W	LAKE
22			28	19N	18W	LAKE
23			29	19N	18W	LAKE

Page 2 of 2

Place of Use:

<u>ID</u>	Acres Govt Lot	Qtr Sec	<u>Sec</u>	<u>Twp</u>	Rge	County
24			30	19N	18W	LAKE
25			31	19N	18W	LAKE
26			32	19N	18W	LAKE
27			33	19N	18W	LAKE
28			34	19N	18W	LAKE
29			24	19N	19W	LAKE
30			25	19N	19W	LAKE
31			26	19N	19W	LAKE
32			31	20N	18W	LAKE
33			32	20N	18W	LAKE
34			24	20N	19W	LAKE
35			36	20N	19W	LAKE

Remarks:

THE MAP DATA SOURCE FOR PLACE OF USE AND POINT OF DIVERSION FOR THIS WATER RIGHT ARE CONTAINED IN A GIS DATABASE FILE ENTITLED "CSKT-MT WATER RIGHTS COMPACT." THIS FILE MAY BE DOWNLOADED FROM THE MONTANA STATE LIBRARY (NRIS.MT.GOV) OR OBTAINED IN HARDCOPY FORM FROM THE OFFICE OF THE ENGINEER OF THE FLATHEAD RESERVATION WATER MANAGEMENT BOARD.

THIS WATER RIGHT CANNOT BE EXERCISED TO MAKE A CALL ON ANY WATER RIGHT THAT WAS IN EXISTENCE AS OF THE EFFECTIVE DATE OF THE WATER RIGHTS COMPACT AMONG THE CONFEDERATED SALISH AND KOOTENAI TRIBES, THE STATE OF MONTANA AND THE UNITED STATES OF AMERICA THAT IS OPERATING WITHIN THE LAWFUL PARAMETERS OF THAT WATER RIGHT.

THE PLACES OF USE AND POINTS OF DIVERSION FOR THIS WATER RIGHT ARE LAKES WHOSE PERIMETERS ARE DEMARCATED ON THE MAP(S) ASSOCIATED WITH THIS WATER RIGHT.

THIS WATER RIGHT HAS NO ARTIFICIAL MEANS OF DIVERSION OR CONTROL OF WATER THAT CAN BE USED TO CONTROL, MANIPULATE OR OTHERWISE AFFECT THE WATER SUPPLY, WETTED BOUNDARY PERIMETER, OR DURATION OF WATER INUNDATION OF THE LAKES.

SEE 30052673 MAP EXHIBIT(S) 1.

THE EXERCISE OF THIS WATER RIGHT CANNOT EXTEND TO REQUIRING THE USE OF ANY OTHER WATER RIGHT SO AS TO MAKE WATER AVAILABLE TO SATISFY THIS WATER RIGHT.

THE EXERCISE OF THIS WATER RIGHT IS SUBJECT TO THE TERMS AND CONDITIONS OF THE WATER RIGHTS COMPACT ENTERED INTO BY THE CONFEDERATED SALISH AND KOOTENAI TRIBES, THE STATE OF MONTANA, AND THE UNITED STATES OF AMERICA.

Compact Appendix 18: Flathead Lake Abstract

76LJ 30052867 Category: FLATHEADLAKE

V1.2022_0309 **APPENDIX 18** Page 1 of 2

STATE OF MONTANA

DEPARTMENT OF NATURAL RESOURCES AND CONSERVATION

1424 9TH AVENUE P.O.BOX 201601 HELENA, MONTANA 59620-1601

GENERAL ABSTRACT

Water Right Number: 76LJ 30052867 COMPACT

Version: 1 -- ORIGINAL RIGHT

Version Status:

USA (DEPT OF INTERIOR BUREAU OF INDIAN AFF) **Owners:**

IN TRUST FOR CONFEDERATED SALISH & KOOTENAI

TRIBES

OF MONTANA

911 NE 11TH AVENUE PORTLAND, OR 97232-4169

ALL COMMUNICATION SHALL BE COPIED TO THE CSKT TRIBAL CHAIRMAN AS THE

BENEFICIAL OWNER AT PO BOX 278, PABLO, MT 59855-0278.

Priority Date: TIME IMMEMORIAL Purpose (use): FISH AND WILDLIFE

Maximum Flow Rate:

NO FLOW RATE IS DEFINED FOR THIS WATER RIGHT.

Maximum Volume:

THIS WATER RIGHT IS FOR ALL NATURALLY OCCURRING SURFACE WATER IN

FLATHEAD LAKE UP TO THE SHORELINE ELEVATION OF 2,883.

Source Name: SWAN RIVER

> **Source Type:** SURFACE WATER

Source Name: FLATHEAD RIVER (FLATHEAD LAKE)

Source Type: SURFACE WATER

Point of Diversion and Means of Diversion:

<u>ID</u> **Govt Lot** Qtr Sec <u>Sec</u> **Twp** Rge County LAKE

Period of Diversion: JANUARY 1 TO DECEMBER 31

Source Name: FLATHEAD RIVER (FLATHEAD LAKE)

Diversion Means: INLAKE **Diversion Type: PRIMARY**

FLATHEAD

Period of Diversion: JANUARY 1 TO DECEMBER 31 **Source Name:** FLATHEAD RIVER (FLATHEAD LAKE)

Diversion Means: INLAKE Diversion Type: PRIMARY

LAKE

Period of Diversion:

Source Name: SWAN RIVER Diversion Means: INLAKE Diversion Type: PRIMARY

FLATHEAD

Period of Diversion:

Source Name: SWAN RIVER Diversion Means: INLAKE **Diversion Type: PRIMARY**

THE POINT OF DIVERSION IS THE SAME AS THE PLACE OF USE.

Period of Use: JANUARY 1 to DECEMBER 31

Place of Use:

ID Acres **Govt Lot** Qtr Sec **Sec** Twp Rge County

THE PLACE OF USE IS FLATHEAD LAKE, BOTH ON AND OFF OF THE FLATHEAD

INDIAN RESERVATION.

Remarks:

PROPOSED.V1.2015

Page 2 of 2

Remarks:

THIS WATER RIGHT HAS NO ARTIFICIAL MEANS OF DIVERSION OR CONTROL OF WATER THAT CAN BE USED TO CONTROL, MANIPULATE OR OTHERWISE AFFECT THE QUANTITY OF WATER AVAILABLE TO SATISFY THIS RIGHT.

THE PURPOSE OF THIS WATER RIGHT IS FOR THE MAINTENANCE AND ENHANCEMENT OF FISH HABITAT. THIS WATER RIGHT SHALL NOT BE CHANGED TO ANY OTHER OR ADDITIONAL PURPOSE.

THE EXERCISE OF THIS WATER RIGHT IS SUBJECT TO THE TERMS AND CONDITIONS OF THE WATER RIGHTS COMPACT ENTERED INTO BY THE CONFEDERATED SALISH AND KOOTENAI TRIBES, THE STATE OF MONTANA, AND THE UNITED STATES OF AMERICA.

SEE 30052867 MAP EXHIBIT(S) 1.

THE SOURCES FOR THIS WATER RIGHT INCLUDE ALL NAMED AND UNNAMED TRIBUTARIES THAT DRAIN DIRECTLY INTO FLATHEAD LAKE.

ELEVATIONS ARE IN FEET ABOVE MEAN SEA LEVEL AS DETERMINED BY REFERENCE TO A CERTAIN US GEOLOGICAL SURVEY BENCH MARK, ELEVATION 2,910.882 FEET, STAMPED "2,900 N", AS NOW LOCATED AND ESTABLISHED AT SOMERS, FLATHEAD COUNTY, OR TO SUCH OTHER BENCH MARKS AS MAY BE ESTABLISHED BY THE US GEOLOGICAL SURVEY HAVING THE SAME DATUM.

Compact Appendix 19: Power Generation- Boulder Creek Abstract

Page 1 of 1

STATE OF MONTANA DEPARTMENT OF NATURAL RESOURCES AND CONSERVATION

1424 9TH AVENUE P.O.BOX 201601 HELENA, MONTANA 59620-1601

GENERAL ABSTRACT

Water Right Number: 76LJ 30052870 COMPACT

Version: 1 -- ORIGINAL RIGHT

Version Status:

Owners: USA (DEPT OF INTERIOR BUREAU OF INDIAN AFF)

IN TRUST FOR CONFEDERATED SALISH & KOOTENAI

TRIBES

OF MONTANA

911 NE 11TH AVENUE PORTLAND, OR 97232-4169

ALL COMMUNICATION SHALL BE COPIED TO THE CSKT TRIBAL CHAIRMAN AS THE

BENEFICIAL OWNER AT PO BOX 278, PABLO, MT 59855-0278.

Priority Date: JULY 16, 1855 at 12:00 A.M.

Enforceable Priority Date: JULY 16, 1855 at 12:00 A.M.

Purpose (use): POWER GENERATION

Maximum Flow Rate: 8.00 CFS

Maximum Volume: 5,792.00 AC-FT

Source Name: BOULDER CREEK

Source Type: SURFACE WATER

Point of Diversion and Means of Diversion:

IDGovt LotQtr SecSecTwpRgeCounty1SESW2624N19WLAKE

Period of Diversion: JANUARY 1 TO DECEMBER 31 Flow Rate: 8.00 CFS

Diversion Means: OTHER **Diversion Type:** PRIMARY

THE MEANS OF DIVERSION IS HEADWORKS AND PENSTOCK.

Period of Use: JANUARY 1 to DECEMBER 31

Place of Use:

<u>ID</u> <u>Acres Govt Lot</u> <u>Qtr Sec</u> <u>Sec</u> <u>Twp</u> <u>Rge</u> <u>County</u> 1 34 24N 19W LAKE

Remarks:

THE MAP DATA SOURCE FOR PLACE OF USE AND POINT OF DIVERSION FOR THIS WATER RIGHT ARE CONTAINED IN A GIS DATABASE FILE ENTITLED "CSKT-MT WATER RIGHTS COMPACT." THIS FILE MAY BE DOWNLOADED FROM THE MONTANA STATE LIBRARY (NRIS.MT.GOV) OR OBTAINED IN HARDCOPY FORM FROM THE OFFICE OF THE ENGINEER OF THE FLATHEAD RESERVATION WATER MANAGEMENT BOARD.

THE EXERCISE OF THIS WATER RIGHT IS SUBJECT TO THE TERMS AND CONDITIONS OF THE WATER RIGHTS COMPACT ENTERED INTO BY THE CONFEDERATED SALISH AND KOOTENAI TRIBES, THE STATE OF MONTANA, AND THE UNITED STATES OF AMERICA.

SEE 30052870 MAP EXHIBIT(S) 1.

Compact Appendix 20: Power Generation- Hellroaring Creek Abstracts

STATE OF MONTANA DEPARTMENT OF NATURAL RESOURCES AND CONSERVATION

1424 9TH AVENUE P.O.BOX 201601 HELENA, MONTANA 59620-1601

GENERAL ABSTRACT

Water Right Number: 76LJ 30052871 COMPACT

Version: 1 -- ORIGINAL RIGHT

Version Status:

Owners: USA (DEPT OF INTERIOR BUREAU OF INDIAN AFF)

IN TRUST FOR CONFEDERATED SALISH & KOOTENAI

TRIBES
OF MONTANA

911 NE 11TH AVENUE PORTLAND, OR 97232-4169

ALL COMMUNICATION SHALL BE COPIED TO THE CSKT TRIBAL CHAIRMAN AS THE

BENEFICIAL OWNER AT PO BOX 278, PABLO, MT 59855-0278.

Priority Date: JULY 16, 1855 at 12:00 A.M.

Enforceable Priority Date: JULY 16, 1855 at 12:00 A.M.

Purpose (use): POWER GENERATION

Maximum Flow Rate: 6.00 CFS

Maximum Volume: 4,344.00 AC-FT

Source Name: HELLROARING CREEK
Source Type: SURFACE WATER

Point of Diversion and Means of Diversion:

IDGovt LotQtr SecSecTwpRgeCounty1NWSW3423N19WLAKE

Period of Diversion: JANUARY 1 TO DECEMBER 31 Flow Rate: 6.00 CFS

Diversion Means: OTHER **Diversion Type:** PRIMARY

THE MEANS OF DIVERSION IS HEADWORKS AND PENSTOCK.

Period of Use: JANUARY 1 to DECEMBER 31

Place of Use:

Remarks:

THE WATER RIGHTS FOLLOWING THIS STATEMENT ARE ASSOCIATED WHICH MEANS THE RIGHTS SHARE THE SAME POINT OF DIVERSION.

30052871 30052872

THE MAP DATA SOURCE FOR PLACE OF USE AND POINT OF DIVERSION FOR THIS WATER RIGHT ARE CONTAINED IN A GIS DATABASE FILE ENTITLED "CSKT-MT WATER RIGHTS COMPACT." THIS FILE MAY BE DOWNLOADED FROM THE MONTANA STATE LIBRARY (NRIS.MT.GOV) OR OBTAINED IN HARDCOPY FORM FROM THE OFFICE OF THE ENGINEER OF THE FLATHEAD RESERVATION WATER MANAGEMENT BOARD.

THE EXERCISE OF THIS WATER RIGHT IS SUBJECT TO THE TERMS AND CONDITIONS OF THE WATER RIGHTS COMPACT ENTERED INTO BY THE CONFEDERATED SALISH AND KOOTENAI TRIBES, THE STATE OF MONTANA, AND THE UNITED STATES OF AMERICA.

SEE 30052871 MAP EXHIBIT(S) 1.

THIS WATER RIGHT IS LOCATED IN WHOLE OR IN PART WITHIN THE EXTERIOR BOUNDARY OF THE FLATHEAD INDIAN RESERVATION.

THE WATER RIGHTS FOLLOWING THIS STATEMENT ARE SUPPLEMENTAL WHICH MEANS THE RIGHTS HAVE OVERLAPPING PLACES OF USE. THE RIGHTS CAN BE COMBINED TO SUPPLY ONLY OVERLAPPING PARCELS. EACH RIGHT IS LIMITED TO THE FLOW RATE AND PLACE OF USE OF THAT INDIVIDUAL RIGHT. 30052871 30052872

DEPARTMENT OF NATURAL RESOURCES AND CONSERVATION

1424 9TH AVENUE P.O.BOX 201601 HELENA, MONTANA 59620-1601

GENERAL ABSTRACT

Water Right Number: 76LJ 30052872 COMPACT

Version: 1 -- ORIGINAL RIGHT

Version Status:

USA (DEPT OF INTERIOR BUREAU OF INDIAN AFF) **Owners:**

IN TRUST FOR CONFEDERATED SALISH & KOOTENAI

TRIBES OF MONTANA

911 NE 11TH AVENUE PORTLAND, OR 97232-4169

ALL COMMUNICATION SHALL BE COPIED TO THE CSKT TRIBAL CHAIRMAN AS THE

BENEFICIAL OWNER AT PO BOX 278, PABLO, MT 59855-0278.

Priority Date: JULY 16, 1855 at 12:00 A.M.

Enforceable Priority Date: JULY 16, 1855 at 12:00 A.M.

Purpose (use): **POWER GENERATION**

Maximum Flow Rate:

A SPECIFIC FLOW RATE HAS NOT BEEN DEFINED FOR THIS USE FROM THIS

ONSTREAM RESERVOIR.

Maximum Volume: 30.00 AC-FT

Source Name: HELLROARING CREEK SURFACE WATER **Source Type:**

Point of Diversion and Means of Diversion:

ID **Govt Lot Qtr Sec** Sec Twp Rge County 34 23N 19W LAKE NWSW

Period of Diversion: JANUARY 1 TO DECEMBER 31 Flow Rate: 6.00 CFS

Diversion Means: OTHER Diversion Type: PRIMARY

2 NWSW 34 23N 19W LAKE

Period of Diversion: JANUARY 1 TO DECEMBER 31

Diversion Means: DAM

Diversion Type: SECONDARY

> WATER IS RELEASED FROM HELLROARING CREEK RESERVOIR USING THE SECONDARY POINT OF DIVERSION IN NWSW SEC 34 TWP 23N RNG 19W LAKE

COUNTY.

THE MEANS OF DIVERSION AT #1 IS HEADWORKS AND PENSTOCK.

ON STREAM Reservoir Name HELLROARING CREEK RESERVOIR Reservoir: <u>Twp</u> **Govt Lot** <u>Sec</u> Qtr Sec

Rge County 34 23N 19W LAKE

Diversion to Reservoir: DIVERSION # 1

17.00 FEET Dam Height: 15.00 FEET Depth: **Surface Area: 4.36 ACRES**

SEE THE ATTACHED RESERVOIR DIAGRAMS.

Period of Use: JANUARY 1 to DECEMBER 31

Place of Use:

ID Acres Govt Lot Qtr Sec <u>Twp</u> Rge County <u>Sec</u> 19W 4 22N LAKE

Remarks:

THE WATER RIGHTS FOLLOWING THIS STATEMENT ARE ASSOCIATED WHICH MEANS THE RIGHTS SHARE THE SAME POINT OF DIVERSION.

30052871 30052872

V1.2022_0309 APPENDIX 20

Page 2 of 2

Remarks:

THE MAP DATA SOURCE FOR PLACE OF USE AND POINT OF DIVERSION FOR THIS WATER RIGHT ARE CONTAINED IN A GIS DATABASE FILE ENTITLED "CSKT-MT WATER RIGHTS COMPACT." THIS FILE MAY BE DOWNLOADED FROM THE MONTANA STATE LIBRARY (NRIS.MT.GOV) OR OBTAINED IN HARDCOPY FORM FROM THE OFFICE OF THE ENGINEER OF THE FLATHEAD RESERVATION WATER MANAGEMENT BOARD.

SEE 30052872 MAP EXHIBIT(S) 1.

THE EXERCISE OF THIS WATER RIGHT IS SUBJECT TO THE TERMS AND CONDITIONS OF THE WATER RIGHTS COMPACT ENTERED INTO BY THE CONFEDERATED SALISH AND KOOTENAI TRIBES, THE STATE OF MONTANA, AND THE UNITED STATES OF AMERICA.

THIS WATER RIGHT IS LOCATED IN WHOLE OR IN PART WITHIN THE EXTERIOR BOUNDARY OF THE FLATHEAD INDIAN RESERVATION.

THE WATER RIGHTS FOLLOWING THIS STATEMENT ARE SUPPLEMENTAL WHICH MEANS THE RIGHTS HAVE OVERLAPPING PLACES OF USE. THE RIGHTS CAN BE COMBINED TO SUPPLY ONLY OVERLAPPING PARCELS. EACH RIGHT IS LIMITED TO THE FLOW RATE AND PLACE OF USE OF THAT INDIVIDUAL RIGHT. 30052871 30052872

Compact Appendix 21: Co-ownership of Wetlands Water Rights Appurtenant to Lands Owned by Montana Fish Wildlife & Parks Abstracts

Page 1 of 2

STATE OF MONTANA DEPARTMENT OF NATURAL RESOURCES AND CONSERVATION

1424 9TH AVENUE P.O.BOX 201601 HELENA, MONTANA 59620-1601

GENERAL ABSTRACT

Water Right Number: 76L 30052922 COMPACT

Version: 1 -- ORIGINAL RIGHT

Version Status:

Owners: USA (DEPT OF INTERIOR BUREAU OF INDIAN AFF)

IN TRUST FOR CONFEDERATED SALISH & KOOTENAI

TRIBES
OF MONTANA

911 NE 11TH AVENUE PORTLAND, OR 97232-4169

MONTANA, STATE OF DEPT OF FISH WILDLIFE & PARKS

PO BOX 200701

HELENA, MT 59620-0701

ALL COMMUNICATION SHALL BE COPIED TO THE CSKT TRIBAL CHAIRMAN AS THE

BENEFICIAL OWNER AT PO BOX 278, PABLO, MT 59855-0278.

Priority Date: TIME IMMEMORIAL

Purpose (use): WETLAND

Maximum Flow Rate:

NO FLOW RATE IS DEFINED FOR THIS INWETLAND WATER RIGHT.

Maximum Volume:

THIS WATER RIGHT IS FOR ALL NATURALLY OCCURRING SURFACE AND

GROUNDWATER FOR THESE WETLANDS.

Maximum Acres: 100.00
Source Name: WETLAND

Source Type: ALL NATURALLY OCCURING WATER

THE SOURCE IS WETLANDS TRIBUTARY TO CROW CREEK.

Point of Diversion and Means of Diversion:

Period of Diversion: JANUARY 1 TO DECEMBER 31

Diversion Means: INWETLAND **Diversion Type:** PRIMARY

THE POINT OF DIVERSION IS THE SAME AS THE PLACE OF USE.

Period of Use: JANUARY 1 to DECEMBER 31

Place of Use:

<u>ID</u>	Acres Govt Lot	Qtr Sec	<u>Sec</u>	<u>Twp</u>	Rge	County
1			22	20N	20W	LAKE
2			25	20N	20W	LAKE
3			26	20N	20W	LAKE
4			27	20N	20W	LAKE
5			35	20N	20W	LAKE

Remarks:

THE MAP DATA SOURCE FOR PLACE OF USE AND POINT OF DIVERSION FOR THIS WATER RIGHT ARE CONTAINED IN A GIS DATABASE FILE ENTITLED "CSKT-MT WATER RIGHTS COMPACT." THIS FILE MAY BE DOWNLOADED FROM THE MONTANA STATE LIBRARY (NRIS.MT.GOV) OR OBTAINED IN HARDCOPY FORM FROM THE OFFICE OF THE ENGINEER OF THE FLATHEAD RESERVATION WATER MANAGEMENT BOARD.

THIS WATER RIGHT CANNOT BE EXERCISED TO MAKE A CALL ON ANY WATER RIGHT THAT WAS IN EXISTENCE AS OF THE EFFECTIVE DATE OF THE WATER RIGHTS COMPACT AMONG THE CONFEDERATED SALISH AND KOOTENAI TRIBES, THE STATE OF MONTANA AND THE UNITED STATES OF AMERICA THAT IS OPERATING WITHIN THE LAWFUL PARAMETERS OF THAT WATER RIGHT.

THE EXERCISE OF THIS WATER RIGHT IS SUBJECT TO THE TERMS AND CONDITIONS OF THE WATER RIGHTS COMPACT ENTERED INTO BY THE CONFEDERATED SALISH AND KOOTENAI TRIBES, THE STATE OF MONTANA, AND THE UNITED STATES OF AMERICA.

V1.2022_0309 APPENDIX 21

Page 2 of 2

Remarks:

THE PLACES OF USE AND POINTS OF DIVERSION FOR THIS WATER RIGHT ARE NATURAL WETLANDS WHOSE PERIMETERS ARE DEMARCATED ON THE MAP(S) ASSOCIATED WITH THIS WATER RIGHT.

THIS WATER RIGHT HAS NO ARTIFICIAL MEANS OF DIVERSION OR CONTROL OF WATER THAT CAN BE USED TO CONTROL, MANIPULATE OR OTHERWISE AFFECT THE WATER SUPPLY, WETTED BOUNDARY PERIMETER, OR DURATION OF WATER INUNDATION OF THE WETLANDS.

SEE 30052922 MAP EXHIBIT(S) 1.

THE EXERCISE OF THIS WATER RIGHT CANNOT EXTEND TO REQUIRING THE USE OF ANY OTHER WATER RIGHT SO AS TO MAKE WATER AVAILABLE TO SATISFY THIS WATER RIGHT.

THIS WATER RIGHT IS LOCATED IN WHOLE OR IN PART WITHIN THE EXTERIOR BOUNDARY OF THE FLATHEAD INDIAN RESERVATION.

76LJ 30052924 Category: MFWP WETLANDS V1.2022_0309 APPENDIX 21 Page 1 of 2

STATE OF MONTANA

DEPARTMENT OF NATURAL RESOURCES AND CONSERVATION

1424 9TH AVENUE P.O.BOX 201601 HELENA, MONTANA 59620-1601

GENERAL ABSTRACT

Water Right Number: 76LJ 30052924 COMPACT

Version: 1 -- ORIGINAL RIGHT

Version Status:

USA (DEPT OF INTERIOR BUREAU OF INDIAN AFF) **Owners:**

IN TRUST FOR CONFEDERATED SALISH & KOOTENAI

TRIBES

OF MONTANA

911 NE 11TH AVENUE PORTLAND, OR 97232-4169

MONTANA, STATE OF DEPT OF FISH WILDLIFE & PARKS

PO BOX 200701

HELENA, MT 59620-0701

ALL COMMUNICATION SHALL BE COPIED TO THE CSKT TRIBAL CHAIRMAN AS THE

BENEFICIAL OWNER AT PO BOX 278, PABLO, MT 59855-0278.

TIME IMMEMORIAL **Priority Date:**

Purpose (use): WETLAND

Maximum Flow Rate:

NO FLOW RATE IS DEFINED FOR THIS INWETLAND WATER RIGHT.

Maximum Volume:

THIS WATER RIGHT IS FOR ALL NATURALLY OCCURRING SURFACE AND

GROUNDWATER FOR THESE WETLANDS.

Maximum Acres: 49.84

WFTI AND Source Name:

> **Source Type:** ALL NATURALLY OCCURING WATER

> > THE SOURCE IS WETLANDS TRIBUTARY TO FLATHEAD LAKE.

Point of Diversion and Means of Diversion:

Rge County $\underline{\mathbf{ID}}$ **Govt Lot** Qtr Sec <u>Sec</u> Twp 1 **LAKE**

Period of Diversion: JANUARY 1 TO DECEMBER 31

Diversion Means: INWETLAND **Diversion Type: PRIMARY**

THE POINT OF DIVERSION IS THE SAME AS THE PLACE OF USE.

Period of Use: JANUARY 1 to DECEMBER 31

Place of Use:

ID Acres Govt Lot **Qtr Sec** <u>Sec</u> Twp Rge County 1 19W LAKE

Remarks:

THE MAP DATA SOURCE FOR PLACE OF USE AND POINT OF DIVERSION FOR THIS WATER RIGHT ARE CONTAINED IN A GIS DATABASE FILE ENTITLED "CSKT-MT WATER RIGHTS COMPACT." THIS FILE MAY BE DOWNLOADED FROM THE MONTANA STATE LIBRARY (NRIS.MT.GOV) OR OBTAINED IN HARDCOPY FORM FROM THE OFFICE OF THE ENGINEER OF THE FLATHEAD RESERVATION WATER MANAGEMENT BOARD.

THIS WATER RIGHT CANNOT BE EXERCISED TO MAKE A CALL ON ANY WATER RIGHT THAT WAS IN EXISTENCE AS OF THE EFFECTIVE DATE OF THE WATER RIGHTS COMPACT AMONG THE CONFEDERATED SALISH AND KOOTENAI TRIBES, THE STATE OF MONTANA AND THE UNITED STATES OF AMERICA THAT IS OPERATING WITHIN THE LAWFUL PARAMETERS OF THAT WATER RIGHT.

THIS WATER RIGHT HAS NO ARTIFICIAL MEANS OF DIVERSION OR CONTROL OF WATER THAT CAN BE USED TO CONTROL, MANIPULATE OR OTHERWISE AFFECT THE WATER SUPPLY, WETTED BOUNDARY PERIMETER, OR DURATION OF WATER INUNDATION OF THE WETLANDS.

THE PLACES OF USE AND POINTS OF DIVERSION FOR THIS WATER RIGHT ARE NATURAL WETLANDS WHOSE PERIMETERS ARE DEMARCATED ON THE MAP(S) ASSOCIATED WITH THIS WATER RIGHT.

THE EXERCISE OF THIS WATER RIGHT IS SUBJECT TO THE TERMS AND CONDITIONS OF THE WATER RIGHTS COMPACT ENTERED INTO BY THE CONFEDERATED SALISH AND KOOTENAI TRIBES, THE STATE OF MONTANA, AND THE UNITED STATES OF AMERICA.

PROPOSED.V1.2015

V1.2022_0309 APPENDIX 21 Page 2 of 2

Remarks:

SEE 30052924 MAP EXHIBIT(S) 1.

THE EXERCISE OF THIS WATER RIGHT CANNOT EXTEND TO REQUIRING THE USE OF ANY OTHER WATER RIGHT SO AS TO MAKE WATER AVAILABLE TO SATISFY THIS WATER RIGHT.

THIS WATER RIGHT IS LOCATED IN WHOLE OR IN PART WITHIN THE EXTERIOR BOUNDARY OF THE FLATHEAD INDIAN RESERVATION.

Category: MFWP WETLANDS

V1.2022_0309 APPENDIX 21 Page 1 of 2

STATE OF MONTANA

DEPARTMENT OF NATURAL RESOURCES AND CONSERVATION

1424 9TH AVENUE P.O.BOX 201601 HELENA, MONTANA 59620-1601

GENERAL ABSTRACT

Water Right Number: 76L 30052925 COMPACT

Version: 1 -- ORIGINAL RIGHT

Version Status:

Owners: USA (DEPT OF INTERIOR BUREAU OF INDIAN AFF)

IN TRUST FOR CONFEDERATED SALISH & KOOTENAI

TRIBES

OF MONTANA

911 NE 11TH AVENUE PORTLAND, OR 97232-4169

MONTANA, STATE OF DEPT OF FISH WILDLIFE & PARKS

PO BOX 200701

HELENA, MT 59620-0701

ALL COMMUNICATION SHALL BE COPIED TO THE CSKT TRIBAL CHAIRMAN AS THE

BENEFICIAL OWNER AT PO BOX 278, PABLO, MT 59855-0278.

Priority Date: TIME IMMEMORIAL

Purpose (use): WETLAND

Maximum Flow Rate:

NO FLOW RATE IS DEFINED FOR THIS INWETLAND WATER RIGHT.

Maximum Volume:

THIS WATER RIGHT IS FOR ALL NATURALLY OCCURRING SURFACE AND

GROUNDWATER FOR THESE WETLANDS.

Maximum Acres: 432.83 Source Name: WETLAND

Source Type: ALL NATURALLY OCCURING WATER

THE SOURCE IS WETLANDS TRIBUTARY TO MISSION CREEK.

Point of Diversion and Means of Diversion:

Period of Diversion: JANUARY 1 TO DECEMBER 31

Diversion Means: INWETLAND **Diversion Type:** PRIMARY

THE POINT OF DIVERSION IS THE SAME AS THE PLACE OF USE.

Period of Use: JANUARY 1 to DECEMBER 31

Place of Use:

$\overline{\mathbf{ID}}$	Acres	Govt Lot	Qtr Sec	Sec	Twp	Rge	County
1				6	19N	19W	LAKE
2				1	19N	20W	LAKE
3				2	19N	20W	LAKE
4				3	19N	20W	LAKE
5				4	19N	20W	LAKE
6				9	19N	20W	LAKE
7				10	19N	20W	LAKE
8				11	19N	20W	LAKE
9				12	19N	20W	LAKE
10				16	19N	20W	LAKE
11				26	20N	20W	LAKE
12				27	20N	20W	LAKE
13				33	20N	20W	LAKE
14				34	20N	20W	LAKE
15				35	20N	20W	LAKE
16				36	20N	20W	LAKE

Remarks:

Page 2 of 2

Remarks:

THE MAP DATA SOURCE FOR PLACE OF USE AND POINT OF DIVERSION FOR THIS WATER RIGHT ARE CONTAINED IN A GIS DATABASE FILE ENTITLED "CSKT-MT WATER RIGHTS COMPACT." THIS FILE MAY BE DOWNLOADED FROM THE MONTANA STATE LIBRARY (NRIS.MT.GOV) OR OBTAINED IN HARDCOPY FORM FROM THE OFFICE OF THE ENGINEER OF THE FLATHEAD RESERVATION WATER MANAGEMENT BOARD.

THIS WATER RIGHT CANNOT BE EXERCISED TO MAKE A CALL ON ANY WATER RIGHT THAT WAS IN EXISTENCE AS OF THE EFFECTIVE DATE OF THE WATER RIGHTS COMPACT AMONG THE CONFEDERATED SALISH AND KOOTENAI TRIBES, THE STATE OF MONTANA AND THE UNITED STATES OF AMERICA THAT IS OPERATING WITHIN THE LAWFUL PARAMETERS OF THAT WATER RIGHT.

THE EXERCISE OF THIS WATER RIGHT IS SUBJECT TO THE TERMS AND CONDITIONS OF THE WATER RIGHTS COMPACT ENTERED INTO BY THE CONFEDERATED SALISH AND KOOTENAI TRIBES, THE STATE OF MONTANA, AND THE UNITED STATES OF AMERICA.

THIS WATER RIGHT HAS NO ARTIFICIAL MEANS OF DIVERSION OR CONTROL OF WATER THAT CAN BE USED TO CONTROL, MANIPULATE OR OTHERWISE AFFECT THE WATER SUPPLY, WETTED BOUNDARY PERIMETER, OR DURATION OF WATER INUNDATION OF THE WETLANDS.

THE PLACES OF USE AND POINTS OF DIVERSION FOR THIS WATER RIGHT ARE NATURAL WETLANDS WHOSE PERIMETERS ARE DEMARCATED ON THE MAP(S) ASSOCIATED WITH THIS WATER RIGHT.

SEE 30052925 MAP EXHIBIT(S) 1 THROUGH 3.

THE EXERCISE OF THIS WATER RIGHT CANNOT EXTEND TO REQUIRING THE USE OF ANY OTHER WATER RIGHT SO AS TO MAKE WATER AVAILABLE TO SATISFY THIS WATER RIGHT.

THIS WATER RIGHT IS LOCATED IN WHOLE OR IN PART WITHIN THE EXTERIOR BOUNDARY OF THE FLATHEAD INDIAN RESERVATION.

Compact Appendix 23: Co-ownership of Wetlands Water Rights Appurtenant to Lands Owned by U.S. Fish & Wildlife Service Abstracts

V1.2022_0309 APPENDIX 23

Page 1 of 2

STATE OF MONTANA DEPARTMENT OF NATURAL RESOURCES AND CONSERVATION

1424 9TH AVENUE P.O.BOX 201601 HELENA, MONTANA 59620-1601

GENERAL ABSTRACT

Water Right Number: 76L 30052923 COMPACT

Version: 1 -- ORIGINAL RIGHT

Version Status:

Owners: USA (DEPT OF INTERIOR BUREAU OF INDIAN AFF)

IN TRUST FOR CONFEDERATED SALISH & KOOTENAI

TRIBES

OF MONTANA

911 NE 11TH AVENUE PORTLAND, OR 97232-4169

USA (DEPT OF INTERIOR FISH & WILDLIFE SERVICE)

DENVER FEDERAL CENTER PO BOX 25486, MS #60189 DENVER, CO 80225-0486

ALL COMMUNICATION SHALL BE COPIED TO THE CSKT TRIBAL CHAIRMAN AS THE

BENEFICIAL OWNER AT PO BOX 278, PABLO, MT 59855-0278.

Priority Date: TIME IMMEMORIAL

Purpose (use): WETLAND

Maximum Flow Rate:

NO FLOW RATE IS DEFINED FOR THIS INWETLAND WATER RIGHT.

Maximum Volume:

THIS WATER RIGHT IS FOR ALL NATURALLY OCCURRING SURFACE AND

GROUNDWATER FOR THESE WETLANDS.

Maximum Acres: 317.71

Source Name: WETLAND

Source Type: ALL NATURALLY OCCURING WATER

THE SOURCE IS WETLANDS TRIBUTARY TO CROW CREEK.

Point of Diversion and Means of Diversion:

Period of Diversion: JANUARY 1 TO DECEMBER 31

Diversion Means: INWETLAND **Diversion Type:** PRIMARY

THE POINT OF DIVERSION IS THE SAME AS THE PLACE OF USE.

Period of Use: JANUARY 1 to DECEMBER 31

Place of Use:

<u>ID</u>	Acres	Govt Lot	Qtr Sec	<u>Sec</u>	<u>Twp</u>	Rge	County
1				13	20N	20W	LAKE
2				14	20N	20W	LAKE
3				15	20N	20W	LAKE
4				17	20N	20W	LAKE
5				18	20N	20W	LAKE
6				19	20N	20W	LAKE
7				20	20N	20W	LAKE
8				22	20N	20W	LAKE
9				23	20N	20W	LAKE
10				24	20N	20W	LAKE
11				25	20N	20W	LAKE
12				27	20N	20W	LAKE
13				30	20N	20W	LAKE
14				24	20N	21W	LAKE
15				25	20N	21W	LAKE

Remarks:

Page 2 of 2

Remarks:

THE MAP DATA SOURCE FOR PLACE OF USE AND POINT OF DIVERSION FOR THIS WATER RIGHT ARE CONTAINED IN A GIS DATABASE FILE ENTITLED "CSKT-MT WATER RIGHTS COMPACT." THIS FILE MAY BE DOWNLOADED FROM THE MONTANA STATE LIBRARY (NRIS.MT.GOV) OR OBTAINED IN HARDCOPY FORM FROM THE OFFICE OF THE ENGINEER OF THE FLATHEAD RESERVATION WATER MANAGEMENT BOARD.

THIS WATER RIGHT CANNOT BE EXERCISED TO MAKE A CALL ON ANY WATER RIGHT THAT WAS IN EXISTENCE AS OF THE EFFECTIVE DATE OF THE WATER RIGHTS COMPACT AMONG THE CONFEDERATED SALISH AND KOOTENAI TRIBES, THE STATE OF MONTANA AND THE UNITED STATES OF AMERICA THAT IS OPERATING WITHIN THE LAWFUL PARAMETERS OF THAT WATER RIGHT.

THE PLACES OF USE AND POINTS OF DIVERSION FOR THIS WATER RIGHT ARE NATURAL WETLANDS WHOSE PERIMETERS ARE DEMARCATED ON THE MAP(S) ASSOCIATED WITH THIS WATER RIGHT.

SEE 30052923 MAP EXHIBIT(S) 1 THROUGH 3.

THE EXERCISE OF THIS WATER RIGHT IS SUBJECT TO THE TERMS AND CONDITIONS OF THE WATER RIGHTS COMPACT ENTERED INTO BY THE CONFEDERATED SALISH AND KOOTENAI TRIBES, THE STATE OF MONTANA, AND THE UNITED STATES OF AMERICA.

THIS WATER RIGHT HAS NO ARTIFICIAL MEANS OF DIVERSION OR CONTROL OF WATER THAT CAN BE USED TO CONTROL, MANIPULATE OR OTHERWISE AFFECT THE WATER SUPPLY, WETTED BOUNDARY PERIMETER, OR DURATION OF WATER INUNDATION OF THE WETLANDS.

THE EXERCISE OF THIS WATER RIGHT CANNOT EXTEND TO REQUIRING THE USE OF ANY OTHER WATER RIGHT SO AS TO MAKE WATER AVAILABLE TO SATISFY THIS WATER RIGHT.

THIS WATER RIGHT IS LOCATED IN WHOLE OR IN PART WITHIN THE EXTERIOR BOUNDARY OF THE FLATHEAD INDIAN RESERVATION.

Category: USFWS WETLANDS

V1.2022_0309 APPENDIX 23

Page 1 of 2

STATE OF MONTANA DEPARTMENT OF NATURAL RESOURCES AND CONSERVATION

1424 9TH AVENUE P.O.BOX 201601 HELENA, MONTANA 59620-1601

GENERAL ABSTRACT

Water Right Number: 76L 30052926 COMPACT

Version: 1 -- ORIGINAL RIGHT

Version Status:

Owners: USA (DEPT OF INTERIOR BUREAU OF INDIAN AFF)

IN TRUST FOR CONFEDERATED SALISH & KOOTENAL

TRIBES

OF MONTANA

911 NE 11TH AVENUE PORTLAND, OR 97232-4169

USA (DEPT OF INTERIOR FISH & WILDLIFE SERVICE)

DENVER FEDERAL CENTER PO BOX 25486, MS #60189 DENVER, CO 80225-0486

ALL COMMUNICATION SHALL BE COPIED TO THE CSKT TRIBAL CHAIRMAN AS THE

BENEFICIAL OWNER AT PO BOX 278, PABLO, MT 59855-0278.

Priority Date: TIME IMMEMORIAL

Purpose (use): WETLAND

Maximum Flow Rate:

NO FLOW RATE IS DEFINED FOR THIS INWETLAND WATER RIGHT.

Maximum Volume:

THIS WATER RIGHT IS FOR ALL NATURALLY OCCURRING SURFACE AND

GROUNDWATER FOR THESE WETLANDS.

Maximum Acres: 92.70

Source Name: WETLAND

Source Type: ALL NATURALLY OCCURING WATER

THE SOURCE IS WETLANDS TRIBUTARY TO MISSION CREEK.

Point of Diversion and Means of Diversion:

Period of Diversion: JANUARY 1 TO DECEMBER 31

Diversion Means: INWETLAND **Diversion Type:** PRIMARY

THE POINT OF DIVERSION IS THE SAME AS THE PLACE OF USE.

Period of Use: JANUARY 1 to DECEMBER 31

Place of Use:

<u>ID</u>	Acres Govt Lot	<u>Qtr Sec</u>	<u>Sec</u>	<u>Twp</u>	<u>Rge</u>	County
1			6	19N	20W	LAKE
2			8	19N	20W	LAKE
3			9	19N	20W	LAKE
4			15	19N	20W	LAKE
5			16	19N	20W	LAKE
6			17	19N	20W	LAKE
7			19	20N	20W	LAKE
8			20	20N	20W	LAKE
9			22	20N	20W	LAKE
10			25	20N	20W	LAKE
11			30	20N	20W	LAKE

Remarks:

THE MAP DATA SOURCE FOR PLACE OF USE AND POINT OF DIVERSION FOR THIS WATER RIGHT ARE CONTAINED IN A GIS DATABASE FILE ENTITLED "CSKT-MT WATER RIGHTS COMPACT." THIS FILE MAY BE DOWNLOADED FROM THE MONTANA STATE LIBRARY (NRIS.MT.GOV) OR OBTAINED IN HARDCOPY FORM FROM THE OFFICE OF THE ENGINEER OF THE FLATHEAD RESERVATION WATER MANAGEMENT BOARD.

Page 2 of 2

Remarks:

THIS WATER RIGHT CANNOT BE EXERCISED TO MAKE A CALL ON ANY WATER RIGHT THAT WAS IN EXISTENCE AS OF THE EFFECTIVE DATE OF THE WATER RIGHTS COMPACT AMONG THE CONFEDERATED SALISH AND KOOTENAI TRIBES, THE STATE OF MONTANA AND THE UNITED STATES OF AMERICA THAT IS OPERATING WITHIN THE LAWFUL PARAMETERS OF THAT WATER RIGHT.

THE EXERCISE OF THIS WATER RIGHT CANNOT EXTEND TO REQUIRING THE USE OF ANY OTHER WATER RIGHT SO AS TO MAKE WATER AVAILABLE TO SATISFY THIS WATER RIGHT.

THE PLACES OF USE AND POINTS OF DIVERSION FOR THIS WATER RIGHT ARE NATURAL WETLANDS WHOSE PERIMETERS ARE DEMARCATED ON THE MAP(S) ASSOCIATED WITH THIS WATER RIGHT.

SEE 30052926 MAP EXHIBIT(S) 1 THROUGH 4.

THE EXERCISE OF THIS WATER RIGHT IS SUBJECT TO THE TERMS AND CONDITIONS OF THE WATER RIGHTS COMPACT ENTERED INTO BY THE CONFEDERATED SALISH AND KOOTENAI TRIBES, THE STATE OF MONTANA, AND THE UNITED STATES OF AMERICA.

THIS WATER RIGHT HAS NO ARTIFICIAL MEANS OF DIVERSION OR CONTROL OF WATER THAT CAN BE USED TO CONTROL, MANIPULATE OR OTHERWISE AFFECT THE WATER SUPPLY, WETTED BOUNDARY PERIMETER, OR DURATION OF WATER INUNDATION OF THE WETLANDS.

THIS WATER RIGHT IS LOCATED IN WHOLE OR IN PART WITHIN THE EXTERIOR BOUNDARY OF THE FLATHEAD INDIAN RESERVATION.

Compact Appendix 25: Mainstem Kootenai River- Instream Fishery Abstract

76D 30063810 Category: COMPACTED OFF RESERVATION

V1.2022_0309 **APPENDIX 25** Page 1 of 2

STATE OF MONTANA

DEPARTMENT OF NATURAL RESOURCES AND CONSERVATION

1424 9TH AVENUE P.O.BOX 201601 HELENA, MONTANA 59620-1601

GENERAL ABSTRACT

Water Right Number: 76D 30063810 COMPACT

Version: 1 -- ORIGINAL RIGHT

Version Status:

USA (DEPT OF INTERIOR BUREAU OF INDIAN AFF) **Owners:**

IN TRUST FOR CONFEDERATED SALISH & KOOTENAI

TRIBES OF MONTANA

911 NE 11TH AVENUE PORTLAND, OR 97232-4169

ALL COMMUNICATION SHALL BE COPIED TO THE CSKT TRIBAL CHAIRMAN AS THE

BENEFICIAL OWNER AT PO BOX 278, PABLO, MT 59855-0278.

Priority Date: TIME IMMEMORIAL Purpose (use): **INSTREAM FISHERY**

Maximum Flow Rate: 38,573.00 CFS

> THE ENFORCEABLE LEVELS OF THIS WATER RIGHT ARE INDIVIDUAL FOR EACH CALENDAR DAY OF THE YEAR AND ARE IDENTIFIED IN THE TECHNICAL DOCUMENTATION FILED WITH THIS WATER RIGHT (SEE SCANNED FILE IN THE DNRC WATER RIGHTS DATABASE FOR WATER RIGHT NUMBER 76D 30063810).

> CALL MAY BE INITIATED ON THE DAY FOLLOWING A 24-HOUR PERIOD WHERE AVERAGE DAILY RIVER FLOWS FALL BELOW THEIR RESPECTIVE DAILY

ENFORCEABLE VALUE.

ENFORCEABLE LEVELS OF THIS WATER RIGHT SHALL BE MEASURED AT THE USGS GAGE #12305000 LOCATION ON THE KOOTENAI RIVER AT LEONIA, IDAHO (48°37'04"N, 116°02'47"W, NAD83) (NWNWNW SEC 20 T33N R34W). IF USGS GAGE #12305000 IS DISCONTINUED OR OTHERWISE RENDERED NONFUNCTIONAL, MEASUREMENTS SHALL BE TAKEN EITHER AT THIS SAME LOCATION OR AS NEAR TO THAT POINT AS IS REASONABLY PRACTICABLE.

Maximum Volume:

Source Name: KOOTENAI RIVER SURFACE WATER **Source Type:**

Point of Diversion and Means of Diversion:

 $\overline{\mathbf{ID}}$ Govt Lot Qtr Sec <u>Sec</u> **Twp** Rge County 1 32N 34W LINCOLN 5

Period of Diversion: JANUARY 1 TO DECEMBER 31

Diversion Means: INSTREAM **Diversion Type: PRIMARY**

20 33N 34W LINCOLN

Period of Diversion: JANUARY 1 TO DECEMBER 31

Diversion Means: INSTREAM Diversion Type: PRIMARY

33N 34W LINCOLN

Period of Diversion: JANUARY 1 TO DECEMBER 31

Diversion Means: INSTREAM Diversion Type: PRIMARY

27 33N 34W LINCOLN

Period of Diversion: JANUARY 1 TO DECEMBER 31

Diversion Means: INSTREAM Diversion Type: PRIMARY

33N 34W LINCOLN 28

Period of Diversion: JANUARY 1 TO DECEMBER 31

Diversion Means: INSTREAM Diversion Type: PRIMARY

Page 2 of 2

 ID
 Govt Lot
 Qtr Sec
 Sec
 Twp
 Rge
 County

 6
 34
 33N
 34W
 LINCOLN

Period of Diversion: JANUARY 1 TO DECEMBER 31

Diversion Means: INSTREAM **Diversion Type:** PRIMARY

Period of Use: JANUARY 1 to DECEMBER 31

Place of Use:

<u>ID</u>	Acres	Govt Lot	Qtr Sec	<u>Sec</u>	Twp	Rge	County
1				5	32N	34W	LINCOLN
2				20	33N	34W	LINCOLN
3				21	33N	34W	LINCOLN
4				27	33N	34W	LINCOLN
5				28	33N	34W	LINCOLN
6				34	33N	34W	LINCOLN

Remarks:

THIS WATER RIGHT SHALL NOT BE EXERCISED IN CONJUNCTION WITH ANY ARTIFICIAL DIVERSION.

THE PLACE OF USE OF THIS WATER RIGHT INCLUDES THE REACH OF THE KOOTENAI RIVER STARTING AT THE POINT WHERE THE KOOTENAI RIVER CROSSES THE MONTANA IDAHO STATE BORDER (48°37'04"N, 116°02'47"W, NAD83) (NWNWNW SEC 20 T33N R34W) AND EXTENDING UPSTREAM TO THE CONFLUENCE OF THE KOOTENAI AND YAAK RIVERS (48°33'38"N, 115°58'40"W, NAD83) (SWSWSE SEC 5 T32N R34W).

SHOULD THE SUSPENSION ON ENFORCEMENT SET FORTH PURSUANT ARTICLE III.F.1.E OF THE WATER RIGHTS COMPACT ENTERED INTO BY THE CONFEDERATED SALISH & KOOTENAI TRIBES, THE STATE OF MONTANA, AND THE UNITED STATES OF AMERICA BE LIFTED, THE OWNER OF THIS WATER RIGHT SHALL BE ENTITLED TO MAKE A CALL, IN ACCORDANCE WITH STATE LAW, TO ENFORCE THIS WATER RIGHT ONLY AGAINST JUNIOR WATER RIGHTS IN BASIN 76D (KOOTENAI DRAINAGE) WHOSE POINT OF DIVERSION IS FROM THE MAINSTEM OF THE KOOTENAI RIVER AND NOT ITS TRIBUTARIES, THE PURPOSE OF WHOSE RIGHTS IS IRRIGATION AND WHOSE SOURCE OF SUPPLY IS SURFACE WATER, OR AGAINST JUNIOR USERS THE PURPOSE OF WHOSE RIGHTS IS IRRIGATION, WHOSE SOURCE OF SUPPLY IS GROUNDWATER CONNECTED TO THE MAINSTEM OF THE KOOTENAI RIVER AND WHOSE FLOW RATE IS GREATER THAN 100 GALLONS PER MINUTE.

THE EXERCISE OF THIS WATER RIGHT IS SUBJECT TO THE TERMS AND CONDITIONS OF THE WATER RIGHTS COMPACT ENTERED INTO BY THE CONFEDERATED SALISH & KOOTENAI TRIBES, THE STATE OF MONTANA, AND THE UNITED STATES OF AMERICA.

THE DESIGNATION OF A PLACE OF USE OF THIS WATER RIGHT IS A DESIGNATION FOR PURPOSES OF MEASUREMENT OF THE ENFORCEABLE LEVELS AND IS NOT A GEOGRAPHIC LIMITATION ON THE LOCATION OF JUNIOR WATER RIGHTS AGAINST WHOM THIS RIGHT MAY BE ENFORCED.

THE ABILITY TO ENFORCE THIS RIGHT SHALL BE SUSPENDED SO LONG AS LIBBY DAM REMAINS IN EXISTENCE AND THE ARMY CORPS OF ENGINEERS' (ACOE) OPERATION OF THAT DAM ARE CONDUCTED CONSISTENTLY WITH THE 2008 FEDERAL COLUMBIA RIVER POWER SYSTEM BIOLOGICAL OPINION, AND THE 2010 UPDATED BIOLOGICAL OPINION, SPECIFICALLY AS DESCRIBED IN REASONABLE AND PRUDENT ALTERNATIVE ACTION (RPA) NO. 4 (STORAGE PROJECT OPERATIONS), TABLE NO. 1 (LIBBY DAM), INCLUDING THE NORTHWEST POWER AND CONSERVATION COUNCIL'S 2003 MAINSTEM AMENDMENTS TO THE COLUMBIA RIVER BASIN FISH AND WILDLIFE PROGRAM, OR ANY SUBSEQUENT BIOLOGICAL OPINION(S) GOVERNING THE SAME RPA(S) AND OPERATIONS.

IN THE EVENT OF CHANGES TO THE ACOE'S RESPONSIBILITIES UNDER THE ENDANGERED SPECIES ACT OF 1973, 16 U.S.C. 1531, ET SEQ. (ESA), SUCH AS THE DELISTING OF RESIDENT AND ANADROMOUS FISH SPECIES, THAT NO LONGER REQUIRE THE ACOE TO OPERATE LIBBY DAM PURSUANT TO ESA SECTION 7 BIOLOGICAL OPINIONS OR OTHER SUBSTANTIVE ESA REQUIREMENTS, THE UNITED STATES, ACTING THROUGH THE ACOE, THE TRIBES, AND THE STATE SHALL ESTABLISH WRITTEN PROTOCOLS AND UNDERSTANDINGS ON MEETING AND ENFORCING THE TRIBES' MAINSTEM INSTREAM FLOW RIGHT ON THE KOOTENAI RIVER WHILE ALSO ENSURING THAT THE ACOE OPERATIONS OF LIBBY DAM MEET ALL FEDERAL STATUTORY AND REGULATORY REQUIREMENTS AND OBLIGATIONS. PROVIDED HOWEVER, THAT ANY SUCH ENFORCEMENT PROTOCOL SHALL NOT ALTER THE LIMITATIONS ON CALL SET FORTH IN ARTICLE III SECTION F OF THE WATER RIGHTS COMPACT ENTERED INTO BY THE CONFEDERATED SALISH & KOOTENAI TRIBES, THE STATE OF MONTANA, AND THE UNITED STATES OF AMERICA.

THIS IS A NONCONSUMPTIVE INSTREAM WATER RIGHT; THE PURPOSE AND INSTREAM PLACE OF USE CANNOT BE CHANGED.

76D 30063810 Technical Documentation

By way of the water rights compact entered into by the Confederated Salish & Kootenai Tribes, the State of Montana, and the United States of America, 76D 30063810 is hereby issued, creating a new and active enforceable water right, with a place of use along the reach of the Kootenai River starting just above the point where the Kootenai River crosses the Montana Idaho State Border and extending upstream along the Kootenai River to the confluence of the Kootenai and Yaak Rivers. The designation of a place of use of this water right is a designation for purposes of measurement of the enforceable levels and is not a geographic limitation on the location of junior water rights against whom this right may be enforced.

The priority date of this water righty is time immemorial.

The purpose of this water right is the maintenance and enhancement of fish habitat.

This water right shall not be exercised in conjunction with any artificial diversion.

The enforceable levels of this water right take the form of static distributions of unique daily flow values, one each for every day of the year. Call may be initiated on the day following a 24-hour period where average daily river flows fall below their respective daily enforceable value.

The owner of this water right shall be entitled to make a call, in accordance with State law, to enforce this water right only against junior water rights in Basin 76D (Kootenai Drainage) whose point of diversion is from the mainstem of the Kootenai River and not its tributaries, the purpose of whose rights is irrigation and whose source of supply is surface water, or against junior users the purpose of whose rights is irrigation, whose source of supply is groundwater connected to the mainstem to the Kootenai River and whose flow rate is greater than 100 gallons per minute.

Enforceable levels of this water right shall be measured at the USGS gage # 12305000 location on the Kootenai River at Leonia, Idaho (48°37'04"N, 116°02'47"W, NAD83) (NWNWNW SEC 20 T33N R34W). If USGS gage # 1230500 is discontinued or otherwise rendered nonfunctional, measurements shall be taken either at this same location or as near to that point as is reasonably practicable. The enforceable static individual daily flow values are described on Page 2 of this document.

The exercise of this water right is subject to the terms and conditions of the water rights compact entered into by the Confederated Salish and Kootenai Tribes, the State of Montana, and the United States of America.

Enforceable Daily Flows (CFS) for 76D 30063810 on the Kootenai River, Montana

	Month											
Day	Jan	Feb	Mar	Apr	May	Jun	Jul	Aug	Sep	Oct	Nov	Dec
1	2,581	2,523	2,676	4,844	14,129	35,769	19,027	8,715	5,689	4,565	3,984	3,172
2	2,560	2,549	2,689	5,140	14,812	33,965	18,669	8,514	5,652	4,554	3,931	3,159
3	2,563	2,576	2,708	5,457	15,519	32,420	18,283	8,301	5,606	4,542	3,884	3,144
4	2,547	2,588	2,731	5,786	16,213	31,347	17,866	8,072	5,579	4,529	3,846	3,128
5	2,499	2,583	2,748	6,014	16,848	30,657	17,389	7,841	5,541	4,516	3,848	3,103
6	2,478	2,575	2,760	6,244	17,357	30,192	16,846	7,631	5,517	4,511	3,879	3,058
7	2,478	2,579	2,780	6,449	17,717	29,819	16,291	7,440	5,490	4,501	3,886	2,991
8	2,474	2,604	2,799	6,612	17,940	29,442	15,814	7,267	5,469	4,489	3,891	2,953
9	2,475	2,620	2,863	6,729	18,137	29,019	15,417	7,095	5,446	4,465	3,908	2,857
10	2,483	2,623	2,897	6,819	18,388	28,547	15,048	6,925	5,436	4,436	3,889	2,816
11	2,485	2,624	2,929	6,907	18,741	28,037	14,682	6,767	5,406	4,404	3,868	2,773
12	2,478	2,628	2,971	7,032	19,231	27,520	14,345	6,616	5,382	4,376	3,836	2,724
13	2,463	2,638	3,009	7,221	19,862	27,011	14,025	6,601	5,358	4,340	3,796	2,686
14	2,439	2,639	3,025	7,470	20,604	26,537	13,702	6,620	5,341	4,321	3,766	2,651
15	2,410	2,614	3,026	7,805	21,362	26,108	13,355	6,614	5,324	4,308	3,741	2,646
16	2,375	2,589	3,009	8,263	22,026	25,689	12,981	6,587	5,279	4,296	3,682	2,643
17	2,337	2,572	3,032	8,860	22,569	25,231	12,610	6,559	5,226	4,284	3,649	2,660
18	2,302	2,564	3,061	9,518	23,026	24,752	12,274	6,531	5,166	4,285	3,571	2,704
19	2,278	2,567	3,097	10,172	23,429	24,310	11,972	6,487	5,114	4,286	3,476	2,788
20	2,267	2,563	3,146	10,768	23,867	23,906	11,698	6,386	5,066	4,284	3,374	2,884
21	2,267	2,556	3,184	11,317	24,492	23,499	11,444	6,244	5,014	4,267	3,256	2,963
22	2,276	2,555	3,209	11,821	25,461	23,057	11,188	6,128	4,956	4,251	3,159	3,032
23	2,298	2,558	3,231	12,212	26,965	22,572	10,927	6,033	4,904	4,238	3,153	3,065
24	2,325	2,576	3,226	12,439	29,049	22,062	10,665	5,969	4,858	4,230	3,183	3,056
25	2,358	2,610	3,323	12,565	31,620	21,553	10,386	5,916	4,808	4,227	3,203	3,009
26	2,386	2,626	3,457	12,641	34,318	21,051	10,105	5,866	4,754	4,226	3,209	2,916
27	2,408	2,640	3,599	12,725	36,564	20,577	9,847	5,826	4,699	4,214	3,203	2,813
28	2,433	2,650	3,757	12,869	37,997	20,128	9,601	5,815	4,652	4,178	3,184	2,727
29	2,466		4,030	13,120	38,573	19,718	9,368	5,808	4,621	4,132	3,164	2,664
30	2,490		4,298	13,535	38,322	19,364	9,142	5,791	4,595	4,074	3,171	2,613
31	2,508		4,568		37,338		8,923	5,746		4,028		2,587

Compact Appendix 26: Mainstem Swan River- Instream Fishery Abstract

Category: COMPACTED OFF RESERVATION

V1.2022_0309 APPENDIX 26 Page 1 of 2

STATE OF MONTANA

DEPARTMENT OF NATURAL RESOURCES AND CONSERVATION

1424 9TH AVENUE P.O.BOX 201601 HELENA, MONTANA 59620-1601

GENERAL ABSTRACT

Water Right Number: 76K 30063809 COMPACT

Version: 1 -- ORIGINAL RIGHT

Version Status:

Owners: USA (DEPT OF INTERIOR BUREAU OF INDIAN AFF)

IN TRUST FOR CONFEDERATED SALISH & KOOTENAI

TRIBES

OF MONTANA

911 NE 11TH AVENUE PORTLAND, OR 97232-4169

ALL COMMUNICATION SHALL BE COPIED TO THE CSKT TRIBAL CHAIRMAN AS THE

BENEFICIAL OWNER AT PO BOX 278, PABLO, MT 59855-0278.

Priority Date: TIME IMMEMORIAL
Purpose (use): INSTREAM FISHERY

Maximum Flow Rate: 2,716.00 CFS

THE ENFORCEABLE LEVELS OF THIS WATER RIGHT ARE INDIVIDUAL FOR EACH CALENDAR DAY OF THE YEAR AND ARE IDENTIFIED IN THE TECHNICAL DOCUMENTATION FILED WITH THIS WATER RIGHT (SEE SCANNED FILE IN THE DNRC WATER RIGHTS DATABASE FOR WATER RIGHT NUMBER 76K 30063809)

CALL MAY BE INITIATED ON THE DAY FOLLOWING A 24-HOUR PERIOD WHERE AVERAGE DAILY RIVER FLOWS FALL BELOW THEIR RESPECTIVE DAILY

ENFORCEABLE VALUE.

ENFORCEABLE LEVELS OF THIS WATER RIGHT SHALL BE MEASURED AT THE USGS GAGE #12370000 LOCATION ON THE SWAN RIVER NEAR BIG FORK, MONTANA (48°01'27.23"N, 113°58'43.75"W, NAD83) (NWSESW SEC 11 T26N R19W). IF USGS GAGE #12370000 IS DISCONTINUED OR OTHERWISE

RENDERED NONFUNCTIONAL, MEASUREMENTS SHALL BE TAKEN EITHER AT THIS SAME LOCATION OR AS NEAR TO THAT POINT AS IS REASONABLY

PRACTICABLE.

Maximum Volume:

Source Name: SWAN RIVER

Source Type: SURFACE WATER

Point of Diversion and Means of Diversion:

<u>ID</u> <u>Govt Lot</u> <u>Qtr Sec</u> <u>Sec</u> <u>Twp</u> <u>Rge</u> <u>County</u> 1 2 26N 19W LAKE

Period of Diversion: JANUARY 1 TO DECEMBER 31

Diversion Means: INSTREAM **Diversion Type:** PRIMARY

2 11 26N 19W LAKE

Period of Diversion: JANUARY 1 TO DECEMBER 31

Diversion Means: INSTREAM **Diversion Type:** PRIMARY

3 14 26N 19W LAKE

Period of Diversion: JANUARY 1 TO DECEMBER 31

Diversion Means: INSTREAM **Diversion Type:** PRIMARY

4 35 27N 19W FLATHEAD

Period of Diversion: JANUARY 1 TO DECEMBER 31

Diversion Means: INSTREAM **Diversion Type:** PRIMARY

Period of Use: JANUARY 1 to DECEMBER 31

Acres Govt Lot

Page 2 of 2

Place of Use: ID

1	2	26N	19W	LAKE
2	11	26N	19W	LAKE
3	14	26N	19W	LAKE
4	35	27N	19W	FLATHEAD

<u>Twp</u>

Rge County

Remarks:

THIS WATER RIGHT SHALL NOT BE EXERCISED IN CONJUNCTION WITH ANY ARTIFICIAL DIVERSION.

Qtr Sec Sec

THE OWNER OF THIS WATER RIGHT SHALL BE ENTITLED TO MAKE A CALL, IN ACCORDANCE WITH STATE LAW, TO ENFORCE THIS WATER RIGHT ONLY AGAINST JUNIOR WATER RIGHTS IN BASIN 76K (SWAN DRAINAGE) THE PURPOSE OF WHOSE RIGHTS IS IRRIGATION AND WHOSE SOURCE OF SUPPLY IS SURFACE WATER, OR AGAINST JUNIOR USERS THE PURPOSE OF WHOSE RIGHTS IS IRRIGATION, WHOSE SOURCE OF SUPPLY IS GROUNDWATER CONNECTED TO THE SURFACE SOURCES IN BASIN 76K (SWAN DRAINAGE) AND WHOSE FLOW RATE IS GREATER THAN 100 GALLONS PER MINUTE.

THE PLACE OF USE OF THIS WATER RIGHT INCLUDES THE REACH OF THE SWAN RIVER STARTING JUST ABOVE THE CONFLUENCE OF THE SWAN RIVER AND PETERSON CREEK (48°03'53"N, 113°58'29"W, NAD83) (NENENW SEC 35 T27N R19W) AND EXTENDING UPSTREAM TO THE CONFLUENCE OF THE SWAN RIVER AND JOHNSON CREEK (48°01'17"N, 113°58'46"W, NAD83) (NWNENW SEC 14 T26N R19W).

THE DESIGNATION OF A PLACE OF USE OF THIS WATER RIGHT IS A DESIGNATION FOR PURPOSES OF MEASUREMENT OF THE ENFORCEABLE LEVELS AND IS NOT A GEOGRAPHIC LIMITATION ON THE LOCATION OF JUNIOR WATER RIGHTS AGAINST WHOM THIS RIGHT MAY BE ENFORCED.

THE EXERCISE OF THIS WATER RIGHT IS SUBJECT TO THE TERMS AND CONDITIONS OF THE WATER RIGHTS COMPACT ENTERED INTO BY THE CONFEDERATED SALISH & KOOTENAI TRIBES, THE STATE OF MONTANA, AND THE UNITED STATES OF AMERICA.

THIS IS A NONCONSUMPTIVE INSTREAM WATER RIGHT; THE PURPOSE AND INSTREAM PLACE OF USE CANNOT BE CHANGED.

Compact Appendix 27: Mainstem Lower Clark Fork River- Instream Fishery Abstract

V1.2022_0309 APPENDIX 27 Page 1 of 2

STATE OF MONTANA
DEPARTMENT OF NATURAL RESOURCES AND CONSERVATION

1424 9TH AVENUE P.O.BOX 201601 HELENA, MONTANA 59620-1601

GENERAL ABSTRACT

Water Right Number: 76N 30063808 COMPACT

Version: 1 -- ORIGINAL RIGHT

Version Status:

Owners: USA (DEPT OF INTERIOR BUREAU OF INDIAN AFF)

IN TRUST FOR CONFEDERATED SALISH & KOOTENAI

TRIBES
OF MONTANA

911 NE 11TH AVENUE PORTLAND, OR 97232-4169

ALL COMMUNICATION SHALL BE COPIED TO THE CSKT TRIBAL CHAIRMAN AS THE

BENEFICIAL OWNER AT PO BOX 278, PABLO, MT 59855-0278.

Priority Date: TIME IMMEMORIAL
Purpose (use): INSTREAM FISHERY

Purpose Clarification: INSTREAM **Maximum Flow Rate:** 5,000.00 CFS

THE ENFORCEABLE LEVEL OF THIS WATER RIGHT SHALL BE MEASURED AT THE USGS GAGE #12391950 LOCATION ON THE CLARK RIVER BELOW CABINET GEORGE DAM, IDAHO (48°05'17"N, 116°04'22"W, NAD83) (NWSENE SEC 27 T55N R3E). IF USGS GAGE #12391950 IS DISCONTINUED OR OTHERWISE RENDERED NONFUNCTIONAL, MEASUREMENTS SHALL BE TAKEN EITHER AT THIS SAME LOCATION OR AS NEAR TO THAT POINT AS IS

REASONABLY PRACTICABLE.

CALL MAY BE INITIATED ON THE DAY FOLLOWING A 24-HOUR PERIOD WHERE AVERAGE DAILY RIVER FLOWS FALL BELOW THE ENFORCEABLE LEVEL OF

THIS WATER RIGHT.

FOR SO LONG AS THE CABINET GORGE AND NOXON DAMS REMAIN IN EXISTENCE, THE ENFORCEABLE LEVEL OF THIS RIGHT IS A FLOW RATE EQUAL TO THE LESSER OF 5,000 CFS OR THE MINIMUM FLOW LEVEL ESTABLISHED BY THE FERC AS A CONDITION ON THE LICENSE FOR THE CABINET GORGE AND NOXON DAMS AS THAT LICENSE CONDITION MAY BE

MODIFIED OVER TIME.

Maximum Volume:

Source Name: CLARK FORK

Source Type: SURFACE WATER

Point of Diversion and Means of Diversion:

<u>ID</u> <u>Govt Lot</u> <u>Qtr Sec</u> <u>Sec</u> <u>Twp</u> <u>Rge</u> <u>County</u> 1 27N 34W SANDERS

Period of Diversion: JANUARY 1 TO DECEMBER 31

Diversion Means: INSTREAM **Diversion Type:** PRIMARY

2 24 27N 35W SANDERS

Period of Diversion: JANUARY 1 TO DECEMBER 31

Diversion Means: INSTREAM **Diversion Type:** PRIMARY

Period of Use: JANUARY 1 to DECEMBER 30

Place of Use:

<u>ID</u> Acres Govt Lot **Qtr Sec Twp** Rge **County** Sec 1 19 34W SANDERS 27N 2 35W **SANDERS** 27N

Remarks:

V1.2022_0309 APPENDIX 27

Page 2 of 2

Remarks:

THE OWNER OF THIS WATER RIGHT SHALL BE ENTITLED TO MAKE A CALL, IN ACCORDANCE WITH STATE LAW, TO ENFORCE THIS WATER RIGHT ONLY AGAINST JUNIOR WATER RIGHTS IN BASIN 76N (LOWER CLARK FORK DRAINAGE) AND IN BASIN 76M (MIDDLE CLARK FORK DRAINAGE) WHOSE POINT OF DIVERSION IS FROM THE MAINSTEM OF THE CLARK FORK RIVER AND NOT ITS TRIBUTARIES, THE PURPOSE OF WHOSE RIGHTS IS IRRIGATION AND WHOSE SOURCE OF SUPPLY IS SURFACE WATER, OR AGAINST JUNIOR USERS THE PURPOSE OF WHOSE RIGHTS IS IRRIGATION, WHOSE SOURCE OF SUPPLY IS GROUNDWATER CONNECTED TO THE MAINSTEM OF THE CLARK FORK RIVER AND WHOSE FLOW RATE IS GREATER THAN 100 GALLONS PER MINUTE.

THIS WATER RIGHT SHALL NOT BE EXERCISED IN CONJUNCTION WITH ANY ARTIFICIAL DIVERSION.

THE DESIGNATION OF A PLACE OF USE OF THIS WATER RIGHT IS A DESIGNATION FOR PURPOSES OF MEASUREMENT OF THE ENFORCEABLE LEVELS AND IS NOT A GEOGRAPHIC LIMITATION ON THE LOCATION OF JUNIOR WATER RIGHTS AGAINST WHOM THIS RIGHT MAY BE ENFORCED.

THE PLACE OF USE OF THIS WATER RIGHT INCLUDES THE REACH OF THE CLARK FORK RIVER STARTING AT THE POINT WHERE THE CLARK FORK RIVER CROSSES THE MONTANA IDAHO STATE BORDER (48°05'21"N, 116°02'56"W, NAD83) (NWSENW SEC 24 T27N R35W) AND EXTENDING UPSTREAM TO THE CONFLUENCE OF THE CLARK FORK RIVER AND BLUE CREEK (48°05'46"N, 116°01'39"W, NAD83) (SWNWSE SEC 18 T27N R35W).

THE EXERCISE OF THIS WATER RIGHT IS SUBJECT TO THE TERMS AND CONDITIONS OF THE WATER RIGHTS COMPACT ENTERED INTO BY THE CONFEDERATED SALISH & KOOTENAI TRIBES, THE STATE OF MONTANA, AND THE UNITED STATES OF AMERICA.

THIS IS A NONCONSUMPTIVE INSTREAM WATER RIGHT; THE PURPOSE AND INSTREAM PLACE OF USE CANNOT BE CHANGED.

Compact Appendix 35: North Fork Placid Creek- Instream Fishery Abstract

V1.2022_0309 APPENDIX 35 Page 1 of 2

STATE OF MONTANA
DEPARTMENT OF NATURAL RESOURCES AND CONSERVATION

1424 9TH AVENUE P.O.BOX 201601 HELENA, MONTANA 59620-1601

GENERAL ABSTRACT

Water Right Number: 76F 30063811 COMPACT

Version: 1 -- ORIGINAL RIGHT

Version Status:

Owners: USA (DEPT OF INTERIOR BUREAU OF INDIAN AFF)

IN TRUST FOR CONFEDERATED SALISH & KOOTENAI

TRIBES

OF MONTANA

911 NE 11TH AVENUE PORTLAND, OR 97232-4169

ALL COMMUNICATION SHALL BE COPIED TO THE CSKT TRIBAL CHAIRMAN AS THE

BENEFICIAL OWNER AT PO BOX 278, PABLO, MT 59855-0278.

Priority Date: TIME IMMEMORIAL
Purpose (use): INSTREAM FISHERY

Maximum Flow Rate: 10.00 CFS

THE MEASUREMENT POINT FOR THIS WATER RIGHT SHALL BE ON THE NORTH FORK OF PLACID CREEK, BELOW THE NORTH FORK PLACID CREEK FIIP DIVERSION (SENWSE SEC 29 T17N R16W) (LAT 113 39' 43.59" LONG 47 11'

53.08").

CALL MAY BE INITIATED ON THE DAY FOLLOWING A 24-HOUR PERIOD WHERE

AVERAGE DAILY RIVER FLOWS FALL BELOW THEIR RESPECTIVE DAILY

ENFORCEABLE VALUE.

Maximum Volume:

Source Name: PLACID CREEK, NORTH FORK

Source Type: SURFACE WATER

Point of Diversion and Means of Diversion:

IDGovt LotQtr SecSecTwpRgeCounty1SENWSE2917N16WMISSOULA

Period of Diversion: JANUARY 1 TO DECEMBER 31 Flow Rate: 10.00 CFS

Diversion Means: INSTREAM **Diversion Type:** PRIMARY

Period of Use: JANUARY 1 to DECEMBER 31

Place of Use:

<u>ID</u> <u>Acres Govt Lot</u> <u>Qtr Sec Sec Twp Rge County</u>

1 SENWSE 29 17N 16W MISSOULA

Remarks:

THE EXERCISE OF THIS WATER RIGHT IS SUBJECT TO THE TERMS AND CONDITIONS OF THE WATER RIGHTS COMPACT ENTERED INTO BY THE CONFEDERATED SALISH & KOOTENAI TRIBES, THE STATE OF MONTANA, AND THE UNITED STATES OF AMERICA.

THE DESIGNATION OF A PLACE OF USE OF THIS WATER RIGHT IS A DESIGNATION FOR PURPOSES OF MEASUREMENT OF THE ENFORCEABLE LEVELS AND IS NOT A GEOGRAPHIC LIMITATION ON THE LOCATION OF JUNIOR WATER RIGHTS AGAINST WHOM THIS RIGHT MAY BE ENFORCED.

THIS WATER RIGHT SHALL NOT BE EXERCISED IN CONJUNCTION WITH ANY ARTIFICIAL DIVERSION.

THE TRIBES, AND/OR THE UNITED STATES ON BEHALF OF THE TRIBES, SHALL BE ENTITLED TO MAKE A CALL TO ENFORCE THIS WATER RIGHT ONLY AGAINST JUNIOR USERS THE PURPOSE OF WHOSE RIGHTS IS IRRIGATION AND WHOSE SOURCE OF SUPPLY IS SURFACE WATER OF PLACID CREEK, OR AGAINST JUNIOR USERS THE PURPOSE OF WHOSE RIGHTS IS IRRIGATION, WHOSE SOURCE OF SUPPLY IS GROUNDWATER CONNECTED TO PLACID CREEK AND WHOSE FLOW RATE IS GREATER THAN 100 GALLONS PER MINUTE.

REGARDING THE PLACID CANAL DIVERSION AS SET FORTH IN APPENDIX 3.2, THIS WATER RIGHT SHALL BE ADMINISTERED AS A MINIMUM ENFORCEABLE FLOW (MEF) AS DEFINED IN ARTICLE III.C.1.d.ii. AND IS SUBJECT TO THE CONDITIONS SET FORTH IN ARTICLE IV.C THROUGH F OF THE COMPACT.

THIS IS A NONCONSUMPTIVE INSTREAM WATER RIGHT; THE PURPOSE AND INSTREAM PLACE OF USE CANNOT BE CHANGED.

PROPOSED.V1.2015

March 8, 2022 76F 30063811 Category: COMPACTED OFF RESERVATION

V1.2022_0309 APPENDIX 35 Page 2 of 2

Remarks:

SEE 30063811 MAP EXHIBIT(S) 1.

Compact Appendix 36: Kootenai River Tributaries- Instream Fishery Abstracts

STATE OF MONTANA DEPARTMENT OF NATURAL RESOURCES AND CONSERVATION

1424 9TH AVENUE P.O.BOX 201601 HELENA, MONTANA 59620-1601

GENERAL ABSTRACT

Water Right Number: 76D 30052868 COMPACT

Version: 1 -- ORIGINAL RIGHT

Version Status:

Owners: USA (DEPT OF INTERIOR BUREAU OF INDIAN AFF)

IN TRUST FOR CONFEDERATED SALISH & KOOTENAI

TRIBES

OF MONTANA

911 NE 11TH AVENUE PORTLAND, OR 97232-4169

ALL COMMUNICATION SHALL BE COPIED TO THE CSKT TRIBAL CHAIRMAN AS THE

BENEFICIAL OWNER AT PO BOX 278, PABLO, MT 59855-0278.

Priority Date: TIME IMMEMORIAL
Purpose (use): INSTREAM FISHERY

Maximum Flow Rate: 446.40 CFS

Maximum Volume:

Source Name: SUTTON CREEK

Source Type: SURFACE WATER

Point of Diversion and Means of Diversion:

IDGovt LotQtr SecSecTwpRgeCounty1NENWNE3635N29WLINCOLN

Period of Diversion: JANUARY 1 TO JANUARY 31 Flow Rate: 26.40 CFS

FEBRUARY 1 TO FEBRUARY 28 Flow Rate: 25.10 CFS MARCH 1 TO MARCH 31 Flow Rate: 28.80 CFS **APRIL 1 TO APRIL 30** Flow Rate: 79.00 CFS MAY 1 TO MAY 31 Flow Rate: 239.10 CFS JUNE 1 TO JUNE 30 Flow Rate: 226.80 CFS JULY 1 TO JULY 31 Flow Rate: 118.60 CFS AUGUST 1 TO AUGUST 31 Flow Rate: 37.30 CFS SEPTEMBER 1 TO SEPTEMBER 30 Flow Rate: 27.60 CFS OCTOBER 1 TO OCTOBER 31 Flow Rate: 41.10 CFS **NOVEMBER 1 TO NOVEMBER 30** 38.70 CFS Flow Rate: **DECEMBER 1 TO DECEMBER 31** Flow Rate: 32.70 CFS

Diversion Means: INSTREAM **Diversion Type:** PRIMARY

Period of Use: JANUARY 1 to DECEMBER 31

Place of Use:

<u>ID</u> <u>Acres Govt Lot</u> <u>Qtr Sec</u> <u>Sec</u> <u>Twp</u> <u>Rge</u> <u>County</u> 1 NENWNE 36 35N 29W LINCOLN

Remarks:

THE PURPOSE OF THIS WATER RIGHT IS FOR THE MAINTENANCE AND ENHANCEMENT OF FISH HABITAT. THIS RIGHT SHALL NOT BE CHANGED TO ANY OTHER OR ADDITIONAL PURPOSE, CHANGED TO CONSUMPTIVE USE, OR TRANSFERRED TO DIFFERENT OWNERSHIP.

EXISTING WATER RIGHTS HELD BY THE UNITED STATES FOREST SERVICE PURSUANT TO THE UNITED STATES FOREST SERVICE-MONTANA WATER RIGHTS COMPACT, 85-20-1401, MCA, SHALL NOT BE SUBJECT TO CALL BY THE TRIBES AND/OR THE UNITED STATES ON BEHALF OF THE TRIBES.

THE PLACE OF USE OF THIS WATER RIGHT INCLUDES THE ENTIRE REACH OF THE DESIGNATED SOURCE, AND ALL TRIBUTARIES TO THAT SOURCE, STARTING JUST ABOVE THE CONFLUENCE WITH THE KOOTENAI RIVER.

THE POINT OF DIVERSION AND PLACE OF USE FOR THIS WATER RIGHT IS INSTREAM. THIS WATER RIGHT SHALL NOT BE EXERCISED IN CONJUNCTION WITH ANY ARTIFICIAL DIVERSION.

THE EXERCISE OF THIS WATER RIGHT IS SUBJECT TO THE TERMS AND CONDITIONS OF THE WATER RIGHTS COMPACT ENTERED INTO BY THE CONFEDERATED SALISH & KOOTENAI TRIBES, THE STATE OF MONTANA, AND THE UNITED STATES OF AMERICA.

PROPOSED.V1.2015

V1.2022_0309 APPENDIX 36

Page 2 of 2

Remarks

THE RECOGNITION OF THIS INSTREAM FLOW WATER RIGHT DOES NOT CONFER ON THE TRIBES ANY AUTHORITY OVER THE MANAGEMENT OF NATIONAL FOREST SYSTEM LANDS WITHIN BASIN 76D, OR ANY CLAIM TO OWNERSHIP OR OTHER RIGHTS IN THAT LAND. WITH THE EXCEPTION OF FUTURE DIVERSIONARY USES BY THE UNITED STATES ON NATIONAL FOREST SYSTEM LANDS IN EXCESS OF THE FOREST SERVICE'S RESERVED RIGHTS SET FORTH IN TO THE UNITED STATES FOREST SERVICE-MONTANA WATER RIGHTS COMPACT, 85-20-1401, MCA, THE TRIBES HOLD THE UNITED STATES HARMLESS FOR DELIVERY OF WATER OR MAINTENANCE OF FLOWS TO MEET THIS INSTREAM FLOW RIGHT IN BASIN 76D.

THE FLOWS QUANTIFIED FOR THIS RIGHT ARE ESTIMATED 10 % MEAN DAILY MONTHLY EXCEEDANCE DISCHARGE. IF THIS BASIN IS ADMINISTERED IN THE FUTURE AND A STREAM GAGE IS INSTALLED, THE 10% MEAN DAILY MONTHLY EXCEEDANCE DISCHARGE VALUE DETERMINED FROM ACTUAL STREAM GAGE DATA WILL BE THE QUANTITY OF THE WATER RIGHT.

Page 1 of 2

STATE OF MONTANA DEPARTMENT OF NATURAL RESOURCES AND CONSERVATION

1424 9TH AVENUE P.O.BOX 201601 HELENA, MONTANA 59620-1601

GENERAL ABSTRACT

Water Right Number: 76D 30052869 COMPACT

Version: 1 -- ORIGINAL RIGHT

Version Status:

Owners: USA (DEPT OF INTERIOR BUREAU OF INDIAN AFF)

IN TRUST FOR CONFEDERATED SALISH & KOOTENAI

TRIBES

OF MONTANA

911 NE 11TH AVENUE PORTLAND, OR 97232-4169

ALL COMMUNICATION SHALL BE COPIED TO THE CSKT TRIBAL CHAIRMAN AS THE

BENEFICIAL OWNER AT PO BOX 278, PABLO, MT 59855-0278.

Priority Date: TIME IMMEMORIAL
Purpose (use): INSTREAM FISHERY

Maximum Flow Rate: 259.40 CFS

Maximum Volume:

Source Name: BOULDER CREEK
Source Type: SURFACE WATER

Point of Diversion and Means of Diversion:

IDGovt LotQtr SecSecTwpRgeCounty1SESESE135N29WLINCOLN

Period of Diversion: JANUARY 1 TO JANUARY 31 Flow Rate: 14.20 CFS

FEBRUARY 1 TO FEBRUARY 28 Flow Rate: 12.40 CFS MARCH 1 TO MARCH 31 Flow Rate: 14.70 CFS **APRIL 1 TO APRIL 30** Flow Rate: 43.70 CFS MAY 1 TO MAY 31 Flow Rate: 137.90 CFS JUNE 1 TO JUNE 30 Flow Rate: 118.20 CFS JULY 1 TO JULY 31 Flow Rate: 90.90 CFS AUGUST 1 TO AUGUST 31 Flow Rate: 29.50 CFS Flow Rate: SEPTEMBER 1 TO SEPTEMBER 30 21.80 CFS OCTOBER 1 TO OCTOBER 31 Flow Rate: 25.50 CFS **NOVEMBER 1 TO NOVEMBER 30** 22.10 CFS Flow Rate: **DECEMBER 1 TO DECEMBER 31** Flow Rate: 17.60 CFS

Diversion Means: INSTREAM **Diversion Type:** PRIMARY

Period of Use: JANUARY 1 to DECEMBER 31

Place of Use:

<u>ID</u> <u>Acres Govt Lot</u> <u>Qtr Sec</u> <u>Sec</u> <u>Twp</u> <u>Rge</u> <u>County</u> 1 SESESE 1 35N 29W LINCOLN

Remarks:

THE PLACE OF USE OF THIS WATER RIGHT INCLUDES THE ENTIRE REACH OF THE DESIGNATED SOURCE, AND ALL TRIBUTARIES TO THAT SOURCE, STARTING JUST ABOVE THE CONFLUENCE WITH THE KOOTENAI RIVER.

THE EXERCISE OF THIS WATER RIGHT IS SUBJECT TO THE TERMS AND CONDITIONS OF THE WATER RIGHTS COMPACT ENTERED INTO BY THE CONFEDERATED SALISH & KOOTENAI TRIBES, THE STATE OF MONTANA, AND THE UNITED STATES OF AMERICA.

THE POINT OF DIVERSION AND PLACE OF USE FOR THIS WATER RIGHT IS INSTREAM. THIS WATER RIGHT SHALL NOT BE EXERCISED IN CONJUNCTION WITH ANY ARTIFICIAL DIVERSION.

THE PURPOSE OF THIS WATER RIGHT IS FOR THE MAINTENANCE AND ENHANCEMENT OF FISH HABITAT. THIS RIGHT SHALL NOT BE CHANGED TO ANY OTHER OR ADDITIONAL PURPOSE, CHANGED TO CONSUMPTIVE USE, OR TRANSFERRED TO DIFFERENT OWNERSHIP.

EXISTING WATER RIGHTS HELD BY THE UNITED STATES FOREST SERVICE PURSUANT TO THE UNITED STATES FOREST SERVICE-MONTANA WATER RIGHTS COMPACT, 85-20-1401, MCA, SHALL NOT BE SUBJECT TO CALL BY THE TRIBES AND/OR THE UNITED STATES ON BEHALF OF THE TRIBES.

PROPOSED.V1.2015

V1.2022_0309 APPENDIX 36

Page 2 of 2

Remarks

THE RECOGNITION OF THIS INSTREAM FLOW WATER RIGHT DOES NOT CONFER ON THE TRIBES ANY AUTHORITY OVER THE MANAGEMENT OF NATIONAL FOREST SYSTEM LANDS WITHIN BASIN 76D, OR ANY CLAIM TO OWNERSHIP OR OTHER RIGHTS IN THAT LAND. WITH THE EXCEPTION OF FUTURE DIVERSIONARY USES BY THE UNITED STATES ON NATIONAL FOREST SYSTEM LANDS IN EXCESS OF THE FOREST SERVICE'S RESERVED RIGHTS SET FORTH IN TO THE UNITED STATES FOREST SERVICE-MONTANA WATER RIGHTS COMPACT, 85-20-1401, MCA, THE TRIBES HOLD THE UNITED STATES HARMLESS FOR DELIVERY OF WATER OR MAINTENANCE OF FLOWS TO MEET THIS INSTREAM FLOW RIGHT IN BASIN 76D.

THE FLOWS QUANTIFIED FOR THIS RIGHT ARE ESTIMATED 10 % MEAN DAILY MONTHLY EXCEEDANCE DISCHARGE. IF THIS BASIN IS ADMINISTERED IN THE FUTURE AND A STREAM GAGE IS INSTALLED, THE 10% MEAN DAILY MONTHLY EXCEEDANCE DISCHARGE VALUE DETERMINED FROM ACTUAL STREAM GAGE DATA WILL BE THE QUANTITY OF THE WATER RIGHT.

V1.2022_0309 APPENDIX 36

Page 1 of 2

STATE OF MONTANA DEPARTMENT OF NATURAL RESOURCES AND CONSERVATION

1424 9TH AVENUE P.O.BOX 201601 HELENA, MONTANA 59620-1601

GENERAL ABSTRACT

Water Right Number: 76D 30063806 COMPACT

Version: 1 -- ORIGINAL RIGHT

Version Status:

Owners: USA (DEPT OF INTERIOR BUREAU OF INDIAN AFF)

IN TRUST FOR CONFEDERATED SALISH & KOOTENAI

TRIBES

OF MONTANA

911 NE 11TH AVENUE PORTLAND, OR 97232-4169

ALL COMMUNICATION SHALL BE COPIED TO THE CSKT TRIBAL CHAIRMAN AS THE

BENEFICIAL OWNER AT PO BOX 278, PABLO, MT 59855-0278.

Priority Date: TIME IMMEMORIAL
Purpose (use): INSTREAM FISHERY

Maximum Flow Rate: 108.10 CFS

Maximum Volume:

Source Name: STEEP CREEK

Source Type: SURFACE WATER

Point of Diversion and Means of Diversion:

IDGovt LotQtr SecSecTwpRgeCounty1SESENW3135N29WLINCOLN

Period of Diversion: JANUARY 1 TO JANUARY 31 Flow Rate: 4.40 CFS

FEBRUARY 1 TO FEBRUARY 28 Flow Rate: 4.30 CFS MARCH 1 TO MARCH 31 Flow Rate: 4.30 CFS APRIL 1 TO APRIL 30 Flow Rate: 17.80 CFS MAY 1 TO MAY 31 Flow Rate: 57.90 CFS JUNE 1 TO JUNE 30 Flow Rate: 36.40 CFS JULY 1 TO JULY 31 Flow Rate: 25.40 CFS AUGUST 1 TO AUGUST 31 Flow Rate: 8.30 CFS Flow Rate: SEPTEMBER 1 TO SEPTEMBER 30 6.60 CFS OCTOBER 1 TO OCTOBER 31 Flow Rate: 11.60 CFS **NOVEMBER 1 TO NOVEMBER 30** 8.40 CFS Flow Rate: **DECEMBER 1 TO DECEMBER 31** Flow Rate: 6.00 CFS

Diversion Means: INSTREAM **Diversion Type:** PRIMARY

Period of Use: JANUARY 1 to DECEMBER 31

Place of Use:

IDAcresGovt LotQtr SecSecTwpRgeCounty1SESENW3135N29WLINCOLN

Remarks:

THE PURPOSE OF THIS WATER RIGHT IS FOR THE MAINTENANCE AND ENHANCEMENT OF FISH HABITAT. THIS RIGHT SHALL NOT BE CHANGED TO ANY OTHER OR ADDITIONAL PURPOSE, CHANGED TO CONSUMPTIVE USE, OR TRANSFERRED TO DIFFERENT OWNERSHIP.

EXISTING WATER RIGHTS HELD BY THE UNITED STATES FOREST SERVICE PURSUANT TO THE UNITED STATES FOREST SERVICE-MONTANA WATER RIGHTS COMPACT, 85-20-1401, MCA, SHALL NOT BE SUBJECT TO CALL BY THE TRIBES AND/OR THE UNITED STATES ON BEHALF OF THE TRIBES.

THE PLACE OF USE OF THIS WATER RIGHT INCLUDES THE ENTIRE REACH OF THE DESIGNATED SOURCE, AND ALL TRIBUTARIES TO THAT SOURCE, STARTING JUST ABOVE THE CONFLUENCE WITH BIG CREEK.

THE POINT OF DIVERSION AND PLACE OF USE FOR THIS WATER RIGHT IS INSTREAM. THIS WATER RIGHT SHALL NOT BE EXERCISED IN CONJUNCTION WITH ANY ARTIFICIAL DIVERSION.

THE EXERCISE OF THIS WATER RIGHT IS SUBJECT TO THE TERMS AND CONDITIONS OF THE WATER RIGHTS COMPACT ENTERED INTO BY THE CONFEDERATED SALISH & KOOTENAI TRIBES, THE STATE OF MONTANA, AND THE UNITED STATES OF AMERICA.

PROPOSED.V1.2015

V1.2022_0309 APPENDIX 36 Page 2 of 2

Remarks.

THE RECOGNITION OF THIS INSTREAM FLOW WATER RIGHT DOES NOT CONFER ON THE TRIBES ANY AUTHORITY OVER THE MANAGEMENT OF NATIONAL FOREST SYSTEM LANDS WITHIN BASIN 76D, OR ANY CLAIM TO OWNERSHIP OR OTHER RIGHTS IN THAT LAND. WITH THE EXCEPTION OF FUTURE DIVERSIONARY USES BY THE UNITED STATES ON NATIONAL FOREST SYSTEM LANDS IN EXCESS OF THE FOREST SERVICE'S RESERVED RIGHTS SET FORTH IN TO THE UNITED STATES FOREST SERVICE-MONTANA WATER RIGHTS COMPACT, 85-20-1401, MCA, THE TRIBES HOLD THE UNITED STATES HARMLESS FOR DELIVERY OF WATER OR MAINTENANCE OF FLOWS TO MEET THIS INSTREAM FLOW RIGHT IN BASIN 76D.

THE FLOWS QUANTIFIED FOR THIS RIGHT ARE ESTIMATED 10 % MEAN DAILY MONTHLY EXCEEDANCE DISCHARGE. IF THIS BASIN IS ADMINISTERED IN THE FUTURE AND A STREAM GAGE IS INSTALLED, THE 10% MEAN DAILY MONTHLY EXCEEDANCE DISCHARGE VALUE DETERMINED FROM ACTUAL STREAM GAGE DATA WILL BE THE QUANTITY OF THE WATER RIGHT.

STATE OF MONTANA DEPARTMENT OF NATURAL RESOURCES AND CONSERVATION

1424 9TH AVENUE P.O.BOX 201601 HELENA, MONTANA 59620-1601

GENERAL ABSTRACT

Water Right Number: 76D 30063807 COMPACT

Version: 1 -- ORIGINAL RIGHT

Version Status:

Owners: USA (DEPT OF INTERIOR BUREAU OF INDIAN AFF)

IN TRUST FOR CONFEDERATED SALISH & KOOTENAI

TRIBES

OF MONTANA

911 NE 11TH AVENUE PORTLAND, OR 97232-4169

ALL COMMUNICATION SHALL BE COPIED TO THE CSKT TRIBAL CHAIRMAN AS THE

BENEFICIAL OWNER AT PO BOX 278, PABLO, MT 59855-0278.

Priority Date: TIME IMMEMORIAL
Purpose (use): INSTREAM FISHERY

Maximum Flow Rate: 1,471.10 CFS

Maximum Volume:

Source Name: BIG CREEK

Source Type: SURFACE WATER

Point of Diversion and Means of Diversion:

IDGovt LotQtr SecSecTwpRgeCounty1SWSENE234N29WLINCOLN

Period of Diversion: JANUARY 1 TO JANUARY 31 Flow Rate: 81.30 CFS

FEBRUARY 1 TO FEBRUARY 28 Flow Rate: 94.10 CFS MARCH 1 TO MARCH 31 Flow Rate: 98.80 CFS APRIL 1 TO APRIL 30 Flow Rate: 294.20 CFS MAY 1 TO MAY 31 Flow Rate: 784.40 CFS JUNE 1 TO JUNE 30 Flow Rate: 491.40 CFS JULY 1 TO JULY 31 Flow Rate: 265.00 CFS AUGUST 1 TO AUGUST 31 Flow Rate: 76.00 CFS SEPTEMBER 1 TO SEPTEMBER 30 Flow Rate: 54.40 CFS OCTOBER 1 TO OCTOBER 31 Flow Rate: 99.80 CFS **NOVEMBER 1 TO NOVEMBER 30** 109.00 CFS Flow Rate: **DECEMBER 1 TO DECEMBER 31** Flow Rate: 102.00 CFS

Diversion Means: INSTREAM **Diversion Type:** PRIMARY

Period of Use: JANUARY 1 to DECEMBER 31

Place of Use:

<u>ID</u> <u>Acres Govt Lot</u> <u>Qtr Sec</u> <u>Sec</u> <u>Twp</u> <u>Rge</u> <u>County</u> 1 SWSENE 2 34N 29W LINCOLN

Remarks:

THE PURPOSE OF THIS WATER RIGHT IS FOR THE MAINTENANCE AND ENHANCEMENT OF FISH HABITAT. THIS RIGHT SHALL NOT BE CHANGED TO ANY OTHER OR ADDITIONAL PURPOSE, CHANGED TO CONSUMPTIVE USE, OR TRANSFERRED TO DIFFERENT OWNERSHIP.

THE PLACE OF USE OF THIS WATER RIGHT INCLUDES THE ENTIRE REACH OF THE DESIGNATED SOURCE, AND ALL TRIBUTARIES TO THAT SOURCE, STARTING JUST ABOVE THE CONFLUENCE WITH THE KOOTENAI RIVER.

THE EXERCISE OF THIS WATER RIGHT IS SUBJECT TO THE TERMS AND CONDITIONS OF THE WATER RIGHTS COMPACT ENTERED INTO BY THE CONFEDERATED SALISH & KOOTENAI TRIBES, THE STATE OF MONTANA, AND THE UNITED STATES OF AMERICA.

THE POINT OF DIVERSION AND PLACE OF USE FOR THIS WATER RIGHT IS INSTREAM. THIS WATER RIGHT SHALL NOT BE EXERCISED IN CONJUNCTION WITH ANY ARTIFICIAL DIVERSION.

EXISTING WATER RIGHTS HELD BY THE UNITED STATES FOREST SERVICE PURSUANT TO THE UNITED STATES FOREST SERVICE-MONTANA WATER RIGHTS COMPACT, 85-20-1401, MCA, SHALL NOT BE SUBJECT TO CALL BY THE TRIBES AND/OR THE UNITED STATES ON BEHALF OF THE TRIBES.

PROPOSED.V1.2015

V1.2022_0309 APPENDIX 36 Page 2 of 2

Remarks

THE RECOGNITION OF THIS INSTREAM FLOW WATER RIGHT DOES NOT CONFER ON THE TRIBES ANY AUTHORITY OVER THE MANAGEMENT OF NATIONAL FOREST SYSTEM LANDS WITHIN BASIN 76D, OR ANY CLAIM TO OWNERSHIP OR OTHER RIGHTS IN THAT LAND. WITH THE EXCEPTION OF FUTURE DIVERSIONARY USES BY THE UNITED STATES ON NATIONAL FOREST SYSTEM LANDS IN EXCESS OF THE FOREST SERVICE'S RESERVED RIGHTS SET FORTH IN TO THE UNITED STATES FOREST SERVICE-MONTANA WATER RIGHTS COMPACT, 85-20-1401, MCA, THE TRIBES HOLD THE UNITED STATES HARMLESS FOR DELIVERY OF WATER OR MAINTENANCE OF FLOWS TO MEET THIS INSTREAM FLOW RIGHT IN BASIN 76D.

THE FLOWS QUANTIFIED FOR THIS RIGHT ARE ESTIMATED 10 % MEAN DAILY MONTHLY EXCEEDANCE DISCHARGE. IF THIS BASIN IS ADMINISTERED IN THE FUTURE AND A STREAM GAGE IS INSTALLED, THE 10% MEAN DAILY MONTHLY EXCEEDANCE DISCHARGE VALUE DETERMINED FROM ACTUAL STREAM GAGE DATA WILL BE THE QUANTITY OF THE WATER RIGHT.

Exhibit 2, Appendix 3

Lists and Abstracts of the Tribes' Water Rights Under Articles III.D.4.a.i and D.5 of the Compact

Compact Appendix 28: Co-owned CKST- MFWP Instream Flow Water Rights

Appendix 28 Confederated Salish and Kootenai Tribes – Montana Water Rights Compact FWP Claims co-owned by the CSKT to be finally decreed as part of the Compact:

Flathead Basin

Middle Fork Flathead River

76I 134924 00, 76I 134925 00, 76I 134926 00, 76I 134927 00, 76I 134928 00, 76I 134929 00

South Fork Flathead River

76J 134968 00, 76J 134969 00, 76J 134970 00, 76J 134971 00, 76J 134972 00, 76J 134973 00, 76J 179244 00, 76J 179245 00

Rock Creek Basin

Rock Creek

76E 133208 00, 76E 133209 00, 76E 133210 00, 76E 133211 00, 76E 133212 00, 76E 133213 00, 76E 133214 00, 76E 133215 00, 76E 133216 00, 76E 133217 00, 76E 133218 00, 76E 133219 00

Blackfoot Basin

Ward Creek (Browns L.)	76F 167411 00
<u>Upsata Lake</u>	76F 167412 00
Harpers Lake	76F 149231 00
Clearwater (Salmon L.)	76F 149469 00
Owl Creek (Placid Lake)	76F 149472 00
Clearwater (Seeley Lake)	76F 149471 00
Clearwater (Lake Inez)	76F 149466 00
Clearwater (Lake Alva)	76F 149467 00
Clearwater (Rainy Lake)	76F 149468 00
Clearwater Lake	76F 149470 00

Compact Appendix 30: Co-owned CSKT- MFWP Milltown Instream Fishery Rights Abstracts

Category: COMPACTED OFF RESERVATION

V1.2022_0309 APPENDIX 30

Page 1 of 3

STATE OF MONTANA DEPARTMENT OF NATURAL RESOURCES AND CONSERVATION

1424 9TH AVENUE P.O.BOX 201601 HELENA, MONTANA 59620-1601

GENERAL ABSTRACT

Water Right Number: 76M 94404-01 STATEMENT OF CLAIM

Version: 1 -- ORIGINAL RIGHT

Version Status: ACTIVE

Owners: MONTANA, STATE OF DEPT OF FISH WILDLIFE & PARKS

PO BOX 200701

HELENA, MT 59620-0701

CONFEDERATED SALISH & KOOTENAI TRIBES

%LEGAL DEPARTMENT

PO BOX 278

PABLO, MT 59855-0278

ALL COMMUNICATION SHALL BE COPIED TO THE CSKT TRIBAL CHAIRMAN AS THE

BENEFICIAL OWNER AT PO BOX 278, PABLO, MT 59855-0278.

THE CONFEDERATED SALISH AND KOOTENAI TRIBES BECOME COOWNERS OF THIS WATER RIGHT ON THE EFFECTIVE DATE OF THE COMPACT, WHICH IS THE DATE ON WHICH THE COMPACT IS FINALLY APPROVED BY THE TRIBES, BY THE STATE, AND BY THE UNITED STATES, AND ON WHICH THE LAW OF ADMINISTRATION (APPENDIX 4 OF THE COMPACT) HAS BEEN ENACTED AND TAKEN EFFECT AS THE LAW OF THE

STATE AND THE TRIBES, WHICHEVER DATE IS LATEST.

Priority Date: DECEMBER 11, 1904

Enforceable Priority Date: DECEMBER 11, 1904

Purpose (use): INSTREAM FISHERY

Maximum Flow Rate: 833.00 CFS

FOR ANY ANALYSIS OF THE LEGAL AVAILABILITY OF WATER IN BASINS 76F (BLACKFOOT RIVER), 76G (CLARK FORK RIVER ABOVE BLACKFOOT RIVER), 76E (ROCK CREEK, TRIBUTARY OF THE CLARK FORK RIVER). AND 76GJ (FLINT CREEK), THIS RIGHT SHALL BE CONSIDERED CONJOINED TO WATER RIGHT 76M 94404-02, TO HAVE A CUMULATIVE YEAR-ROUND FLOW RATE OF 2,000 CFS AS MEASURED BELOW THE CONFLUENCE OF THE CLARK FORK AND BLACKFOOT RIVERS AT THE LOCATION OF USGS GAGE #12340500 ABOVE MISSOULA (46 52 38.06 N, 113 55 54.99 W, NAD83) (NWNWNW SEC19 T13N

R18W).

THE ENFORCEABLE LEVELS OF THIS WATER RIGHT ARE INDIVIDUAL FOR EACH CALENDAR DAY OF THE YEAR AND ARE IDENTIFIED IN THE TECHNICAL DOCUMENTATION FILED WITH THIS WATER RIGHT (SEE SCANNED FILE IN THE DNRC WATER RIGHTS DATABASE FOR WATER RIGHT NUMBERS 76M 94404-01 AND 76M 94404-02).

CALL MAY BE INITIATED ON THE DAY FOLLOWING A FIVE-CONSECUTIVE-DAY PERIOD WHERE FOUR OUT OF FIVE AVERAGE DAILY RIVER FLOWS FALL BELOW THEIR RESPECTIVE DAILY ENFORCEABLE VALUES; CALL MAY PERSIST UNTIL SUCH TIME AS TWO AVERAGE DAILY FLOWS OF THE PREVIOUS FIVE-CONSECUTIVE-DAY-PERIOD ARE IN EXCESS OF THEIR

RESPECTIVE DAILY ENFORCEABLE VALUES.

ENFORCEABLE LEVELS OF THIS WATER RIGHT SHALL BE MEASURED AT THE USGS GAGE #12334550 LOCATION ON THE MAINSTEM OF THE CLARK FORK RIVER @ TURAH BRIDGE, MONTANA (46 49 33.28 N, 113 48 50.51 W, NAD83) (SWNWSW SEC 1 T12N R18W). IF USGS GAGE #12334550 IS DISCONTINUED OR OTHERWISE RENDERED NONFUNCTIONAL, MEASUREMENTS SHALL BE TAKEN EITHER AT THIS SAME LOCATION OR AT A POINT DOWNSTREAM AS NEAR AS REASONABLY PRACTICABLE TO THE CONFLUENCE OF THE CLARK

FORK AND BLACKFOOT RIVERS.

Maximum Volume:

Source Name: CLARK FORK

Source Type: SURFACE WATER

Point of Diversion and Means of Diversion:

<u>ID</u> <u>Govt Lot</u> <u>Qtr Sec</u> <u>Sec</u> <u>Twp</u> <u>Rge</u> <u>County</u> 1 12N 18W MISSOULA

Period of Diversion: JANUARY 1 TO DECEMBER 31

Diversion Means: INSTREAM **Diversion Type:** PRIMARY

PROPOSED.V1.2015

IDGovt LotQtr SecSecTwpRgeCounty212N18WMISSOULA

Period of Diversion: JANUARY 1 TO DECEMBER 31

Diversion Means: INSTREAM **Diversion Type:** PRIMARY

3 12N 18W MISSOULA

Period of Diversion: JANUARY 1 TO DECEMBER 31

Diversion Means: INSTREAM **Diversion Type:** PRIMARY

4 7 12N 18W MISSOULA

Period of Diversion: JANUARY 1 TO DECEMBER 31

Diversion Means: INSTREAM **Diversion Type:** PRIMARY

5 12 12N 18W MISSOULA

Period of Diversion: JANUARY 1 TO DECEMBER 31

Diversion Means: INSTREAM **Diversion Type:** PRIMARY

6 18 12N 18W MISSOULA

Period of Diversion: JANUARY 1 TO DECEMBER 31

Diversion Means: INSTREAM **Diversion Type:** PRIMARY

7 21 13N 18W MISSOULA

Period of Diversion: JANUARY 1 TO DECEMBER 31

Diversion Means: INSTREAM **Diversion Type:** PRIMARY

8 27 13N 18W MISSOULA

Period of Diversion: JANUARY 1 TO DECEMBER 31

Diversion Means: INSTREAM **Diversion Type:** PRIMARY

9 28 13N 18W MISSOULA

Period of Diversion: JANUARY 1 TO DECEMBER 31

Diversion Means: INSTREAM **Diversion Type:** PRIMARY

10 34 13N 18W MISSOULA

Period of Diversion: JANUARY 1 TO DECEMBER 31

Diversion Means: INSTREAM **Diversion Type:** PRIMARY

11 35 13N 18W MISSOULA

Period of Diversion: JANUARY 1 TO DECEMBER 31

Diversion Means: INSTREAM **Diversion Type:** PRIMARY

Period of Use: JANUARY 1 to DECEMBER 31

Place of Use:

<u>ID</u>	<u>Acres</u>	Govt Lot	Qtr Sec	<u>Sec</u>	<u>Twp</u>	Rge	County
1				1	12N	18W	MISSOULA
2				2	12N	18W	MISSOULA
3				3	12N	18W	MISSOULA
4				7	12N	18W	MISSOULA
5				12	12N	18W	MISSOULA
6				18	12N	18W	MISSOULA
7				21	13N	18W	MISSOULA
8				27	13N	18W	MISSOULA
9				28	13N	18W	MISSOULA
10				34	13N	18W	MISSOULA
11				35	13N	18W	MISSOULA

Remarks:

THE OWNERS OF THIS WATER RIGHT SHALL BE ENTITLED TO MAKE A CALL, IN ACCORDANCE WITH STATE LAW, TO ENFORCE THIS WATER RIGHT ONLY AGAINST JUNIOR WATER RIGHTS IN BASINS 76G (CLARK FORK ABOVE BLACKFOOT RIVER), 76E (ROCK CREEK, TRIBUTARY TO THE CLARK FORK), AND 76GJ (FLINT CREEK), THAT:

- 1) HAVE A PRIORITY DATE EARLIER THAN THE DATE ON WHICH THE RATIFICATION BY THE MONTANA LEGISLATURE OF THE WATER RIGHTS COMPACT ENTERED INTO BY THE CONFEDERATED SALISH & KOOTENAI TRIBES, THE STATE OF MONTANA, AND THE UNITED STATES OF AMERICA TAKES EFFECT UNDER STATE LAW (APRIL 24, 2015), HAVE A PURPOSE OF IRRIGATION AND WHOSE SOURCE OF SUPPLY IS SURFACE WATER;
- 2) HAVE A PRIORITY DATE EARLIER THAN THE DATE ON WHICH THE RATIFICATION BY THE MONTANA LEGISLATURE OF THE WATER RIGHTS COMPACT ENTERED INTO BY THE CONFEDERATED SALISH & KOOTENAI TRIBES, THE STATE OF MONTANA, AND THE UNITED STATES OF AMERICA TAKES EFFECT UNDER STATE LAW (APRIL 24, 2015), AND HAVE A PURPOSE OF IRRIGATION, WHOSE SOURCE OF SUPPLY IS GROUNDWATER AND WHOSE FLOW RATE IS GREATER THAN 100 GALLONS PER MINUTE; OR
- 3) HAVE A PRIORITY DATE LATER THAN THE DATE ON WHICH THE RATIFICATION BY THE MONTANA LEGISLATURE OF THE WATER RIGHTS COMPACT ENTERED INTO BY THE CONFEDERATED SALISH & KOOTENAI TRIBES, THE STATE OF MONTANA, AND THE UNITED STATES OF AMERICA TAKES EFFECT UNDER STATE LAW (APRIL 24, 2015).

THE ABILITY TO ENFORCE THIS RIGHT SHALL BE SUSPENDED UNTIL APRIL 24, 2025, WHICH IS 10 YEARS FROM THE DATE THE RATIFICATION OF THIS COMPACT BY THE MONTANA LEGISLATURE BECAME EFFECTIVE UNDER STATE LAW (APRIL 24, 2015).

THIS WATER RIGHT SHALL NOT BE EXERCISED IN CONJUNCTION WITH ANY ARTIFICIAL DIVERSION.

THE EXERCISE OF THIS WATER RIGHT IS SUBJECT TO THE TERMS AND CONDITIONS OF THE WATER RIGHTS COMPACT ENTERED INTO BY THE CONFEDERATED SALISH & KOOTENAI TRIBES, THE STATE OF MONTANA, AND THE UNITED STATES OF AMERICA.

THE DESIGNATION OF A PLACE OF USE OF THIS WATER RIGHT IS A DESIGNATION FOR PURPOSES OF MEASUREMENT OF THE ENFORCEABLE LEVELS AND IS NOT A GEOGRAPHIC LIMITATION ON THE LOCATION OF JUNIOR WATER RIGHTS AGAINST WHOM THIS RIGHT MAY BE ENFORCED.

WATER RIGHT 76M 94404-00 HAS BEEN CHANGED FROM HYDROPOWER GENERATION TO INSTREAM FISHERY AND SPLIT INTO WATER RIGHTS 76M 94404-01 AND 76M 94404-02 BY THE MONTANA LEGISLATURE'S RATIFICATION OF THE WATER RIGHTS COMPACT ENTERED INTO BY THE CONFEDERATED SALISH & KOOTENAI TRIBES, THE STATE OF MONTANA, AND THE UNITED STATES OF AMERICA. 76M 94404-00 CAN NO LONGER BE CHANGED.

THE PLACE OF USE OF THIS WATER RIGHT INCLUDES THE REACH OF THE CLARK FORK RIVER STARTING JUST ABOVE THE CONFLUENCE OF THE CLARK FORK AND BLACKFOOT RIVERS (46 52 17 N, 113 53 16 W, NAD27) (NESWNW SEC 21 T13N R18W) AND EXTENDING UPSTREAM TO THE CONFLUENCE OF THE CLARK FORK RIVER AND ALLEN CREEK (46 47 47 N, 113 47 0, NAD27) (SENWSE SEC 18 T12N R17W).

76M 94404-01 & 76M 94404-02 ARE NONCONSUMPTIVE INSTREAM WATER RIGHTS AND THE PURPOSES AND INSTREAM PLACES OF USE CANNOT BE CHANGED.

OWNERSHIP UPDATE RECEIVED

OWNERSHIP UPDATE TYPE 608 # 230174 RECEIVED 09/17/2021.

V1.2022_0309 APPENDIX 30 Page 1 of 4

STATE OF MONTANA

DEPARTMENT OF NATURAL RESOURCES AND CONSERVATION

1424 9TH AVENUE P.O.BOX 201601 HELENA, MONTANA 59620-1601

GENERAL ABSTRACT

Water Right Number: 76M 94404-02 STATEMENT OF CLAIM

Version: 1 -- ORIGINAL RIGHT

Version Status: ACTIVE

Owners: MONTANA, STATE OF DEPT OF FISH WILDLIFE & PARKS

PO BOX 200701

HELENA, MT 59620-0701

CONFEDERATED SALISH & KOOTENAI TRIBES

%LEGAL DEPARTMENT

PO BOX 278

PABLO, MT 59855-0278

ALL COMMUNICATION SHALL BE COPIED TO THE CSKT TRIBAL CHAIRMAN AS THE

BENEFICIAL OWNER AT PO BOX 278, PABLO, MT 59855-0278.

THE CONFEDERATED SALISH AND KOOTENAI TRIBES BECOME COOWNERS OF THIS WATER RIGHT ON THE EFFECTIVE DATE OF THE COMPACT, WHICH IS THE DATE ON WHICH THE COMPACT IS FINALLY APPROVED BY THE TRIBES, BY THE STATE, AND BY THE UNITED STATES, AND ON WHICH THE LAW OF ADMINISTRATION (APPENDIX 4 OF THE COMPACT) HAS BEEN ENACTED AND TAKEN EFFECT AS THE LAW OF THE

STATE AND THE TRIBES, WHICHEVER DATE IS LATEST.

Priority Date: DECEMBER 11, 1904

Enforceable Priority Date: DECEMBER 11, 1904

Purpose (use): INSTREAM FISHERY

Maximum Flow Rate: 1,167.00 CFS

FOR ANY ANALYSIS OF THE LEGAL AVAILABILITY OF WATER IN BASINS 76F (BLACKFOOT RIVER), 76G (CLARK FORK RIVER ABOVE BLACKFOOT RIVER), 76E (ROCK CREEK, TRIBUTARY OF THE CLARK FORK RIVER). AND 76GJ (FLINT CREEK), THIS RIGHT SHALL BE CONSIDERED CONJOINED TO WATER RIGHT 76M 94404-01, TO HAVE A CUMULATIVE YEAR-ROUND FLOW RATE OF 2,000 CFS AS MEASURED BELOW THE CONFLUENCE OF THE CLARK FORK AND BLACKFOOT RIVERS AT THE LOCATION OF USGS GAGE #12340500 ABOVE MISSOULA (46 52 38.06 N, 113 55 54.99 W, NAD83) (NWNWNW SEC19 T13N

R18W).

THE ENFORCEABLE LEVELS OF THIS WATER RIGHT ARE INDIVIDUAL FOR EACH CALENDAR DAY OF THE YEAR AND ARE IDENTIFIED IN THE TECHNICAL DOCUMENTATION FILED WITH THIS WATER RIGHT (SEE SCANNED FILE IN THE DNRC WATER RIGHTS DATABASE FOR WATER RIGHT NUMBERS 76M 94404-01 AND 76M 94404-02)

AND 76M 94404-02).

CALL MAY BE INITIATED ON THE DAY FOLLOWING A FIVE-CONSECUTIVE-DAY-PERIOD WHERE FOUR OUT OF FIVE AVERAGE DAILY RIVER FLOWS FALL BELOW THEIR RESPECTIVE DAILY ENFORCEABLE VALUES; CALL MAY PERSIST UNTIL SUCH TIME AS TWO AVERAGE DAILY FLOWS OF THE PREVIOUS FIVE-CONSECUTIVE-DAY-PERIOD ARE IN EXCESS OF THEIR RESPECTIVE DAILY ENFORCEABLE VALUES.

ENFORCEABLE LEVELS OF THIS WATER RIGHT SHALL BE MEASURED AT THE USGS GAGE #12340000 LOCATION ON THE MAINSTEM OF THE BLACKFOOT RIVER @ BONNER, MONTANA (46 53 57.88 N, 113 45 22.75 W, NAD83) (SESENW SEC 9 T13N R17W). IF USGS GAGE #12340000 IS DISCONTINUED OR OTHERWISE RENDERED NONFUNCTIONAL, MEASUREMENTS SHALL BE TAKEN EITHER AT THIS SAME LOCATION OR AT A POINT DOWNSTREAM AS

NEAR AS REASONABLY PRACTICABLE TO THE CONFLUENCE OF THE CLARK FORK AND BLACKFOOT RIVERS.

Maximum Volume:

Source Name: BLACKFOOT RIVER
Source Type: SURFACE WATER

Point of Diversion and Means of Diversion:

<u>ID</u> <u>Govt Lot</u> <u>Qtr Sec</u> <u>Sec</u> <u>Twp</u> <u>Rge</u> <u>County</u> 1 2 13N 17W MISSOULA

Period of Diversion: JANUARY 1 TO DECEMBER 31

Diversion Means: INSTREAM **Diversion Type:** PRIMARY

PROPOSED.V1.2015

<u>ID</u> <u>Govt Lot</u> <u>Qtr Sec</u> <u>Sec</u> <u>Twp</u> <u>Rge</u> <u>County</u> 2 7 13N 17W MISSOULA

Period of Diversion: JANUARY 1 TO DECEMBER 31

Diversion Means: INSTREAM **Diversion Type:** PRIMARY

3 8 13N 17W MISSOULA

Period of Diversion: JANUARY 1 TO DECEMBER 31

Diversion Means: INSTREAM **Diversion Type:** PRIMARY

4 9 13N 17W MISSOULA

Period of Diversion: JANUARY 1 TO DECEMBER 31

Diversion Means: INSTREAM **Diversion Type:** PRIMARY

5 10 13N 17W MISSOULA

Period of Diversion: JANUARY 1 TO DECEMBER 31

Diversion Means: INSTREAM **Diversion Type:** PRIMARY

6 11 13N 17W MISSOULA

Period of Diversion: JANUARY 1 TO DECEMBER 31

Diversion Means: INSTREAM **Diversion Type:** PRIMARY

7 13N 17W MISSOULA

Period of Diversion: JANUARY 1 TO DECEMBER 31

Diversion Means: INSTREAM **Diversion Type:** PRIMARY

8 18 13N 17W MISSOULA

Period of Diversion: JANUARY 1 TO DECEMBER 31

Diversion Means: INSTREAM **Diversion Type:** PRIMARY

9 12 13N 18W MISSOULA

Period of Diversion: JANUARY 1 TO DECEMBER 31

Diversion Means: INSTREAM **Diversion Type:** PRIMARY

10 13 13N 18W MISSOULA

Period of Diversion: JANUARY 1 TO DECEMBER 31

Diversion Means: INSTREAM **Diversion Type:** PRIMARY

11 14 13N 18W MISSOULA

Period of Diversion: JANUARY 1 TO DECEMBER 31

Diversion Means: INSTREAM **Diversion Type:** PRIMARY

12 15 13N 18W MISSOULA

Period of Diversion: JANUARY 1 TO DECEMBER 31

Diversion Means: INSTREAM **Diversion Type:** PRIMARY

13 16 13N 18W MISSOULA

Period of Diversion: JANUARY 1 TO DECEMBER 31

Diversion Means: INSTREAM **Diversion Type:** PRIMARY

14 21 13N 18W MISSOULA

Period of Diversion: JANUARY 1 TO DECEMBER 31

Diversion Means: INSTREAM **Diversion Type:** PRIMARY

PROPOSED.V1.2015

Page 3 of 4

<u>ID</u>	Govt Lot	Qtr Sec	<u>Sec</u>	<u>Twp</u>	Rge	County
15			22	13N	18W	MISSOULA

Period of Diversion: JANUARY 1 TO DECEMBER 31

Diversion Means: INSTREAM **Diversion Type:** PRIMARY

Period of Use: JANUARY 1 to DECEMBER 31

Place of Use:

<u>ID</u>	Acres	Govt Lot	Qtr Sec	Sec	Twp	Rge	County
1				2	13N	17W	MISSOULA
2				7	13N	17W	MISSOULA
3				8	13N	17W	MISSOULA
4				9	13N	17W	MISSOULA
5				10	13N	17W	MISSOULA
6				11	13N	17W	MISSOULA
7				17	13N	17W	MISSOULA
8				18	13N	17W	MISSOULA
9				12	13N	18W	MISSOULA
10				13	13N	18W	MISSOULA
11				14	13N	18W	MISSOULA
12				15	13N	18W	MISSOULA
13				16	13N	18W	MISSOULA
14				21	13N	18W	MISSOULA
15				22	13N	18W	MISSOULA

Remarks:

THIS WATER RIGHT SHALL NOT BE EXERCISED IN CONJUNCTION WITH ANY ARTIFICIAL DIVERSION.

WATER RIGHT 76M 94404-00 HAS BEEN CHANGED FROM HYDROPOWER GENERATION TO INSTREAM FISHERY AND SPLIT INTO WATER RIGHTS 76M 94404-01 AND 76M 94404-02 BY THE MONTANA LEGISLATURE'S RATIFICATION OF THE WATER RIGHTS COMPACT ENTERED INTO BY THE CONFEDERATED SALISH & KOOTENAI TRIBES, THE STATE OF MONTANA, AND THE UNITED STATES OF AMERICA. 76M 94404-00 CAN NO LONGER BE CHANGED.

THE EXERCISE OF THIS WATER RIGHT IS SUBJECT TO THE TERMS AND CONDITIONS OF THE WATER RIGHTS COMPACT ENTERED INTO BY THE CONFEDERATED SALISH & KOOTENAI TRIBES, THE STATE OF MONTANA, AND THE UNITED STATES OF AMERICA.

THE ABILITY TO ENFORCE THIS RIGHT SHALL BE SUSPENDED UNTIL APRIL 24, 2025, WHICH IS 10 YEARS FROM THE DATE THE RATIFICATION OF THIS COMPACT BY THE MONTANA LEGISLATURE BECAME EFFECTIVE UNDER STATE LAW (APRIL 24, 2015).

THE OWNERS OF THIS WATER RIGHT SHALL BE ENTITLED TO MAKE A CALL, IN ACCORDANCE WITH STATE LAW, TO ENFORCE THIS WATER RIGHT ONLY AGAINST JUNIOR WATER RIGHTS IN BASIN 76F (BLACKFOOT RIVER), THAT:

- 1) HAVE A PRIORITY DATE EARLIER THAN THE DATE ON WHICH THE RATIFICATION BY THE MONTANA LEGISLATURE OF THE WATER RIGHTS COMPACT ENTERED INTO BY THE CONFEDERATED SALISH & KOOTENAI TRIBES, THE STATE OF MONTANA, AND THE UNITED STATES OF AMERICA TAKES EFFECT UNDER STATE LAW (APRIL 24, 2015), HAVE A PURPOSE OF IRRIGATION AND WHOSE SOURCE OF SUPPLY IS SURFACE WATER;
- 2) HAVE A PRIORITY DATE EARLIER THAN THE DATE ON WHICH THE RATIFICATION BY THE MONTANA LEGISLATURE OF THE WATER RIGHTS COMPACT ENTERED INTO BY THE CONFEDERATED SALISH & KOOTENAI TRIBES, THE STATE OF MONTANA, AND THE UNITED STATES OF AMERICA TAKES EFFECT UNDER STATE LAW (APRIL 24, 2015), AND HAVE A PURPOSE OF IRRIGATION, WHOSE SOURCE OF SUPPLY IS GROUNDWATER AND WHOSE FLOW RATE IS GREATER THAN 100 GALLONS PER MINUTE; OR
- 3) HAVE A PRIORITY DATE LATER THAN THE DATE ON WHICH THE RATIFICATION BY THE MONTANA LEGISLATURE OF THE WATER RIGHTS COMPACT ENTERED INTO BY THE CONFEDERATED SALISH & KOOTENAI TRIBES (APRIL 24, 2015), THE STATE OF MONTANA, AND THE UNITED STATES OF AMERICA TAKES EFFECT UNDER STATE LAW.

THE PLACE OF USE OF THIS WATER RIGHT INCLUDES THE REACH OF THE BLACKFOOT RIVER STARTING JUST ABOVE THE CONFLUENCE OF THE CLARK FORK AND BLACKFOOT RIVERS (46 52 17 N, 113 53 16 W, NAD27) (NESWNW SEC 21 T13N R18W) AND EXTENDING UPSTREAM TO THE CONFLUENCE OF THE BLACKFOOT RIVER AND EAST TWIN CREEK (46 54 49 N, 113 42 35 W, NAD27) (SWSWNE SEC 2 T12N R17W).

THE DESIGNATION OF A PLACE OF USE OF THIS WATER RIGHT IS A DESIGNATION FOR PURPOSES OF MEASUREMENT OF THE ENFORCEABLE LEVELS AND IS NOT A GEOGRAPHIC LIMITATION ON THE LOCATION OF JUNIOR WATER RIGHTS AGAINST WHOM THIS RIGHT MAY BE ENFORCED.

76M 94404-01 & 76M 94404-02 ARE NONCONSUMPTIVE INSTREAM WATER RIGHTS AND THE PURPOSES AND INSTREAM PLACES OF USE CANNOT BE CHANGED.

March 8, 2022 76M 94404-02 Category: COMPACTED OFF RESERVATION

V1.2022_0309 APPENDIX 30 Page 4 of 4

Remarks:

OWNERSHIP UPDATE RECEIVED

OWNERSHIP UPDATE TYPE 608 # 230174 RECEIVED 09/17/2021.

Compact Appendix 31: Co-owned CSKT- MFWP Milltown Instream Fishery Rights Technical Documentation

By way of the water rights compact entered into by the Confederated Salish & Kootenai Tribes, the State of Montana, and the United States of America, the former Milltown Dam water right, 76M 94404-00, is hereby split and changed, creating two separate active and enforceable water rights: 76M 94404-01, with a place of use along the reach of the Clark Fork River starting just above the confluence of the Clark Fork and Blackfoot Rivers extending upstream along the Clark Fork River to the confluence of the Clark Fork River and Allen Creek; and 76M 94404-02, with a place of use along the reach of the Blackfoot River starting just above the confluence of the Clark Fork and Blackfoot Rivers and extending along the Blackfoot River upstream to the confluence of the Blackfoot River and the East Fork of Twin Creek. The designation of a place of use of these water rights is a designation for purposes of measurement of the enforceable levels and is not a geographic limitation on the location of junior water rights against whom this right may be enforced.

These water rights maintain the original priority date of December 11, 1904.

The purpose of these water rights is the maintenance and enhancement of fish habitat.

For any analysis of the legal availability of water in basins 76F (Blackfoot River), 76G (Clark Fork above Blackfoot River), 76E (Rock Creek, Tributary to the Clark Fork River), and 76GJ (Flint Creek), these water rights shall be considered conjoined at a combined flow rate of 2,000 CFS for every day of the year, as measured downstream of the confluence of the Clark Fork and Blackfoot Rivers at the location of USGS Gage #12340500 above Missoula (46°52'38.06" N, 113°55'54.99" W, NAD83) (NWNWNW SEC 19 T13N R18W).

These water rights shall not be exercised in conjunction with any artificial diversion.

The ability to enforce these water rights shall be suspended for a period of 10 years from the date the ratification by the Montana legislature of the water rights compact entered into by the Confederated Salish & Kootenai Tribes, the State of Montana, and the United States of America, becomes effective under state law.

The enforceable levels of these water rights take the form of static distributions of unique daily flow values, one each for every day of the year for each water right. Call may be initiated on the day following a five-consecutive-day-period where four out of five average daily river flows fall below their respective daily enforceable flow values; call may persist until such time as two average daily flows of the previous five-consecutive-day-period are in excess of their respective daily enforceable flow values.

The details of each water right are described as follows:

Water Right 76M 94404-01: The owners of these water rights shall be entitled to make a call, in accordance with state law, to enforce water right number 94404-01 only against junior water

rights in basins 76G (Clark Fork above Blackfoot River), 76E (Rock Creek, Tributary to the Clark Fork River). and 76GJ (Flint Creek), that:

- 1) Have a priority date earlier than the date on which the ratification by the Montana Legislature of the water rights compact entered into by the Confederated Salish and Kootenai Tribes, the State of Montana, and the United States of America takes effect under state law (April 24, 2015), have a purpose of irrigation and whose source of supply is surface water;
- 2) Have a priority date earlier than the date on which the ratification by the Montanan Legislature of the water rights compact entered into by the Confederated Salish and Kootenai Tribes, the State of Montana, and the United States of America takes effect under state law (April 24, 2015), and have a purpose of irrigation, whose source of supply is groundwater and whose flow rate is greater than 100 gallons per minute; or
- 3) Have a priority date later than the date on which the ratification by the Montana Legislature of the water rights compact entered into by the Confederated Salish and Kootenai Tribes, the State of Montana, and the United States of America takes effect under state law (April 24, 2015).

Enforceable levels of water right 76M 94404-01 shall be measured at USGS gage #12334550 on the mainstem of the Clark Fork River at Turah Bridge, Montana (46°49'33.28" N, 113°48'50.51", NAD83) (SWNWSW SEC 1 T12N R18W), unless that USGS gage is discontinued or otherwise rendered nonfunctional at which point measurements shall be taken either at this same location or at a point downstream on the Clark Fork River as near as reasonably practicable to just above, but not below, the confluence of the Clark Fork and Blackfoot Rivers. The enforceable static individual daily flow values are described in Table 1.

Water Right 76M 94404-02: The owners of these water rights shall be entitled to make a call, in accordance with state law, to enforce water right number 94404-02 only against junior water rights in basin 76F (Blackfoot River), that:

- 1) Have a priority date earlier than the date on which the ratification by the Montana Legislature of the water rights compact entered into by the Confederated Salish and Kootenai Tribes, the State of Montana, and the United States of America takes effect under state law (April 24, 2015), have a purpose of irrigation and whose source of supply is surface water;
- 2) Have a priority date earlier than the date on which the ratification by the Montanan Legislature of the water rights compact entered into by the Confederated Salish and Kootenai Tribes, the State of Montana, and the United States of America takes effect under state law (April 24, 2015), and have a purpose of irrigation, whose source of supply is groundwater and whose flow rate is greater than 100 gallons per minute; or

Appendix 31: 76M 94404-01 and 76M 94404-02 Technical Documentation

3) Have a priority date later than the date on which the ratification by the Montana Legislature of the water rights compact entered into by the Confederated Salish and Kootenai Tribes, the State of Montana, and the United States of America takes effect under state law (April 24, 2015).


Enforceable levels of water right 76M 94404-02 shall be measured at the USGS gage #12340000 near Bonner, Montana (46°53'57.88" N, 113°45'22.75", NAD83) (SESENW SEC 9 T13N R17W), unless that USGS gage is discontinued or otherwise rendered nonfunctional at which point measurements shall be taken either at this same location or at a point downstream on the Blackfoot River as near as reasonably practicable to just above, but not below, the confluence of the Clark Fork and Blackfoot Rivers. The enforceable static individual daily flow values are described in Table 2.

Appendix 31, Table 1

	Enforceable Daily Flows for 76M 94404-01											
	on the Clark Fork @ Turah Bridge, MT											
Month												
Day	Jan	Feb	Mar	Apr	May	Jun	Jul	Aug	Sep	Oct	Nov	Dec
1	500	515	561	727	833	833	735	503	500	512	654	560
2	500	518	568	731	833	833	727	501	500	516	655	553
3	500	521	573	733	833	833	718	500	500	521	655	550
4	500	524	582	734	833	833	710	500	500	527	656	547
5	500	522	592	736	833	833	707	500	500	534	657	544
6	500	520	602	741	833	833	705	500	500	540	657	542
7	500	520	611	744	833	833	703	500	500	548	658	538
8	500	520	618	747	833	833	702	500	500	556	659	534
9	500	519	627	752	833	833	699	500	500	566	659	529
10	500	518	633	760	833	833	695	500	500	577	660	524
11	500	518	641	768	833	833	689	500	500	587	659	520
12	500	519	651	775	833	833	680	500	500	597	659	516
13	500	520	660	780	833	833	672	500	500	607	656	513
14	503	524	667	785	833	833	663	500	500	617	654	511
15	503	527	669	791	833	833	653	500	500	625	651	509
16	503	527	673	796	833	833	644	500	500	631	645	509
17	503	527	676	801	833	832	635	500	500	636	639	509
18	503	526	676	804	833	831	622	500	500	641	633	509
19	506	524	678	807	833	828	610	500	500	645	629	509
20	509	524	681	812	833	822	598	500	500	649	625	508
21	509	520	682	818	833	815	588	500	500	652	621	507
22	509	522	685	822	833	808	573	500	500	654	617	506
23	509	523	687	824	833	799	559	500	500	656	613	503
24	511	523	689	827	833	790	546	500	500	657	608	500
25	511	524	692	831	833	782	535	500	500	658	603	500
26	511	527	695	833	833	775	526	500	500	656	596	500
27	511	534	701	833	833	767	519	500	501	655	589	500
28	513	542	706	833	833	759	514	500	502	655	583	500
29	514	552	710	833	833	749	511	500	505	654	575	500
30	514		715	833	833	741	507	500	508	654	568	500
	317		713	033	033	, 41	307	300	300	057	300	300

Appendix 31, Table 2

Enforceable Daily Flows for 76M 94404-02												
	on the Blackfoot @ Bonner, MT											
	Month											
Day	Jan	Feb	Mar	Apr	May	Jun	Jul	Aug	Sep	Oct	Nov	Dec
1	700	700	700	700	1,167	1,167	1,041	700	700	700	700	700
2	700	700	700	700	1,167	1,167	1,022	700	700	700	700	700
3	700	700	700	700	1,167	1,167	1,001	700	700	700	700	700
4	700	700	700	700	1,167	1,167	982	700	700	700	700	700
5	700	700	700	700	1,167	1,167	961	700	700	700	700	700
6	700	700	700	704	1,167	1,167	943	700	700	700	700	700
7	700	700	700	713	1,167	1,167	923	700	700	700	700	700
8	700	700	700	723	1,167	1,167	902	700	700	700	700	700
9	700	700	700	733	1,167	1,167	878	700	700	700	700	700
10	700	700	700	747	1,167	1,167	856	700	700	700	700	700
11	700	700	700	765	1,167	1,167	836	700	700	700	700	700
12	700	700	700	788	1,167	1,167	817	700	700	700	700	700
13	700	700	700	815	1,167	1,167	799	700	700	700	700	700
14	700	700	700	843	1,167	1,167	782	700	700	700	700	700
15	700	700	700	870	1,167	1,167	766	700	700	700	700	700
16	700	700	700	898	1,167	1,166	752	700	700	700	700	700
17	700	700	700	925	1,167	1,164	741	700	700	700	700	700
18	700	700	700	953	1,167	1,161	732	700	700	700	700	700
19	700	700	700	980	1,167	1,156	723	700	700	700	700	700
20	700	700	700	1,008	1,167	1,151	717	700	700	700	700	700
21	700	700	700	1,035	1,167	1,145	711	700	700	700	700	700
22	700	700	700	1,062	1,167	1,142	707	700	700	700	700	700
23	700	700	700	1,086	1,167	1,136	703	700	700	700	700	700
24	700	700	700	1,104	1,167	1,129	701	700	700	700	700	700
25	700	700	700	1,122	1,167	1,120	700	700	700	700	700	700
26	700	700	700	1,139	1,167	1,111	700	700	700	700	700	700
27	700	700	700	1,153	1,167	1,101	700	700	700	700	700	700
28	700	700	700	1,162	1,167	1,089	700	700	700	700	700	700
29	700	700	700	1,166	1,167	1,075	700	700	700	700	700	700
30	700		700	1,167	1,167	1,059	700	700	700	700	700	700
31	700		700		1,167		700	700		700		700



IN THE WATER COURT OF THE STATE OF MONTANA CONFEDERATED SALISH AND KOOTENAI TRIBES COMPACT

IN THE MATTER OF THE ADJUDICATION OF EXISTING AND RESERVED RIGHTS TO THE USE OF WATER, BOTH SURFACE AND UNDERGROUND, OF THE CONFEDERATED SALISH AND KOOTENAI TRIBE OF INDIANS OF THE STATE OF MONTANA)) CASE NO. WC-201)
-------------------------------------------------------------------------------------------------------------------------------------------------------------------------------------------------------	-----------------------

PRELIMINARY DECREE

THIS MATTER is before the Court on the joint motion of the State of Montana ("State"), the Confederated Salish and Kootenai Tribes ("Tribes"), and the United States of America on behalf of the Tribe ("United States") for the entry of a Preliminary Decree confirming the water rights of the Tribes as recognized in the State of Montana – Confederated Salish and Kootenai Tribes Water Rights Compact of 2015 ("Compact"). The Compact is found at Mont. Code Ann. 85-20-___. The Montana legislature approved the Compact in 2015; the United States Congress approved the Compact in 20 and the Tribes ratified the Compact in 20 .

The Court has jurisdiction over this matter and enters this Preliminary Decree pursuant to Mont. Code Ann. 3-7-224, 85-2-231, and 85-2-702(3). Article VII.B.2 of the Compact provides that the Preliminary Decree shall include the entire Compact for purposes of notice and it is attached hereto as Decree Appendix 1. The Compact further provides that the Water Court's review of the Compact is limited to the parts of the Compact that determine the Tribes' water rights and their administration. See Compact, Article VII.B.2 in Decree Appendix 1. The Tribes, the State and the United States have in furtherance of Article VII.B.2 extracted the relevant provisions of Articles III and IV of the Compact that, along with the abstracts of water

rights attached hereto as Decree Appendix 2¹ and Decree Appendix 3², would comprise the Final Decree of the Tribes' water rights. These provisions of Articles III and IV of the Compact are reproduced below in Parts I through III of this Preliminary Decree. These provisions, along with the abstracts of water rights that are attached hereto as Decree Appendix 2 and Decree Appendix 3 specifically delineate the elements of the rights set forth in Article III of the Compact, that will be reviewed by the Court in this proceeding and that shall constitute the Tribes' water rights in a Final Decree.

Upon hearing the motion, the evidence presented, arguments of counsel, and being otherwise fully advised in the premises, the Court has determined that the motion should be GRANTED and it is hereby ORDERED, ADJUDGED AND PRELIMINARILY DECREED that the water rights quantified in the Compact are as follows:

Part I. Definitions.

Unless otherwise defined herein, capitalized terms used in this Preliminary Decree shall have the meaning set forth in the Compact.

Part II. Holders and Use of the Water Rights of the Tribes.

A. Holders of the Water Rights of the Tribes.

1. The Tribal Water Right shall be held in trust by the United States for the benefit of the Tribes, their members and Allottees.³ The name and mailing address of the holders of these rights are: The United States of America in trust for the Confederated Salish and Kootenai Tribes of Indians, c/o Regional Director, Bureau of Indian Affairs, Pacific Northwest Regional Office, 911 N.E. 11th Avenue, Portland,

¹ Decree Appendix 2 is comprised of the Compact appendices for the Tribal Water Right.

² Decree Appendix 3 is comprised of Compact appendices for those Water Rights Arising Under State Law owned by the Tribes in whole or in part that are set forth in Article III.D.4.a.i and III.D.5 of the Compact.

³ This sentence is copied from Article IV.A of the Compact. The other ownership information in this Part II.A is taken from the relevant abstracts of the rights that are included in Decree Appendices 2 and 3.

- Oregon, 97232-4169; Tribal Chairman, Confederated Salish and Kootenai Tribes of Indians, P.O. Box 278, Pablo, Montana 59855-0278.
- 2. For those Water Rights Arising Under State Law owned exclusively by the Tribes, the name and mailing address of the holder of the rights is: Tribal Chairman, Confederated Salish and Kootenai Tribes of Indians, P.O. Box 278, Pablo, Montana 59855-0278.
- 3. For those water rights co-owned by the Tribes and the Montana Fish Wildlife and Parks, the name and mailing address of the holders of the rights are: Tribal Chairman, Confederated Salish and Kootenai Tribes of Indians, P.O. Box 278, Pablo, Montana 59855-0278; Montana, State Dept of Fish Wildlife & Parks, P.O. Box 200701, Helena, Montana 59620-0701.
- 4. For those Water Rights Arising Under State Law co-owned by the Tribes and the United States Fish and Wildlife Service as part of the Tribal Water Right, the name and mailing address of the holders of the rights are: Tribal Chairman, Confederated Salish and Kootenai Tribes of Indians, P.O. Box 278, Pablo, Montana 59855-0278; USA (Department of the Interior Fish & Wildlife Service), Denver Federal Center, P.O. Box 25486, MS #60189, Denver, Colorado 80225-0486.

B. Use of the Water Rights of the Tribes.

- 1. Persons Entitled to Use the Water Rights of the Tribes.
 - a. The Tribal Water Right may be used by the Tribes, their Members, Allottees, or their lessees or assigns. FIIP customers who have assessed land within the FIIP who are in compliance with the applicable BIA rules and guidelines are

- entitled to have delivered an equitable share of the FIIP Water Use Right as provided by Article IV.D.2.
- b. The Water Rights Arising Under State Law of the Tribes set forth in Article
 III of the Compact that are owned exclusively by the Tribes may be used by
 the Tribes, or their lessees or assigns.
- c. The Water Rights Arising Under State Law of the Tribes set forth in Article III of the Compact that are co-owned by the Tribes and Montana Fish Wildlife and Parks, or co-owned by the Tribes and the United States Fish and Wildlife Service, may be used by their owners.
- 2. Effect of Non-Use of the Tribal Water Right. Non-use of all or any portion of the Tribal Water Right described in Article III shall not constitute a relinquishment, forfeiture, or abandonment of such right.⁴

Part III. Water Rights of the Tribes.

The following provisions, except where noted in brackets, are as set forth in Article III.A through III.H of the Compact.

A. Religious and Cultural Uses. The Tribal Water Right described in this [Part] III [of this Decree] includes all traditional, religious, or cultural uses of water by members of the Confederated Salish and Kootenai Tribes within Montana. Individual exercises of traditional cultural or religious uses are exempt from the Registration process contained in the Law of Administration. [As these uses are non-administrable, these rights do not have abstracts of water right associated with them.]

⁴ Parts II.B.1.a and B.2 are copied from Article IV.B.1 and B.2 of the Compact. Parts II.B.1.b-c are based on relevant parts of Article III of the Compact and the associated abstracts.

- **B.** Abstracts of Water Right. Abstracts of water right appended to this [Decree] are a substantive element of this [Decree]. [Second and third sentences omitted as unnecessary for this Decree.]
- C. Basins 76L and 76 LJ and Flathead Indian Irrigation Project Irrigation Water Diversions from Basins 76F and 76N.
 - 1. Quantification.
 - a. Flathead Indian Irrigation Project. The Tribes have the right to water that is supplied to the Flathead Indian Irrigation Project to be used for such purposes in such volumes and flow rates and from such sources of supply as identified in abstracts of water right attached hereto as [part of Decree Appendix 2 and Compact] Appendix 5. The FIIP will serve up to, but not more than 135,000 acres. The exercise of this portion of the Tribal Water Right is subject to [Part] IV.D through IV.F [of this Decree].
 The priority date for the portion of the Tribal Water Right used by the FIIP is July 16, 1855.
 - b. Existing Uses by the Tribes, their Members and Allottees.
 - i. The Tribal Water Right includes all existing uses by the Tribes, their members and Allottees that are not Water Rights Arising Under State Law and are not otherwise specifically quantified in other sections of this [Part] III [of this Decree].
 - ii. Water Rights Arising Under State Law held by the Tribes, their Members and Allottees will be satisfied pursuant to their own terms as finally decreed by the Montana Water Court or permitted by the DNRC.

iii. For each existing use identified in [Part] III.C.1.b.i [of this Decree] to be

valid and enforceable, the Tribes, or each Tribal member or Allottee

claiming such an existing use shall complete the process for the

registration of uses of the Tribal Water Right set forth in the Law of

Administration. Such uses include but are not limited to irrigation, Stock

Water, domestic, commercial, municipal and industrial, as well as those

historically irrigated allotments that are held by individuals in trust by the

United States that are not served by the FIIP that are identified on the map

and table attached to [the Compact] as Appendix 6.

iv. Uses of the Tribal Water Right for which abstracts are appended to this

[Decree], including uses on the FIIP, are exempt from the registration

requirement set forth in [Part] III.C.1.b.iii [of this Decree].

v. The priority date for water uses registered pursuant to [Part] III.C.1.b.iii

[of this Decree] and the Law of Administration is July 16, 1855.

c. Flathead System Compact Water. The Tribes have a direct flow water right

from the Flathead River with the following elements:

Source of Water: Flathead River

Point of Diversion: From Flathead Lake or the Flathead River, either on or

off of the Reservation

Purpose: Any beneficial use

Diversion Volume: 229,383 Acre-feet per year

Depletion Volume: 128,158 Acre-feet per year

Period of Diversion and Depletion: January 1 through December 31

6

- i. [As provided for in the Federal legislation ratifying the Compact and as] part of the Tribal Water Right quantified in [Part] III.C.1.c [of this Decree], the Tribes [have] an allocation of 90,000 Acre-feet per year, as measured at the Hungry Horse Dam, of storage water in Hungry Horse Reservoir.
- ii. This water right shall be used in a manner that ensures impacts associated with the exercise of this water right are such that those impacts are no greater than those identified in model run: Natural Q + 90K of the United States Bureau of Reclamation's Final Flathead Basin Depletions Study (USBR, October 2012), appended [to the Compact] as Appendix 7. In the event that the impacts exceed those identified in model run: Natural Q + 90K of the United States Bureau of Reclamation's Final Flathead Basin Depletions Study, the use of the water right set forth in this [Part] III.C.1.c [of this Decree] shall be reduced in such amounts as are necessary to immediately achieve impacts that are no greater than those identified in model run: Natural Q + 90K of the United States Bureau of Reclamation's Final Flathead Basin Depletions Study.
- iii. The releases of the stored water identified in [Part] III.C.1.c.i [of this Decree] shall be limited in accordance with the "Biological Impact Evaluation and Operational Constraints for a proposed 90,000 Acre-foot withdrawal" (State of Montana, September 14, 2011) appended [to the Compact] as Appendix 8. The Parties upon mutual written agreement, and in conformance with other applicable provisions of law including but not

- limited to the Endangered Species Act of 1973, 16 U.S.C. 1531, et seq., may amend the Biological Impact Evaluation Constraints identified in the September 14, 2011 report. Such amendments are pursuant to, and shall not be deemed a modification or amendment of, [the] Compact.
- iv. The exercise of this water right shall conform with the minimum instream flow schedules, as measured at the USGS gaging station on the Flathead River at Columbia Falls (12363000) and the USGS gaging station on the Flathead River at Polson (12372000) as identified in Tables 3 through 6 of the United States Bureau of Reclamation's Final Flathead Basin Depletions Study, as well as the minimum flow requirements set forth in Table 5 must also be met downstream at USGS gaging station on the Flathead River at Perma (123887000). The exercise of this water right shall also conform to the ramping rates, as measured below Kerr and Hungry Horse Dams, and identified in Tables 3 through 6 of the United States Bureau of Reclamation's Final Flathead Basin Depletions Study. In the event that the minimum instream flow schedules or ramping rates are not met, the use of the water right set forth in [Part] III.C.1.c [of this Decree] shall be suspended until such time as those minimum instream flow schedules and ramping rates are achieved. The Parties upon mutual written agreement, and in conformance with applicable Endangered Species Act and Federal Energy Regulatory Commission licensing requirements for the three previously identified sites, may amend the limitations for releases from Hungry Horse Reservoir that are required to

- conform with minimum instream flow and ramping rate schedules at these sites. Such amendments are pursuant to, and shall not be deemed a modification or amendment of, [the] Compact.
- v. The exercise of this water right shall also conform with the Flathead Lake filling criteria identified on page 12 of the United States Bureau of Reclamation's Final Flathead Basin Depletions Study.
- vi. The Tribes may use any amount of the stored water identified in [Part] III.C.1.c.i [of this Decree] that is not necessary to be released each year pursuant to the provisions of [Parts] III.C.1.c.ii-v [of this Decree], for any beneficial purpose, subject to the terms and conditions of this Compact, including the total diversion and depletion volumes associated with the water right set forth in [Part] III.C.1.c [of this Decree].
- vii. Use of the 90,000 Acre-feet of water from Hungry Horse Reservoir is subject to the approval of, and any terms and conditions specified by, Congress.
- viii. The priority date for Flathead System Compact Water is July 16, 1855.
- ix. Any development by the Tribes of this Flathead System Compact Water

 Right outside the boundaries of the Reservation shall be pursuant to [Part]

 IV.B.[3 of this Decree].
- x. The abstract of water right for this Flathead System Compact Water Right is attached hereto as [Decree Appendix 2 and Compact] Appendix 9.

d. Instream Flow Rights on Reservation.

- i. Natural Instream Flows. The Tribes have Instream Flow rights in the quantities and locations identified in the abstracts of water right attached hereto as [part of Decree Appendix 2 and Compact] Appendix 10.
- ii. FIIP Instream Flows. The Tribes have Instream Flow rights in the quantities and locations identified in the abstracts of water right attached hereto as [part of Decree Appendix 2 and Compact] Appendix 11. The exercise of these rights is subject to [Part] IV.C [of this Decree].
- iii. Other Instream Flows. The Tribes have Instream Flow rights in the quantities and locations identified in the abstracts of water right attached hereto as [part of Decree Appendix 2 and Compact] Appendix 12. The Tribes shall defer the enforcement of each of these rights until an enforceable flow schedule for that right has been established pursuant to the process set forth in the Law of Administration for the development of such enforceable schedules.
- iv. Interim Instream Flows. Until such time as the Instream Flow water rights set forth in [Part] III.C.1.d.ii [of this Decree] become enforceable, the Tribes shall be entitled to enforce those interim instream flows established pursuant to *Joint Board of Control v. United States*, 832 F.2d 1127, cert. denied, 486 U.S. 1007 (1988), in any stream subject to those interim instream flows. These interim instream flows are identified in the document attached [to Compact] Appendix 13. The Tribes and the United States shall enforce these interim instream flows only pursuant to existing practice as of December 31, 2014, as described in the protocols attached

[to the Compact] as Appendix 14. If operational or other improvements agreed to by the Tribes and Project Operator lead to greater interim instream flows, then those instream flows will also be enforceable only pursuant to existing practice as December 31, 2014, as described in the protocols attached [to the Compact] as Appendix 14. Once the Instream Flow water rights set forth in [Part III.C.1.d.ii of this Decree] become enforceable for any stream identified in this [Part III.C.1.d.iv of this Decree], the interim instream flow for that stream shall cease to be effective in the relationship identified in [Compact] Appendix 13.

v. The priority date for the Instream Flow water rights set forth in this [Part]
III.C.1.d [of this Decree] is time immemorial.

e. Minimum Reservoir Pool Elevations in Flathead Indian Irrigation Project Reservoirs.

- i. The Tribes have the right to water necessary to maintain minimum pool water levels for FIIP reservoirs in the quantities and locations set forth in the table and abstracts of water right appended hereto as [part of Decree Appendix 2 and Compact] Appendix 15. The exercise of this portion of the Tribal Water Right is subject to [Part] IV.C. and E. and superseding federal law allowing for regulation of reservoir elevations.
- ii. The Minimum Reservoir Pool Elevations will become enforceable on the schedule according to the schedule attached [to the Compact] as Appendix 3.4.
- iii. The priority date for the water rights set forth in [Part] III.C.1.e [of this Decree] is July 16, 1855.

- iv. Until such time as the minimum pool water elevations set forth in [Part] III.C.1.e. become enforceable, the Tribes shall be entitled to enforce those interim reservoir pool elevations identified [Compact]Appendix 13. The Tribes and the United States shall enforce these interim reservoir pool elevations only pursuant to [Compact] Appendix 13 or existing practice as of December 31, 2014, and subject to superseding federal law allowing for regulation of reservoir elevations.
- f. Wetland Water Right. The Tribes have the right to all naturally occurring water necessary to maintain the Wetlands identified in the abstracts of water right attached hereto as [part of Decree Appendix 2 and Compact] Appendix 16.

The priority date for the Wetlands water rights set forth in [Part] III.C.1.f [of this Decree] is time immemorial.

g. High Mountain Lakes Water Right. The Tribes have the right to all naturally occurring water necessary to maintain the High Mountain Lakes identified in the abstracts of water right attached hereto as [part of Decree Appendix 2 and Compact] Appendix 17.

The priority date for the High Mountain Lakes water rights set forth in [Part] III.C.1.g [of this Decree] is time immemorial.

h. Flathead Lake. The Tribes have the right to all naturally occurring water necessary to maintain the level of the entirety of Flathead Lake at an elevation of 2883 feet above mean sea level as described in the abstract of water rights attached hereto as [part of Decree Appendix 2 and Compact] Appendix 18.

The priority date for the water right set forth in [Part] III.C.1.h [of this Decree] is time immemorial.

i. Boulder Creek Hydroelectric Project. The Tribes have the right to water necessary to operate the Boulder Creek Hydroelectric Project as identified in the abstracts of water right attached hereto as [part of Decree Appendix 2 and Compact] Appendix 19.

The priority date for the Boulder Creek Hydroelectric Project water right set forth in [Part] III.C.1.i [of this Decree] is July 16, 1855.

i. Hellroaring Hydroelectric Project. The Tribes have the water right to water necessary to operate the Hellroaring Hydroelectric Project as identified in the abstracts of water right attached hereto as [part of Decree Appendix 2 and Compact] Appendix 20.

The priority date for the Hellroaring Hydroelectric Project water right set forth in [Part] III.C.1.j [of this Decree] is July 16, 1855.

k. Wetlands Appurtenant to Lands Owned by Montana Fish Wildlife and Parks. The Tribes and MFWP have the right to all naturally occurring water necessary to maintain the Wetlands identified in the abstracts of water right attached hereto as [part of Decree Appendix 2 and Compact] Appendix 21.

The priority date for Wetland water rights appurtenant to lands owned by MFWP is time immemorial. [The remainder of the provisions of Compact Article III.C.1.k omitted as unnecessary for this Decree.]

I. Wetlands Appurtenant to Lands Owned by Department of Interior Fish and Wildlife Service. The Tribes and DOI FWS have the right to all naturally

occurring water necessary to maintain the Wetlands identified in the abstracts of water right attached as [part of Decree Appendix 2 and Compact] Appendix 23.

The priority date for Wetland water rights appurtenant to lands owned by DOI FWS is time immemorial. [The remainder of the provisions of Compact Article III.C.1.1 omitted as unnecessary for this Decree.]

D. Instream Flow Water Rights Off of the Reservation.

- 1. Mainstem Instream Flow Right in the Kootenai River (Basin 76D). The Tribes have an Instream Flow water right for the mainstem of the Kootenai River for the reach and with the associated flow rates set forth in the abstract of water right attached hereto as [part of Decree Appendix 2 and Compact] Appendix 25. The measurement point for this water right is USGS streamflow gage #12305000 located at Leonia, Idaho.
 - **a.** The priority date for this water right is time immemorial.
 - **b.** The period of use of this water right is January 1 to December 31 of each year.
 - c. The purpose of this water right is for the maintenance and enhancement of fish habitat to benefit the instream fishery. This right shall not be changed to any other or additional purpose, changed to consumptive use, or transferred to different ownership.
 - d. The point of diversion and place of use for this water is instream. This water right shall not be exercised in conjunction with any artificial diversion.
 - e. The ability to enforce this right shall be suspended so long as Libby Dam remains in existence and the Army Corps of Engineers' operations of that dam

are conducted consistently with the 2008 Federal Columbia River Power System Biological Opinion, and the 2010 updated Biological Opinion, specifically as described in Reasonable and Prudent Alternative Action (RPA) No. 4 (Storage Project Operations), Table No. 1 (Libby Dam), including the Northwest Power and Conservation Council's 2003 mainstem amendments to the Columbia River Basin Fish and Wildlife Program, or any subsequent Biological Opinion(s) governing the same RPAs and Operations.

- responsibilities under the Endangered Species Act of 1973, 16 U.S.C. 1531, et seq. (ESA), such as the delisting of resident and anadromous fish species, that no longer require the Corps to operate Libby Dam pursuant to ESA section 7 biological opinions or other substantive ESA requirements, the United States, acting through the Corps, the Tribes, and the State shall establish written protocols and understandings on meeting and enforcing the Tribes' mainstem Instream Flow right in the Kootenai River while also ensuring that the Corps' operations of Libby Dam meet all Federal statutory and regulatory requirements and obligations. Provided however, that any such enforcement protocol shall not alter the limitations on Call set forth in [Part] III.D.1.g. [of this Decree].
- g. Should the suspension on enforcement set forth in [Part] III.D.1.e [of this Decree] be lifted due to the removal of Libby Dam, this water right may be exercised to make a Call only against junior users whose point of diversion is from the mainstem of the Kootenai River and not its tributaries, the purpose of

whose rights is irrigation and whose source of supply is surface water, or against junior users the purpose of whose rights is irrigation, whose source of supply is Groundwater that is connected to the mainstem of the Kootenai River, and whose flow rate is greater than 100 gallons per minute.

- h. Call may be made only when the average daily flow drops below the enforceable level for the previous 24-hour period.
- 2. Mainstem Instream Flow Right in the Swan River (Basin 76K). The Tribes have an Instream Flow water right for the reach of the mainstem of the Swan River with the associated flow rates set forth in the abstract of water right attached hereto as [part of Decree Appendix 2 and Compact] Appendix 26. The measurement point for this water right is USGS streamflow gage #12370000 located immediately below Swan Lake near Big Fork, Montana.
 - **a.** The priority date for this water right is time immemorial.
 - **b.** The period of use of this water right is January 1 to December 31 of each year.
 - c. The purpose of this water right is for the maintenance and enhancement of fish habitat to benefit the instream fishery. This right shall not be changed to any other or additional purpose, changed to consumptive use, or transferred to different ownership.
 - d. The point of diversion and place of use for this water right is instream. This water right shall not be exercised in conjunction with any artificial diversion.
 - e. The Tribes, and/or the United States on behalf of the Tribes, shall be entitled to make a Call to enforce this water right only against junior users the purpose of whose rights is irrigation and whose source of supply is surface water, or

- against junior users the purpose of whose rights is irrigation, whose source of supply is Groundwater connected to surface sources in Basin 76K and whose flow rate is greater than 100 gallons per minute.
- f. Call may be made only when the average daily flow drops below the enforceable level for the previous 24-hour period.
- 3. Mainstem Instream Flow Right in the Lower Clark Fork River (Basin 76M and 76N). The Tribes have a 5000 cfs Instream Flow water right for the reach of the mainstem of the Clark Fork River as set forth in the abstract of water right attached hereto as [part of Decree Appendix 2 and Compact] Appendix 27. The measurement point for this water right is USGS streamflow gage #12391950 located immediately below Cabinet Gorge Dam in Idaho.
 - **a.** The priority date for this water right is time immemorial.
 - **b.** The period of use of this water right is January 1 to December 31 of each year.
 - c. The purpose of this water right is for the maintenance and enhancement of fish habitat to benefit the instream fishery. This right shall not be changed to any other or additional purpose, changed to consumptive use, or transferred to different ownership.
 - **d.** The point of diversion and place of use for this water right is instream. This water right shall not be exercised in conjunction with any artificial diversion.
 - e. The Tribes, and/or the United States on behalf of the Tribes, shall be entitled to make a Call to enforce this water right only against junior users whose point of diversion is from the mainstem of the Clark Fork River and not its tributaries, the purpose of whose rights is irrigation and whose source of

supply is surface water, or against junior users the purpose of whose rights is irrigation, whose source of supply is Groundwater connected to the mainstem of the Clark Fork River and whose flow rate is greater than 100 gallons per minute.

- **f.** Call may be made only when the average daily flow drops below the enforceable level for the previous 24-hour period.
- g. For so long as the Cabinet Gorge and Noxon Dams remain in existence, the enforceable level of this right is a flow rate equal to the lesser of 5000 cfs or the minimum flow level established by the FERC as a condition on the license for the Cabinet Gorge and Noxon Dams as that license condition may be modified over time.

4. Co-ownership of Instream and Public Recreation Water Rights Held by MFWP.

- a. Upon the Effective Date, the Tribes shall be added as a co-owner with MFWP of the Water Rights Arising Under State Law held by MFWP for Instream Flow and recreation purposes that are identified on the tables attached [to the Compact] as Appendix 28 and Appendix 29. Nothing in this co-ownership changes any of the other elements of these Water Rights Arising Under State Law, including their priority dates or flow rates.
 - i. The Water Rights Arising Under State Law identified in Appendix 28 [to the Compact and the abstracts of which are attached hereto as Decree Appendix 3] shall be included as part of the proposed decree to be filed with the Montana Water Court pursuant to Article VII.B.1 [of the Compact].

- ii. The Water Rights Arising Under State Law identified in Appendix 29 [to the Compact] shall proceed through the Montana General Stream Adjudication as though they were not included in this Compact. [Two sentences omitted as unnecessary for this Decree.]
- **b.** [Omitted as unnecessary for this Decree]
- 5. Co-ownership of Water Right Number 76M 94404-00 (Milltown Dam) in Basin 76G (Upper Clark Fork).
 - becomes effective under State law, Water Right Arising Under State Law number 76M 94404-00 is changed as follows: the right is split into two separate active and enforceable Water Rights Arising Under State Law, 76M 94404-01 and 76M 94404-02, and the original water right elements shall be changed to support the maintenance and enhancement of fish habitat and shall take the form of two enforceable hydrographs. The elements of the changed and split water right are set forth in the two water rights abstracts attached hereto as [part of Decree Appendix 3 and Compact] Appendix 30. The measurement point for 76M 94404-01 is the USGS gage #12334550 at Turah, Montana, and the measurement point for 76M 94404-02 is the USGS gage #1234000 at Bonner, Montana.
 - i. The period of use of these water rights is January 1 to December 31 of each year.
 - ii. The point of diversion and place of use for these water rights is instream.
 - iii. These water rights shall not be exercised in conjunction with any artificial

2015 PROPOSED DRAFT DECREE [SUBJECT TO REVISION] diversion.

- iv. MFWP, and the Tribes after they become co-owners, and subject to the limitation on enforcement set forth in [Part III.D.5.c, of this Decree] shall be entitled to make a Call to enforce these water rights only against junior users the purpose of whose rights is irrigation and whose source of supply is surface water, or against junior users the purpose of whose rights is irrigation, whose source of supply is Groundwater and whose flow rate is greater than 100 gallons per minute.
- v. The enforceable levels of these water rights are identified in the table attached hereto as [part of Decree Appendix 3 and Compact] Appendix 31. The minimum enforceable level of this right is 700 cfs at the location of USGS gage #1234000 at Bonner, and 500 cfs at the location of USGS gage #12334550 at Turah.
- vi. Call may be initiated on the day following a five-consecutive-day-period where four out of five average daily river flows fall below their respective daily enforceable hydrograph values; Call may persist until such time as two average daily flows of the previous five-consecutive-day-period are in excess of their respective enforceable hydrograph's values.
- b. Upon the Effective Date, the Tribes shall be a co-owner with MFWP of these water rights. As co-owners, the Tribes and MFWP shall meet and confer on a biennial basis, or on such other timeframe as the Tribes and MFWP may mutually agree to, regarding the exercise of these rights, with a goal of establishing a joint plan for the exercise of this right. The establishment of

such a plan is pursuant to, and shall not be deemed an amendment of, this

Compact. Notwithstanding this planning process, the Tribes and MFWP each
retains the unilateral right to exercise these water rights as each deems
appropriate, but neither the Tribes nor MFWP has any affirmative duty to take
any particular action in regard to the exercise of this right.

- from the date the ratification of [the] Compact by the Montana legislature becomes effective under State law. During and after this period, the Tribes and MFWP shall engage with other stakeholders in the Upper Clark Fork Basin on water management subjects including, but not limited to, drought planning and the exercise of this water right in conjunction with the other water rights in the Basin.
- d. For any analysis of the legal availability of water in the Upper Clark Fork Basin, these rights shall be considered to have a year-round flow rate of 2000 cfs as measured at the location of USGS gauge #12340500 below the confluence of the Blackfoot and Clark Fork Rivers.
- e. No owner of these water rights, acting independently or jointly, shall be entitled to lease, sell or change the purpose of these water rights.
- f. The Water Rights Arising Under State Law identified in [Part III.D.5 of this Decree] shall be finally decreed as part of the decree of this Compact that will be proposed to the Montana Water Court pursuant to Article VII.B [of the Compact].

- 6. Contract Rights to Stored Water Held by MFWP in Basin 76H (Bitterroot).
 [Omitted as unnecessary for this Decree.]
- 7. Instream Flow Right on the North Fork of Placid Creek (Basin 76 F). The Tribes have the Instream Flow water right for the upper reach of the North Fork of Placid Creek with the associated flow rates set forth in the abstract of water right attached hereto as [part of Decree Appendix 2 and Compact] Appendix 35. The measurement point for this water right shall be within the main channel of the North Fork of Placid Creek, below the North Fork Placid Creek FIIP Diversion as located within the SE ¼ of the NW ¼ of the SE ¼ of Section 29 in Township 17 North Range 16 West.
 - **a.** The priority date for this water right is time immemorial.
 - **b.** The period of use of this water right is January 1 to December 31 of each year.
 - c. The purpose of this water right is for the maintenance and enhancement of fish habitat to benefit the instream fishery. This right shall not be changed to any other or additional purpose, changed to consumptive use, or transferred to different ownership.
 - d. The point of diversion and place of use for this water right is instream. This water right shall not be exercised in conjunction with any artificial diversion.
 - e. The Tribes, and/or the United States on behalf of the Tribes, shall be entitled to make a Call to enforce this water right only against junior users the purpose of whose rights is irrigation and whose source of supply is surface water of Placid Creek, or against junior users the purpose of whose rights is irrigation, whose source of supply is Groundwater connected to Placid Creek and whose flow rate is greater than 100 gallons per minute.

- f. Call may be made only when the average daily flow drops below the enforceable level for the previous 24-hour period.
- 8. Instream Flow Rights on Kootenai River Tributaries (Basin 76D). The Tribes have Instream Flow water rights for the reaches of the Kootenai River tributaries Big Creek, Boulder Creek, Steep Creek and Sutton Creek, with the associated flow rates set forth in the abstracts of water right attached hereto as [part of Decree Appendix 2 and Compact] Appendix 36.
 - **a.** The priority date for this water right is time immemorial.
 - **b.** The period of use of this water right is January 1 to December 31 of each year.
 - c. The purpose of this water right is for the maintenance and enhancement of fish habitat to bene in the instream fishery. This right shall not be changed to any other or additional purpose, changed to consumptive use, or transferred to different ownership.
 - d. The point of diversion and place of use for this water right is instream. This water right shall not be exercised in conjunction with any artificial diversion.
 - e. Existing water rights held by the United States Forest Service pursuant to the United States Forest Service-Montana Water Rights Compact 85-20-1401, MCA shall not be subject to Call by the Tribes and/or the United States on behalf of the Tribes.
 - f. The recognition of the Instream Flow water rights in this Article III.D.8 does not confer on the Tribes any authority over the management of National Forest System lands within Basin 76D, or any claim to ownership or other rights in that land. With the exception of future diversionary uses by the

United States on National Forest System lands in excess of the Forest Service's existing or future reserved rights identified in Article III.D.8.e above, the Tribes hold the United States harmless for delivery of water or maintenance of flows to meet this instream flow right in Basin 76D.

- E. Period of Use. The period of use of the Tribal Water Right set forth in [Part] III [of this Decree] shall be January 1 to December 31 of each year, provided however, that any portion of that water right that is dedicated to seasonal use, including irrigation use, shall have a period of use as set forth in the abstracts attached [to the Compact] as Appendix 5 or as set forth in the registration of such right pursuant to the Law of Administration, as applicable. [The period of use of any Water Right Arising Under State Law owned exclusively by the Tribes or by the Tribes jointly with Montana Fish Wildlife and Parks or with the United States Fish and Wildlife Service shall be the period identified on the abstract of water right for that particular right as set forth in Appendix 3 of this Decree.]
- F. Points and Means of Diversion. The points and means of diversion for use of the Tribal Water Right [or any Water Right Arising Under State Law owned exclusively by the Tribes or by the Tribes jointly with Montana Fish Wildlife and Parks or with the United States Fish and Wildlife Service] set forth in this [Part]III [of this Decree] are as set forth in the abstracts of water rights attached to this [Decree as part of either Decree Appendix 2 or Decree Appendix 3] or as may be provided for under the Law of Administration.

G. Call Protection.

Non-Irrigators. The Tribes, on behalf of themselves and the users of any portion of
the Tribal Water Right set forth in this [Decree], and the United States agree to
relinquish their right to exercise the Tribal Water Right to make a Call against any

Water Right Arising Under State Law whose purpose(s) do(es) not include irrigation.

2. Groundwater Irrigators with Flow Rates Less Than 100 Gallons Per Minute.

The Tribes, on behalf of themselves and the users of any portion of the Tribal Water Right set forth in this [Decree] and the United States agree to relinquish their right to exercise the Tribal Water Right to make a Call against any Water Right Arising Under State Law whose purpose is irrigation and whose source of supply is Groundwater and whose flow rate is less than or equal to 100 gallons per minute.

3. Irrigators Within the FIIP Influence Area.

- a. The Tribes, the United States, and the Project Operator agree to relinquish their right to exercise the Tribal Water Right to make a Call against that portion of any Water Right Arising Under State Law identified in [Part] III.G.3.b [of this Decree] that is equal to the quantity of water established as the annual FIIP quota for the current irrigation season, or an equivalent farm delivery amount within the FIIP as implemented by the Project Operator within the applicable RDA Area, or the quantity allowed under a claim decreed by the Montana Water Court or water right granted by the DNRC (an Alternate Value), whose owner enters into a consensual agreement as described in this [Part] III.G.3 [of this Decree].
- b. Water Rights Arising Under State Law whose owners are eligible to enter into consensual agreements as described in this [Part] III.G.3 [of this Decree] are those rights:
 - i. whose purpose is irrigation;

- ii. whose point(s) of diversion or place(s) of use are within the FIIP InfluenceArea; and
- iii. whose source of supply is surface water; or
- iv. whose source of supply is Groundwater and whose flow rate is greater than 100 gallons per minute.
- c. The Tribes, the United States, and the Project Operator, agree to enter into the consensual agreement described in this [Part] III.G.3 [of this Decree] with every owner of a Water Right Arising Under State Law described in [Part] III.G.3.b [of this Decree] who wishes to enter into such an agreement. The following conditions shall apply to any such consensual agreement:
 - i. the owner of a Water Right Arising Under State Law that meets the criteria described in [Part] III.G.3.b [of this Decree] shall measure all diversions, report the measured amount of those diversions to the Project Operator, agree to divert no more water each year than the lesser of the quantity established as the annual FIIP quota or an Alternate Value, and shall not expand water use beyond the terms of the agreement;
 - ii. the owner of a Water Right Arising Under State Law does not acquire any entitlement to any delivery or diversion of water from the FIIP, whether the water is stored or run of the river, by entering into a consensual agreement as described in this [Part] III.G.3 [of this Decree];
 - iii. irrigation use pursuant to any Water Right Arising Under State Law whose owner enters into a consensual agreement as set forth in this [Part]III.G.3 [of this Decree] shall be limited to the irrigation season identified

- annually by the FIIP and to such period of use limitation as may apply to FIIP irrigators;
- iv. the method and frequency of measurement of the diversion must be described and occur at a reasonable level of accuracy and frequency to demonstrate that the diversion does not exceed the lesser of the annual FIIP quota for a given irrigation season or an Alternate Value, and;
- v. the agreement is permanent and is binding on the heirs and assigns of the owner of each Water Right Arising Under State Law who enters into such agreement.
- vi. the agreement is permanent and is binding on the heirs and assigns of the owner of each Water Right Arising Under State Law who enters into such agreement
- d. The entering into a consensual agreement as set forth in this [Part] III.G.3 [of this Decree] does not relieve the owner of any claim to a Water Right Arising Under State Law that is at issue in the Montana General Stream Adjudication from the obligation of prosecuting that water right claim through the Montana General Stream Adjudication.
- e. If a consensual agreement is entered into among the Tribes, United States, the Project Operator and the owner of a Water Right Arising Under State Law described in this [Part] III.G.3.b [of this Decree] prior to the issuance of the final decree for Water Court Basin 76L and 76 LJ, as applicable, that agreement shall terminate as a matter of law if the claimed Water Right is terminated as a result of proceedings conducted in the Montana General

Stream Adjudication.

- f. If a consensual agreement is entered into among the Tribes, the United States, the Project Operator, and the owner of a Water Right Arising Under State Law described in this [Part] III.G.3.b [of this Decree] prior to the issuance of the final decree for Water Court Basin 76L and 76 LJ, as applicable, and such owner has a claim in the Montana General Stream Adjudication that is ultimately decreed a quantity of water for that claim less than the quantity established in the agreement, the consensual agreement shall protect only the lesser amount of water.
- g. If the owner of a Water Right Arising Under State Law described in this [Part] III.G.3.b [of this Decree] ceases to use that portion of that water right in excess of the lesser of the annual FIIP quota for a given irrigation season, or an Alternate Value, pursuant to a consensual agreement as set forth in [Part] III.G.3 [of this Decree], pursuant to a consensual agreement as set forth in this [Part] III.G.3.b [of this Decree]:
 - that nonuse does not represent an intent by the owner of that water right to
 wholly or partially abandon that water right or to not comply with the
 terms and conditions of that right; and
 - ii. the period of nonuse may not create or may not be added to any previous period of nonuse to create a presumption of abandonment.
- h. Any use of a Water Right Arising Under State Law subject to a consensual agreement described in this [Part] III.G.3 [of this Decree] exceeding the volume of water specified in the consensual agreement shall be subject to Call

- by the Tribes, the United States, or the Project Operator for that amount of water in excess of the terms of the consensual agreement.
- i. A Person who has both an entitlement to the delivery of water from the FIIP and a Water Right Arising Under State Law to serve the same acreage may only protect from Call, by entering into a consensual agreement pursuant to this [Part] III.G.3 [of this Decree], a total quantity of water equal to the lesser of the annual FIIP quota for a given irrigation season, or an Alternate Value, for each irrigation season for each acre served, irrespective of whether the water applied to each acre is pursuant to that Person's FIIP delivery right or that Person's Water Right Arising Under State Law.
- 4. Water Rights Upstream of the Reservation (Basins 76I, 76J, and 76LJ). The Tribes, on behalf of themselves and the users of any portion of the Tribal Water Right set forth in this [Decree], and the United States agree to relinquish their right to exercise the Tribal Water Right to make a Call against any water right located upstream of the Flathead Reservation in Basins 76I, 76J, and 76LJ, except for those Water Rights Arising Under State Law:
 - **a.** whose purpose is irrigation and whose source of supply is surface water, and whose point of diversion is:
 - i. the mainstem of the Flathead River, including Flathead Lake;
 - ii. the North Fork of the Flathead River;
 - iii. the Middle Fork of the Flathead River; or
 - iv. the South Fork of the Flathead River.
 - **b.** Whose purpose is irrigation, whose source of supply is Groundwater

- connected to one of the sources identified in [Part] III.G.4.a [of this Decree], and whose flow rate is 100 gallons per minute or greater.
- c. The Tribes and the United States agree that the Tribal Water Right recognized in the [Decree] may not be exercised to make Call against any Water Right Arising Under State Law upstream of the Flathead Reservation and located on a tributary to the Flathead River not identified in [Part] III.G.4.a [of this Decree].
- 5. Water Rights on the Little Bitterroot River Outside the Reservation (Basin 76L).

 The Tribes, on behalf of themselves and the users of any portion of the Tribal Water Right set forth in this [Decree], and the United States agree to relinquish their right to exercise the Tribal Water Right to make a Call against any Water Right Arising Under State Law whose point of diversion is outside the Flathead Reservation and whose source of supply is the Little Bitterroot River or its tributaries.
- 6. Any Water Right Arising Under State Law the purpose of which is irrigation and that is susceptible to Call by the Tribes pursuant to [Parts] III.D.1.g, III.D.2.e, III.D.3.e, III.D.5.a.iv, III.D.7.e, III.G.4.a, or III.G.4.b [of this Decree] whose purpose is changed after the Effective Date to something other than irrigation shall remain susceptible to Call pursuant to the terms and conditions of this [Decree] as though the purpose of the Water Right Arising Under State Law was still irrigation.
- H. Water Rights Arising Under State Law Appurtenant to Lands Acquired by the Tribes. For lands acquired by the Tribes within the Reservation, the Tribes have the right to any Water Right Arising Under State Law acquired as an appurtenance to the land. At such time as the acquired land is transferred to trust title status or at the conclusion of the

adjudication of the Water Rights Arising Under State Law that are held by the Tribes, whichever is later, the Tribes shall file a Trust Transfer form with the Water Management Board, as provided in the Law of Administration and the water right appurtenant to the land shall be transferred to the Tribal Water Right quantified in this [Decree] with a priority date of July 16, 1855, provided that the Tribes shall continue to use the acquired water right as historically used or may change the use of the acquired water right pursuant to the provisions for change of use set forth in [Part] IV.[A of this Decree] and the Law of Administration.

Part IV. Conditions on Changes and New Development of the Tribal Water Right.5

A. Change in Uses of the Tribal Water Right.

Except for those portions of the Tribal Water Right that are not eligible to be changed to another purpose [as set forth in the abstracts of water right for those rights], any user of a portion of the Tribal Water Right who proposes to change such use must seek authorization to change the use of that right. Such applications for authorizations to change use shall be heard and decided by the [Water Management] Board pursuant to Article IV.C.4.b of the Compact and the Law of Administration, provided that the [Water Management] Board may not consider any change application of Flathead System Compact Water unless the applicant has secured the written consent of the Tribal Council to apply for a Change in Use authorization.

B. New Development of the Tribal Water Right.

1. The Tribes, or any Person with authorization from the Tribes, may develop a new use of the Tribal Water Right on the Reservation after the Effective Date. Such development may only proceed upon the issuance of an Appropriation Right for the

⁵ These provisions are copied, except where noted in brackets, from Articles IV.B.4 and 5 of the Compact.

- New Development by the [Water Management] Board pursuant to Article IV.C.4.a [of the Compact] and the Law of Administration.
- 2. The Tribes, or any Person with authorization from the Tribes, may develop a new use of the Flathead System Compact Water Right set forth in [Part] III.C.1.c [of this Decree] off the Reservation after the Effective Date, but only after complying with the provisions of [Part] IV.B.[3 of this Decree].
- 3. Any new development by the Tribes of a portion of the Tribes' Flathead System

 Compact Water Right off the Reservation shall be treated as a change in use. The

 DNRC shall process each change application pursuant to the provisions of 85-2-302,

 307-310 and 314, MCA. Prior to developing Flathead System Compact Water for

 beneficial use off the Reservation, the Tribes must comply with the provisions of

 subsections (1)-(3) and (8)-(17) of 85-2-402, MCA, as those provisions read on

 December 31, 2012;
- 4. In the event that, after the Effective Date, the Montana legislature substantively amends or repeals any of the sections identified in [Part] IV.B.[3 of this Decree], the Tribes and the DNRC shall meet no later than 60 days after the effective date of the State legislative action amending or repealing to determine whether the provisions of State law set forth in [Part] IV.B.[3 of this Decree] or the new provisions of State law shall govern the process for off-Reservation development of new uses of the Flathead System Compact Water Right set forth in [Part] III.C.1.c [of this Decree]. In the event that the Tribes and the DNRC are unable to agree, the provisions of State law indentified in [Part] IV.B.[3 of this Decree] shall remain in effect. Any modification to the provisions of [Part] IV.B.[3 of this Decree] agreed to by the Tribes and the

- DNRC in response to future State legislative action shall be pursuant to and not a modification or amendment to [the] Compact.
- 5. If the Tribes' use of Flathead System Compact Water off the Reservation involves diversion or transportation facilities located off the Reservation, the Tribes shall apply for and obtain all permits, certificates, variances and other authorizations required by State laws regulating, conditioning or permitting the siting, construction, operation, alteration or use of any equipment, device, facility or associated facility proposed to use or transport water, prior to exercising a use of the Flathead System Compact Water Right off the Reservation.

C. Exercise of Certain Portions of the Tribal Water Right Related to the FIIP.

- 1. Priority for the Exercise of the FIIP Instream Flow and FIIP Water Use Rights.

 Once the water rights described in [Part] III.C [of this Decree] become enforceable,
 the following relative priorities among those rights shall apply:
 - a. Minimum Enforceable Instream Flows.
 - **b.** Minimum Reservoir Pool Elevations.
 - c. River Diversion Allowances.
 - **d.** Target Instream Flows.
- 2. Reallocated Water in excess of Target Instream Flows will be split as equally as hydrologically practicable between the Instream Flow water rights set forth in [Part] III.C.1.d.ii and the FIIP Water Use Right set forth in [Part] III.C.1.a [of this Decree].
- 3. MEF and TIF implementation and schedule. Exercise of FIIP Instream Flow Rights set forth in [Part] III.C.1.d.ii [of this Decree] shall be accomplished through the implementation and enforcement of MEFs and TIFs and is subject to the Shared

Shortage and Adaptive Management provisions set forth in [Part] IV.E and F [of this Decree] and Appendix 3.5 [to the Compact].

- a. MEFs and TIFs shall be enforceable at the values set forth in Appendix 3.1 [to the Compact].
- **b.** Implementation and enforceability of MEFs and TIFs.
 - i. Incremental implementation of Operational Improvements will result in additional FIIP Instream Flow.
 - ii. MEFs and TIFs shall be enforceable following the completion of Operational Improvements according to the schedule attached [to the Compact] as Appendix 3.4.
 - iii. Reallocated Water from Rehabilitation and Betterment Projects shall be used to incrementally achieve FIIP Instream Flows set forth in [Part]

 III.C.1.d.ii [of this Decree].
 - iv. If the schedule attached [to the Compact] as Appendix 3.4 cannot be met due to lack of available funding or other circumstances outside of the control of the Parties or Project Operator, the Parties may agree to adjust the schedule as necessary to allow for timely implementation of MEFs and TIFs. [last sentence omitted as unnecessary for this Decree].
 - v. If the Project Operator fails to implement the schedule attached [to the Compact] as Appendix 3.4 due to acts, errors, or omissions of the Project Operator, MEFs and TIFs will be enforceable as though the schedule had been implemented.
- c. Until an MEF has become enforceable, the interim Instream Flow, where

applicable, for that location shall be the enforceable Instream Flow. Where the Instream Flow has been incrementally increased above the interim Instream Flow level as a result of the partial completion of actions listed in the Implementation Schedule attached [to the Compact] as Appendix 3.4, the incrementally achieved level may be maintained until the MEF is achieved.

- d. Until a Minimum Reservoir Pool Elevation has become enforceable, the interim reservoir pool elevation, where applicable, for that location shall be enforced.
- e. TIFs shall be determined seasonally according to [Compact] Appendix 3.5, and will vary between the wet and normal year levels attached [to the Compact] as Appendix 3.1.
- 4. Minimum Reservoir Pool Elevations. Minimum Reservoir Pool Elevations attached hereto as Appendix 3.1 shall be enforceable according to the schedule specified in Appendix 3.4 [to the Compact]. Enforceability of Minimum Reservoir Pool Elevations is subject to [Part] IV.E [of this Decree], Appendix 3.5 [to the Compact], and superseding Federal law allowing for regulation of reservoir elevations.

D. Exercise of the FIIP Water Use Right.

1. FIIP Water Use Right.

- a. The FIIP Water Use Right shall be satisfied by meeting the RDA values for each RDA Area attached [to the Compact] as Appendix 3.2 and as evaluated pursuant to [part] IV.D.1.e [of this Decree].
- b. RDAs shall be enforceable according to the schedule attached [to the Compact] as Appendix 3.4, subject to evaluation pursuant to [Part] IV.D.1.e [of this Decree].

- c. Headworks diversion amounts shall be progressively adjusted to achieve the RDAs as Operational Improvements are completed pursuant to Appendix 3.4 [to the Compact].
- d. Once RDAs are achieved through completion of Operational Improvements, headworks diversion amounts shall be progressively adjusted as Rehabilitation and Betterment is completed pursuant to Appendix 3.6 [to the Compact]. The enforceable RDA for the location in which a particular Rehabilitation and Betterment project has been completed is the amount defined in [Compact] Appendix 3.2, reduced by the volume of Reallocated Water made available by that Rehabilitation and Betterment project. The amount actually diverted may be adjusted pursuant to the evaluation process described in [Part] IV.D.1.e [of this Decree].
- e. RDA values shall be evaluated to ensure their adequacy to meet Historic Farm Deliveries. Initial evaluation of RDAs shall occur once the Parties and Project Operator have completed all Operational Improvements in a given RDA Area according to the schedule attached [to the Compact] as Appendix 3.4.

 Evaluation of RDAs will continue as part of the responsibilities of the CITT described in [Compact] Appendix 3.5 as follows:
 - The Project Operator must measure and record farm turnout deliveries within a given RDA Area.
 - ii. If the aggregate measured deliveries to farm turnouts do not meet

 Historic Farm Deliveries for a given RDA Area, actual diversions shall
 be adjusted to assure that Historic Farm Deliveries are met for wet,

normal and dry water years. If water in excess of the RDA is needed to meet Historic Farm Deliveries, it will be provided through an increase of the Flathead River pumping plant diversion allowed by the Flathead Pumping Station RDA attached [to the Compact] as Appendix 3.2. If the aggregate measured deliveries to farm turnouts exceed Historic Farm Deliveries within an RDA Area, the actual diversions shall be reduced accordingly.

- iii. Any adjustment of actual diversions pursuant to this section shall not result in decrease of the MEFs, TIFs, or Minimum Reservoir Pool Elevations.
- f. RDAs are quantified for wet, normal, and dry Natural Flow years, attached [to the Compact] as Appendix 3.2, and shall be set each year according to the process specified in Appendix 3.5 [to the Compact].
- 2. FIIP Delivery Entitlement Statement. Assessed land within the FIIP is entitled to have water delivered by the Project Operator if the FIIP customer is in compliance with the applicable BIA rules and guidelines for FIIP. Beginning on the Effective Date, an owner of assessed land within the FIIP may request of the Project Operator a delivery entitlement statement, which must be tendered within 90 days of the request or denied for cause. Beginning on the date one year after the Effective Date, the delivery entitlement statement must be tendered or denied within 30 days. The delivery entitlement runs with the land and is valid so long as the land remains assessed and the FIIP customer is in compliance with the applicable BIA rules and guidelines for FIIP.

E. Shared Shortages Provision.

- In the event that water supplies are inadequate to simultaneously satisfy an
 enforceable Instream Flow water right and a corresponding RDA, the provisions of
 [Part] IV.E [of this Decree] govern the exercise of the water rights set forth in [Parts]
 III.C.1.a and III.C.1.d.ii and iv [of this Decree] at that location. The CITT shall
 determine when Shared Shortages conditions begin and end as specified in Appendix
 3.5 [to the Compact].
- 2. For purposes of [Part] IV.E [of this Decree], once MEFs and RDAs have become enforceable, they shall be maintained at the levels set forth in [Compact] Appendices 3.1 and 3.2, as adjusted pursuant to [Part] IV.D.1.e [of this Decree]. Prior to enforceability of the MEF and RDA levels attached hereto as [Compact] Appendices 3.1 and 3.2, Instream Flows will be maintained as provided by [Part] IV.C.3.c and RDAs will be maintained as provided by [Parts] IV.D.1.b and c [of this Decree].
- 3. Subject to the priority system set forth in [Part] IV.C.1 [of this Decree], RDAs shall be maintained by implementing the following measures in the order of priority set forth below:
 - Available Natural Flow or regulated streamflow shall be diverted by the
 Project Operator to satisfy RDAs.
 - **b.** If the application of [Part] IV.E.3.a [of this Decree] does not satisfy RDAs, Flathead River pumping plant diversions shall be increased as allowed by the Flathead Pumping Station RDA attached [to the Compact] as Appendix 3.2.
 - c. If the application of [Parts] IV.E.3.a and b [of this Decree] does not satisfy RDAs, FIIP reservoirs may be reduced below the Minimum Reservoir Pool

- Elevations specified in [Compact] Appendix 3.1 to supply RDAs, subject to [Part] IV.E.5 [of this Decree].
- d. If the application of [Parts] IV.E.3.a through c [of this Decree] does not satisfy RDAs, the Tribes shall make available for short-term lease Flathead System Compact Water for use within the FIIP as provided by Article IV.B.6.c.ii [of the Compact].
- 4. Within the Basin 76LJ portion of the Little Bitterroot Valley, RDAs shall be maintained by sequentially applying the procedures in [Parts] IV.E.3.a through c [of this Decree], where applicable.
- 5. As set forth in [Part] IV.E.3.c [of this Decree], FIIP reservoirs may be reduced below the Minimum Reservoir Pool Elevations set forth in [Part] III.C.1.e [of this Decree] to support RDAs as follows:
 - a. FIIP reservoirs may be reduced pursuant to this section for no more than four consecutive years.
 - **b.** [Part] IV.E.3.c [of this Decree] does not apply to Mission Reservoir.
 - c. FIIP reservoirs may not be reduced below the interim reservoir pool elevations set forth in [Part] III.C.1.e.iv [of this Decree] and attached [to the Compact] as Appendix 13.
 - d. RDAs may be met from carryover reservoir storage, at the discretion of the Project Operator.

F. Requirement to Implement Adaptive Management and Water Measurement.

1. The Parties agree that Adaptive Management and a comprehensive water measurement program, as described in [Compact] Appendix 3.5, are essential to the

successful implementation of this Compact.

2. The Parties, upon mutual written agreement, and in conformance with the Compact and other applicable provisions of law, may amend [Compact] Appendix 3.5. Such modifications are pursuant to, and shall not be deemed an amendment of, this [Decree].

V. Relationship with Compact and Other Water Rights Claims.

This Decree is based upon the Compact. The water rights of the Tribes confirmed in this Decree are subject to all conditions upon use and administration set forth in the Compact. The water rights of the Tribes confirmed in this Decree are in full and final satisfaction of and are intended to be in replacement of and substitution for all claims to water or the use of water by the Tribes, Tribal members, and Allottees and the United States on behalf of the Tribes, Tribal members, and Allottees except for any Appropriation Rights or Water Rights Arising Under State Law held by the Tribes, their members, or Allottees. Upon entry of this Decree and the occurrence of the other events described in Compact Article VII.D.2, the Tribes and United States shall waive and dismiss all such claims as provided by Compact Article VII.C and D. Nothing in this Decree is intended to modify, alter, or amend the terms and provisions of the Compact.

VI. Jurisdiction of Court.

Nothing in this Decree or the Compact shall expand the subject matter jurisdiction of the Water Court of the State of Montana.

RESPECTFULLY SUBMITTED for approval this _______ day of

THE UNITED STATE OF AMERICA

_____, 201 , by:

THE CONFEDERATED SALISH AND KOOTENAI TRIBES OF MONTANA

By:		By:		
_,	[FILL IN NAME]	-,	[FILL IN NAME]	
	United States Dept. of Justice		Chief Legal Counsel	
	Environment & Natural Resources Div.		Legal Department	
	Indian Resources Section		PO Box 278	
	999 18th Street		Pablo, MT 59855	
	South Terrace #370			
	Denver, CO 80202			
	[FILL IN NAME]			
	United States Attorney			
	District of Montana			
	District of Montana			
THE	STATE OF MONTANA			
By:				
•	[FILL IN NAME]			
	Assistant Attorney General			
	State of Montana			
	Justice Building			
	215 North Sanders			
	Helena, MT 59620-1401			
	APPROVED this day of		, 201	
		-		
		CHIE	F WATER JUDGE	

EXHIBIT 3

Technical Corrections to Compact Abstracts


Compact Appendix	Description	Water Right Number	Total No. of Water Rights	Corrections
Appendix 5	Flathead Indian Irrigation Project - Irrigation Water Diversions	76L 30052930 - 76L 30052932	3	(1) 76L 30052930 – The remark beginning "WATER PASSED-THROUGH OR IMPOUNDED AT DIVERSION #29 (UPPER DRY FORK RESERVOIR) USES DRY FORK CREEK AT A NATURAL CARRIER"change "AT"to "AS". (2) 76L 30052930 – The remark beginning "THIS APPROPRIATION OF WATER TAKES WATER FROM THE FLATHEAD RIVER, BELOW FLATHEAD LAKE (BASIN 76L) AND TRIBUTARIES"change "used"to "uses". (3) 76L 30052931 – The remark beginning, "WATER DIVERTED AT #16 (STEVENS CR) IS CONVEYED THROUGH UPPER JOCKO S CANAL TO DIVERSION #14 (UPPER S AT AGENCY CR) AND AGENCY CREEK WHICH IS USED AS A NATURAL CARRIER TO"add # symbol in front of "10 (McClure Creek)" towards the end of the remark. (4) 76L 30052931 – Change the remark "SEE THE ATTACHED RESERVOIR DIAGRAMS"to "SEE THE RESERVOIR DIAGRAMS INCLUDED IN APPENDIX 5 TO THE COMPACT." (5) 76L 30052932 – Change POD 85 ("South Crow Creek") quartersto NWSW.
Appendix 9	Flathead System Compact Water	76LJ 30063812	1	(1) Add Remark: THIS WATER RIGHT IS LOCATED IN WHOLE OR IN PART WITHIN THE EXTERIOR BOUNDARY OF THE FLATHEAD INDIAN RESERVATION. (2) Change the eighth remark on page 3: "THE CONFEDERATED SALISH AND KOOTENAI TRIBES MAY USE ANY AMOUNT OF THE 90,000 ACRE-FEET PER YEAR, AS MEASURED AT THE DAM, OF STORAGE"

Appendix 10	Instream Flow - Natural Sites	76LJ 30052674 - 76LJ 30052687 76L 30052688 - 76L30052775	102	None
Appendix 11	Instream Flow - FIIP Sites	76L 30052776 - 76L 30052808	33	76L 30052803 Hellroaring Creek - change basin number 76L to 76LJ.
Appendix 12	Instream Flow - Other Sites	76LJ 30052818 - 76LJ 30052827 76L 30052828 - 76L 30052866	49	Change Remarks for all abstracts: (1) Point of Diversion Remark change: THE POINT OF DIVERSION IS THE ENFORCEABLE SCHEDULE COMPLIANCE POINT AS SET FORTH IN THE LAW OF ADMINISTRATION CHAPTER II. PART 1. SECTION 2-1-115 AND MCA 85-20-1902. (2) Flowrate Remark change: THE MEASUREMENT POINT FOR THIS WATER RIGHT SHALL BE WITHIN LOLO CREEK (SESE SEC 32 T25N R19W) (LAT 47° 52' 45.46" N LONG 114° 1' 59.16" W). THE ENFORCEABLE SCHEDULE COMPLIANCE POINT SHALL BE ADDED TO THIS WATER RIGHT UPON COMPLETION OF THE PROCESS SET FORTH IN ARTICLE 111.C.1.d.iii OF THE WATER RIGHTS COMPACT.
Appendix 15	FIIP Reservoir Minimum Pool	76L 30052927 & 76L 30052929	2	None
Appendix 16	Wetlands	76L 30052661 - 76L 30052666, 76LJ 30052667	7	Add Remark to all abstracts: THIS WATER RIGHT IS LOCATED IN WHOLE OR IN PART WITHIN THE EXTERIOR BOUNDARY OF THE FLATHEAD INDIAN RESERVATION.
Appendix 17	High Mountain Lakes	76L 30052668 - 76L 30052670 76LJ 30052671 - 76LJ 30052673	6	Add Remark to all abstracts: THIS WATER RIGHT IS LOCATED IN WHOLE OR IN PART WITHIN THE EXTERIOR BOUNDARY OF THE FLATHEAD INDIAN RESERVATION.

Appendix 18	Flathead Lake	76LJ 30052867	1	(1) Add Remark: THIS WATER RIGHT IS LOCATED IN WHOLE OR IN PART WITHIN THE EXTERIOR BOUNDARY OF THE FLATHEAD INDIAN RESERVATION. (2) Add Remark: ELEVATIONS ARE IN FEET ABOVE MEAN SEA LEVEL AS DETERMINED BY REFERENCE TO A CERTAIN US GEOLOGICAL SURVEY BENCH MARK, ELEVATION 2,910.882 FEET, STAMPED "2,900 N", AS NOW LOCATED AND ESTABLISHED AT SOMERS, FLATHEAD COUNTY, OR TO SUCH OTHER BENCH MARKS AS MAY BE ESTABLISHED BY THE US GEOLOGICAL SURVEY HAVING THE SAME DATUM.
Appendix 19	Power Generation - Boulder Creek	76LJ 30052870	1	Add Remark: THIS WATER RIGHT IS LOCATED IN WHOLE OR IN PART WITHIN THE EXTERIOR BOUNDARY OF THE FLATHEAD INDIAN RESERVATION.
Appendix 20	Power Generation - Hellroaring Creek	76LJ 30052871- 76LJ 30052872	2	Add Remark to all abstracts: THIS WATER RIGHT IS LOCATED IN WHOLE OR IN PART WITHIN THE EXTERIOR BOUNDARY OF THE FLATHEAD INDIAN RESERVATION.
Appendix 21	Co-ownership of Wetlands water rights appurtenant to lands owned by Montana Fish Wildlife & Parks	76L 30052922, 76LJ 30052924, 76L 30052925	3	Add Remark to all abstracts: THIS WATER RIGHT IS LOCATED IN WHOLE OR IN PART WITHIN THE EXTERIOR BOUNDARY OF THE FLATHEAD INDIAN RESERVATION.
Appendix 22	Co-ownership of Fish & Wildlife water rights appurtenant to lands owned by Montana Fish Wildlife & Parks	76L 153988-00	1	None
Appendix 23	Co-ownership of Wetlands water rights appurtenant to lands owned by U.S. Fish & Wildlife Service	76L 30052923, 76L 30052926	2	Add Remark to all abstracts: THIS WATER RIGHT IS LOCATED IN WHOLE OR IN PART WITHIN THE EXTERIOR BOUNDARY OF THE FLATHEAD INDIAN RESERVATION.

Appendix 24	Co-ownership of Recreation water rights appurtenant to lands owned by U.S. Fish & Wildlife Service	76L 99338-00, 76L 99339-00, 76L 99340-00	3	None
Appendix 25	Mainstem Kootenai River - Instream Fishery	76D 30063810	1	(1) Change Maximum Flow Rate Remark: "THE ENFORCEABLE LEVELS OF THIS WATER RIGHT ARE INDIVIDUAL FOR EACH CALENDAR DAY OF THE YEAR AND ARE IDENTIFIED IN THE TECHNICAL DOCUMENTATION FILED WITH THIS WATER RIGHT (SEE SCANNED FILE IN THE DNRC WATER RIGHTS DATABASE FOR WATER RIGHT NUMBER 76D 30063810). (2) The Technical Documentation for 76D 30063810 was inadvertently not joined to the abstract of water right for Compact Appendix 25. Compact Appendix 25 will be corrected by adding the Technical Documentation for 76D 30063810.
Appendix 26	Mainstem Swan River - Instream Fishery	76K 30063809	1	(1) Change Maximum Flow Rate Remark:: "THE ENFORCEABLE LEVELS OF THIS WATER RIGHT ARE INDIVIDUAL FOR EACH CALENDAR DAY OF THE YEAR AND ARE IDENTIFIED IN THE TECHNICAL DOCUMENTATION FILED WITH THIS WATER RIGHT (SEE SCANNED FILE IN THE DNRC WATER RIGHTS DATABASE FOR WATER RIGHT NUMBER 76K 30063809). (2) Change township in POU/POD ID #4 from 26N to 27N (Sec 35 POD/POU). (3) Change #2 directly above necessitates correcting the county in POU/POD ID #4 from Lake to Flathead.
Appendix 27	Mainstem Lower Clark Fork River - Instream Fishery	76N 30063808	1	None

Milltown Water Right	76M 94404-01, 76M 94404-02	2	(1) Change Maximum Flow Rate Remark: "THE ENFORCEABLE LEVELS OF THIS WATER RIGHT ARE INDIVIDUAL FOR EACH CALENDAR DAY OF THE YEAR AND ARE IDENTIFIED IN THE TECHNICAL DOCUMENTATION FILED WITH THIS WATER RIGHT (SEE SCANNED FILE IN THE DNRC WATER RIGHTS DATABASE FOR WATER RIGHT NUMBERS 76M 94404-01 AND 76M 94404-02). (2) page 4, 76M 94404-02, owners field, has a duplicative statements of "ALL COMMUNICATION SHALL BE COPIED TO THE CSKT TRIBAL CHAIRMAN AS THE BENEFICIAL OWNER AT PO BOX 278, PABLO, MT 59855-0278." This error appears only in the web-posted .pdf abstract and not in the actual Water Rights Database. The web-posted abstract error will be corrected to match the Water Rights Database abstract.
Milltown Water Right Technical Documentation	76M 94404-01, 76M 94404-02	2	None
North Fork Placid Creek - Instream Fishery	76F 30063811	1	None
Kootenai River Tributaries - Instream Fishery	76D 30052868, 76D 30052869, 76D 30063806, 76D 30063807	4	None
	Milltown Water Right Technical Documentation North Fork Placid Creek - Instream Fishery Kootenai River Tributaries - Instream	Milltown Water Right Technical Documentation North Fork Placid Creek - Instream Fishery Kootenai River Tributaries - Instream Fishery Fishery Tributaries - Instream Fishery	Milltown Water Right Technical Documentation North Fork Placid Creek - Instream Fishery Kootenai River Tributaries - Instream Fishery Fishery Tributaries - Instream Fishery



January 28, 2015 76LJ 30063812 Category: FLATHEADSYSTEMCOMPACTWR Page 1 of 3
PROPOSED.V1.2015
APPENDIX 9
Page 1 of 3

STATE OF MONTANA DEPARTMENT OF NATURAL RESOURCES AND CONSERVATION

1424 9TH AVENUE P.O.BOX 201601 HELENA, MONTANA 59620-1601

GENERAL ABSTRACT

**** THIS IS AN INTERBASIN TRANSFER ****

THIS APPROPRIATION OF WATER TAKES WATER FROM THE SOUTH FORK OF THE FLATHEAD RIVER, THE FLATHEAD RIVER ABOVE FLATHEAD LAKE, FLATHEAD LAKE, AND THE FLATHEAD RIVER BELOW FLATHEAD LAKE IN BASINS 76J, 76L, AND 76LJ.

Water Right Number: 76LJ 30063812 COMPACT

Version: 1 -- ORIGINAL RIGHT

Version Status:

Owners: USA (DEPT OF INTERIOR BUREAU OF INDIAN AFF)

IN TRUST FOR CONFEDERATED SALISH & KOOTENAI TRIBES

OF THE FLATHEAD INDIAN RESERVATION, MONTANA

911 NE 11TH AVENUE PORTLAND, OR 97232-4169

ALL COMMUNICATION SHALL BE COPIED TO THE CSKT TRIBAL CHAIRMAN AS THE

BENEFICIAL OWNER AT PO BOX 278, PABLO, MT 59855-0278.

Priority Date: JULY 16, 1855 at 12:00 A.M.

Enforceable Priority Date: JULY 16, 1855 at 12:00 A.M.

Purpose (use): ANY PURPOSE

Maximum Flow Rate:

NO FLOW RATE IS DEFINED FOR THIS WATER RIGHT.

Maximum Volume: 229,383.00 AC-FT

Source Name: FLATHEAD RIVER, SOUTH FORK

Source Type: SURFACE WATER

Source Name: FLATHEAD RIVER

Source Type: SURFACE WATER

Source Name: FLATHEAD RIVER (FLATHEAD LAKE)

Source Type: SURFACE WATER

Point of Diversion and Means of Diversion:

ID Govt Lot Qtr Sec Sec Twp Rge County

LAKE

Period of Diversion: JANUARY 1 TO DECEMBER 31

Source Name: FLATHEAD RIVER
Diversion Means: ANY MEANS
Diversion Type: PRIMARY

2 FLATHEAD

Period of Diversion: JANUARY 1 TO DECEMBER 31

Source Name: FLATHEAD RIVER
Diversion Means: ANY MEANS
Diversion Type: PRIMARY

3 SANDERS

Period of Diversion: JANUARY 1 TO DECEMBER 31

Source Name: FLATHEAD RIVER
Diversion Means: ANY MEANS
Diversion Type: PRIMARY

4 LAKE

Period of Diversion: JANUARY 1 TO DECEMBER 31
Source Name: FLATHEAD RIVER (FLATHEAD LAKE)

Diversion Means: ANY MEANS
Diversion Type: PRIMARY

January 28, 2015 76LJ 30063812 Category: FLATHEADSYSTEMCOMPACTWR Page 2 of 3
PROPOSED.V1.2015
APPENDIX 9
Page 2 of 3

 ID
 Govt Lot
 Qtr Sec
 Sec
 Twp
 Rge
 County

 5
 FLATHEAD

Period of Diversion: JANUARY 1 TO DECEMBER 31

Source Name: FLATHEAD RIVER (FLATHEAD LAKE)

Diversion Means: ANY MEANS
Diversion Type: PRIMARY

6 FLATHEAD

Period of Diversion: JANUARY 1 TO DECEMBER 31
Source Name: FLATHEAD RIVER, SOUTH FORK

Diversion Means: ANY MEANS **Diversion Type:** PRIMARY

ANY POINT OF DIVERSION FROM FLATHEAD LAKE, THE FLATHEAD RIVER, OR THE SOUTH FORK OF THE FLATHEAD RIVER, EITHER ON OR OFF OF THE FLATHEAD

INDIAN RESERVATION.

Period of Use: JANUARY 1 to DECEMBER 31

Place of Use:

ID Acres Govt Lot Qtr Sec Sec Two Rge County

ANY PLACE OF USE WITHIN FLATHEAD AND CLARK FORK RIVER BASINS WITHIN

MONTANA.

Remarks:

THE EXERCISE OF THIS WATER RIGHT IS SUBJECT TO THE TERMS AND CONDITIONS OF THE WATER RIGHTS COMPACT ENTERED INTO BY THE CONFEDERATED SALISH AND KOOTENAI TRIBES, THE STATE OF MONTANA, AND THE UNITED STATES OF AMERICA.

THE MAXIMUM ANNUAL VOLUME DIVERTED (229,383 ACRE-FEET) SHALL BE SUCH THAT IT IS LIMITED TO A MAXIMUM ANNUAL CONSUMED VOLUME OF 128,158 ACRE-FEET.

THE RELEASE OF UP TO 90,000 ACRE-FEET PER YEAR, AS MEASURED AT THE DAM, OF STORAGE WATER IN HUNGRY HORSE RESERVOIR SHALL BE LIMITED IN ACCORDANCE WITH THE "BIOLOGICAL IMPACT EVALUATION AND OPERATIONAL CONSTRAINTS FOR A PROPOSED 90,000 ACRE-FOOT WITHDRAWAL" (STATE OF MONTANA, SEPTEMBER 14, 2011) APPENDED TO THIS WATER RIGHT. THE CONFEDERATED SALISH AND KOOTENAI TRIBES, THE STATE OF MONTANA, AND THE UNITED STATES OF AMERICA UPON MUTUAL WRITTEN AGREEMENT, AND IN CONFORMANCE WITH OTHER APPLICABLE PROVISIONS OF LAW INCLUDING BUT NOT LIMITED TO THE ENDANGERED SPECIES ACT OF 1973, 16 U.S.C. 1531, ET SEQ., MAY AMEND THE BIOLOGICAL IMPACT EVALUATION CONSTRAINTS IDENTIFIED IN THE SEPTEMBER 14, 2011 REPORT. SUCH AMENDMENTS SHALL BE CHRONICLED AND APPENDED TO THIS WATER RIGHT.

SEE 76LJ 30063812 MAP EXHIBIT(S) 1.

THE EXERCISE OF THIS WATER RIGHT SHALL ALSO CONFORM WITH THE FLATHEAD LAKE FILLING CRITERIA IDENTIFIED ON PAGE 12 OF THE UNITED STATES BUREAU OF RECLAMATION'S FINAL FLATHEAD BASIN DEPLETIONS STUDY (USBR, OCTOBER 2012) APPENDED TO THIS WATER RIGHT.

THE EXERCISE OF THIS WATER RIGHT SHALL CONFORM WITH THE MINIMUM INSTREAM FLOW SCHEDULES, AS MEASURED AT THE USGS GAGING STATION ON THE FLATHEAD RIVER AT COLUMBIA FALLS (12363000) AND THE USGS GAGING STATION ON THE FLATHEAD RIVER AT POLSON (12372000) AS IDENTIFIED IN TABLES 3 THROUGH 6 OF THE UNITED STATES BUREAU OF RECLAMATION'S FINAL FLATHEAD BASIN DEPLETIONS STUDY (USBR, OCTOBER 2012) APPENDED TO THIS WATER RIGHT, AS WELL AS THE MINIMUM FLOW REQUIREMENTS SET FORTH IN TABLE 5 AS MEASURED AT THE USGS GAGING STATION ON THE FLATHEAD RIVER AT PERMA (123887000). THE EXERCISE OF THIS WATER RIGHT SHALL ALSO CONFORM TO THE RAMPING RATES, AS MEASURED BELOW KERR AND HUNGRY HORSE DAMS, AND IDENTIFIED IN TABLES 3 THROUGH 6 OF THE UNITED STATES BUREAU OF RECLAMATION'S FINAL FLATHEAD BASIN DEPLETIONS STUDY (USBR, OCTOBER 2012) APPENDED TO THIS WATER RIGHT. IN THE EVENT THAT THE MINIMUM INSTREAM FLOW SCHEDULES OR RAMPING RATES ARE NOT MET, THE USE OF THIS WATER RIGHT SHALL BE SUSPENDED UNTIL SUCH TIME AS THOSE MINIMUM INSTREAM FLOW SCHEDULES AND RAMPING RATES ARE ACHIEVED. THE CONFEDERATED SALISH AND KOOTENAI TRIBES, THE STATE OF MONTANA, AND THE UNITED STATES OF AMERICA, UPON MUTUAL WRITTEN AGREEMENT, AND IN CONFORMANCE WITH APPLICABLE ENDANGERED SPECIES ACT AND FEDERAL ENERGY REGULATORY COMMISSION LICENSING REQUIREMENTS FOR THE THREE PREVIOUSLY IDENTIFIED SITES, MAY AMEND THE LIMITATIONS FOR RELEASES FROM HUNGRY HORSE RESERVOIR THAT ARE REQUIRED TO CONFORM WITH MINIMUM INSTREAM FLOW AND RAMPING RATE SCHEDULES AT THESE SITES. SUCH AMENDMENTS SHALL BE CHRONICLED AND APPENDED TO THIS WATER RIGHT.

Page 3 of 3
PROPOSED.V1.2015
APPENDIX 9
Page 3 of 3

Remarks:

THIS WATER RIGHT SHALL BE USED IN A MANNER THAT ENSURES IMPACTS ASSOCIATED WITH THE EXERCISE OF THIS WATER RIGHT ARE SUCH THAT THOSE IMPACTS ARE NO GREATER THAN THOSE IDENTIFIED IN MODEL RUN: NATURAL Q + 90K OF THE UNITED STATES BUREAU OF RECLAMATION'S FINAL FLATHEAD BASIN DEPLETIONS STUDY (USBR, OCTOBER 2012) APPENDED TO THIS WATER RIGHT. IN THE EVENT THAT THE IMPACTS EXCEED THOSE IDENTIFIED IN MODEL RUN: NATURAL Q + 90K OF THE UNITED STATES BUREAU OF RECLAMATION'S FINAL FLATHEAD BASIN DEPLETIONS STUDY, THE USE OF THE WATER RIGHT SHALL BE REDUCED IN SUCH AMOUNTS AS ARE NECESSARY TO IMMEDIATELY ACHIEVE IMPACTS THAT ARE NO GREATER THAN THOSE IDENTIFIED IN MODEL RUN: NATURAL Q + 90K OF THE UNITED STATES BUREAU OF RECLAMATION'S FINAL FLATHEAD BASIN DEPLETIONS STUDY.

ANY NEW DEVELOPMENT OF THIS WATER RIGHT OFF THE FLATHEAD INDIAN RESERVATION SHALL BE TREATED AS A CHANGE IN USE PURSUANT TO 85-2-302, 307-310 AND 314, MCA. PRIOR TO DEVELOPING THIS WATER RIGHT FOR BENEFICIAL USE OFF THE FLATHEAD INDIAN RESERVATION, THE USER MUST COMPLY WITH THE PROVISIONS OF SUBSECTIONS (1)-(3) AND (8)-(17) OF 85-2-402, MCA, AS THOSE PROVISIONS READ ON DECEMBER 31, 2012.

ANY NEW DEVELOPMENT OF THIS WATER RIGHT ON THE FLATHEAD INDIAN RESERVATION MAY ONLY PROCEED UPON THE ISSUANCE OF AN APPROPRIATION RIGHT FOR THE NEW DEVELOPMENT BY THE FLATHEAD RESERVATION WATER MANAGEMENT BOARD PURSUANT TO THE LAW OF ADMINISTRATION.

THE TRIBES OR ANY PERSON USING DIVERSION OR TRANSPORTATION FACILITIES LOCATED OFF THE FLATHEAD INDIAN RESERVATION IN CONNECTION WITH A USE OF THIS WATER RIGHT, SHALL APPLY FOR AND OBTAIN ALL PERMITS, CERTIFICATES, VARIANCES AND OTHER AUTHORIZATIONS REQUIRED BY STATE LAWS REGULATING, CONDITIONING OR PERMITTING THE SITING, CONSTRUCTION, OPERATION, ALTERATION OR USE OF ANY EQUIPMENT, DEVICE, FACILITY OR ASSOCIATED FACILITY PROPOSED TO USE OR TRANSPORT WATER, PRIOR TO EXERCISING A USE OF THIS WATER RIGHT OFF THE RESERVATION.

THE CONFEDERATED SALISH AND KOOTENAI TRIBES MAY LEASE ANY PORTION OF THIS WATER RIGHT FOR USE ON OR OFF THE FLATHEAD INDIAN RESERVATION PURSUANT TO THE TERMS AND CONDITIONS SET FORTH IN ARTICLE IV.B.6.C OF THE WATER RIGHTS COMPACT ENTERED INTO BY THE CONFEDERATED SALISH AND KOOTENAI TRIBES, THE STATE OF MONTANA, AND THE UNITED STATES OF AMERICA.

THE TRIBES SHALL MAKE AVAILABLE FOR LEASE OFF THE RESERVATION 11,000 ACRE-FEET OF THIS WATER RIGHT FROM WATER STORED IN HUNGRY HORSE RESERVOIR, PURSUANT TO THE TERMS AND CONDITIONS SET FORTH IN ARTICLE IV.B.7 OF THE WATER RIGHTS COMPACT ENTERED INTO BY THE CONFEDERATED SALISH AND KOOTENAI TRIBES, THE STATE OF MONTANA, AND THE UNITED STATES OF AMERICA.

AS INCREMENTAL PORTIONS OF THIS WATER RIGHT ARE USED, BOTH DIVERTED AND CONSUMED MONTHLY VOLUMES AS WELL AS MAXIMUM FLOW RATES SHALL BE ACCOUNTED FOR IN THE DNRC WATER RIGHTS DATABASE RECORD FOR 76L 30063812. THE FLATHEAD RESERVATION WATER MANAGEMENT BOARD IS RESPONSIBLE FOR ENTERING INCREMENTAL USES OF THIS WATER RIGHT WHOSE PLACES OF USE ARE LOCATED ON THE FLATHEAD INDIAN RESERVATION; THE DNRC IS RESPONSIBLE FOR ENTERING INCREMENTAL USES OF THIS WATER RIGHT WHOSE PLACES OF USE ARE LOCATED OFF THE FLATHEAD INDIAN RESERVATION. RECORD UPDATES SHALL OCCUR IN A TIMELY MANNER UPON APPROVING USES ASSOCIATED WITH THIS WATER RIGHT.

THE CONFEDERATED SALISH AND KOOTENAI TRIBES MAY USE ANY AMOUNT OF THE 90,000 ACRE-FEET PER YEAR, AS MEASURED AT THE DAM, OF STORAGE WATER IN HUNGRY HORSE RESERVOIR THAT IS NOT NECESSARY TO BE RELEASED TO MITIGATE DOWNSTREAM DEPLETIONS IMPACTS ASSOCIATED WITH THE EXERCISE OF THIS DIRECT FLOW RIGHT, FOR ANY BENEFICIAL PURPOSE, SUBJECT TO THE TERMS AND CONDITIONS OF THE WATER RIGHTS COMPACT ENTERED INTO BY THE CONFEDERATED SALISH AND KOOTENAI TRIBES, THE STATE OF MONTANA, AND THE UNITED STATES OF AMERICA, INCLUDING THE TOTAL DIVERSION AND DEPLETIONS VOLUMES OF THIS WATER RIGHT.

AS PART OF THIS WATER RIGHT, THE TRIBES SHALL BE ENTITLED TO AN ALLOCATION OF 90,000 ACREFEET PER YEAR, AS MEASURED AT THE HUNGRY HORSE DAM, OF STORAGE WATER IN HUNGRY HORSE RESERVOIR.

THIS WATER RIGHT IS LOCATED IN WHOLE OR IN PART WITHIN THE EXTERIOR BOUNDARY OF THE FLATHEAD INDIAN RESERVATION

THE OWNERSHIP AND PRIORITY DATE OF THE WATER RIGHT FOR THE 90,000 ACRE-FEET PER YEAR ALLOCATION OF STORAGE WATER IN HUNGRY HORSE RESERVOIR IS HELD BY THE UNITED STATES BUREAU OF RECLAMATION. SEE DIVISON DD OF THE CONSOLIDATED APPROPRIATIONS ACT, 2021, PUB. L. NO. 116-260, 134 STAT. 1182, 3008-38 (MONTANA WATER RIGHTS PROPTECTION ACT) AT SECTION 6.

Appendix 28 Confederated Salish and Kootenai Tribes - Montana Water Rights Compact

FWP Claims co-owned by the CSKT to be finally decreed as part of the Compact:

Flathead Basin

Middle Fork Flathead River

761 134924 00, 761 134925 00, 761 134926 00, 761 134927 00, 761 134928 00, 761 134929 00

South Fork Flathead River

76L 134968 00, 76L 134969 00, 76L 134970 00, 76L 134971 00, 76L 134972 00, 76L 134973 00, 76L 179244 00, 76L 179245 00

As per Division DD of the Consolidated Appropriations Act, 2021, Pub. L. No. 116-260, 134 Stat. 1182, 3008-38 (Montana Water Rights Appropriations Act) at Section 10, the CSKT have waived co-ownerships of the above-listed 14 water rights for the Middle Fork Flathead River and the South Fork Flathead River. These waivers are not an amendment of the Water Rights Compact.

Rock Creek Basin

Rock Creek

76E 133208 00, 76E 133209 00, 76E 133210 00, 76E 133211 00, 76E 133212 00, 76E 133213 00, 76E 133214 00, 76E 133215 00, 76E 133216 00, 76E 133217 00, 76E 133218 00, 76E 133219 00

Blackfoot Basin

Ward Creek (Browns L.)	76F 167411 00
<u>Upsata Lake</u>	76F 167412 00
<u>Harpers Lake</u>	76F 149231 00
Clearwater (Salmon L.)	76F 149469 00
Owl Creek (Placid Lake)	76F 149472 00
Clearwater (Seeley	76F 149471 00
Lake) Clearwater (Lake	76F 149466 00
Inez) Clearwater (Lake	76F 149467 00
Alva) Clearwater (Rainy	76F 149468 00
<u>Lake)</u> <u>Clearwater Lake</u>	76F 149470 00

Appendix 29 Confederated Salish and Kootenai Tribes - Montana Water Rights Compact FWP Claims co-owned by the CSKT NOT to be finally decreed as part of the Compact:

Bitterroot Basin

<u>Bitterroot River Reach 1</u> (Confluence with the Clark Fork River upstream to the Stevensville Bridge)

76H 151313 00, 76H 151306 00, 76H 151311 00, 76H 151312 00

<u>Bitterroot River Reach 2</u> (Stevensville Bridge up stream to confluence with Sleeping Child Creek)

76H 151316 00, 76H 151309 00, 76H 151310 00, 76H 151305 00

<u>Bitterroot River Reach 3</u> (From the confluence with Sleeping Child Creek upstream to the confluence of E. & West Forks)

76H 151314 00, 76H 151307 00, 76H 151315 00, 76H 151308 00

Flathead Basin

Flathead River-Mainstem

76LJ 147029 00, 76LJ 147030 00, 76LJ 147031 00, 76LJ 147032 00, 76LJ 147033 00, 76LJ 147034 00, 76LJ 147036 00, 76LJ 147037 00, 76LJ 147038 00, 76LJ 147039 00

North Fork Flathead River

76LJ 147018, 76LJ 147019 00, 76LJ 147020 00, 76LJ 147021 00, 76LJ 147022 00, 76LJ 147023 00, 76LJ 147024 00, 76LJ 147025 00, 76LJ 147026 00, 76LJ 147027 00, 76LJ 147028 00, 76LJ 147035 00


As per Division DD of the Consolidated Appropriations Act, 2021, Pub. L. No. 116-260, 134 Stat. 1182, 3008-38 (Montana Water Rights Appropriations Act) at Section 10, the CSKT have waived co-ownerships of the above-listed 22 water rights for the Flathead River-Mainstem and the North Fork Flathead River. These waivers are not an amendment of the Water Rights Compact.

Blackfoot River

Blackfoot River Murphy Rights

76F 98984 00, 76F 98985 00, 76F 98986 00, 76F 98987 00, 76F 98988 00, 76F 98989 00, 76F 149459 00, 76F 149460 00, 76F 149461 00, 76F 149462 00,

76F 149463 00, 76F 149464 00, 76F 149465 00



IN THE WATER COURT OF THE STATE OF MONTANA CONFEDERATED SALISH AND KOOTENAI TRIBES COMPACT

IN THE MATTER OF THE ADJUDICATION)	
OF EXISTING AND RESERVED RIGHTS)	
TO THE USE OF WATER, BOTH SURFACE)	CASE NO. WC-2021-01
AND UNDERGROUND, OF THE)	<u> </u>
CONFEDERATED SALISH AND KOOTENAI)	
TRIBE OF INDIANS OF THE STATE OF)	
MONTANA)	

PRELIMINARY DECREE

THIS MATTER is before the Court on the joint motion of the State of Montana ("State"), the Confederated Salish and Kootenai Tribes ("Tribes"), and the United States of America on behalf of the Tribe ("United States") for the entry of a Preliminary Decree confirming the water rights of the Tribes as recognized in the State of Montana — Confederated Salish and Kootenai Tribes Water Rights Compact of 2015 ("Compact"). The Compact is found at Mont. Code Ann. 85-20-1901. The Montana legislature approved the Compact in 2015; the United States Congress approved the Compact in 2020 and the Tribes ratified the Compact in 2020.

The Court has jurisdiction over this matter and enters this Preliminally Decree pursuant to Mont. Code Ann. 3-7-224, 85-2-231, and 85-2-702(3). Article VII.B.2 of the Compact provides that the Preliminary Decree shall include the entire Compact for purposes of notice and it is attached hereto as Decree Appendix 1. The Compact further provides that the Water Court's review of the Compact is limited to the parts of the Compact that determine the Tribes' water rights and their administration. See Compact, Article VII.B.2 in Decree Appendix 1. The Tribes, the State and the United States have in furtherance of Article VII.B.2 extracted the relevant provisions of Articles III and IV of the Compact that, along with the abstracts of water

rights attached hereto as Decree Appendix 2¹ and Decree Appendix 3², would comprise the Final Decree of the Tribes' water rights. These provisions of Articles III and IV of the Compact are reproduced below in Parts I through IV of this Preliminary Decree. These provisions, along with the abstracts of water rights that are attached hereto as Decree Appendix 2 and Decree Appendix 3 specifically delineate the elements of the rights set forth in Article III of the Compact, that will be reviewed by the Court in this proceeding and that shall constitute the Tribes' water rights in a Final Decree.

Upon hearing the motion, the evidence presented, arguments of counsel, and being otherwise fully advised in the premises, the Court has determined that the motion should be GRANTED and it is hereby ORDERED, ADJUDGED AND PRELIMINARILY DECREED that the water rights quantified in the Compact are as follows:

Part I. <u>Definitions</u>.

Unless otherwise defined herein, capitalized terms used in this Preliminary Decree shall have the meaning set forth in the Compact.

Part II. Holders and Use of the Water Rights of the Tribes.

A. Holders of the Water Rights of the Tribes.

1. The Tribal Water Right shall be held in trust by the United States for the benefit of the Tribes, their members and Allottees.³ The name and mailing address of the holders of these rights are: The United States of America in trust for the Confederated Salish and Kootenai Tribes of Indians, c/o Regional Director, Bureau of Indian Affairs, Pacific Northwest Regional Office, 911 N.E. 11th Avenue, Portland, Oregon, 97232-4169; Tribal

¹ Decree Appendix 2 is comprised of the Compact appendices for the Tribal Water Right.

² Decree Appendix 3 is comprised of the Compact appendices for those Water Rights Arising Under State Law owned by the Tribes in whole or in part that are set forth in Article III.D.4.a.i and III.D.5 of the Compact.

³ This sentence is copied from Article IV.A of the Compact. The other ownership information is this Part II.A is taken from the relevant abstracts of the rights that are included in Decree Appendices 2 and 3.

- Chairman, Confederated Salish and Kootenai Tribes of Indians, P.O. Box 278, Pablo, Montana 59855-0278.
- 2. For those Water Rights Arising Under State Law owned exclusively by the Tribes, the name and mailing address of the holder of the rights is: Tribal Chairman, Confederated Salish and Kootenai Tribes of Indians, P.O. Box 278, Pablo, Montana 59855-0278.
- 3. For those water rights co-owned by the Tribes and the Montana Fish Wildlife and Parks, the name and mailing address of the holders of the rights are: Tribal Chairman, Confederated Salish and Kootenai Tribes of Indians, P.O. Box 278, Pablo, Montana 59855-0278; Montana, State Dept. of Fish Wildlife & Parks, P.O. Box 200701, Helena, Montana 59620-0701.
- 4. For those Water Rights Arising Under State Law co-owned by the Tribes and the United States Fish and Wildlife Service as part of the Tribal Water Right, the name and mailing address of the holders of the rights are: Tribal Chairman, Confederated Salish and Kootenai Tribes of Indians, P.O. Box 278, Pablo, Montana 59855-0278;USA (Department of the Interior Fish & Wildlife Selvice), Denver Federal Center, P.O. Box 25486, MS #60189, Denver, Colorado 80225-0486.

B. Use of the Water Rights of the Tribes.

- 1. Persons Entitled to Use the Water Rights of the Tribes.
 - a. The Tribal Water Right may be used by the Tribes, their Members, Allottees, or their lessees or assigns. FIIP customers who have assessed land within the FIIP who are in compliance with the applicable BIA rules and guidelines are entitled to have delivered an equitable share of the FIIP Water Use Right as

- 2015 PROPOSED DRAFT DECREE [SUBJECT TO REVISION] provided by Article IV.D.2.
- b. The Water Rights Arising Under State Law of the Tribes set forth in Article III of the Compact that are owned exclusively by the Tribes may be used bythe Tribes, or their lessees or assigns.
- c. The Water Rights Arising Under State Law of the Tribes set forth in Article III of the Compact that are co-owned by the Tribes and Montana Fish Wildlife and Parks, or co-owned by the Tribes and the United States Fish and Wildlife Service, may be used by their owners.
- 2. Effect of Non-Use of the Tribal Water Right. Non-use of all or any portion of the Tribal Water Right described in Article III shall not constitute a relinquishment, forfeiture, or abandonment of such right.⁴

Part III. Water Rights of the Tribes.

The following provisions, except where noted in brackets, are as set forth in Article III.A through III.H of the Compact.

- A. Religious and Cultural Uses. The Tribal Water Right described in this [Part] III [of this Decree] includes all traditional, religious, or cultural uses of water by members of the Confederated Salish and Kootenai Tribes within Montana. Individual exercises of traditional, cultural or religious uses are exempt from the Registration process contained in the Law of Administration. [As these uses are non-administrable, these rights do not have abstracts of water right associated with them]
- **B.** Abstracts of Water Right. Abstracts of water right appended to this [Decree] are a substantive element of this [Decree]. [Second and third sentences omitted as unnecessary

⁴ Parts II.B.1.a and B.2 ae copied from Article IV.B.1 and B.2 of the Compact. Parts II.B.1.b-c are based on relevant parts of Article III of the Compact and the associated abstracts.

for this Decree.]

C. Basins 76L and 76 LJ and Flathead Indian Irrigation Project Irrigation Water Diversions from Basins 76F and 76N.

1. Quantification.

a. Flathead Indian Irrigation Project. The Tribes have the right to water that is supplied to the Flathead Indian Irrigation Project to be used for such purposes in such volumes and flow rates and from such sources of supply as identified in abstracts of water right attached hereto as [part of Decree Appendix 2 and Compact] Appendix 5. The FIIP will serve up to, but not more than 135,000 acres. The exercise of this portion of the Tribal Water Right shall be satisfied by meeting the RDA values for each RDA Area described in [Compact] Appendix 3.2 as evaluated pursuant to [Part IV.D.1.e. [of this Decree], and is subject to [Part] IV.D through IV.F [of this Decree].

The priority date for the portion of the Tribal Water Right used by the FIIP is July 16, 1855.

b. Existing Uses by the Tribes, their Members and Allottees.

- i. The Tribal Water Right includes all Existing Uses by the Tribes, their members and Allottees that are not Water Rights Arising Under State Law and are not otherwise specifically quantified in other sections of this [Part] III [of this Decree].
- ii. Water Rights Arising Under State Law held by the Tribes, their Members and Allottees will be satisfied pursuant to their own terms as finally decreed by the Montana Water Court or permitted by the DNRC.

iii. For each Existing Use identified in [Part] III.C.1.b.i [of this Decree] to be

valid and enforceable, the Tribes, or each Tribal member or Allottee

claiming such an Existing Use shall complete the process for the

registration of uses of the Tribal Water Right set forth in the Law of

Administration. Such uses include but are not limited to irrigation, Stock

Water, domestic, commercial, municipal and industrial, as well as those

historically irrigated allotments that are held by individuals in trust by the

United States that are not served by the FIIP that are identified on the map

and table attached to [the Compact] as Appendix 6.

iv. Uses of the Tribal Water Right for which abstracts are appended to

this [Decree], including uses on the FIIP, are exempt from the

registration requirement set forth in [Part] III.C. 1.b.iii [ofthis Decree].

v. The priority date for water uses registered pursuant to [Part] III.C.1.b.iii[of

this Decree] and the Law of Administration is July 16, 1855.

c. Flathead System Compact Wate1: The Tribes have a direct flow water right

from the Flathead River with the following elements:

Source of Water: Flathead River, Flathead Lake, and the South Fork of the

Flathead River up to Hungry Horse Reservoir

Point of Diversion: From Flathead Lake or the Flathead River, either on or

off of the Reservation

Purpose: Any beneficial use

Diversion Volume: 229,383 Acre-feet per year

Depletion Volume: 128,158 Acre-feet per year

Period of Diversion and Depletion: January 1 through December 31

6

- i. [As provided for in the Federal legislation ratifying the Compact and as] part of the Tribal Water Right quantified in [Part] III.C.1.c [of this Decree], the Tribes [have] an allocation of 90,000 Acre-feet per year, as measured at the Hungry Horse Dam, of storage water in Hungry Horse Reservoir.
- ii. This water right shall be used in a manner that ensures impacts associated with the exercise of this water right are such that those impacts are no greater than those identified in model run: Natural Q + 90K of the United States Bureau of Reclamation's Final Flathead Basin Depletions Study (USBR, October 2012), appended [to the Compact] as Appendix 7. In the event that the impacts exceed those identified in model run: Natural Q + 90K of the United States Bureau of Reclamation's Final Flathead Basin Depletions Study, the use of the water right set forth in this [Part] III.C.1.c [of this Decree] shall be reduced in such amounts as are necessary to immediately achieve impacts that are no greater than those identified in model run: Natural Q + 90K of the United States Bureau of Reclamation's Final Flathead Basin Depletions Study.
- iii. The releases of the stored water identified in [Part] III.C.1.c.i [of this Decree] shall be limited in accordance with the "Biological Impact Evaluation and Operational Constraints for a proposed 90,000 Acre-foot withdrawal" (State of Montana, September 14, 2011) appended [to the Compact] as Appendix 8. The Parties upon mutual written agreement, and in conformance with other applicable provisions of law including but not limited to the Endangered Species Act of 1973, 16 U.S.C. 1531, et seq.,

may amend the Biological Impact Evaluation Constraints identified in the September 14, 2011 report. Such amendments are pursuant to, and shall not be deemed a modification or amendment of, [the] Compact.

2015 PROPOSED DRAFT DECREE [SUBJECT TO REVISION]

iv. The exercise of this water right shall conform with the minimum instream flow schedules, as measured at the USGS gaging station on the Flathead River at Columbia Falls (12363000) and the USGS gaging station on the Flathead River at Polson (12372000) as identified in Tables 3 through 6 ofthe United States Bureau of Reclamation's Final Flathead Basin Depletions Study, as well as the minimum flow requirements set forth in Table 5 must also be met downstream at USGS gaging station on the Flathead River at Perma (123887000). The exercise of this water right shall also conform to the ramping rates, as measured below Kerr and Hungry Horse Dams, and identified in Tables 3 through 6 of the United States Bureau of Reclamation's Final Flathead Basin Depletions Study. In the event that the minimum instream flow schedules or ramping rates are not met, the use of the water right set forth in [Part] III.C.1.c [of this Decree] shall be suspended until such time as those minimum instream flow schedules and ramping rates are achieved. The Parties upon mutual written agreement, and in conformance with applicable Endangered Species Act and Federal Energy Regulatory Commission licensing requirements for the three previously identified sites, may amend the limitations for releases from Hungry Horse Reservoir that are required to conform with minimum instream flow and ramping rate schedules at these sites. Such amendments are pursuant to, and shall not be deemed a

- 2015 PROPOSED DRAFT DECREE [SUBJECT TO REVISION] modification or amendment of, [the] Compact.
 - v. The exercise of this water right shall also conform with the Flathead Lake filling criteria identified on page 12 of the United States Bureau of Reclamation's Final Flathead Basin Depletions Study.
 - vi. The Tribes may use any amount of the stored water identified in [Part] III.C.1.c.i [of this Decree] that is not necessary to be released each year pursuant to the provisions of [Parts] III.C.1.c.ii-v [of this Decree], for any beneficial purpose, subject to the terms and conditions of this Compact, including the total diversion and depletion volumes associated with the water right set forth in [Part] III.C.1.c [of this Decree].
 - vii. Use of the 90,000 Acre-feet of water from Hungry Horse Reservoir is subject to the approval of, and any terms and conditions specified by, Congress. [Congress specified that the ownership and priority date of the Water Right for the 90,000 acre-feet per year allocation is held by the United States Bureau of Reclamation. See Division DD of the Consolidated Appropriations Act, 2021, Pub. L. No. 116-260, 134 Stat. 1182, 3008-38 (Montana Water Rights Protection Act) at section 6.]
- viii. The priority date for Flathead System Compact Water is July 16, 1855.
 - ix. Any development by the Tribes of this Flathead System Compact Water

 Right outside the boundaries of the Reservation shall be pursuant to [Part]

 IV.B.3 [of this Decree]. [Subsection x of the Compact was omitted as unnecessary for the Decree.]
 - x. The abstract of water right for this Flathead System Compact Water Right is attached hereto as [Decree Appendix 2 and Compact] Appendix 9.

- d. Instream Flow Rights on Reservation.
 - i. Natural Instream Flows. The Tribes have Instream Flow rights in the quantities and locations identified in the abstracts of water right attached hereto as [part of Decree Appendix 2 and Compact] Appendix 10.
 - ii. FIIP Instream Flows. The Tribes have Instream Flow rights in the quantities and locations identified in the abstracts of water right attached hereto as [part of Decree Appendix 2 and Compact] Appendix 11. The exercise of these rights is subject to [Part] IV.C through IV.F [of this Decree].
 - iii. Other Instream Flows. The Tribes have Instream Flow rights in the quantities and locations identified in the abstracts of water right attached hereto as [part of Decree Appendix 2 and Compact] Appendix 12. The Tribes shall defer the enforcement of each of these rights until an enforceable flow schedule for that right has been established pursuant to the process set forth in the Law of Administration for the development of such enforceable schedules.
 - iv. Interim Instream Flows. Until such time as the Instream Flow water rights set forth in [Part] III.C.1.d.ii [of this Decree] become enforceable pursuant to [Part] IV.C [of this Decree], the Tribes shall be entitled to enforce the interim Instream Flows contained in [Compact] Appendix 13 consistent with the provisions in [Part] IV.C and IV.E [of this Decree]. The Tribes and the United States shall enforce these interim Instream Flows pursuant to Appendix 13 or existing practice as of December 31, 2014, and as described in the protocols in Appendix 14.

v. The priority date for the Instream Flow water rights set forth in this [Part]

III.C.1.d [of this Decree] is time immemorial.

e. Minimum Reservoir Pool Elevations in Flathead Indian Irrigation Project Reservoirs.

- i. The Tribes have the right to water necessary to maintain minimum pool water levels for FIIP reservoirs in the quantities and locations set forth in the table and abstracts of water right appended hereto as [part of Decree Appendix 2 and Compact] Appendix 15. The exercise of this portion of the Tribal Water Right is subject to [Part] IV.C. and E [of this Decree] and superseding federal law allowing for regulation of reservoir elevations.
- **ii.** The Minimum Reservoir Pool Elevations will become enforceable according to the schedule attached [to the Compact] as Appendix 3.4.
- iii. The priority date for the water rights set forth in [Part] III.C.1.e [of this Decree] is July 16, 1855.
- iv. Until such time as the minimum pool water elevations set forth in [Part] III.C.1.e. become enforceable pursuant to [Part] IV.C [of this Decree], the Tribes shall be entitled to enforce those interim reservoir pool elevations identified [Compact] Appendix 13. The Tribes and the United States shall enforce these interim reservoir pool elevations only pursuant to [Compact] Appendix 13 or existing practice asof December 31, 2014, and subject to superseding federal law allowing forregulation of reservoir elevations.
- f. Wetland Water Right. The Tribes have the right to all naturally occurring water necessary to maintain the Wetlands identified in the abstracts of water right attached hereto as [part of Decree Appendix 2 and Compact] Appendix

- 2015 PROPOSED DRAFT DECREE [SUBJECT TO REVISION]
 - 16. The priority date for the Wetlands water rights set forth in [Part] III.C.1.f [of this Decree] is time immemorial.
- g. High Mountain Lakes Water Right. The Tribes have the right to all naturally occurring water necessary to maintain the High Mountain Lakes identified in the abstracts of water right attached hereto as [part of Decree Appendix 2 and Compact] Appendix 17. The priority date for the High Mountain Lakes water rights set forth in [Part] III.C.1.g [of this Decree] is time immemorial.
- h. Flathead Lake. The Tribes have the right to all naturally occurring water necessary to maintain the level of the entirety of Flathead Lake at an elevation of 2883 feet above mean sea level as described in the abstract of water rights attached hereto as [part of Decree Appendix 2 and Compact] Appendix 18. The priority date for the water right set forth in [Part] III.C.1.h [of thisDecree] is time immemorial.
- i. Boulder Creek Hydroelectric Project. The Tribes have the right to water necessary to operate the Boulder Creek Hydroelectric Project as identified in the abstracts of water right attached hereto as [part of Decree Appendix 2 and Compact] Appendix 19. The priority date for the Boulder Creek Hydroelectric Project waterright set forth in [Part] III.C.1.i [of this Decree] is July 16, 1855.
- j. Hellroaring Hydroelect1ic Project. The Tribes have the water right to water necessary to operate the Hellroaring Hydroelectric Project as identified in the abstracts of water right attached hereto as [part of Decree Appendix 2 and Compact] Appendix 20. The priority date for the Hellroaring Hydroelectric

2015 PROPOSED DRAFT DECREE [SUBJECT TO REVISION]

Project water rightset forth in [Part] III.C.1.j [ofthis Decree] is July 16, 1855.

k. Wetlands Appurtenant to Lands Owned by Montana Fish Wildlife and Parks. The Tribes and MFWP have the right to all naturally occurring water necessary to maintain the Wetlands identified in the abstracts of water right attached hereto as [part of Decree Appendix 2 and Compact] Appendix 21.

The priority date for Wetland water rights appurtenant to lands owned by MFWP is time immemorial. [The remainder of the provisions of Compact Article III.C.1.k omitted as unnecessary for this Decree.]

I. Wetlands Appurtenant to Lands Owned by Department of Interior Fish and Wildlife Service. The Tribes and DOI FWS have the right to all naturally occurring water necessary to maintain the Wetlands identified in the abstracts of water right attached as [part of Decree Appendix 2 and Compact]

Appendix 23.

The priority date for Wetland water rights appurtenant to lands owned by DOI FWS is time immemorial [The remainder of the provisions of Compact Article III.C.1.1 omitted as unnecessary for this Decree.]

D. Instream Flow Water Rights Off of the Reservation.

- 1. Mainstem Instream Flow Right in the Kootenai River (Basin 76D). The Tribes have an Instream Flow water right for the mainstem of the Kootenai River for the reach and with the associated flow rates set forth in the abstract of water right attached hereto as [part of Decree Appendix 2 and Compact] Appendix 25. The measurement point for this water right is USGS streamflow gage #12305000 located at Leonia, Idaho.
 - **a.** The priority date for this water right is time immemorial.

- **b.** The period of use of this water right is January 1 to December 31 of each year.
- c. The purpose of this water right is for the maintenance and enhancement of fish habitat to benefit the instream fishery. This right shall not be changed to any other or additional purpose, changed to consumptive use, or transferred to different ownership.
- **d.** The point of diversion and place of use for this water is instream. This water right shall not be exercised in conjunction with any artificial diversion.
- remains in existence and the Army Corps of Engineers' operations of that dam are conducted consistently with the 2008 Federal Columbia River Power System Biological Opinion, and the 2010 updated Biological Opinion, and the 2014 Supplemental Federal Columbia River Power System Biological Opinion, specifically as described in Reasonable and Prudent Alternative Action (RPA) No. 4 (Storage Project Operations), Table No. 1 (Libby Dam), including the Northwest Power and Conservation Council's 2003 mainstem amendments to the Columbia River Basin Fish and Wildlife Program, or any subsequent Biological Opinion(s) governing the same RPAs and Operations.
- f. In the event of changes to the U.S. Army Corps of Engineers' (Corps) responsibilities under the Endangered Species Act of 1973, 16 U.S.C. 1531, et seq. (ESA), such as the delisting of resident and anadromous fish species, that no longer require the Corps to operate Libby Dam pursuant to ESA section 7 biological opinions or other substantive ESA requirements, the United States, acting through the Corps, the Tribes, and the State shall establish written protocols and understandings on meeting and enforcing the Tribes' mainstem

Instream Flow right in the Kootenai River while also ensuring that the Corps' operations of Libby Dam meet all Federal statutory and regulatory requirements and obligations. Provided however, that any such enforcement protocol shall not alter the limitations on Call set forth in [Part] III.D.1.g. [of this Decree]. [The last sentence was omitted as unnecessary for this Decree].

- g. Should the suspension on enforcement set forth in [Part] III.D.1.e [of this Decree] be lifted due to the removal of Libby Dam, this water right may be exercised to make a Call only against junior users whose point of diversion is from the mainstem of the Kootenai River and not its tributaries, the purpose of whose rights is irrigation and whose source of supply is surface water, or against junior users the purpose of whose rights is irrigation, whose source of supply is Groundwater that is connected to the mainstem of the Kootenai River, and whose flow rate is greater than 100 gallons per minute.
- h. Call may be made only when the average daily flow drops below the enforceable level for the previous 24-hour period.
- Instream Flow Water right for the reach of the mainstem of the Swan River with the associated flow rates set forth in the abstract of water right attached hereto as [part of Decree Appendix 2 and Compact] Appendix 26. The measurement point for this water right is USGS streamflow gage #12370000 located immediately below Swan Lake near Big Fork, Montana.
 - **a.** The priority date for this water right is time immemorial.
 - **b.** The period of use of this water right is January 1 to December 31 of each year.
 - c. The purpose of this water right is for the maintenance and enhancement of

- fish habitat to benefit the instream fishery. This right shall not be changed to any other or additional purpose, changed to consumptive use, or transferred to different ownership.
- **d.** The point of diversion and place of use for this water right is instream. This water right shall not be exercised in conjunction with any artificial diversion.
- e. The Tribes, and/or the United States on behalf of the Tribes, shall be entitled to make a Call to enforce this water right only against junior users the purpose of whose rights is irrigation and whose source of supply is surface water, or against junior users the purpose of whose rights is irrigation, whose source of supply is Groundwater connected to surface sources in Basin 76K and whose flow rate is greater than 100 gallons per minute.
- **f.** Call may be made only when the average daily flow drops below the enforceable level for the previous 24-hour period.
- 3. Mainstem Instream Flow Right in the Lower Clark Fork River (Basin 76M and 76N). The Tribes have a 5000 cfs Instream Flow water right for the reach of the mainstem of the Clark Fork River as set forth in the abstract of water right attached hereto as [part of Decree Appendix 2 and Compact] Appendix 27. The measurement point for this water right is USGS streamflow gage #12391950 located immediately below Cabinet Gorge Dam in Idaho.
 - **a.** The priority date for this water right is time immemorial.
 - **b.** The period of use of this water right is January 1 to December 31 of each year.
 - c. The purpose of this water right is for the maintenance and enhancement of fish habitat to benefit the instream fishery. This right shall not be changed to any other or additional purpose, changed to consumptive use, or transferred

- 2015 PROPOSED DRAFT DECREE [SUBJECT TO REVISION] to different ownership.
- **d.** The point of diversion and place of use for this water right is instream. This water right shall not be exercised in conjunction with any artificial diversion.
- e. The Tribes, and/or the United States on behalf of the Tribes, shall be entitled to make a Call to enforce this water right only against junior users whose point of diversion is from the mainstem of the Clark Fork River and not its tributaries, the purpose of whose rights is irrigation and whose source of supply is surface water, or against junior users the purpose of whose rights is irrigation, whose source of supply is Groundwater connected to the mainstem of the Clark Fork River and whose flow rate is greater than 100 gallons per minute.
- **f.** Call may be made only when the average daily flow drops below the enforceable level for the previous 24-hour period.
- g. For so long as the Cabinet Gorge and Noxon Dams remain in existence, the enforceable level of this right is a flow rate equal to the lesser of 5000 cfs or the minimum flow level established by the FERC as a condition on the license for the Cabinet Gorge and Noxon Dams as that license condition may be modified over time.

4. Co-ownership of Instream and Public Recreation Water Rights Held by MFWP.

a. Upon the Effective Date, the Tribes shall be added as a co-owner with MFWP of the Water Rights Arising Under State Law held by MFWP for Instream Flow and recreation purposes that are identified on the tables attached [to the Compact] as Appendix 28 and Appendix 29. Nothing in this co-ownership changes any of the other elements of these Water Rights Arising Under State

Law, including their priority dates or flow rates.

- i. The Water Rights Arising Under State Law identified in Appendix 28 [to the Compact and the abstracts of which are attached hereto as Decree Appendix 3] shall be included as part of the proposed decree to be filed with the Montana Water Court pursuant to Article VII.B.1 [of the Compact].
- ii. The Water Rights Arising Under State Law identified in Appendix 29
 [to the Compact] shall proceed through the Montana general stream
 adjudication as though they were not included in this Compact. [Two
 sentences omitted as unnecessary for this Decree.]
- **b.** [Omitted as unnecessary for this Decree]
- Co-ownership of Water Right Number 76M 94404-00 (Milltown Dam) in Basin
 76G (Upper Clark Fork).
 - a. Upon the date the ratification of this Compact by the Montana legislature becomes effective under State law, Water Right Arising Under State Law number 76M 94404-00 is changed as follows: the right is split into two separate active and enforceable Water Rights Arising Under State Law, 76M 94404-01 and 76M 94404-02, and the original water right elements shall be changed to support the maintenance and enhancement of fish habitat and shall take the form of two enforceable hydrographs. The elements of the changed and split water right are set forth in the two water rights abstracts attached hereto as [part of Decree Appendix 3 and Compact] Appendix 30. The measurement point for 76M 94404-01 is the USGS gage #12334550 at Turah, Montana, and the measurement point for 76M 94404-02 is the USGS gage

2015 PROPOSED DRAFT DECREE [SUBJECT TO REVISION] #1234000 at Bonner, Montana.

- i. The period of use of these water rights is January 1 to December 31 of each year.
- ii. The point of diversion and place of use for these water rights is instream
- **iii.** These water rights shall not be exercised in conjunction with any artificial diversion.
- iv. MFWP, and the Tribes after they become co-owners, and subject to the limitation on enforcement set forth in [Part III.D.5.c, of this Decree] shall be entitled to make a Call to enforce these water rights only against junior users the purpose of whose rights is irrigation and whose source of supply is surface water, or against junior users the purpose of whose rights is irrigation, whose source of supply is Groundwater and whose flow rate is greater than 100 gallons per minute.
- v. The enforceable levels of these water rights are identified in the table attached hereto as [part of Decree Appendix 3 and Compact] Appendix 31. The minimum enforceable level of this right is 700 cfs at the location of USGS gage #1234000 at Bonner, and 500 cfs at the location of USGS gage #12334550 at Turah.
- vi. Call may be initiated on the day following a five-consecutive-day-period where four out of five average daily river flows fall below their respective daily enforceable hydrograph values; Call may persist until such time as two average daily flows of the previous five-consecutive-day-period are in excess of their respective enforceable hydrograph's values.

- b. Upon the Effective Date, the Tribes shall be a co-owner with MFWP of these water rights. As co-owners, the Tribes and MFWP shall meet and confer on a biennial basis, or on such other timeframe as the Tribes and MFWP may mutually agree to, regarding the exercise of these rights, with a goal of establishing a joint plan for the exercise of these rights. The establishment of such a plan is pursuant to, and shall not be deemed an amendment of, this Compact. Notwithstanding this planning process, the Tribes and MFWP each retains the unilateral right to exercise these water rights as each deems appropriate, but neither the Tribes nor MFWP has any affirmative duty to take any particular action in regard to the exercise of this right.
- c. The ability to enforce these rights shall be suspended for a period of 10 years from the date the ratification of [the] Compact by the Montana legislature becomes effective under State law. During and after this period, the Tribes and MFWP shall engage with other stakeholders in the Upper Clark Fork Basin on water management subjects including, but not limited to, drought planning and the exercise of this water right in conjunction with the other water rights in the Basin.
- d. For any analysis of the legal availability of water in the Upper Clark Fork

 Basin, these rights shall be considered to have a combined year-round flow
 rate of 2000 cfs as measured at the location of USGS gauge #12340500

 below the confluence of the Blackfoot and Clark Fork Rivers.
- e. No owner of these water rights, acting independently or jointly, shall be entitled to lease, sell or change the purpose of these water rights.

- f. The Water Rights Arising Under State Law identified in [Part III.D.5 of this Decree] shall be finally decreed as part of the decree of this Compact that will be proposed to the Montana Water Court pursuant to Article VII.B [of the Compact].
- 6. Contract Rights to Stored Water Held by MFWP in Basin 76H (Bitterroot).

 [Omitted as unnecessary for this Decree.]
- 7. Instream Flow Right on the North Fork of Placid Creek (Basin 76 F). The Tribes have the Instream Flow water right for the upper reach of the North Fork of Placid Creek with the associated flow rates set forth in the abstract of water right attached hereto as [part of Decree Appendix 2 and Compact] Appendix 35. The measurement point for this water right shall be within the main channel of the North Fork of Placid Creek, below the North Fork Placid Creek FIIP Diversion as located within the SE¼ of the NW¼ of the SE¼ of Section 29 in Township 17 North Range 16 West.
 - **a.** The priority date for this water right is time immemorial.
 - **b.** The period of use of this water right is January 1 to December 31 of each year.
 - c. The purpose of this water right is for the maintenance and enhancement of fish habitat to benefit the instream fishery. This right shall not be changed to any other or additional purpose, changed to consumptive use, or transferred to different ownership.
 - **d.** The point of diversion and place of use for this water right is instream. This water right shall not be exercised in conjunction with any artificial diversion.
 - e. The Tribes, and/or the United States on behalf of the Tribes, shall be entitled to make a Call to enforce this water right only against junior users the purpose of whose rights is irrigation and whose source of supply is surface water of

- Placid Creek, or against junior users the purpose of whose rights is irrigation, whose source of supply is Groundwater connected to Placid Creek and whose flow rate is greater than 100 gallons per minute.
- **f.** Call may be made only when the average daily flow drops below the enforceable level for the previous 24-hour period.
- 8. Instream Flow Rights on Kootenai River Tributaries (Basin 76D). The Tribes have Instream Flow water rights for the reaches of the Kootenai River tributaries Big Creek, Boulder Creek, Steep Creek and Sutton Creek, with the associated flow rates set forth in the abstracts of water right attached hereto as [part of Decree Appendix 2 and Compact] Appendix 36.
 - **a.** The priority date for this water right is time immemorial.
 - **b.** The period of use of this water right is January 1 to December 31 of each year.
 - c. The purpose of this water right is for the maintenance and enhancement of fish habitat to benefit the instream fishery. This right shall not be changed to any other or additional purpose, changed to consumptive use, or transferred to different ownership.
 - **d.** The point of diversion and place of use for this water right is instream. This water right shall not be exercised in conjunction with any artificial diversion.
 - e. Water rights held by the United States Forest Service pursuant to the United States Forest Service-Montana Water Rights Compact 85-20-1401, MCA shall not be subject to Call by the Tribes and/or the United States on behalf of the Tribes.
 - f. The recognition of the Instream Flow water rights in this [Part] III.D.8 [of this Decree] does not confer on the Tribes any authority over the management of

National Forest System lands within Basin 76D, or any claim to ownership or other rights in that land. With the exception of future diversionary uses by the United States on National Forest System lands in excess of the Forest Service's existing or future reserved rights identified in [Part] III.D.8.e [of this Decree] above, the Tribes hold the United States harmless for delivery of water or maintenance of flows to meet this instream flow right in Basin 76D.

- E. Period of Use. The period of use of the Tribal Water Right set forth in [Part] III [of this Decree] shall be January 1 to December 31 of each year, provided however, that any portion of that water right that is dedicated to seasonal use, including irrigation use, shall have a period of use as set forth in the abstracts attached [to the Compact] as Appendix 5 or as set forth in the registration of such right pursuant to the Law of Administration, as applicable. [The period of use of any Water Right Arising Under State Law owned exclusively by the Tribes or by the Tribes jointly with Montana Fish Wildlife and Parks or with the United States Fish and Wildlife Service shall be the period identified on the abstract of water right for that particular right as set forth in Appendix 3 of this Decree.]
- F. Points and Means of Diversion. The points and means of diversion for use of the Tribal Water Right [or any Water Right Arising Under State Law owned exclusively by the Tribes or by the Tribes jointly with Montana Fish Wildlife and Parks or with the United States Fish and Wildlife Service] set forth in this [Part] III [of this Decree] are as set forth in the abstracts of water rights attached to this [Decree as part of either Decree Appendix 2 or Decree Appendix 3] or as may be provided for under the Law of Administration.

G. Call Protection.

1. **Non-Irrigators.** The Tribes, on behalf of themselves and the users of any portion of the Tribal Water Right set forth in this [Decree], and the United States agree to

2015 PROPOSED DRAFT DECREE [SUBJECT TO REVISION] relinquish their right to exercise the Tribal Water Right to make a Call against any Water Right Arising Under State Law whose purpose(s) do(es) not include irrigation.

2. Groundwater Irrigators with Flow Rates Less Than 100 Gallons Per Minute.

The Tribes, on behalf of themselves and the users of any portion of the Tribal Water Right set forth in this [Decree] and the United States agree to relinquish their right to exercise the Tribal Water Right to make a Call against any Water Right Arising Under State Law whose purpose is irrigation and whose source of supply is Groundwater and whose flow rate is less than or equal to 100 gallons per minute.

3. Irrigators Within the FIIP Influence Area.

- a. The Tribes, the United States, and the Project Operator agree to relinquish their right to exercise the Tribal Water Right to make a Call against that portion of any Water Right Arising Under State Law identified in [Part] III.G.3.b [of this Decree] that is equal to the quantity of water established as the annual FIIP quota for the current irrigation season, or an equivalent farm delivery amount within the FIIP as implemented by the Project Operator within the applicable RDA Area, or the quantity allowed under a claim decreed by the Montana Water Court or water right granted by the DNRC (an Alternate Value), whichever is less, whose owner enters into a consensual agreement as described in this [Part] III.G.3 [of this Decree].
- b. Water Rights Arising Under State Law whose owners are eligible to enter into consensual agreements as described in this [Part] III.G.3 [of this Decree] are those rights:
 - i. whose purpose is irrigation;
 - ii. whose point(s) of diversion or place(s) of use are within the FIIP Influence

Area; and

- iii. whose source of supply is surface water; or
- iv. whose source of supply is Groundwater and whose flow rate is greater than 100 gallons per minute.
- c. The Tribes, the United States, and the Project Operator, agree to enter into the consensual agreement described in this [Part] III.G.3 [of this Decree] with every owner of a Water Right Arising Under State Law described in [Part] III.G.3.b [of this Decree] who wishes to enter into such an agreement. The following conditions shall apply to any such consensual agreement:
 - i. the owner of a Water Right Arising Under State Law that meets the criteria described in [Part] III.G.3.b [of this Decree] shall measure all diversions, report the measured amount of those diversions to the Project Operator, agree to divert no more water each year than the lesser of the quantity established as the annual FIIP quota or an Alternate Value, and shall not expand water use beyond the terms of the agreement;
 - ii. the owner of a Water Right Arising Under State Law does not acquire any entitlement to any delivery or diversion of water from the FIIP, whether the water is stored or run of the river, by entering into a consensual agreement as described in this [Part] III.G.3 [of this Decree];
 - iii. irrigation use pursuant to any Water Right Arising Under State Law whose owner enters into a consensual agreement as set forth in this [Part] III.G.3 [ofthis Decree] shall be limited to the irrigation season identified annually by the FIIP and to such period of use limitation as may apply to FHP irrigators;

- iv. the method and frequency of measurement of the diversion must be described and occur at a reasonable level of accuracy and frequency to demonstrate that the diversion does not exceed the lesser of the annual FIIP quota for a given irrigation season or an Alternate Value, and;
- v. the agreement is permanent and is binding on the heirs and assigns of the owner of each Water Right Arising Under State Law who enters into such agreement
- d. The entering into a consensual agreement as set forth in this [Part] III.G.3 [of this Decree] does not relieve the owner of any claim to a Water Right Arising Under State Law that is at issue in the Montana general stream adjudication from the obligation of prosecuting that water right claim through the Montana General Stream Adjudication.
- e. If a consensual agreement is entered into among the Tribes, United States, the Project Operator and the owner of a Water Right Arising Under State Law described in this [Part] III.G.3.b [of this Decree] prior to the issuance of the final decree for Water Court Basin 76L and 76 LJ, as applicable, that agreement shall terminate as a matter of law if the claimed Water Right is terminated as a result of proceedings conducted in the Montana general stream adjudication.
- f. If a consensual agreement is entered into among the Tribes, the United States, the Project Operator, and the owner of a Water Right Arising Under State Law described in this [Part] III.G.3.b [of this Decree] prior to the issuance of the final decree for Water Court Basin 76L and 76 LJ, as applicable, and such owner has a claim in the Montana general stream adjudication that is ultimately decreed a quantity of water for that claim less than the quantity

- 2015 PROPOSED DRAFT DECREE [SUBJECT TO REVISION]
 established in the agreement, the consensual agreement shall protect only the lesser amount of water.
- g. If the owner of a Water Right Arising Under State Law described in this [Part] III.G.3.b [of this Decree] ceases to use that portion of that water right in excess of the lesser of the annual FIIP quota for a given irrigation season, or an Alternate Value, pursuant to a consensual agreement as set forth in [Part] III.G.3 [of this Decree]:
 - i. that nonuse does not represent an intent by the owner of that water right to wholly or partially abandon that water right or to not comply with the terms and conditions of that right; and
 - ii. the period of nonuse may not create or may not be added to any previous period of nonuse to create a presumption of abandonment.
- h. Any use of a Water Right Arising Under State Law subject to a consensual agreement described in this [Part] III.G.3 [of this Decree] exceeding the volume of water specified in the consensual agreement shall be subject to Call by the Tribes, the United States, or the Project Operator for that amount ofwater in excess of the terms of the consensual agreement.
- i. A Person who has both an entitlement to the delively of water from the FIIP and a Water Right Arising Under State Law to serve the same acreage may only protect from Call, by entering into a consensual agreement pursuant to this [Part] III.G.3 [of this Decree], a total quantity of water equal to the lesser of the annual FIIP quota for a given irrigation season, or an Alternate Value, for each acre served, irrespective of whether the water applied to each acre is pursuant to that Person's FIIP delivery right or that Person's Water Right

2015 PROPOSED DRAFT DECREE [SUBJECT TO REVISION] Arising Under State Law.

- 4. Water Rights Upstream of the Reservation (Basins 761, 76J, and 76LJ). The Tribes, on behalf of themselves and the users of any portion of the Tribal Water Rightset forth in this [Decree], and the United States agree to relinquish their right to exercise the Tribal Water Right to make a Call against any water right located upstream of the Flathead Reservation in Basins 761, 76J, and 76LJ, except for those Water Rights Arising Under State Law:
 - **a.** whose purpose is irrigation and whose source of supply is surface water, and whose point of diversion is:
 - i. the mainstem of the Flathead River, including Flathead Lake;
 - ii. the North Fork of the Flathead River;
 - iii. the Middle Fork of the Flathead River; or
 - iv. the South Fork of the Flathead River.
 - **b.** Whose purpose is irrigation, whose source of supply is Groundwater connected to one of the sources identified in [Part] III.G.4.a [of this Decree], and whose flow rate is greater than 100 gallons per minute.
 - c. The Tribes and the United States agree that the Tribal Water Right recognized in the [Decree] may not be exercised to make Call against any Water Right Arising Under State Law upstream of the Flathead Reservation and located on a tributary to the Flathead River not identified in [Part] III.G.4.a [of this Decree].
- 5. Water Rights on the Little Bitterroot Rivet · Outside the Reservation (Basin 76L).

 The Tribes, on behalf of themselves and the users of any portion of the Tribal Water Right set forth in this [Decree], and the United States agree to relinquish their right to

- exercise the Tribal Water Right to make a Call against any Water Right Arising Under State Law whose point of diversion is outside the Flathead Reservation and whose source of supply is the Little Bitterroot River or its tributaries.
- 6. Any Water Right Arising Under State Law the purpose of which is irrigation and that is susceptible to Call by the Tribes pursuant to [Part] III.D.1.g, III.D.2.e, III.D.3.e, III.D.5.a.iv, III.D.7.e, III.G.4.a, or III.G.4.b [of this Decree] whose purpose is changed after the Effective Date to something other than irrigation shall remain susceptible to Call pursuant to the terms and conditions of this [Decree] as though the purpose of the Water Right Arising Under State Law was still irrigation.
- H. Water Rights Arising Under State Law Appurtenant to Lands Acquired by the Tribes. For lands acquired by the Tribes within the Reservation, the Tribes have the right to any Water Right Arising Under State Law acquired as an appurtenance to the land. Starting upon the Effective Date of the Compact, the Tribes may file a Trust Transfer form with the Board for any lands acquired by the Tribes with appurtenant Water Rights Arising Under State Law that have been taken into trust by the United States on behalf of the Tribes, as provided in the Law of Administration and the water right appurtenant to the land shall be transferred to the Tribal Water Right quantified in this [Decree] with a priority date of July 16, 1855, provided that the Tribes shall continue to use the acquired water right as historically used or may change the use of the acquired water right pursuant to the provisions for change of use set forth in [Part] IV.[A of this Decree] and the Law of Administration. [The last sentence was omitted as unnecessary for this Decree.]

Part IV. Conditions on Changes and New Development of the Tribal Water Right.⁵

A. Change in Use of the Tribal Water Right.

Any user of a portion of the Tribal Water Right who proposes a change of such use must seek authorization to change the use of that portion of the right. Such applications for authorization to change a use shall be heard and decided by the [Water Management] Board pursuant to Article IV.I.4.b of the Compact and the Law of Administration, provided that the [WaterManagement] Board may not consider any change application of Flathead System Compact Water unless the applicant has secured the written consent of the Tribal Council to apply for a Change in Use authorization.

B. New Development of the Tribal Water Right.

- 1. The Tribes, or any Person with authorization from the Tribes, may develop a new use of the Tribal Water Right on the Reservation after the Effective Date. Such development may only proceed upon the issuance of an Appropriation Right for the New Development by the [Water Management] Board pursuant to Article IV.I.4.a[of the Compact] and the Law of Administration.
- 2. The Tribes, or any Person with authorization from the Tribes, may develop a new use of the Flathead System Compact Water Right set forth in [Part] III.C.1.c [of this Decree] off the Reservation after the Effective Date, but only after complying with the provisions of [Part] IV.B.3 [of this Decree].
- 3. Any new development by the Tribes of a portion of the Tribes' Flathead System Compact Water Right off the Reservation shall be treated as a change in use. The DNRC shall process each change application pursuant to the provisions of 85-2-302,307-310 and 314, MCA. Prior to developing Flathead System Compact Water for beneficial use off the

⁵ Provisions IV.A and B are copied, exactly where noted in brackets, from Articles IV.B.4 and 5 of the Compact.

- Reservation, the Tribes must comply with the provisions of subsections (1)-(3) and (8)-(17) of 85-2-402, MCA, as those provisions read on December 31, 2014;
- 4. In the event that, after the Effective Date, the Montana legislature substantively amends or repeals any of the sections identified in [Part] IV.B.3 [of this Decree], the Tribes and the DNRC shall meet no later than 60 days after the effective date of the State legislative action amending or repealing to determine if they can agree whether the provisions of State law set forth in [Part] IV.B.3 [of this Decree] or the new provisions of State law shall govern the process for off-Reservation development of new uses of the Flathead System Compact Water Right set forth in [Part] III.C.1.c [of this Decree]. In the event that the Tribes and the DNRC are unable to agree, the provisions of State law identified in [Part] IV.B.3 [of this Decree] shall remain in effect. Any modification to the provisions of [Part] IV.B.3 [of this Decree] agreed to by the Tribes and the DNRC in response to future State legislative action shall be pursuant to and not amodification or amendment to [the] Compact.
- 5. If the Tribes' use of Flathead System Compact Water off the Reservation involves diversion works or facilities for the transport of water located off the Reservation, the Tribes shall apply for and obtain all permits, certificates, variances and other authorizations required by State laws regulating, conditioning or permitting the siting, construction, operation, alteration or use of any equipment, device, facility or associated facility proposed to use or transport water, prior to exercising a use of the Flathead System Compact Water Right off the Reservation.
- C. Exercise of Certain Portions of the Tribal Water Right Related to the FIIP.
 - 1. Priority for the Exercise of the FIIP Instream Flow and FIIP Water Use Rights.

 Once the water rights described in [Part] III.C [of this Decree] become enforceable,

the following relative priorities among those rights shall apply:

- a. Minimum Enforceable Instream Flows.
- **b.** Minimum Reservoir Pool Elevations.
- **c.** River Diversion Allowances.
- **d.** Target Instream Flows.
- 2. Reallocated Water in excess of Target Instream Flows will be split as equally as hydrologically practicable between the Instream Flow water rights set forth in [Part] III.C.1.d.ii and the FIIP Water Use Right set forth in [Part] III.C.1.a [of this Decree].
- 3. MEF and TIF implementation and schedule. Exercise of FIIP Instream Flow Rights set forth in [Part] III.C.1.d.ii [of this Decree] shall be accomplished through the implementation and enforcement of MEFs and TIFs and is subject to the Shared Shortage and Adaptive Management provisions set forth in [Part] IV.E and F [of thisDecree] and Appendix 3.5 [to the Compact].
 - **a.** MEFs and TIFs shall be enforceable at the values set forth in Appendix 3.1 [to the Compact].
 - **b.** Implementation and enforceability of MEFs and TIFs.
 - i. Incremental implementation of Operational Improvements will result in additional FIIP Instream Flow.
 - ii. MEFs and TIFs shall be enforceable following the completion of Operational Improvements according to the schedule attached [to the Compact] as Appendix 3.4.
 - iii. Reallocated Water from Rehabilitation and Betterment Projects shall be used to incrementally achieve FIIP Instream Flows set forth in [Part]III.C.1.d.ii [of this Decree].

- iv. If the schedule attached [to the Compact] as Appendix 3.4 cannot be met due to lack of available funding or other circumstances outside of the control of the Parties or Project Operator, the Parties may agree to adjust the schedule as necessary to allow for timely implementation of MEFs and TIFs. [last sentence omitted as unnecessary for this Decree].
- v. If the Project Operator fails to implement the schedule attached [to the Compact] as Appendix 3.4 due to acts, errors, or omissions of the Project Operator, MEFs and TIFs will be enforceable as though the schedule had been implemented.
- c. Until an MEF has become enforceable, the interim Instream Flow, where applicable, for that location shall be the enforceable Instream Flow. Where the Instream Flow has been incrementally increased above the interim Instream Flow level as a result of the partial completion of actions listed in the Implementation Schedule attached [to the Compact] as Appendix 3.4, the incrementally achieved level may be maintained until the MEF is achieved.
- **d.** Until a Minimum Reservoir Pool Elevation has become enforceable, the interim reservoir pool elevation, where applicable, for that location shall be enforced.
- e. TIFs shall be determined seasonally according to [Compact] Appendix 3.5, and will vary between the wet and normal year levels attached [to the Compact] as Appendix 3.1.
- 4. Minimum Reservoir Pool Elevations. Minimum Reservoir Pool Elevations attached as Appendix 3.1 [to the Compact] shall be enforceable according to the schedule specified in Appendix 3.4 [to the Compact]. Enforceability of Minimum Reservoir Pool Elevations is subject to [Part] IV.E [ofthis Decree], Appendix 3.5 [to the Compact], and superseding Federal law allowing for regulation of reservoir elevations.

D. Exercise of the FIIP Water Use Right.

1. FIIP Water Use Right.

- a. The FIIP Water Use Right shall be satisfied by meeting the RDA values for each RDA Area attached [to the Compact] as Appendix 3.2 and as evaluated pursuant to [part] IV.D.1.e [ofthis Decree].
- RDAs shall be enforceable according to the schedule attached [to the Compact] as Appendix 3.4, subject to evaluation pursuant to [Part] IV.D.1.e [ofthis Decree].
- c. Headworks diversion amounts shall be progressively adjusted to achieve the RDAs as Operational Improvements are completed pursuant to Appendix 3.4 [to the Compact].
- d. Once RDAs are achieved through completion of Operational Improvements, headworks diversion amounts shall be progressively adjusted as Rehabilitation and Betterment is completed pursuant to Appendix 3.6 [to the Compact]. The enforceable RDA for the location in which a particular Rehabilitation and Betterment project has been completed is the amount defined in [Compact] Appendix 3.2, reduced by the volume of Reallocated Water made available by that Rehabilitation and Betterment project. The amount actually diverted may be adjusted pursuant to the evaluation process described in [Part] IV.D.1.e [of this Decree].
- e. RDA values shall be evaluated to ensure their adequacy to meet Historic Farm Deliveries. Initial evaluation of RDAs shall occur once the Parties and Project Operator have completed all Operational Improvements in a given RDA Area according to the schedule attached [to the Compact] as Appendix 3.4.

Evaluation of RDAs will continue as part of the responsibilities of the CITT described in [Compact] Appendix 3.5 as follows:

- The Project Operator must measure and record farm turnout deliveries within a given RDA Area.
- ii. If the aggregate measured deliveries to farm turnouts do not meet

 Historic Farm Deliveries for a given RDA Area, actual diversions shall

 be adjusted to assure that Historic Farm Deliveries are met for wet,

 normal and dry water years. If water in excess of the RDA is needed to

 meet Historic Farm Deliveries, it will be provided through an increase of

 the Flathead River pumping plant diversion allowed by the Flathead

 Pumping Station RDA attached [to the Compact] as Appendix 3.2. If

 the aggregate measured deliveries to farm turnouts exceed Historic Farm

 Deliveries within an RDA Area, the actual diversions shall be reduced

 accordingly.
- iii. Any adjustment of actual diversions pursuant to this section shall not result in decrease of the MEFs, TIFs, or Minimum Reservoir Pool Elevations.
- f. RDAs are quantified for wet, normal, and dry Natural Flow years, attached [to the Compact] as Appendix 3.2, and shall be set each year according to the process specified in Appendix 3.5 [to the Compact].
- 2. FIIP Delivery Entitlement Statement. Assessed land within the FIIP is entitled to have water delivered by the Project Operator if the FIIP customer is in compliance with the applicable BIA rules and guidelines for FIIP. Beginning on the Effective Date, an owner of assessed land within the FIIP may request of the Project Operator adelivery

entitlement statement, which must be tendered within 90 days of the request or denied for cause. Beginning on the date one year after the Effective Date, the delivery entitlement statement must be tendered or denied within 30 days. The delivery entitlement runs with the land and is valid so long as the land remains assessed and the FIIP customer is in compliance with the applicable BIA rules and guidelines for FIIP.

E. Shared Shortages Provision.

- In the event that water supplies are inadequate to simultaneously satisfy an enforceable Instream Flow water right and a corresponding RDA, the provisions of [Part] IV.E [of this Decree] govern the exercise of the water rights set forth in [Parts] III.C.1.a and III.C.1.d.ii and iv [of this Decree] at that location. The CITT shall determine when Shared Shortages conditions begin and end as specified in Appendix 3.5 [to the Compact].
- 2. For purposes of [Part] IV.E [of this Decree], once MEFs and RDAs have become enforceable, they shall be maintained at the levels set forth in [Compact] Appendices 3.1 and 3.2, as adjusted pursuant to [Part] IV.D.1.e [of this Decree]. Prior to enforceability of the MEF and RDA levels attached hereto as [Compact] Appendices 3.1 and 3.2, Instream Flows will be maintained as provided by [Part] IV.C.3.c [of this Decree] and RDAs will be maintained as provided by [Parts] IV.D.1.b and c [of this Decree].
- 3. Subject to the priority system set forth in [Part] IV.C.1 [of this Decree], RDAs shall be maintained by implementing the following measures in the order of priority set forth below:
 - Available Natural Flow or regulated streamflow shall be diverted by the
 Project Operator to satisfy RDAs.
 - **b.** If the application of [Part] IV.E.3.a [of this Decree] does not satisfy RDAs,

- 2015 PROPOSED DRAFT DECREE [SUBJECT TO REVISION]

 Flathead River pumping plant diversions shall be increased as allowed by the Flathead Pumping Station RDA attached [to the Compact] as Appendix 3.2.
- c. If the application of [Parts] IV.E.3.a and b [of this Decree] does not satisfy RDAs, FIIP reservoirs may be reduced below the Minimum Reservoir Pool Elevations specified in [Compact] Appendix 3.1 to supply RDAs, subject to [Part] IV.E.5 [of this Decree].
- d. If the application of [Parts] IV.E.3.a through c [of this Decree] does not satisfy RDAs, the Tribes shall make available for short-term lease Flathead System Compact Water for use within the FIIP as provided by Article IV.B.6.c.ii [of the Compact].
- **4.** Within the Basin 76LJ portion of the Little Bitterroot Valley, RDAs shall be maintained by sequentially applying the procedures in [Parts] IV.E.3.a through c [of this Decree], where applicable.
- 5. As set forth in [Part] IV.E.3.c [of this Decree], FIIP reservoirs may be reduced below the Minimum Reservoir Pool Elevations set forth in [Part] III.C.1.e [of this Decree] to support RDAs as follows:
 - **a.** FIIP reservoirs may be reduced pursuant to this section for no more than four consecutive years.
 - **b.** [Part] IV.E.3.c [of this Decree] does not apply to Mission Reservoir.
 - c. FIIP reservoirs may not be reduced below the interim reservoir pool elevations set forth in [Part] III.C.1.e.iv [of this Decree] and attached [to the Compact] as Appendix 13.
 - **d.** RDAs may be met from carryover reservoir storage, at the discretion of the Project Operator.

F. Requirement to Implement Adaptive Management and Water Measurement.

- The Parties agree that Adaptive Management and a comprehensive water measurement program, as described in [Compact] Appendix 3.5, are essential to the successful implementation of this Compact.
- 2. The Parties, upon mutual written agreement, and in conformance with the Compact and other applicable provisions of law, may amend [Compact] Appendix 3.5. Such modifications are pursuant to, and shall not be deemed an amendment of, this [Decree].


V. Relationship with Compact and Other Water Rights Claims.

This Decree is based upon the Compact. The water rights of the Tribes confirmed in this Decree are subject to all conditions upon use and administration set forth in the Compact. The water rights of the Tribes confirmed in this Decree are in full and final satisfaction of and are intended to be in replacement of and substitution for all claims to water or the use of water by the Tribes, Tribal members, and Allottees and the United States on behalf of the Tribes, Tribal members, and Allottees except for any Appropriation Rights or Water Rights Arising Under State Law held by the Tribes, their members, or Allottees. Upon entry of this Decree and the occurrence of the other events described in Compact Article VII.D.2, the Tribes and United States shall waive and dismiss all such claims as provided by Compact Article VII.C and D. Nothing in this Decree is intended to modify, alter, or amend the terms and provisions of the Compact.

VI. Jurisdiction of Court.

Nothing in this Decree or the Compact shall expand the subject matter jurisdiction of the Water Court of the State of Montana.

RESPECTFULLY SUBMITTED for appr	oval thisday of		
, 201_, by:			
THE UNITED STATE OF AMERICA	THE CONFEDERATED SALISH AND KOOTENAI TRIBES OF MONTANA		
By: [FILL IN NAME] United States Dept. of Justice Environment & Natural Resources Div.Indian Resources Section 999 18th Street South Te1rnce #370 Denver, CO 80202 [FILL IN NAME] United States Attorney District of Montana	By: [FILL IN NAME] Chief Legal Counsel Legal Department PO Box 278 Pablo, MT 59855		
THE STATE OF MONTANA			
By: [FILL IN NAME] Assistant Attorney General State of Montana Justice Building 215 North Sanders Helena, MT 59620-1401			
APPROVED thisday of			
	CHIEF WATER JUDGE		



Compact App. 38 Page #	Decree Part	Compact Article	Proposed Correction
1	Preamble	N/A	Filled in citation and dates that the Compact was approved in several blank spaces at the end of the first paragraph.
2	Preamble	N/A	The cross-reference to "Parts I through <i>III</i> " of the Decree should be to "Parts I through <u>IV</u> " and that has been corrected in order to include the relevant parts of Article IV of the Compact regarding administration that are in the Decree.
4	III.A.	III.A.	A comma was omitted after "traditional" from the phrase in the second sentence in the Decree, "exercises of traditional cultural or religious uses are exempt", and that has been corrected.
5	III.C.1.a.	III.C.1.a.	In the last sentence of the first paragraph of this provision, over a line of text in the Compact was inadvertently omitted from the Decree, and that has been corrected.
5	III.C.1.b.i.	III.C.1.b.i.	In the Compact, the first letter of the words "existing uses" is capitalized, and as such the term has a defined meaning; therefore these two words have been corrected in the Decree.
6	III.C.1.b.iii.	III.C.1.b.iii.	In the Compact, the first letter of the words "existing use" is capitalized, and therefore these two words have been corrected in the Decree on the first and third lines of this provision.
6	III.C.1.c.	III.C.1.c.	"Flathead Lake, and the South Fork of the Flathead River up to Hungry Horse Reservoir" are sources of water for this right in the Compact but were not included in the Decree, and therefore the omission has been corrected in the Decree.

9	III.C.1.c.ix.	III.C.1.c.ix.	At the end of the sentence, the citation to "IV.B. [3 of this Decree]" should be "IV.B.3 [of this Decree]". The bracket has been moved two spaces to the right, and placed immediately next to "[of". This corrects the citation in the Decree.
9	III.C.1.c.x.	III.C.1.c.x.	Subsection III.C.1.c.x was properly omitted from the Decree but the convention was not followed to identify that omission. So, the convention is followed and the omission is now identified. With the omission of subpart x, subpart xi was renumbered as subpart x.
10	III.C.1.d.ii.	III.C.1.d.ii.	In the last sentence, the Compact makes the rights of this provision subject to "Articles IV.C to IV.F", rather than just "IV.C" as found in the Decree, and therefore that cross-reference has been corrected in the Decree.
10-11	III.C.1.d.iv.	III.C.1.d.iv.	Several sentences in the Decree, not found in the Compact, have been eliminated, and the Compact text has been inserted.
11	III.C.1.e.i.	III.C.1.e.i.	The convention employed in the Decree, to insert the term "[of this Decree]" when making a cross reference, has been added here. This addition corrects the record regarding the location of the applicable provision (Compact or Decree).
11	III.C.1.e.ii.	III.C.1.e.ii.	Within the phrase "will become enforceable on the schedule according to the schedule attached", the words "on the schedule" are not in the Compact. The Decree has therefore been corrected to remove the phrase "on the schedule".

12	III.C.1.e.iv.	III.C.1.e.iv.	The phrase, "pursuant to Article IV.C", that is in the Compact, was omitted from the Decree and therefore it has been inserted before the comma in the second line of the Decree.
12-13	III.C.1.f. – j.	III.C.1.f. – j.	In the Compact, there is no paragraph break between the first and second sentences, and therefore this errant paragraph break has been eliminated from the Decree in five subparagraphs.
15	III.D.1.e.	III.D.1.e.	The reference in the Compact to the "2014 Supplemental Federal Columbia River Power System Biological Opinion" was omitted from the Decree, and it has been inserted in the Decree after the reference to the 2010 Biological Opinion.
15	III.D.1.f.	III.D.1.f.	The final sentence of the paragraph in the Compact was properly omitted from the Decree as it is unrelated to the description of the Tribal water rights. So, the convention for the Decree is now followed to include the following phrase: "[The last sentence was omitted as unnecessary for this Decree.]"
19	III.D.4.a.ii.	III.D.4.a.ii.	In the Compact, the phrase "general stream adjudication" uses the lower case first letter rather than capitalizing the first letter, and that convention is now correctly used in the Decree.
20	III.D.5.b.	III.D.5.b.	The second sentence of the Compact for this provision ends with the plural term "these rights", while the Decree incorrectly ended with the singular term "this right". The Decree has been corrected.
21	III.D.5.d.	III.D.5.d.	The Decree had omitted the word "combined" before "year-round flow rate" that was in the Compact and that has been corrected in the Decree.
23	III.D.8.e.	III.D.8.e.	The first word in this provision in the Decree, "Existing", is not in the Compact, and therefore that word is deleted from the corrected Decree.

23	III.D.8.f.	III.D.8.f.	Under the nomenclature to transform the Compact citations to Decree citations, the reference to "Article III.D.8" should be "[Part] III.D.8" [of this Decree] to better locate the provision referred to in the corrected Decree.
24	III.D.8.f.	III.D.8.f.	Same nomenclature problem as immediately above.
24	III.E.	III.E.	The Compact does not include a second period at the end of the first sentence of this Article, and it is therefore deleted in the corrected Decree.
25	III.G.3.a.	III.G.3.a.	The Compact included the words "whichever is less," and they have been correctly inserted on the second to the last line of the corrected Decree.
27	III.G.3.c.v. & vi.	III.G.3.c.v. & vi.	These two subparagraphs are duplicates, and there is only one in the Compact. Therefore, one paragraph has been deleted.
27-28	III.G.3.d., e., f.	III.G.3.d., e., f.	In the Compact, the phrase "general stream adjudication" uses the lower case first letter rather than capitalizing the first letter, and that convention is now correctly used in the Decree in these three subparagraphs.
28	III.G.3.g.	III.G.3.g.	The phrase "pursuant to a consensual agreement as set forth in [Part] III.G.3 [of this Decree]" is stated once at the end of this paragraph in the Compact but twice in the Decree, and therefore the Decree has been corrected by deleting the second use of the phrase.
29	III.G.3.i.	III.G.3.i.	In the Decree phrase "a total quantity of water equal to the lesser of the annual FHP quota for a given irrigation season, or an Alternate Value, for each irrigation season for each acre served," the words "for each irrigation season" are not found in the Compact and therefore the Decree has been corrected by deleting those words.

30	III.G.4.b.	III.G.4.b.	The closing phrase in the Compact "and whose flow rate is greater than 100 gallons per minute" was misstated in the Decree as "and whose flow rate is 100 gallons per minute or greater." This has been corrected.
30-1	III.H.	III.H.	The second sentence of the Compact text (after the heading) was inaccurately transferred to the Decree, and therefore the Decree has been corrected.
31	III.H.	III.H.	The final sentence of this article in the Compact was properly omitted from the Decree. So, the Decree convention is followed to include the following statement: "[The last sentence was omitted as unnecessary for this Decree.]"
31	Part IV, n. 5	n/a	The explanatory footnote in the Decree points to which parts of Article IV of the Compact are included here and uses the term "These provisions" but that term is not entirely clear when juxtaposed with the rest of Part IV. Thus, the term has been replaced with the more precise term "Provisions IV.A and B".
31	IV.A.	IV.B.4.	The first sentence of this Article in the Compact (after the heading) was inaccurately transferred to the Decree, and therefore the language of the Decree has been corrected.
31	IV.A.	IV.B.4.	The citation in the Compact in the second sentence of this paragraph is to Article IV.I.4.b of the Compact, not IV.C.4.b, and therefore this mistaken cross-reference in the Decree has been corrected. Also in the second sentence of the Decree, "authorizations to use" should have been "authorization to change a use" and that has been corrected.
31	IV.B.1.	IV.B.5.a.	In the Decree, the words "development may" were inadvertently underlined, and this has been corrected.

32	IV.B.1.	IV.B.5.a.	The citation in the Compact in the second sentence of this paragraph is to Article IV. <u>I</u> .4.a. of the Compact, not
			IV. <u>C</u> .4.a, and therefore this mistaken cross-reference in the Decree has been corrected.
32	IV.B.2.	IV .B.5.b.	At the end of the sentence, the citation to "IV.B. [3 of this Decree]" should be "IV.B.3 [of this Decree]". The bracket has been moved two spaces to the right, and placed immediately next to "[of". This corrects the citation in the Decree.
32	IV.B.3.	IV.B.5.c.	In the Compact, the year at the end of the paragraph is "2014" rather than "2012" as found in the Decree, and therefore the Decree has been corrected.
32	IV.B.4.	IV.B.5.d.	The phrase in the Compact, "if they can agree", was inadvertently omitted from the Decree, and this omission in the Decree has been corrected by adding that phrase on the fourth line, after the phrase "to determine".
32	IV.B.4.	IV.B.5.d.	Throughout the paragraph, the citations to "IV.B. [3 of this Decree]" should be "IV.B.3 [of this Decree]". The bracket has been moved two spaces to the right, and placed immediately next to "[of". This corrects the citations in the Decree.
33	IV.B.5.	IV.B.5.e.	Several words in the Compact had been omitted from the second line of the Decree, and those omissions have been corrected in the Decree.
35	IV.C.4.	IV.C.4.	In the second line, the standard clarifying insertion for the Decree of the phrase "[to the Compact]" was added in the second line after "Appendix 3.1." This makes it clear in the Decree that this appendix is located in the Compact. And because of this changed vantage point, Decree over Compact, the word "hereto" was deleted from the Decree.
38	IV.E.2.	IV.E.2.	The convention employed in the Decree, to insert the term "[of this Decree]" when making a cross reference, has been added to the fifth line of the Corrected Decree. This addition corrects the record regarding the location of the applicable provision (Compact or Decree).